# 5285 ORDER ALLOWING TRAVEL EXPENSE TO BE INCURRED BY TREY EVANS, CIRCUIT CLERK

Comes now Trey Evans, Circuit Clerk, Leflore County, Mississippi, who represents to this Board of Supervisors that he should incur travel expenses in the performance of his job by traveling to: Tupelo, MS, July 13-16, 1994 to attend MS Circuit Clerk's Convention and further requests that this Board of Supervisors authorize said request for travel authority on county business and that Leflore County, Mississippi, pay the actual costs incurred, not exceeding the legal limitations approved by law and only for those official expenses authorized by law.

Having received the above request and having determined that it is in the best interest of Leflore County that Trey Evans be allowed to incur travel related expenses in the performance of his duties, and to later be reimbursed for said expense upon filing a documented travel voucher.

Be it Resolved that Trey Evans be and he hereby is authorized to incur travel related expense in the performance of his duties and present to the Clerk of this Board of Supervisors a documented travel voucher consisting of cash receipts, invoices and other supporting data verifying expenses for allowance by this Board.

So ordered on this the 11th day of July, 1994

Q

5286

ORDER RECEIVING NOTICE OF INTENTION OF THE LEFLORE COUNTY BOARD OF SUPERVISORS TO RECEIVE BIDS FOR THE INSTALLATION AND/OR FURNISHING AND INSTALLATION OF VARIOUS SIZED OF CONCRETE CULVERT

### NOTICE OF INTENTION OF THE LEFLORE COUNTY BOARD OF SUPERVISORS TO RECEIVE BIDS

The Leflore County Board of Supervisors, Greenwood, Mississippi, requests your firm bid for the installation and/or furnishing and installation of various sizes of concrete culvert.

Specifications can be obtained from the Purchasing Department, Leflore County Courthouse, P.O. Box 8165, Greenwood, Mississippi 38930 or by calling (601) 453-1549.

Bids will be received until 4:00 P.M. Monday, August 1, 1994, and opened immediately thereafter.

Sealed bids should be plainly marked "BID". Bids should be filed with the Chancery Clerk's in the Leflore County Courthouse, P.O. Box 1468, Greenwood, Mississippi 38930.

The Board of Supervisors reserve the right to reject any and all bids.

Given by order of the Board of Supervisors on the 11th day of July, 1994.

(SEAL)

Barbara A. Young, Fuschasing Agent Leflore County, Mississippi July 13 & 20, 1994

# 5287 ORDER AUTHORIZING MILEAGE REIMBURSEMENT AT THE RATE ALLOWABLE TO FEDERAL EMPLOYEES

It appearing unto the Board that House Bill 343, signed by the Governor, authorized counties to reimburse mileage to employees at the rate allowable to federal employees for use of a privately owned vehicle while on official travel, and that the present rate authorized by federal law is 25 cents per mile.

On motion made, duly seconded, and unanimously adopted, it is ordered that Leflore County reimburse mileage to employees on official travel in privately owned vehicles at the federal allowable rate, as amended from time to time, which is at present reimbursable at 25 cents per mile.

SO ORDERED this 11th day of July, 1994.

5288 ORDER RECEIVING RESIGNATION OF BARBARA YOUNG, LEFLORE COUNTY PURCHASE CLERK

THERE NEXT CAME ON FOR CONSIDERATION the matter of receiving the resignation of Barbara Young, Leflore County Purchase Clerk. Said resignation to-wit:

Barbara A. Young 709 Alta Vista Greenwood, MS 38930 (601) 455-5316

July 5, 1994

Mr. Willis B. Brumfield County Administration Leflore County Board of Supervisors P.O. Box 1468 Greenwood, MS 38930

Dear Mr. Brumfield:

This letter should serve as a formal two (2) week notification of my resignation as purchase clerk for Leflore County. Due to a transfer of my husband to a new field office in North Mississippi, Larry and I will be relocating to Senatobia, Mississippi. It has been a pleasure to serve the county these past four years and I am sorry to have to leave a job that I took great pride in doing.

Please keep in mind that if I can provide any technical advice to your new purchase clerk, I will be more than happy to help.

Sincerely,

Barbara A. Young

Having considered the foregoing, it is with deep regret that the Board accepts said resignation. The Board also expresses its heartfelt gratitude and appreciation for Mrs. Young's fine work as Leflore County Purchase Clerk and wishes to extend to her its best wishes.

On motion made by Supervisor Wolfe, duly seconded by Supervisor Sanders and unanimously approved by the Board, it is hereby ordered that the resignation of Barbara Young be and it hereby is accepted. Be it further ordered that a suitable plaque be inscribed for presentation to her before she leaves our community. So ordered on this the 11th day of July, 1994.

### 5289 ORDER APPOINTING BECKY KWONG, LEFLORE COUNTY PURCHASE CLERK

THERE NEXT CAME ON FOR CONSIDERATION the matter of the appointment of some person to serve as Leflore County Purchase Clerk, whereupon Willis B. Brumfield, Chancery Clerk and County Administrator recommended that Becky Kwong, an employee of the Leflore County Department of Human Services, be hired immediately for said position. Mr. Brumfield explained to the Board that Mrs. Kwong was capable and qualified through her work experience at the Department of Human Services and he had personally worked with her in the administration of his office as it relates to the Department of Human Services in Leflore County and had found her to be contientious and well experienced. Mr. Brumfield further emphasized the need to employ someone at once, without going through the usual process, so that Mrs. Kwong could work with Barbara Young at least one week before Mrs. Young left our employment to provide for an orderly transition of duties and responsibilities and not to cause any interruption or delay in the Purchasing Department during this the busiest time of the year in the Unit System and other departments.

On motion made by Supervisor Hooper, duly seconded by Supervisor Wolfe, and unanimously approved by the Board, it is hereby ordered that Becky Kwong be and she hereby is employed as Leflore County Purchase Clerk at a salary of \$1250.00 per month. So ordered on this the 11th day of July, 1994.

ORDER RECEIVING CONCURRENCE, UNITED STATES DEPARTMENT OF AGRICULTURE, SOIL CONSERVATION SERVICE IN REGARD TO PALUSHA BAYOU PUMP STATION AND BOX BRIDGE INVITATION FOR BIDS

THERE NEXT CAME ON FOR CONSIDERATION the matter of receiving a letter of concurrence from USDA, Soil Conservation Service in regard to Palusha Bayou Pump Station and Box Bridge invitation for bids. Said letter to-wit:



Suite 1321, Federal Building 100 West Capitol Street Jackson, MS 39269

July 5, 1994

Leflore County Board of Supervisors Post Office Box 1468 Greenwood, Mississippi 38935-1468

Subject: Palusha Bayou Pump Station and Box Bridge Invitation For Bids

The Soil Conservation Service concurs with your recommendation to award the contract to Malouf Construction Corporation, with the following exceptions in the Bid Schedule:

- 1. Bid Item No. 07, the extended amount should be \$10,429.73.
- 2. Bid Item No. 29, the extended amount should be \$109,600.00.
- 3. Bid Item No. 30, the extended amount should be \$15,300.00

The pumping plant subtotal should be \$3,062,437.57 and the Total Bid should be \$3,258,014.97.

If you require any additional information, please call Frank Cain at 965-5170.

Sincerely,

Sandia R

Sandra R. Smiley
Assistant State Conservationist (Admin.)

Richard Peace, SCE, SCS, Jackson, MS
Jay Osborne, GR, SCS, Grenada, MS
Frank Cain, CO, SCS, Jackson, MS
Willis Engineering, Inc., P. O. Drawer 160, Grenada, MS 38901

Having considered the foregoing, it is hereby ordered that the letter be made a permanent record in the minutes of the Board of Supervisors, be filed with the records of this project, and the exceptions, as heretofore delineated, be shown as corrections to the appropriate documents as referenced. So ordered on this the 11th day of July, 1994.

5291

ORDER RECEIVING YAZOO MISSISSIPPI DELTA JOINT WATER MANAGEMENT DISTRICT REPORT FOR THE MONTH OF JUNE 1994



Dean A. Pennington, PhD Executive Director

Route 1, Box 294 Merigold, MS 38759

Phone: (601) 748-2723 FAX: (601) 748-2411

Yazoo Mississippi Delta Joint Water Management District

THE MONTHLY MEETING

OF THE

YMD JOINT WATER MANAGEMENT DISTRICT BOARD OF COMMISSIONERS

WILL BE HELD

WEDNESDAY, JULY 13, 1994

9:00 a.m.

THE UNION, ROOM 302-A

**DELTA STATE UNIVERSITY** 

TENTATIVE AGENDA:

Field Day Report Committee Structure **Updates on Projects** 

#### MINUTES OF THE REGULAR MONTHLY MEETING OF YMD JOINT WATER MANAGEMENT DISTRICT BOARD OF COMMISSIONERS JUNE 15, 1994 ALUMNI BUILDING, DELTA STATE UNIVERSITY CLEVELAND, MS

The Board of Commissioners of the YMD Joint Water Management District held their monthly meeting on Wednesday, June 15, 1994, with all Commissioners present except Greene Blythe of Desoto County, Frank Gwin of Holmes County, Reece Makamson of Leflore County, and David Hays of Panola County.

Chairman Don Aylward explained that due to the absence of a quorum at the May meeting that motions made at that meeting must be ratified. Commissioner Sykes Sturdivant moved to approve and ratify all official actions taken by the Board at the May, 1994 Board meeting. Commissioner Ross Story seconded and all Commissioner present voted "Aye".

The May minutes were reviewed. There being no additions or corrections, Commissioner Sykes Sturdivant moved to approve the minutes as submitted. Commissioner Sam Allison seconded and all Commissioners present voted "Aye".

Ms. McGaugh then presented the financial report. The District received \$16,960.74 from the counties during the month of. May. At the end of. May, the District had \$449,483.41 in checking accounts and \$50,631.94 in certificates of deposits. The total cash in the checking accounts included loan proceeds. The following expenses were submitted for approval: Greg Belford; \$361.40, Dillard Melton; \$321.93, Mike Hendricks; \$429.58, Lena Wilson; \$47.56, Judith McGaugh; \$64.20, Beau Neill; \$106.20, Christy Lewis; \$30.98, Mark Stiles; \$77.50, Dean Pennington; \$398.79, Griffith and Griffith; \$1,236.14, Petty Cash reimbursement; \$1,961.94, and Accounts Payable; \$84,152.02. Commissioner Sykes Sturdivant moved to approve the expenses as presented. Commissioner Laurance Carter seconded and all Commissioners present voted "Aye".

Requested purchases were submitted and discussed. These items were discussed with the equipment committee. The requested equipment would not be purchased at one time, but rather spread out over the next few months. Although one computer is needed now, the other will be purchased for the planned computer assistant and the laser printer will not be needed until the office moves to Stoneville. This strategy would allow the District to purchase the latest technology available. Commissioner George Berry moved to authorize the Executive Director and the Purchasing Agent to proceed with taking the necessary action to purchase the following:

Laser Printer \$1500.00
2 Computers and processor upgrades \$9000.00
Mapinfo and Mapbasic Software \$350.00

with such authorization to comply with all applicable public purchasing laws, including advertising for competitive bids to the extent required by law. Commissioner Laurance Carter seconded and all Commissioners present voted "Aye".

Dr. Pennington reported to the Board on the recent Groundwater Management Districts Association (GMDA) meeting. The GMDA serves as the groundwater branch of the National Water Resources Association (NWRA). The GMDA chose Dr. Pennington to be chairman of the

groundwater committee for NWRA. Pennington requested permission to accept that position explaining that it would require additional meetings each year. Commissioner Sykes Sturdivant moved to authorize Dr. Pennington to accept the position as GMDA representative to the NWRA. Commissioner George Berry seconded and all Commissioners present voted "aye".

The Board was informed that a Model Farm field day had been planned for July 7. The targeted audience will include the County ASCS Directors and county board members, the SCS District Conservationists and Soil and Water Conservation District board members and other selected agencies. A bass tournament will be held that morning on the farm to demonstrate how water quality and intensive farming can coexist. The field day will be paid for out of energy escrow funds. Commissioner George Berry moved to approve payment of expenses relating to the field day. Commissioner Ross Story seconded and all Commissioners present voted "aye".

Dr. Pennington disclosed that one of the topics discussed at the recent GMDA meeting was how water management district managers convey the plans and discuss the activities and goals of the district with their board members. One of the most common tools the other water districts use is active committees. Pennington suggested reorganizing YMD's committees and have them meet on a regular basis as a way to get more commissioner involvement. The committee structure would be similar the existing one with an emphasis on meeting more frequently for discussion. The Board suggested that the Chairman, Vice Chairman and Executive Director put in writing the types of committees being considered, what the responsibilities of the committees would be and the suggested members of the committees for their review. The Board discussed whether the YMD board must meet every month or if an executive committee make the monthly decisions with the full board only meeting quarterly. Attorney Griffith agreed to check into the options available.

Dr. Pennington told the Board that YMD staff met with Office of Land and Water (OLW) staff to review the new water use permit form. YMD suggested a few minor changes and OLW was receptive to most of them. Pennington noted that OLW did not agree to put YMD's name and address on the form even though most of the permits should be returned to YMD. He also explained that because of the different capabilities between Land and Water and YMD, there was a difference of opinion on how to renew permits. OLW plans to photo copy existing information and send out new forms while YMD would prefer to supply the permit holders with a computer printout of the permit information and only ask for corrections. Dr. Pennington acknowledged the necessity of discussing this matter more thoroughly with Charles Branch. The Board asked if any further step had been taken concerning changing the permit cost to cover the expense of repermitting. Pennington noted that more discussion with Jimmy Palmer will be needed. Attorney Griffith and Dr. Pennington will try to meet with Palmer before YMD's July meeting. The Commissioners also suggested pursuing the possibility of SCS assisting in defraying the cost of repermitting with some of the money designated for the project. They noted that the information gathered in the permitting process would be beneficial to the SCS water supply study.

Paul Rodrigue gave an update on the SCS water supply study. Rodrigue became the study leader position for the project on May 2. Earnest Faulkman was reassigned as the civil engineer for the project and will be working out of the Greenville field office until YMD's new office is completed. The clerical position will also be filled after the new office is completed. The State Conservationist position should be permanently filled in July. Rodrigue explained that once that person is appointed, some decisions can be made concerning where the study money will be spent. He predicted that it would be another couple of months before the complete staff is in place and the direction and focus of the study is set. The Commissioners expressed an interest in meeting

with Homer Wilkes, the acting state conservationist, to keep him informed of the project. Dr. Pennington agreed to arrange a meeting for some of the Commissioners and others to meet with Mr. Wilkes. Pennington also told the Board that Chip Morgan informed him that the money for this project has been included in the SCS requested funds for this year.

The Commissioners noted that the Mississippi Water Resources Association meeting held in May was a success. Jimmy Palmer spoke to the group and the Board expressed an interest in having him present the same talk at a YMD Board meeting.

A written summary of the permit applications processed by YMD during the past month was given to the Commissioners. Permitting Administrator Greg Belford reported that 31 applications were received during the month. All applications presented to the State Permit Board by YMD were approved.

Dr. Pennington informed that he was unable to attend the June Water Planning Council meeting because it was being held on the third Wednesday which conflicted with the YMD Board meeting. The council is still working on developing a state water management plan.

Dr. Pennington then reported on the Management Systems Evaluation Area (MSEA) program. He reminded the Board that the program would look at water conservation practices and the impact of those practices on water quality. This project is an outgrowth of the Beaver Creek, Tennessee project. He explained that 3 sites will be selected in southern Leflore and Sunflower Counties. Conservation practices will be installed on those sites. The directors from similar projects in Iowa, Nebraska, and Missouri met with Mississippi representatives yesterday and drove through the Delta from Memphis. Pennington predicted that the project would be getting started by the fall.

The Commissioners were told that YMD staff has been working with DEQ recently on a water quality sampling project. Beau Neill and Mike Hendricks have selected sites to take water samples from existing production wells in the Delta. The samples will be analyzed for pesticides. There will be 60 or 70 sites in Bolivar, Sunflower and Washington Counties sampled twice this summer resulting in 100 to 150 groundwater samples. An additional 10 to 20 sites will be located in other parts of the Delta. The emphasis will be on the alluvial aquifer. The project will continue next year with different counties sampled. The plan is to test the water quality throughout the entire Delta. This project is funded with pesticide registration fees.

The Board discussed proper abandoned well procedures. Dr. Pennington explained that getting the final procedure approved by involved agencies had taken longer than anticipated. Well abandonment has been included in ASCS cost sharing programs. However, due to the type of program, farmers will have to choose between whether to spend that cost share allowance on abandoning wells or laying underground pipe or other farm improvement items. Dr. Pennington explained that to keep the program active each year the farmers should notify their ASCS office of their interest in well abandonment.

Dr. Pennington told the Board that the National Water Quality Assessment Program (NWQA), the 5 year USGS program monitoring water quality in the Mississippi embayment, held their first advisory committee meeting on June 1 in Memphis. Beau Neill and Dean Pennington attended.

Dr. Pennington reported that a YMD newsletter had been prepared and will be mailed in the next few weeks.

Dr. Pennington discussed a potential project with Prudential Insurance Capital Ag Services. He explained that perhaps a cooperative program could be developed. The plan would be to assist Prudential as they develop new land. This would provide an opportunity to guide them in how to develop the land for improved water quality and water use efficiency. A record could be kept of how the land improvements changed water use and its effects on water quality. It would be an example of a private, public cooperative program that serves the needs of both.

The regular date for the July Board meeting would be the 20th but the Commissioners agreed to change the meeting date to accommodate vacation schedules. A date will be set and the Board members will be notified.

There being no further business to discuss, the meeting was adjourned.

Respectfully Submitted,

Judith McGaugh, Secretary Treasurer

YMD Joint Water Management District

5292

ORDER RECEIVING TABULATION OF BIDS FOR INVESTMENT OF \$1,259,320.08 GO PUBLIC IMPROVEMENT BONDS, SERIES 1993 FUNDS

1	*	,	* 1.	
V		LEFLORE CO. MS IN		
1 2 3 FUND	AMOUNT D	JULY 11, 1 AYS DUE DATE		ITMENT
5 GO PUB IMP BDS, S 1993	\$1,259,320-08 30	O AUGUST 1	JULY 11, 1994	
	CONTACT PERSON A!		DAYS IN YEAR   DAYS INTEREST	
DEPOSIT GUARANTY	MARTHA PARKER 1	259320.08 0.03050 259320.08 0.02650 259320.08 0.00000	365 30 2742.9	0
TRUSTMARK NATNL BK	CHARLENE HENDERSON 1	259320.08 0.03125 259320.08 0.0350		6
SUCCESSFUL BIDDER(S):				
9 BANK OF COMMERCE		259320.08 0.03500	3622.7	0
22		The state of the s	Compared the Parish Par	<u>ACTION REPORT OF THE PROPERTY OF THE PARTY </u>

5293

Order that warrant issue to Bank of Commerce in the amount of \$1,259,320.08 representing investment of GO Public Improvement Bonds, Series 1993 funds in certificate of deposit until August 10, 1994, and payable from General Account (GO Public Improvement Bonds, Series 1993)

Order that warrant issue to Sayle Oil Company, Inc. in the amount of \$6,823.74 representing payment for invoices which said Sayle Oil Company had misdirected and filed with the wrong department and payable from 5294 General Account (County Unit Road)

يالله فعارية الم

- Order that warrant issue to Trustmark National Bank in the amount of 5295 \$1,000 representing acceptance fee and annual registrar and transfer and paying agent's fee on Leflore County, MS General Obligation Solid Waste System Note, Series 1994 and payable from General Account (Solid Waste Fund)
- Order that warrant issue to DEQ/UST State of MS in the amount of \$160.00 representing annual fee for underground storage tanks (UST) and payable from General Account (County Unit Road) 5a96
- Order that warrant issue to Jackson Construction Co. of Grenada, Inc. 5297 the amount of \$35,992.80 representing payment for Application No. 5 for addition and renovation of Allied Enterprises and payable from General Account (Vocational Rehabilitation)
- Order that warrant issue to William R. Hony in the amount of \$500.00 representing payment for archaeological survey of flood mitigation project (Medart/Viking/Oil Mill) and payable from General Account (General County Administration) 5298

1.13

Order that warrant issue to Circuit Clerk Juror Account in the amount of 5299 \$4363.80 representing transfer for juror warrant #'s 2063-2160 and payable from General Account (General County Interfund Transfers)

IT IS ORDERED THAT THE BOARD DO NOW RECESS UNTIL MONDAY, JULY 18, 1994.

MONDAY, JULY 18, 1994, AT 4:00 P.M., BOARD MET PURSUANT TO RECESS. ALL MEMBERS PRESENT. THE AGENDA FOR SAID MEETING TO-WIT:

HILLIP B. WOLFE, Dat. 1

OBERT E. MOORE, Dist. 2 GREENWOOD, MS

LEFLORE COUNTY

**BOARD OF SUPERVISORS** 

POST OFFICE BOX 1468

GREENWOOD, MISSISSIPPI 38935-1468

MES M. HOOPER, JR., Dist. 5, Vice-SIDON, MS

TELEPHONE (601) 455-3904 FAX (601) 455-7965

REGULAR MEETINGS EACH MONDAY AT 4:00 P.M.

-LEFLORE COUNTY BOARD OS SUPERVISORS-

AGENDA

JULY 18, 1994

4:00 P.M.

Recommendation of Greenwood-Leflore Industrial Board to grant a ten (10) year tax exemption from ad valorem taxes on the newly constructed facility and new equipment installed by Spectrum Printing Company, Incorporated in the Greenwood-Leflore Industrial Park, as provided by Mississippi Code Section 27-31-101, et esq.

4:15 P.M.

VRequest of City of Itta Bena for assistance in there efforts to do street repairs in the City of Itta Bena.

4:30 P.M.

Patrick Dougherty, United States Corrections Corporation Louisville, Kentucky - Presentation to familiarize the board and Prison Authority in there experience and expertise on the design construction and operation of a private prison.

4:45 P.M.

Adoption of Order pertaining to engineering cost for bridge replacement and rehabilitation projects as required by State

4:55 P.M.

Approval of Official Bonds for the following Leflore County employees:

Sean Meadows, Deputy Sheriff
Willis R. Gammill, E-911 Coordinator
Jeremiah Brown, Asst. E-911 Coordinator
Charles B. Smith, E-911 Dispatcher Bessie Flowers, E-911 Dispatcher 

ORDER RECEIVING APPLICATION OF SPECTRUM PRINTING COOMPANY, INC. FOR EXEMPTION FROM AD VALOREM TAXES AND TAKING SAID APPLICATION UNDER ADVISEMENT

THERE NEXT CAME ON FOR CONSIDERATION the matter of receiving an application from Spectrum Printing Co., Inc. for exemption from ad valorem taxes. Said application to-wit:

3-1- 7-36.0

BEFORE THE BOARD OF SUPERVISORS OF LEFLORE COUNTY. MISSISSIPPI

APPLICATION OF SPECTRUM PRINTING COMPANY, INC., FOR EXEMPTION FROM AD VALOREM TAXES (EXCEPT STATE AND SCHOOL DISTRICT AD VALOREM TAXES) FOR A PERIOD OF TEN (10) YEARS, AS AUTHORIZED BY SECTIONS 27-31-101, ET SEQ., OF THE MISSISSIPPI CODE OF 1972, AS AMENDED, AND SECTION 27-31-7

Comes now SPECTRUM PRINTING COMPANY, INC., by and through its duly authorized officers, and files this its application in triplicate for exemption from ad valorem taxation for a period of ten (10) years, and in support of said application represents and would show unto the Board of Supervisors of Leflore County, Mississippi, as follows, to-wit:

- Applicant, SPECTRUM PRINTING COMPANY, INC., is a corporation organized under the laws of Mississippi, with its domicile and principal place of business in the Greenwood Leflore Industrial Park. Applicant's offices, plant, and factory are located at 204 Eastman Street, Greenwood, Leflore County, Mississippi 38930;
- Applicant is the owner of the following described property in Leflore County, Mississippi, to-wit:

Lots 2 and 3 in Block 3 of the Greenwood-Leflore Industrial Park as shown on the Plat of the Greenwood-Leflore Industrial Park recorded in Map Book 6 at page 6 and 7 of the Records of Maps of Leflore County, Mississippi, on file in the office of the Chancery Clerk of said County.

- Applicant has constructed its offices, plant, factory and warehouse on said property located in the Greenwood Leflore Industrial Park, where it is engaged in the business of printing.
- Applicant's plant is a bona fide new enterprise of public utility beneficial to the City of Greenwood and Leflore County, within the meaning of Section 27-31-101 et seq. and related sections of the Mississippi Code of 1972, as amended, and is eligible for the tax exemptions authorized by the above mentioned code sections;



- 5. The enterprise was completed on the 3rd day of January, 1994, within the meaning of the applicable statutes and, therefore, the ten (10) year exemption hereby claimed and requested should begin on said date;
- 6. Applicant's new enterprise provided at least nine (9) jobs the majority requiring high levels of skill, for a total employment of nine (9) persons with an estimated annual payroll in excess of Two Hundred Thousand Dollars and No Cents (\$200,000.00);
- 7. The true value of all property to be exempted is Seven Hundred Eighty Eight Thousand Six Hundred Fifty Dollars and No Cents (\$788,650.00), as shown on the itemized list attached hereto as Exhibit "A" and made a part of this application;

WHEREFORE, Applicant requests that the Board of Supervisors of Leflore County, Mississippi:

- A. Enter a finding that applicant's plant located in the Greenwood Leflore Industrial Park is in fact a new enterprise of public utility and that the new enterprise was completed on January 3, 1994, within the meaning of the applicable law;
- B. Grant an exemption from ad valorem taxation (except state and school district ad valorem taxation) as provided by law, for the ten (10) year period of time beginning January 3, 1994, and ending on January 2, 2004, upon the land and building and the tangible property described in Exhibit "A" attached hereto, used in and necessary to the operation of applicant's new enterprise in the City of Greenwood, Leflore County, Mississippi;
- C. Approve this application by an order or resolution spread upon its minutes declaring that such property is exempt from all ad valorem taxation, except state and school district ad valorem taxation, for ten (10) years from and after January 3, 1994, and forward the original and three certified copies of this application and a certified transcript of the order or resolution approving same to the State Tax Commission;
- D. Grant an exemption from ad valorem taxation (except State and school district ad valorem taxes) on all or any portion of the value of the products, including finished goods, owned by or remaining in the hands of applicant, as provided by Section

27-31-7 of the Mississippi Code of 1972, as amended; and

E. Upon approval by the State Tax Commission and receipt of its certification, the Board of Supervisors of Lelfore County, Mississippi will enter its final order spread upon its minutes granting the exemptions herein requested.

Respectfully submitted, this /5 /2 day of June, 1994.

SPECTRUM PRINTING COMPANY, INC.

BY: James C. Horne Jr., PRESIDENT

STATE OF MISSISSIPPI COUNTY OF LEFLORE

This day personally appeared before me, the undersigned authority at law in and for the above named county and state, the within named JAMES C. HORNE, JR. who having at first been duly sworn by me, states that he is the President of SPECTRUM PRINTING COMPANY, INC., a Mississippi corporation, and that all matters, facts and averments in the above and foregoing Application and attached Exhibit "A" are true and correct as stated therein, and that for and on behalf of said corporation, he signed and delivered the above and foregoing instrument on the day and year therein mentioned, for the purposes therein mentioned, after first having been duly authorized by said corporation so to do.

James C. Horne Jr.

JAMES C. HORNE JR.

PRESIDENT

SPECTRUM PRINTING COMPANY, INC.

SWORN TO AND SUBSCRIBED TO BEFORE ME ON THIS, the STA day of June, 1994.

Acre Delle NOTARY FUBLIC

(SEAL)

MY COMMISSION EXPIRES: June 30,1955

<u>LAND AND BUILDING</u> located at 204 Eastman Street, Greenwood, Leflore County, Mississippi 38930

\$153,600.00

Lots 2 and 3 in Block 3 of the Greenwood-Leflore industrial Park as shown on the Plat of the Greenwood-Leflore Industrial Park recorded in Map Book 6 at page 6 and 7 of the Records of maps of Leflore County, Mississippi, on file in the office of the Chancery Clerk of said County.

### MACHINERY AND EQUIPMENT:

Heidelberg 6 color press	505,000.00
Polar Paper Cutter	33,000.00
Stahl Folder	25,000.00
AB Dick Press	22,000.00
Unijax Shrink Wrap	4,000.00
Towmoter Fork Lift	3,000.00
Yale Pallet Jack	500.00
Nuarc Camera	12,000.00
Loge Line Film Processor	10,000.00
Nuarc Exposure Unit	9,000.00
Light Table (2) at 700	1,400.00
XRite Densitometer	1,500.00

626,400.00

### FURNITURE AND FIXTURES:

Phone System	3,000.00
Copier	500.00
Fax Machine	600.00
Computer	800.00
Word Processor	400.00
4 Desk and Chairs	2,000.00
Calculators	200.00
File Cabinets	800.00
Fire Extinguishers	150.00
Tables (4)	200.00
• •	

8,650.00

FINISHED GOODS IN HANDS OF MANUFACTURER, pursuant to Section 27-31-7 of Mississippi Code of 1972, as amended.

TOTAL \$788,650.00

" EXHIBIT A"

Having considered the foregoing, on motion made and duly seconded, and unanimously approved by the Board, it is hereby ordered that the application of Spectrum Printing Co., Inc. be and it hereby is taken under advisement. So ordered on this the 18th day of July, 1994.

5301

ORDER RECEIVING REQUEST FROM THE CITY OF ITTA BENA THAT THE BOARD OF SUPERVISORS ASSIST IN STREET REPAIRS

THERE NEXT CAME ON FOR CONSIDERATION the matter of receiving a request from the City of Itta Bena that the Board of Superivsors assist in their efforts to do street repairs in the City of Itta Bena. Said request to-wit:

### CITY OF ITTA BENA

R. DENNIS BARLOW
Mayor
J. W. HUDSON
Chief of Police
LILLIAN S. DAVIS
City Clerk
CURTIS PURNELL
Fire Chief
MARY O'BANNER
Deputy Clerk
TYREE IRVING
City Attorney

POST OFFICE BOX 563 ITTA BENA, MISSISSIPPI 38941 PHONE: (601) 254-7231

July 8, 1994

ALDERMEN

GEORGE R. FULGHAM JOHN BARIOLA, SR. MILDRED NEAL JESSIE PAYNE, JR. LINDSEY MEEKS, JR.

Dr. William Stewart, President Leflore County Board of Supervisors Leflore County Courthouse Greenwood, MS 38930

Dear Dr. Stewart:

At its regular meeting on June 21, 1994 the Board of Aldermen of the City of Itta Bena voted unanimously to ask your (The Board of Supervisors) assistance in our efforts to do street repairs in the City of Itta Bena.

The Mayor and Board or a representative will be happy to meet with you to discuss this project at your earliest convenience. We are in dire need of your assistance, and would appreciate hearing from you soon.

Sincerely,

Lillian S. D City Clerk

Having consdiered the foregoing, Supervisor Sanders recommended that he be allowed to meet with the City of Itta Bena officials in order to get more information about the type of work to be done and then inform the Board or have the city officials meet with the Board in order to develop plans to do the work. So ordered on this the 18th day of July, 1994.

Clerk of Board of Supervisors of LEFLORE County, Mississippi

5302 ORDER OF THE BO	OARD OF SUPERVISORS COUNTY	
WHEREAS THERE CAME ON the for the LOCAL SYSTEM BRIDGE REP PROJECTS as provided for in Housesion, and	LACEMENT AND REHABILITA	TION (LSBP)
WHEREAS, a motion was made employ Jack T. Willis, Sr., P.E LSBP Engineer and to approve th Willis, Sr., P.E., as provided	e Contract Agreement wi	th Jack T. ER, and
WHEREAS, the motion was se and a vote was called for:	conded by SUPERVISOR	Moore
PHILLIP B. WOLFE	District 1 Supervisor	YEA(U) NAY( )
ROBERT E. MOORE	District 2 Supervisor	YEA(C) NAY( )
DR. WILLIAM J. STEWART	District 3 Supervisor	YEA(L)-NAY()
ALIX H. SANDERS	District 4 Supervisor	YEA(L) NAY( )
JAMES M. HOOPER, JR.	District 5 Supervisor	YEA( NAY( )
STATE OF MISSISSIPPI COUNTY OF LEFLORE		
This is to certify that the for of an order passed by the Board Mississippi, entered into the m visors, Minute Book No. 139 been adopted at a meeting of sa day of JULY , 19 94 .	of Supervisors ofreginutes of the said Boar , Page No. 23	LORE County, d of Super- , same having

24,

#### CONTRACT AGREEMENT

COVERING PAYMENT FROM STATE AID FUNDS
FOR THE ENGINEERING SERVICES PERFORMED ON
LOCAL SYSTEM BRIDGE REPLACEMENT AND REHABILITATION (LSBP)
PROJECTS

WHEREAS, House Bill No. 1302, 1994 Legislative Session, provides that engineering costs incurred on LSBP projects may be paid from LSBP funds, with the methods of payment to be approved by the State Aid Engineer, under regulations promulgated by the State Aid Engineer and

WHEREAS, the State Aid Engineer, on July 1, 1994, promulgated Rules and Regulations that set out the basic elements of engineering services that are required on LSBP projects and established procedures governing the methods and limitations of payments for these services, and

WHEREAS, these Rules and Regulations provide that each Board of Supervisors enter into a Contract Agreement with an engineer employed on a fee basis, setting out the compensation to the engineer for engineering services on LSBP work, said Agreement to be approved by the State Aid Engineer.

NOW, THEREFORE, IT IS HEREBY AGREED by the LEFLORE

County Board of Supervisors and Lock T. William, Engineer, that payment from LSBP funds for furnishing all preliminary engineering services on LSBP projects will be Fowe percent (4 %) of the construction cost and that payment for furnishing all construction engineering services on (LSBP) projects will be Six percent (6 %) of the construction cost, with the total engineering payments not to exceed ten percent (10%) of the final construction cost.

IT IS AGREED by the Engineer named herein that he will perform the engineering services in accordance with the State Aid Engineers Rules and Regulations dated July 1, 1994, a copy of which is attached hereto and made a part hereof. It is agreed by the State Aid Engineer that he will reimburse the Board at the rates of compensation set out herein, and the Board agrees to transmit said sums to the Engineer upon receipt of same from the State Aid Engineer.

This Agreement shall not void any valid contract the Board may have with its County Engineer for State Aid projects nor shall it be construed to prevent the Board from exercising its authority to employ a County Engineer for State Aid projects, nor shall it be construed to authorize duplicate payment to the County Engineer or the LSBP Engineer.

This Agreement shall remain in full force and effect until it has been completed in accordance with its terms and the Rules and Regulations attached hereto, or until it is terminated as herein provided. It may be terminated by either party hereto upon giving written notice for a period of at least thirty days prior to the date termination is to be effected.

Witness our signatures this the 18th day of July, 1994	
BOARD OF SUPERVISORS, LEFLORE CONSTRUCTION -	U.
President (As Authorized by the Attached copy of Order of the Board Dated  7-18-9	
Date	
APPROVED:	•
Joe R. Clark, State Aid Engineer	
Date	1

LSBP Program Form - 7-1-94

# 5303 ORDER OF THE BOARD OF SUPERVISORS LEFLORE COUNTY

WHEREAS THERE CAME ON on the matter of partial payment of ENGINEERING COSTS from State Aid Funds on projects partially funded with Federal Funds prior to the approval for Advertisement For Bids, and

WHEREAS, a motion was made by SUPERVISOR STELLAR to amend the COUNTY'S ENGINEER'S CONTRACT with LEFLORE County as provided by the attached Addendum, and

whereas, the motion was seconded by supervisor mand a vote was called for:

PHILLIP B. WOLFE	District 1 Supervisor YEA( ) NAY( )
ROBERT E. MOORE	District 2 Supervisor YEA( ) NAY( )
DR. WILLIAM J. STEWART	District 3 Supervisor YEA( ) NAY( )
ALIX H. SANDERS	District 4 Supervisor YEA( ) NAY( )
JAMES M. HOOPER, JR.	District 5 Supervisor YEA(\(\mathcal{Y}\) NAY( )

STATE OF MISSISSIPPI COUNTY OF LEFLORE

This is to certify that the foregoing is a true and correct copy of an order passed by the Board of Supervisors of LEFLORE County, Mississippi, entered into the minutes of the said Board of Supervisors, Minute Book No. 139 , Page No. 25 same having been adopted at a meeting of said Board of Supervisors on the 18th day of JULY , 19 94 .

Clerk of Board of Supervisors of LEFLORE County Mississippi

ADDENDUM

TO ENGINEERING CONTRACT APPROVED BY STATE AID ENGINEER ON 2-5-88

COVERING PAYMENT FROM STATE AID FUNDS FOR THE ENGINEERING

SERVICES PERFORMED ON STATE AID PROJECTS.

WHEREAS, SECTION 65-9-15, Mississippi Code of 1972, Annotated, provides engineering costs incurred on State Aid projects may be paid from State Aid funds, with the methods of payment to be approved by the State Aid Engineer, under regulations promulgated by the State Aid Engineer dated January 22, 1988, and

WHEREAS, Senate Bill No. 2364, 1994 Legislative Session, provides for partial payment of engineering costs from State Aid funds on projects partially funded with Federal funds prior to the approval for advertisement for bids, with the methods of payment to be approved by the State Aid Engineer under regulations promulgated by the State Aid Engineer, and

WHEREAS, the State Aid Engineer, on March 28, 1994 promulgated an Addendum to the Rules and Regulations dated January 22, 1988 that set out the basic elements of engineering services that are required on State Aid projects and established procedures governing the methods and limitations of payments for these services.

NOW, THEREFORE, IT IS HEREBY AGREED by Not T. WILLS C., County Engineer that engineering services will be performed in accordance with the State Aid Engineer's Rules and Regulations dated January 22, 1988 and addendum dated March 28, 1994, a copy of which is attached hereto and made a part hereof.

IT IS FURTHER AGREED by the State Aid Engineer that he will reimburse the Board in accordance with Senate Bill No. 2364, 1994 Legislative Session as set out in the addendum to the Rules and Regulations dated March 28, 1994 and the Board agrees to transmit said sums to the County Engineer upon receipt of same from the State Aid Engineer.

IT IS ALSO AGREED by the Board of Supervisors that in the event that a project is cancelled, in which partial payment of engineering funds have been made prior to the advertisement of bids, the Board will promptly reimburse the State Aid fund in the amount of the partial payment.

Witness our signatures this the 18th day of July, 1994.

BOARD OF SUPERVISORS, LEFLORE County

BY: William Cliff County

PRESIDENT

(As Authorized by the Attached Copy of Order of the Board Dated

DATE

County

DATE

APPROVED:

JOE R. CLARK, STATE AID ENGINEER

DATE

Addendum 3-28-94

### 5304 ORDER APPROVING OFFICIAL BONDS

THERE NEXT CAME ON FOR CONSIDERATION the matter of receiving the following official bonds:

Name	Compnay		Bond No.
Sean Meadows	U.S.F.&G.		32-0170-12608-94-8
Willis Roscoe Gammil	U.S.F.&G.		32-0170-12564-94-1
Jeremiah Brown	U.S.F.&G.		32-0170-12577-94-5
Charles Bruce Smith	U.S.F.&G.		32-0170-12576-94-9
Bessie Flowers	U.S.F.&G.		32-0170-12582-94-9
Annie Buford	U.S.F.&G.	(Rider)	32-0170-12515-94-0
Chris D. Flanagan	U.S.F.&G.	(Rider)	32-0170-12514-94-3

and it appearing that said bonds are in the proper amount and form as required by law, they are hereby approved on this the 18th day of July, 1994.

### UNITED STATES FIDELITY AND GUARANTY COMPANY BALTIMORE, MARYLAND

BOND NO. 32-0170-12608-94-8

KNOW ALL MEN BY THESE PRESENTS: That we, <u>SEAN MEADOWS</u>, and UNITED STATES FIDELITY AND GUARANTY COMPANY, a corporation incorporated under the laws of the State of Maryland, as Surety, are held and firmly bound unto <u>STATE OF MISSISSIPPI</u>

Obligee, in the sum of  $\frac{\$}{\$}$  25,000.00 , for the payment of which we bind ourselves, our heirs, executors, administrators, successors and assigns, jointly and severally, firmly by these presents.

WHEREAS, the Principal was duly appointed Deputy Sheriff, for an indefinite term beginning 7/01/94.

WHEREAS, the parties hereto mutually agree that regardless of the number of years this bond shall continue in force and the number of premiums which shall be payable or paid, the limit of the Surety's liability shall be the penal sum of the bond and shall not be cumulative from year to year or from period to period.

The condition of this obligation is such, that if the Principal, <u>SEAN MEADOWS</u>, shall well and faithfully perform the duties of his office, then this obligation shall be void, otherwise to remain in full force and effect.

The parties hereto mutually agree that the Surety may cancel this bond by giving thirty (30) days notice in writing to the Obligee. Such cancellation shall be effective only as to acts committed by the Principal after the expiration of said thirty (30) day period. The Surety shall, upon surrender of this bond and its release from all liability thereunder, refund the premium paid, less a pro rata part thereof for the time this bond shall have been in force.

SIGNED, SEALED AND DATED: July 06, 1994

SEAN MEADOWS (Principal)

COUNTERSIGNED BY:

Resident Mississippi Agent

UNITED STATES FIDELITY AND GUARANTY COMPANY

DANICE S. HAWKINS Attorney-in-Fact E F W 11.3

735618

### UNITED STATES FIDELITY AND GUARANTY COMPANY

作品级 人名英格兰

## POWER OF ATTORNEY NO. 108119



KNOW ALL MEN BY THESE PRESENTS: That UNITED STATES FIDELITY AND GUARANTY COMPANY, a corporation organized and e under the laws of the State of Maryland and baving its principal office at the City of Baltimore, in the State of Maryland, does bereby constitute and appoint Michael W. Varn, Diane M. Jackson, Janice S. Hawkins, Sherry D. Sutton, Ford Mosby, Melinda J. Williams, Terry Sensing and Andy Everett

of the City of Jackson State of Mississippi its true and lawful Attorney(s) in-Fact, each in their separate capacity if more than one is named above, to sign its name as surety to, and to execute, seal and acknowledge any and all bonds, undertakings, contracts and other written instruments in the nature thereof on behalf of the Company in its business of guaranteeing the fidelity of persons; guaranteeing the performance of contracts; and executing or guaranteeing bonds and undertakings required or permitted in any actions or proceedings allowed by law.

In Witness Whereof, the said UNITED STATES FIDELITY AND GUARANTY COMPANY has caused this instrument to be sealed with its corporate seeduly attested by the signatures of its Senior Vice President and Assistant Secretary, this 23rd day of December A.D. 19 93.

UNITED STATES FIDELITY AND GUARANTY COMPANY (Signed) By Talk Mrs. Senior Vice President

STATE OF MARYLAND

BALTIMORE CITY

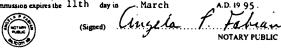
On this 23rd day of December .A.D. 19 93. before me personally came Robert J. Lamendola

Senior Vice President of the UNITED STATES FIDELITY AND GUARANTY COMPANY and Paul D. Sims .Assistant

Secretary of said Company, with both of whom I am personally acquainted, who being by me severally duly sworn, said that they, the said Robert J.

Lamendola and Paul D. Sims were respectively the Senior Vice President and the Assistant Secretary of the said UNITED STATES FIDELITY AND GUARANTY COMPANY, the corporation described in and which executed the foregoing Power of Attorney; that they each knew the seal of said corporation; that the seal affixed to said Power of Attorney was such corporate seal, that it was so affixed by order of the Board of Directors of said corporation and that they signed their names thereto by like order as Senior Vice President and Assistant Secretary, respectively, of the Company.

My Commussion expires the 11th day in March .A.D. 19 95.



This Power of Attorony is granted under and by authority of the following Resolutions adopted by the Board of Directors of the UNITED STATES
FIDELITY AND GUARANTY COMPANY on September 24, 1992:

RESOLVED, that in connection with the fidelity and surety insurance business of the Company, all bonds, undertakings, contracts and other instruments relating to said business may be signed, executed, and acknowledged by persons or enitter appointed as Attorney(s)-in-Fact pursuant to a Power of Attorney issued in accordance with these resolutions. Said Power(s) of Attorney for and on behalf of the Company may and shall be executed in the name and on behalf of the Company, either by the Chairman, or the President or an Executive Vice President, or a Senior Vice President, or a Vice President or an Assistant Vice President, jointly with the Secretary or an Assistant Secretary, under their respective designations. The signature of such officers may be engraved, printed or lithographed. The signature of each of the foregoing officers and the seal of the Company may be affixed by facsimile to any Power of Attorney or to any certificate relating thereto appointing Attorney(s)-in-Fact for purposes only of executing and attesting bonds and undertakings and other writings obligatory in the nature thereof, and, unless subsequently revoked and subject to any limitations set forth therein, any such Power of Attorney or certificate bearing such facsimile signature or facsimile seal shall be valid and binding upon the Company and any such power so executed and certified by such facsimile signature and facsimile signature or facsimile seal shall be valid and binding upon the Company with respect to any bond or undertaking to which it is validly attached.

RESOLVED, that Attorney(s)-in-Fact shall have the power and authority, unless subsequently revoked and, in any case, subject to the terms and limitations of the Power of Attorney issued to them, to execute and deliver on behalf of the Company and to attach the seal of the Company to

I, the undersigned Assistant Secretary of the UNITED STATES FIDELITY AND GUARANTY COMPANY do hereby certify that the foregoing Power of proxy is in full force and effect and has not been revoked.

of JULY

s in full force and effect and has not been revoked.

In Testimony Whereof, I have bereunto set my band and the seal of the UNITED STATES FIDELITY AND GUARANTY COMPANY on this 6th day.

IN 1994. Kare U. K

Assistant Secretary

Assistant Secretary

# UNITED STATES FIDELITY AND GUARANTY COMPANY BALTIMORE, MARYLAND

BOND NO. 32-0170-12564-94-1

KNOW ALL MEN BY THESE PRESENTS: That we, WILLIS ROSCOE GAMMIL, and UNITED STATES FIDELITY AND GUARANTY COMPANY, a corporation incorporated under the laws of the State of Maryland, as Surety, are held and firmly bound unto STATE OF MISSISSIPPI

Obligee, in the sum of  $\frac{5}{25,000.00}$ , for the payment of which we bind ourselves, our heirs, executors, administrators, successors and assigns, jointly and severally, firmly by these presents.

WHEREAS, the Principal was duly appointed Emergency 911 Coordinator, for an indefinite term beginning 6/16/94.

WHEREAS, the parties hereto mutually agree that regardless of the number of years this bond shall continue in force and the number of premiums which shall be payable or paid, the limit of the Surety's liability shall be the penal sum of the bond and shall not be cumulative from year to year or from period to period. or from period to period.

The condition of this obligation is such, that if the Principal, <u>WILLIS ROSCOE GAMMILL</u>, shall well and faithfully perform the duties of his office, then this obligation shall be void, otherwise to remain in full force and effect.

The parties hereto mutually agree that the Surety may The parties hereto mutually agree that the Surety may cancel this bond by giving thirty (30) days notice in writing to the Obligee. Such cancellation shall be effective only as to acts committed by the Principal after the expiration of said thirty (30) day period. The Surety shall, upon surrender of this bond and its release from all liability thereunder, refund the premium paid, less a pro rata part thereof for the time this bond shall have been in force.

SIGNED, SEALED AND DATED: June 17, 1994

WILLIS ROSCOE GAMMILL (Principal)

COUNTERSIGNED BY:

UNITED STATES FIDELITY AND GUARANTY COMPANY

Resident Mississippi Agent

anue JANICE S. HAWKINS Attorney-in-Fact MINUTES OF THE BOARD OF SUPERVISORS MINUTE BOOK 139

735530

#### UNITED STATES FIDELITY AND GUARANTY COMPANY

# POWER OF ATTORNEY NO. 108119



KNOW ALL MEN BY THESE PRESENTS: That UNITED STATES FIDELITY AND GUARANTY COMPANY, a corporation organized and under the laws of the State of Maryland and having its principal office at the City of Baltimore, in the State of Maryland, does bereby constitute and appoint Michael W. Vann, Diane M. Jackson, Janice S. Hawkins, Sherry D. Sutton, Ford Mosby, Melinda J. Williams, Terry Sensing and Andy Everett

of the City of Jackson. State of Mississippi its true and lawful Attorney(s)-in-Fact, each in their separary if more than one is named above, to sign its name as surety to, and to execute, seal and acknowledge any and all bonds, undertakings, contracts and oth written instruments in the nature thereof on behalf of the Company in its business of guaranteeing the fidelity of persons; guaranteeing the performance of contrand executing or guaranteeing bonds and undertakings required or permitted in any actions or proceedings allowed by law.

In Witness Whereof, the said UNITED STATES FIDELITY AND GUARANTY COMPANY has caused this instrument to be sealed with its corpora duly attested by the signatures of its Senior Vice President and Assistant Secretary, this 23rd day of December , A.D. 19 93.



UNITED STATES FIDELITY AND GUARANTY COMPANY (Signed) By Talk Mry Senior Vice President 1.1.

STATE OF MARYLAND

On this 23rd day of December .A.D. 19 93, before me personally came Robert J. Lamendola

Senior Vice President of the UNITED STATES FIDELITY AND GUARANTY COMPANY and Paul D. Sims .Assistant

Secretary of said Company, with both of whom I am personally acquainted, who being by me severally duly swom, said, that they, the said Robert J.

Lamendola and Paul D. Sims were respectively the Senior Vice President and the Assistant Secretary the said UNITED STATES FIDELITY AND GUARANTY COMPANY, the corporation described in and which executed the foregoing Power of Attorney; that they each knew the seal of said corporation; that the seal affixed to said Power of Attorney was such corporate seal, that it was so affixed by order of the Board of Director of said corporation, and that they signed their names thereto by like order as Senior Vice President and Assistant Secretary, respectively, of the Company.

My Commussion expires the 11th day in March A.D. 19 95.

(Signed)

(Signed)

NOTARY PUBLIC , Assistant Robert J.



This Power of Attorney is granted under and by authority of the following Resolutions adopted by the Board of Directors of the UNITED STATES
FIDELITY AND GUARANTY COMPANY on September 24, 1992:

RESOLVED, that in connection with the fidelity and surety insurance business of the Company, all bonds, undertakings, contracts and other instruments relating to said business may be signed, executed, and acknowledged by persons or entities appointed as Attorney(s)-in-Fact pursuant to a Power of Attorney issued in accordance with these resolutions. Said Power(s) of Attorney for and on behalf of the Company may and shall be executed in the name and on behalf of the Company, either by the Chairman, or the President, or an Executive Vice President, or a Senior Vice President, and Vice President or an Assistant Vice President, jointly with the Secretary or an Assistant Secretary, under their respective designations. The signature of such officers may be engraved, printed or lithographed. The signature of each of the foregoing officers and the seal of the Company may be affixed by facurate to any Power of Attorney or to any certificate relating thereto appointing Attorney(s)-in-Fact for purposes only of executing and attesting bonds and undertakings and other writings obligatory in the nature thereof, and, unless subsequently revoked and subject to any limitations set forth therein, any such Power of Attorney or certificate bearing such facsimile signature or facsimile seal shall be valid and binding upon the Company with respect to any bond or undertaking to which it is validly attached.

RESOLVED, that Attorney(s)-in-Fact shall have the power and authority, unless subsequently revoked and, in any case, subject to the terms and limitations of the Power of Attorney issued to them, to execute and deliver on behalf of the Company and to attach the seal of the Company to any and all bonds and undertakings, and other writings obligatory in the nature thereof, and any such instrument executed by such Attorney(s)-in-Fact shall be

Attorney is in full force and effect.

Attorney is in full force and effect and has not been revoked.

In Testimony Whereof, I have hereunto set my hand and the seal of the UNITED STATES FIDELTY STATES FIDELTY STATES FIDELTY STATES FIDELTY AND GUARANTY COMPANY do hereby certify that the foregoing Power of In Testimony Whereof, I have hereunto set my hand and the seal of the UNITED STATES FIDELTY.

Pare U. K

Assistant Secretary

FS 3 (10-92)

### UNITED STATES FIDELITY AND GUARANTY COMPANY BALTIMORE, MARYLAND

BOND NO. 32-0170-12577-94-5

KNOW ALL MEN BY THESE PRESENTS: That we, <u>JEREMIRAH BROWN</u>, and UNITED STATES FIDELITY AND GUARANTY COMPANY, a corporation incorporated under the laws of the State of Maryland, as Surety, are held and firmly bound unto <u>STATE OF MISSISSIPPI</u>

Obligee, in the sum of  $\frac{\$}{\$}$   $\frac{25,000.00}{0}$ , for the payment of which we bind ourselves, our heirs, executors, administrators, successors and assigns, jointly and severally, firmly by these presents.

WHEREAS, the Principal was duly appointed Asst. Emergency 911 Coordinator, for an indefinite term beginning 6/01/94.

WHEREAS, the parties hereto mutually agree that regardless of the number of years this bond shall continue in force and the number of premiums which shall be payable or paid, the limit of the Surety's liability shall be the penal sum of the bond and shall not be cumulative from year to year or from period to period.

The condition of this obligation is such, that if the Principal, <u>JEREMIRAH BROWN</u> shall well and faithfully perform the duties of his office, then this obligation shall be void, otherwise to remain in full force and effect.

The parties hereto mutually agree that the Surety may cancel this bond by giving thirty (30) days notice in writing to the Obligee. Such cancellation shall be effective only as to acts committed by the Principal after the expiration of said thirty (30) day period. The Surety shall, upon surrender of this bond and its release from all liability thereunder, refund the premium paid, less a pro rata part thereof for the time this bond shall have been in force.

SIGNED, SEALED AND DATED: June 21, 1994

JEREMIRAH BROWN
(Principal)

COUNTERSIGNED BY:

UNITED STATES FIDELITY AND GUARANTY COMPANY

BY: WANGE HOUR

Resident Mississippi Agent

: HAWKINS Attorney-in-Fact

735533

### UNITED STATES FIDELITY AND GUARANTY COMPANY

# POWER OF ATTORNEY NO. \_\_108119\_\_



KNOW ALL MEN BY THESE PRESENTS: That UNITED STATES FIDELITY AND GUARANTY COMPANY, a comporation organized and under the laws of the State of Maryland and having its principal office at the City of Baltimore, in the State of Maryland, does hereby constitute and appoint Michael W. Vann, Diane M. Jackson, Janice S. Hawkins, Sherry D. Sutton, Ford Mosby, Melinda J. Williams, Terry Sensing and Andy Everett

of the City of Jackson. State of Mississippi its true and lawful Attorney(s)-in-Fact, each in their separate capacity if more than one is named above, to sign its name as surety to, and to execute, seal and acknowledge any and all bonds, undertakings, contracts and other written instruments in the nature thereof on behalf of the Company in its business of guaranteeing the fidelity of persons; guaranteeing the performance of contracts; and executing or guaranteeing bonds and undertakings required or permitted in any actions or proceedings allowed by law.

In Witness Whereof, the said UNITED STATES FIDELITY AND GUARANTY COMPANY has caused this instrument to be sealed with its corporate set duly attested by the signatures of its Senior Vice President and Assistant Secretary, this 23rd day of December , A.D. 19 93.



UNITED STATES FIDELITY AND GUARANTY COMPANY

(Signed) By Talk Shu

STATE OF MARYLAND)

BALTIMORE CITY



17

This Power of Attorney is granted under and by authority of the following Resolutions adopted by the Board of Directors of the UNITED STATES FIDELITY AND GUARANTY COMPANY on September 24, 1992:

RESOLVED, that in connection with the fidelity and surery insurance business of the Company, all bonds, undertakings, contracts and other instruments relating to said business may be signed, executed, and acknowledged by persons or entities appointed as Attorney(s)-in-Fact pursuant to a Power of Attorney issued in accordance with these resolutions. Said Power(s) of Attorney for and on behalf of the Company may and shall be executed in the name and on behalf of the Company, either by the Chairman, or the President, or an Executive Vice President, or a Senior Vice President, or a Vice President or an Assistant Vice President, printed or lithographed. The signature of the foregoing officers and the seal of the Company may be affixed by facsimile to any Power of Attorney or to any certificate relating thereto appointing Attorney(s)-in-Fact for purposes only of executing and attesting bonds and undertakings and other writings obligatory in the nature thereof, and, unless subsequently revoked and subject to any limitations set forth therein, any such Power of Attorney or certificate bearing such facsimile signature or facsimile seal shall be valid and binding upon the Company and any such power so executed and certified by such facsimile signature and facsimile signature or facsimile seal shall be valid and binding upon the Company with respect to any bond or undertaking to which it is validly attached.

RESOLVED, that Attorney(s)-in-Fact shall have the power and authority, unless subsequently revoked and, in any case, subject to the terms and limitations of the Power of Attorney issued to them, to execute and deliver on behalf of the Company and to attach the seal of the Company to the Company as if signed by an executive Officer and sealed and attested to by the Secretary of the Company.

1. Paul D. Sims

2. Paul D. Sims

2

Vane U. S.

Assistant Secretary

FS 3 (10-92)

### UNITED STATES FIDELITY AND GUARANTY COMPANY BALTIMORE, MARYLAND

BOND NO. 32-0170-12576-94-9

KNOW ALL MEN BY THESE PRESENTS: That we, CHARLES BRUCE SMITH, and UNITED STATES FIDELITY AND GUARANTY COMPANY, a corporation incorporated under the laws of the State of Maryland, as Surety, are held and firmly bound unto STATE OF MISSISSIPPI

Obligee, in the sum of  $\frac{\$}{25,000.00}$ , for the payment of which we bind ourselves, our heirs, executors, administrators, successors and assigns, jointly and severally, firmly by these presents.

WHEREAS, the Principal was duly appointed Emergency 911 Dispatcher, for an indefinite term beginning 6/06/94.

WHEREAS, the parties hereto mutually agree that regardless of the number of years this bond shall continue in force and the number of premiums which shall be payable or paid, the limit of the Surety's liability shall be the penal sum of the bond and shall not be cumulative from year to year or from period to period.

The condition of this obligation is such, that if the Principal, CHARLES BRUCE SMITH, shall well and faithfully perform the duties of his office, then this obligation shall be void, otherwise to remain in full force and effect.

The parties hereto mutually agree that the Surety may cancel this bond by giving thirty (30) days notice in writing to the Obligee. Such cancellation shall be effective only as to acts committed by the Principal after the expiration of said thirty (30) day period. The Surety shall, upon surrender of this bond and its release from all liability thereunder, refund the premium paid, less a pro rata part thereof for the time this bond shall have been in force.

SIGNED, SEALED AND DATED: June 21, 1994

Charles BRUCE SMITH

(Principal)

COUNTERSIGNED BY:

UNITED STATES FIDELITY AND GUARANTY COMPANY

BY: MMCO HAWKINS

AMICE S. HAWKINS

Attorney-in-Fact

Resident Mississippi Agent

#### UNITED STATES FIDELITY AND GUARANTY COMPANY

-संस्थात प्रश्ने

# POWER OF ATTORNEY NO. 108119



KNOW ALL MEN BY THESE PRESENTS: That UNITED STATES FIDELITY AND GUARANTY COMPANY, a corporation organized and exi under the laws of the State of Maryland and having its principal office at the City of Baltimore, in the State of Maryland, does bereby constitute and appoint Michael W. Vann, Diane M. Jackson, Janice S. Hawkins, Sherry D. Sutton, Ford Mosby, Melinda J. Williams, Terry Sensing and Andy Everett

of the City of Jackson State of Mississippi its true and lawful Attorney(s)-in-Fact, each in their separate capacity if more than one is named above, to sign its name as surety to, and to execute, seal and acknowledge any and all bonds, undertakings, contracts and other written instruments in the nature thereof on behalf of the Company in its business of guaranteeing the fidelity of persons; guaranteeing the performance of contracts; and executing or guaranteeing bonds and undertakings required or permitted in any actions or proceedings allowed by law.

In Winess Whereof, the said UNITED STATES FIDELITY AND GUARANTY COMPANY has caused this instrument to be sealed with its corporate seduly attested by the signatures of its Senior Vice President and Assistant Secretary, this 23rd day of December A.D. 19 93.

UNITED STATES FIDELITY AND GUARANTY COMPANY

(Signed) By Talk Ann Senior Vice President

STATE OF MARYLAND)

BALTIMORE CITY ()

SS:

On this 23rd day of December .A.D. 19 93, before me personally came Robert J. Lamendola

Senior Vice President of the UNITED STATES FIDELITY AND GUARANTY COMPANY and Paul D. Sims .Assistant

Secretary of said Company, with both of whom I am personally acquainted, who being by me severally duly sworn, said, that they, the said Robert J.

Lamendola — and Paul D. Sims were respectively the Senior Vice President and the Assistant Secretary of the said UNITED STATES FIDELITY AND GUARANTY COMPANY, the corporation described in and which executed the foregoing Power of Attorney; that they each knew the seal of said corporation; that the seal affixed to said Power of Attorney was such corporate seal, that it was so affixed by order of the Board of Directors of said corporation, and that they signed their names thereto by like order as Senior Vice President and Assistant Secretary, respectively, of the Company.

My Commission expires the 11th day in March .A.D. 19 95.



ir dames thereto by like order as Senior Vice President and Assista
th day in March A.D. 1995.

(Signed) Myglia Thaban
NOTARY PUBLIC

This Power of Attorney is granted under and by authority of the following Resolutions adopted by the Board of Directors of the UNITED STATES
FIDELITY AND GUARANTY COMPANY on September 24, 1992:

RESOLVED, that in connection with the fidelity and surrely insurance business of the Company, all bonds, undertakings, contracts and other instruments relating to said business may be signed, executed, and acknowledged by persons or entities appointed as Attorney(s)-in-Fact pursuant to a Power of Attorney issued in accordance with these resolutions. Said Power(s) of Attorney for and on behalf of the Company may and shall be executed in the name and on behalf of the Company, either by the Chairman, or the President, or as Executive Vice President, or a Senior Vice President or an Assistant Vice President, jointly with the Secretary or an Assistant Secretary, under their respective designations. The signature of such of the foregoing officers and the seal of the Company may be affixed by facsimile to any Power of Attorney or to any certificate relating thereto appointing Attorney(s)-in-Fact for purposes only of executing and attesting bonds and undertakings and other writings obligatory in the nature thereof, and unless subsequently revoked and subject to any limitations set forth therein, any such Power of Attorney or certificate bearing such facsimile signature or facsimile seal shall be valid and binding upon the Company and any such power so executed and certified by such facsimile signature and facsimile seal shall be valid and binding upon the Company and any such power so executed and certified by such facsimile signature and facsimile seal shall be valid and binding upon the Company as it is validly attached.

RESOLVED, that Attorney(s)-in-Fact shall have the power and authority, unless subsequently revoked and, in any case, subject to the terms and limitations of the Power of Attorney issued to them, to execute and deliver on behalf of the Company and to attach the seal of the Company to any and all bonds and und

Vane U. J.

Assistant Secretary

FS 3 (10-92)

### UNITED STATES FIDELITY AND GUARANTY COMPANY BALTIMORE, MARYLAND

BOND NO. 32-0170-12582-94-9

KNOW ALL MEN BY THESE PRESENTS: That we, <u>BESSIE FLOWERS</u>, a UNITED STATES FIDELITY AND GUARANTY COMPANY, a corporation incorporated under the laws of the State of Maryland, as Surety, are held and firmly bound unto <u>STATE OF MISSISSIPPI</u>

Obligee, in the sum of \$\frac{25,000.00}{25,000.00}\$ the payment of which we bind ourselves, our heirs, administrators, successors and assigns, jointly and severally, firmly by these presents. executors,

WHEREAS, the Principal was duly appointed Emergency 911 Dispatcher, for an indefinite term beginning 6/21/94.

WHEREAS, the parties hereto mutually agree that regardless of the number of years this bond shall continue in force and the number of premiums which shall be payable or paid, the limit of the Surety's liability shall be the penal sum of the bond and shall not be cumulative from year to year or from period to period.

The condition of this obligation is such, that if the Principal, <u>BESSIE FLOWERS</u>, shall well and faithfully perform the duties of his office, then this obligation shall be void, otherwise to remain in full force and effect.

The parties hereto mutually agree that the Surety may cancel this bond by giving thirty (30) days notice in writing to the Obligee. Such cancellation shall be effective only as to acts committed by the Principal after the expiration of said thirty (30) day period. The Surety shall, upon surrender of this bond and its release from all liability thereunder, refund the premium paid, less a pro rata part thereof for the time this bond shall have been in force.

SIGNED, SEALED AND DATED: June 22, 1994

Blace Flowers
(Principal)

COUNTERSIGNED BY:

Resident Mississippi

UNITED STATES FIDELITY AND GUARANTY COMPANY | //

: JANICE S. HAWKINS Attorney-in-Fact

### UNITED STATES FIDELITY AND GUARANTY COMPANY

#### **POWER OF ATTORNEY** NO. 108119



KNOW ALL MEN BY THESE PRESENTS: That UNITED STATES FIDELITY AND GUARANTY COMPANY, a corporation organized and under the laws of the State of Maryland and having its principal office at the City of Baltimore, in the State of Maryland, does hereby constitute and appoind in the Laws of the State of Maryland. Hereby constitute and appoind in the State of Maryland, does hereby constitute and appoind in the State of Maryland. Hereby Constitute and appoind in the State of Maryland, does hereby constitute and appoind in the State of Maryland. Hereby Constitute and appoint in the State of Maryland and having its principal office at the City of Baltimore, in the State of Maryland, does hereby constitute and appoint in the State of Maryland and having its principal office at the City of Baltimore, in the State of Maryland, does hereby constitute and appoint in the State of Maryland and having its principal office at the City of Baltimore, in the State of Maryland, does hereby constitute and appoint in the State of Maryland and having its principal office at the City of Baltimore, in the State of Maryland, does hereby constitute and appoint in the State of Maryland and having its principal office at the City of Baltimore, in the State of Maryland, does hereby constitute and appoint in the State of Maryland and having its principal office at the City of Baltimore, in the State of Maryland and having its principal office at the City of Baltimore, in the State of Maryland and having its principal office at the City of Baltimore, in the State of Maryland and having its principal office at the City of Baltimore, in the State of Maryland and having its principal office at the City of Baltimore, in the State of Maryland and having its principal office at the City of Baltimore, in the State of Maryland and having its principal office at the City of Baltimore, in the State of Maryland and having its principal office at the City of Baltimore, in the State of Maryland and having its principal office at the City of Baltimore, in the S Melinda J. Williams, Terry Sensing and Andy Everett

Jackson . State of Mississippi its true and lawful Attorney(s)-in-Fact, each in their sen of the Cuty of DICKSON Male of MISSISSIDDI distrue and lawful Attorney(s)-to-fact, each in their separate capacity if more than one is named above, to sign its name as surery to, and to execute, seal and actinowledge any and all bonds, undertakings, contracts and other written instruments in the nature thereof on behalf of the Company in its business of guaranteeing the fidelity of persons; guaranteeing the performance of contracts; and executing or guaranteeing bonds and undertakings required or permitted in any actions or proceedings allowed by law.

In Witness Whereof, the said UNITED STATES FIDELITY AND GUARANTY COMPANY has caused this instrument to be sealed with its corporate see duly attested by the signatures of its Senior Vice President and Assistant Secretary, this 23rd day of December , A.D. 19 93.

to be sealed with its corps , A.D. 19 93 .



UNITED STATES FIDELITY AND GUARANTY COMPANY (Signed) By. Talk Senior Vice President

STATE OF MARYLAND)

BALTIMORE CITY

On this 23rd day of December .A.D. 1993, before me personally came Robert J. Lamendola

Senior Vice President of the UNITED STATES FIDELITY AND GUARANTY COMPANY and Paul D. Sims .Assistant

Secretary of said Company, with both of whom I am personally acquasinted, who being by me severally duly sworn, said, that they, the said Robert J.

Lamendola and Paul D. Sims were respectively the Senior Vice President and the Assistant Secretary of the said UNITED STATES FIDELITY AND GUARANTY COMPANY, the corporation described in and which executed the foregoing Power of Attorney; that they each knew the seal of said corporation; that the seal affixed to said Power of Attorney was such corporate seal, that it was so affixed by order of the Board of Directors of said corporation, and that they signed their names thereto by like order as Senior Vice President and Assistant Secretary, respectively, of the Company.

My Commission expires the 11th day in March A.D. 1995.



th day in March A.D. 1995.
(Signed) Mycla L Labran
NOTARY PUBLIC NOTARY PUBLIC

This Power of Attorrey is granted under and by authority of the following Resolutions adopted by the Board of Directors of the UNITED STATES
FIDELITY AND GUARANTY COMPANY on September 24, 1992:

RESOLVED, that in connection with the fidelity and surety insurance business of the Company, all bonds, undertakings, contracts and other instruments relating to said business may be signed, executed, and acknowledged by persons or entities appointed as Attorney(s)-in-Fact pursuant to a Power of Attorney issued in accordance with these resolutions. Said Power(s) of Attorney for and on behalf of the Company may and shall be executed in the name and on behalf of the Company, either by the Chairman, or the President, or an Executive Vice President, or a Senior Vice President, or a Vice President or an Assistant Vice President, pointly with the Secretary or an Assistant Secretary, under their respective designations. The signature of much officers may be engraved, printed or lithographed. The signature of each of the foregoing officers and the seal of the Company may be affixed by facsimile to any Power of Attorney or to any certificate relating thereto appointing Attorney(s)-in-Fact for purposes only of executing and attesting bonds and undertakings and other writings obligatory in the nature thereof, and, unless subsequently revoked and subject to any limitations set forth therein, any such Power of Attorney or certificate bearing such facsimile signature or facsimile seal shall be valid and binding upon the Company with respect to any bond or undertaking to which it is validly attached.

RESOLVED, that Attorney(s)-in-Fact shall have the power and authority, unless subsequently revoked and, in any case, subject to the terms and limitations of the Power of Attorney issued to them, to execute and deliver on behalf of the Company and other writings obligatory in the nature thereof, and any such instrument executed by such Attorney(s)-in-Fact shall be as hinding upon the Company as if signed by an Executive Officer and sealed

RESOLUTION IS IN TUIL TORCE and effect.

I, the undersigned Assistant Secretary of the UNITED STATES FIDELITY AND GUARANTY COMPANY do hereby certify that the foregoing Power of Attorney is in full force and effect and has not been revoked.

In Testimony Whereof, I have hereunto set my hand and the seal of the UNITED STATES FIDELITY AND GUARANTY COMPANY on this 22md day of JUNE

1994.

Vare D. L

Assistant Secretary

FS 3 (10-92)

### UNITED STATES FIDELITY AND GUARANTY COMPANY

BALTIMORE, MARYLAND
(A Stock Company)

į	RIDER	<i>i</i> ?		•	
To be attached to and become	ne a part	of Bond	Number 32	2-0170-12	2515-94-0
issued by UNITED STATES FIDELITY	AND GUAR	ANTY COM	PANY, as	Surety,	on
behalf of ANNIE BUFORD		<del>;</del>		, as I	Principal,
in favor of LEFLORE COUNTY			as Ob	oligee.	
IT IS HEREBY AGREED that t	he above	mentione	d bond is	increas	sed to the
sum of \$ 25,000. effective the	<u>1st</u> day	of j	UNE	1994	17
PROVIDED, HOWEVER, that the	liabilit	y of UNI	TED STATI	S FIDEL	TY AND
GUARANTY COMPANY for act or act	s occurri	ng prior	to the	<u>1st</u> da	y of JUNE
_ 1994, shall not exceed <u>\$ 10,00</u>	00., and t	hat its	liability	for act	or acts
occurring after said date shall	not excee	d \$ 25,	000. bu	it in no	event
shall the aggregate liability of	f UNITED S	TATES FI	DELITY AN	ND GUARAN	TY COMPANY
on account of any and all act or	acts exc	eed the	larger am	nount.	
Signed, sealed and dated: JUNE	22, 1994.				
· · · · · · · · · · · · · · · · · · ·	· Cin	. 2	ا ما	)	4
	ANNIE	BUFORD	ucorco	. 1	(Seal) President
	UNITED	TATES FI	DELITY AN	id guarai	TY COMPANY
	. \)	TALLO	1 1/4	whi	3 B.

Accepted: LEFLORE COUNTY

JGO41 (2-89) Increase/Decrease Rider-Surety

"""""""

John

· 森兰·马克斯·

39

735542

#### UNITED STATES FIDELITY AND GUARANTY COMPANY

THE REPORT OF THE RESIDENCE

### POWER OF ATTORNEY NO. 108119



KNOW ALL MEN BY THESE PRESENTS: That UNITED STATES FIDELITY AND GUARANTY COMPANY, a corporation organized and under the laws of the State of Maryland and having its principal office at the City of Baltimore, in the State of Maryland, does bereby constitute and appoint Michael W. Vann, Diane M. Jackson, Janice S. Hawkins, Sherry D. Sutton, Ford Mosby, Melinda J. Williams, Terry Sensing and Andy Everett

of the Cay of Jackson . State of Mississippi its true and lawful Attorney(s)-is-Fact, each in their separate capacity if more than one is named above, to sign its name as surety to, and to execute, seal and acknowledge any and all bonds, undertakings, contracts and other written instruments in the nature thereof on behalf of the Company in its business of guaranteeing the fidelity of persons; guaranteeing the performance of contracts; and executing or guaranteeing bonds and undertakings required or permitted in any actions or proceedings allowed by law.

In Witness Whereof, the said UNITED STATES FIDELITY AND GUARANTY COMPANY has caused this instrument to be sealed with its corporate sea duly attested by the signatures of its Senior Vice President and Assistant Secretary, this 23rd day of December , A.D. 19 93.



UNITED STATES FIDELITY AND GUARANTY COMPANY

(Signed) By Talk Ann 

STATE OF MARYLAND)

BALTIMORE CITY

On this 23rd day of December .A.D. 19 93, before me personally came Robert J. Lamendola

Senior Vice President of the UNITED STATES FIDELITY AND GUARANTY COMPANY and Paul D. Sims .Assistant

Secretary of said Company, with both of whom I am personally acquainted, who being by me severally duly sworm, said, that they, the said Robert J.

Lamendola and Paul D. Sims were respectively the Senior Vice President and the Assistant Secretary of the said UNITED STATES FIDELITY AND GUARANTY COMPANY, the corporation described in and which exercised the foregoing Power of Attorney; that they each knew the seal of said corporation; that the seal affixed to said Power of Attorney was such corporate seal, that it was so affixed by order of the Board of Directors of said corporation expires the 11th day in March A.D. 19 95.

(Signed) March A.D. 19 95.



This Power of Attorrey is granted under and by authority of the following Resolutions adopted by the Board of Directors of the UNITED STATES
FIDELITY AND GUARANTY COMPANY on September 24, 1992:

RESOLVED, that in connection with the fidelity and navrety insurance business of the Company, all bonds, undertakings, contracts and other instruments relating to said business may be signed, executed, and acknowledged by persons or entities appointed as Attorney(s)-in-Fact pursuant to a Power of Attorney issued in accordance with these resolutions. Said Power(s) of Attorney for and on behalf of the Company may and shall be executed in the name and on behalf of the Company, either by the Chairman, or the President, or an Executive Vice President, or a Senior Vice President, or a Vice President or an Assistant Vice President, pointly with the Secretary or an Assistant Secretary, under their respective designations. The signature of such officers may be engraved, printed or lithographed. The signature of each of the foregoing officers and the seal of the Company may be affixed by facsimile to any Power of Attorney or to any certificate relating thereto appointing Attorney(s)-in-Fact for purposes only of executing and attesting bonds and undertakings and other writings obligatory in the nature thereof, and, unless subsequently revoked and subject to any limitations set forth therein, any such Power of Attorney or certificate bearing such facsimile signature or facsimile seal shall be valid and binding upon the Company and any such power so executed and certified by such facsimile signature and facsimile signature or facsimile seal shall be valid and binding upon the Company with respect to any bond or undertaking to which it is validly attached.

RESOLVED, that Attorney(s)-in-Fact shall have the power and authority, unless subsequently revoked and, in any case, subject to the terms and limitations of the Power of Attorney issued to them, to execute and deliver on behalf of the Company and to attach the seal of the Company

L. Paul D. Sims
, an Assistant Secretary of the UNITED STATES FIDELITY AND GUARANTY COMPANY,
y certify that the foregoing is a true excerpt from the Resolution of the said Company as adopted by its Board of Directors on September 24, 1992 and that this
so is in full force and effect. do bereby certify that the fo

It he undersigned Assistant Secretary of the UNITED STATES FIDELITY AND GUARANTY COMPANY do hereby certify that the foregoing Power of Attorney is in full force and effect and has not been revoked.

In Testimony Whereof, I have hereunto set my hand and the seal of the UNITED STATES FIDELITY AND GUARANTY COMPANY on this 22ndday of JUNE

194

Vare U. S

Assistant Secretary

FS 3 (10-92)

### UNITED STATES FIDELITY AND GUARANTY COMPANY

BALTIMORE, MARYLAND
(A Stock Company)

RIDER
To be attached to and become a part of Bond Number 32-0170-12514-94-3
issued by UNITED STATES FIDELITY AND GUARANTY COMPANY, as Surety, on
behalf of <u>CHRIS D. FLANAGAN</u> , as Principal,
in favor of LEFLORE COUNTY as Obligee.
IT IS HEREBY AGREED that the above mentioned bond is increased to the
sum of \$ 25,000. effective the 1st day of JUNE 1994;
PROVIDED, HOWEVER, that the liability of UNITED STATES FIDELITY AND
GUARANTY COMPANY for act or acts occurring prior to the 1st day of JUNE
, 1994, shall not exceed <u>\$ 10,000.</u> , and that its liability for act or acts
occurring after said date shall not exceed \$ 25,000. , but in no event
shall the aggregate liability of UNITED STATES FIDELITY AND GUARANTY COMPANY
on account of any and all act or acts exceed the larger amount.
Signed, sealed and dated: JUNE 22, 1994.
Chis D Tanga (Seal) CHRIS D. FLANAGAN President
UNITED STATES FIDELITY AND GUARANTY COMPANY  JANICE 8. HAWKINS Attorney-in-fact
Accepted: LEFLORE COUNTY

JGO41 (2-89) Increase/Decrease Rider-Surety

41

#### UNITED STATES FIDELITY AND GUARANTY COMPANY

### POWER OF ATTORNEY NO. \_\_108119\_\_



KNOW ALL MEN BY THESE PRESENTS: That UNITED STATES FIDELITY AND GUARANTY COMPANY, a comp under the laws of the State of Maryland and having its principal office at the City of Baltimore, in the State of Maryland, does bereby constitute and appoint Michael W. Vann, Diane M. Jackson, Janice S. Hawkins, Sherry D. Sutton, Ford Mosby, Melinda J. Williams, Terry Sensing and Andy Everett

of the City of Jackson . State of Mississippi its true and tawful Attorney(s)-in-Fact, each in their separate capacity if more than one is named above, to sign its name as surety to, and to execute, seal and acknowledge any and all bonds, undernatings, contracts and other written instruments to the nature thereof on behalf of the Company in its business of guaranteeing the fidelity of persons; guaranteeing the performance of contracts; and executing or guaranteeing bonds and undertakings required or permitted in any actions or proceedings allowed by law.

In Witness Whereof, the said UNITED STATES FIDELITY AND GUARANTY COMPANY has caused this instrument to be sealed with its corporate sea duly attested by the signatures of its Senior Vice President and Assistant Secretary, this 23rd day of December , A.D. 19 93.

UNITED STATES FIDELITY AND GUARANTY COMPANY

(Signed) By Pall Shu

44.6..

BALTIMORE CITY

On this 23rd day of December .A.D. 1993, before me personally came Robert J. Lamendola

Senior Vice President of the UNITED STATES FIDELITY AND GUARANTY COMPANY and Paul D. Sims

Secretary of said Company, with both of whom I am personally acquainted, who being by me severally duly sworn, said, that they, the said Robert J.

Lamendola and Paul D. Sims were respectively the Senior Vice President and the Assistant Secretary of the said UNITED STATES FIDELITY AND GUARANTY COMPANY, the corporation described were respectively the Senior Vice President and the Assistant Secretary of the said UNITED STATES FIDELITY AND GUARANTY COMPANY, the corporation and which executed the foregoing Power of Attorney that they send of said corporation that the send affixed to said Power of Attorney was such compone seal, that it was so affixed by order of the Board of Directors of said corporation, and that they signed their names thereto by like order as Senior Vice President and Assistant Secretary, respectively, of the Company.

My Commission expires the 11th day in March A.D. 1995.

(Signed) angela P. Fabran NOTARY PUBLIC

This Power of Attorney is granted under and by authority of the following Resolutions adopted by the Board of Directors of the UNITED STATES FIDELITY AND GUARANTY COMPANY on September 24, 1992:

RESOLVED, that in connection with the fidelity and surety insurance business of the Company, all bonds, undertakings, contracts and other instruments relating to said business may be signed, executed, and acknowledged by persons or entities appointed as Attorney(a)-in-Fact pursuant to a Power of Attorney issued in accordance with these resolutions. Said Power(s) of Attorney for and on behalf of the Company may and shall be executed in the name and on behalf of the Company, either by the Chairman, or the President, or an Executive Vice President, or a Senior Vice President, or a Vice President or an Assistant Vice President, jointly with the Secretary or an Assistant Secretary, under their respective designations. The signature of such officers may be engraved, printed or lithographed. The signature of such of the foregoing officers and the seal of the Company may be affixed by facsimile to any Power of Attorney or to any certificate relating thereto appointing Attorney(s)-in-Fact for purposes only of executing and attesting bonds and undertakings and other writings obligatory in the nature thereof, and unless subsequently revoked and subject to any limitations set forth therein. any such Power of Attorney or certificate bearing such facsimile signature or facsimile signature or

Vane U. J

Assistant Secretary

FS 3 (10-92)

5305 ORDER ALLOWING TRAVEL EXPENSE TO BE INCURRED BY ROSCOE GAMMILL, E911 DEPARTMENT

Comes now Roscoe Gammill, E911 Coordinator, Leflore County, Mississippi, who represents to this Board of Supervisors that he should incur travel expenses in the performance of his Job by traveling to: Aberdeen, MS, July 20, 1994 to attend E911 meeting and further requests that this Board of Supervisors authorize said request for travel authority on county business and that Leflore County, Mississippi, pay the actual costs incurred, not exceeding the legal limitations approved by law and only for those official expenses authorized by law.

Having received the above request and having determined that it is in the best interest of Leflore County that Roscoe Gammill be allowed to incur travel related expenses in the performance of his duties, and to later be reimbursed for said expense upon filing a documented travel voucher.

Be it Resolved that Roscoe Gammill be and he hereby is authorized to incur travel related expense in the performance of his duties and present to the Clerk of this Board of Supervisors a documented travel voucher consisting of cash receipts, invoices and other supporting data verifying expenses for allowance by this Board.

So ordered on this the 18th day of July, 1994

ORDER ALLOWING TRAVEL EXPENSE TO BE INCURRED BY GARY FULGHAM, FIRE COORDINATOR

Comes now Gary Fulgham, Fire Coordinator, Leflore County, Mississippi, who represents to this Board of Supervisors that he should incur travel expenses in the performance of his job by traveling to: Greenville, MS, to a Fire Coordinator Meeting, July 19, 1994, and further requests that this Board of Supervisors authorize said request for travel authority on county business and that Leflore County, Mississippi, pay the actual costs incurred, not exceeding the legal limitations approved by law and only for those official expenses authorized by law.

Having received the above request and having determined that it is in the best interest of Leflore County that Gary Fulgham be allowed to incur travel related expenses in the performance of his duties, and to later be reimbursed for said expense upon filing a documented travel voucher.

Be it Resolved that Gary Fulgham be and he hereby is authorized to incur travel related expense in the performance of his duties and present to the Clerk of this Board of Supervisors a documented travel voucher consisting of cash receipts, invoices and other supporting data verifying expenses for allowance by this Board.

So ordered on this the 18th day of July, 1994 .

# 5307 ORDER LEFLORE COUNTY BOARD OF SUPERVISORS

There came on for discussion before the Board of Supervisors of Leflore County the matter of selecting a qualified Lab for the Quality Control testing on Palusha Bayou Sub-Watershed Pumping Station and Box Bridge.

On motion made by James M. Hooper, Jr. and seconded by Robert E.

Moore , it was unanimously approved to obtain the services
of Mid-South Testing Lab of Grenada upon concurrence by the Soil Conservation
Service to perform all necessary testing for Quality Control.

So ordered this the 18th day of July, 1994.



MID-SOUTH TESTING LABORATORIES, INC. P. O. Box 147 - 415 First Street Grenada, Mississippi 38901

SOILS INVESTIGATION WATER AND WASTE ANALYSIS

PHONE 226-7415

July 12, 1994

Leflore County Board of Supervisors P.O. Box 1468
Greenwood, Ms. 38930

RE: Palusha Bayou Sub-Watershed Pumping Station and Box Bridge

Gentlemen:

We appreciate this opportunity to work with you on the above referenced project. We will perform the quality assurance for a lump sum of \$4,500.00. Payment will be based on a percentage of testing performed each month.

Your signature in the space provided below will constitute an agreement. Please sign and return one copy to us.

We look forward to working with you on this project and if there is anyway we can be of help, do not hesitate to call.

Sincerely

Jeff Vance Certified Lab Technician

ACCEPTED:

Title

4. 不管理

ORDER DESIGNATING CERTAIN VEHICLES ON THE INVENTORY OF THE LEFLORE COUNTY SHERIFF'S DEPARTMENT AS "UNMARKED" AS PROVIDED FOR BY LAW

PURSUANT TO provisions of applicable statutes providing for certain designated vehicles on the inventory of the Sheriff's Department of Leflore County, allowing said vehicles to be "unmarked" so long as they are used for investigative purposes, it is hereby ordered that the following vehicles be and they hereby are authorized to be "unmarked":

SO1	(Sheriff)	1994 Crown Victoria VIN 2FALP71W1RX201432	Green
S02	(Chief Deputy)	1994 Crown Victoria VIN 2FALP71W3RX201433	Beige
SO5	(Jail Administrator)		Black
Van	(Court and Jail)	1994 Ford Van E350 VIN 1FBJS31H4RHB71437	Silver

BE IT REMEMBERED that in addition to the foregoing, the following vehicles are approved as "unmarked" in keeping with the purposes and provisions of said statutes:

SO4 (Investigator)	1993 Crown Victoria	Green
	VIN 2FACP73W9PX134301	
Drugs	1986 Lincoln Towncar	White
-	VIN 1LNBP96FZGY601163	
Drugs	1993 Ford F-15 Truck	Green
•	VIN 1FTEX15N6PKA18318	
Drugs	1991 Ford Truck	Green
•	VIN 1FTDF15X1MA4690	

SO ORDERED on this the 18th day of July, 1994.

ORDER RECEIVING PROOF OF PUBLICATION OF NOTICE OF LANDS SOLD FOR 1991 DELINQUENT TAXES THAT WILL MATURE TO PURCHASER ON AUGUST 31, 1994

PROOF OF PUBLICATION	STATE OF MISSISSIPPI.
	CITY OF GREENWOOD, LEFLORE COUNTY  Before me. Fam Downing, a Notary Public, of said County, personally appeared City Herbart Clerk of the Greenwood Commonwealth, a newspaper published in Leflore County, who, on eath, stated that the notice attached hereto was published in said newspaper for times, beginning  19 M., and ending M. Toly 19 M., in the following issues, to-wit:  Vol. 98 No. 166 Dated M. Tuly 19 M. Vol. No. Dated 19
(see attacked)	Vol.     No.     Dated.     19.       Vol.     No.     Dated.     19.       Vol.     No.     Dated.     19.
	Printer's Fee \$ Clerk's Fee Clerk
	Sworn to and subscribed before me, this The COATE day of  19  TREY EVANS  CIRCUIT CLERKNotary Public

Page 12—Commonwealth, Greenwood, Miss., Thursday, July 14, 1994



Getting loose

Minnesota Viking quarterback Warren Moon closes his eyes during callsthenics this morning, as the Vikings opened their 1994 training camp.

By RICHARD KEIL Associated Press

WASHINGTON — In the last five years, baseball's owners have thrown out their commissioner and been found guilty by an arbitrator of conspiring to keep the lid on free agent salaries.

This might suggest they have an image problem, and maybe a credibility gap — particularly when they claim 19 teams are losing money. Even so, interim baseball commissioner Bud Selig says there's no need for team owners to open their books to back up that assertion.

"We have opened the books to the players," Selig, owner of the Milwaukee Brewers, said Wednesday after a speech at the National Press Club.

When asked about the possible public relations benefits of proving to America that teams are losing money, Selig said:

"You'd have to tell me what purpose that would serve."

And with a players strike looming, Selig insisted that the owners will stick to prove the strike to the commers will stick to the comm

### Public Notice

Notice is hereby given that the following listed real property situated in Leflore County, Mississippi, and sold on August 31, 1992, for delinquent taxes will on the 31st day of August, 1994, mature to the purchaser of said lands unless the same redeemed before August 31, 1994. Redemption can be made by paying the delinquent taxes and all penalties and interest at the Leflore County Chancery Clerk's office located in the Leflore County Courthouse in Greenwood, Mississippi. Unless payment is made before August 31, 1994, said lands will mature and a Tax Deed will be given to the purchaser of same. The name and address of the reputed owner and the legal description of such property is a follows:

Deed will be given to the pu	efore August 31, 1994, said lan urchaser of same. The name ar	nd address of the	J & I &	MALL, SHIRLEY MC
owner and the legal descri	iption of such property is as	follows:	To have been	G-100 (100 )
the state of the state of the second	· "我们的一个一个一个一个一个	1.00		ERITOR CONTRACTOR
TO WHOM ASSESSED	LEGAL DESCRIPTION	TAXSALE ADDRES		MALL, SHIRLEY MC
TROUGH TO BE THE RIVER WERE IN				endina is see
	was the first terminate of the entire of the second	katomen sku i establish	2000年,1000年,1000年	
ABRAHAM, PRANKLIM D	PARCEL NO: 10016030600300	D 11864 1015 P		WALL, SHIRLEY MC
Ampres in a straight and a	The second of th	CLARKE		CONTRACTOR STATE
		130 ms - 1	2017	and words a series of a little of the series
ADDISON, MARY	LOT 4 BLOCK S6 B CALL	11980 203 B		MALL, SHIRLEY ME
	SEITZLERS MAP	38941	(LE)	
THE PARTY OF THE P	PARCEL NO: 09620021300500			de la constante de la constant
ANDERSON, CLYDE JR	WESTFIELD PLACE ADDITION		MDIANA	
the state of the s	304 CENTER STREET	MISSO		WALL, SHIRLEY MC
<b>。斯特特的一个特点和分类和</b>	PARCEL NO: 09619040703300	64108		· · · · · · · · · · · · · · · · · · ·
ASKEW, DORIS W.	LOT 2 BLOCK 2 KINBROUGH			THE PROPERTY OF STREET
	WEST END ADDITION	30941	ERA, NS	
Control (Carlotte All All All All All All All All All Al	PARCEL NO. 09619040800300	S. A. C. C. St. Co.	COR	WALL, SHIRLEY NC.
BAKER, EDWARD ET UK	THE EASTERN PORTION OF LOTS		X 155A	
The state of the s	11 & 12 FREDERICK SUBDIVISION OF ARCEL NO. 08401010701200		FOCD, NS	1999年(中国508)
BANK OF COMMERCE	PARCEL NO. 08401010701200	11582 310 H		WALL, SHIRLEY MC
DANA OF CONNERCE	BLOCK 72 HENRY ADDITION	GREEN	NOD, MS	
and the second s	PARCEL NO: 08510033400300	38390		ALC: N
BARNES, JANES C. JR	N 1/2 LOT 7 BLOCK 75	11577 902 B		
ET UI	902 BROAD	38930	1000 MS	
CHARLES THE PARTY NAMED IN	PARCEL NO: 10114022300900		COUNTY OF THE STATE OF THE STAT	MALL. SHIRLEY NO
BARR, CHARLIE	LOT 7 BLOCK 28 MCSHARE ADD.	11578 BOX 1	864 (LE)	
Carrier of the Carrie	213 WEST TAPE	GREEN 18930	OCD, NS	
	PARCEL NO: 10013013300500	A Company	MANUAL PARK	
BRADSHAW, OSSIE D ET UX	LOT 17 BLOCK 19			PERSONAL PROPERTY.
A Designation of the later of t	TOWN OF SLOOM PARTY OF THE	SIDON	MS CORN	WALL SHIRLEY MC

LOT 6 BLOCK 20 HENRY ADD 700 CAROLLTON PARCEL

CORNWALL, SHIRLEY

108 .723.725 & 725 PARCEL NO: 10015014900

# owners sticking together

EIL

N — In the last five weners have thrown out and been found guilty by aspiring to keep the lid on n —

ggest they have an image e a credibility gap — par/ claim 19 teams are losso, interim baseball comg says there's no need for 
n their books to back up

red the books to the playthe Milwaukee Brewers, after a speech at the ib.

bout the possible public f proving to America that noney, Selig said:

o tell me what purpose

players strike looming, the owners will stick to

their revenue-sharing plan, even though it could prompt the eighth work stoppage in 22

could prompt the eighth work stoppage in 22 years.

"There is no sense reviewing the history between the owners and the players," Selig said. "We are where we are today — 19 clubs are operating in the red. Together, we have to figure out a solution."

Under the owners' plan, players, whose earnings now consume 58 percent of the sports' revenue, would be limited to 50 percent of baseball's income. This, Selig said, would allow the sport to grow, ultimately pushing salaries still higher.

"If there's one thing (Players Association representative) Don Fehr and I can agree on, it's that there's a lot of potential (for growth) in a number of areas," Selig said. "Compensation ... can't go down — it can only go up. I'd rather have 50 percent of \$28 billion than 58 percent of \$800 million."

Time and again, Selig talked about the 19 clubs that are in financial trouble, citing in particular Pittsburgh, San Diego and other small-market teams that he claimed are losing money."

However, owners have never backed those claims by opening their books, although some publicly held teams, like the Pirates, have indeed demonstrated that they are losing money.

Selig angrily said that the owners have no intention of opening their books now, especially since they have already turned them over to the Players Association.

"They have the numbers, and they're all audited financial statements," Selig said. "And I must tell you, in Kansas City, the believe the Royals, in Milwaukee, they believe the Brewers, and in Minnesota, they believe the Twins."

However, Fehr has said that while he and other union officials are still studying the financial documents, they already have their doubts about the numbers the owners provided.

their doubts about the number provided.

And the owners' money-losing arguments are further weakened by the fact that baseball's revenues have grown an average of \$147 million annually since 1985, when the game took in \$625 million. Last season, the total was \$1.8 billion.

the William Control of the Control	and the first of the second of	Control of the second of the s	
PARCEL NO: 10015040800100	39206	PARCEL NO: 09520030700900	NI - 48203
LOT 6 BLOCK 20 HENRY ADD 11637	TOT HEALT DONLEY, BETTY LEASE	LOT 6 BLOCK 5 WHITTINGTON 11676	510 CEDAR ST GREENWOOD, MS
PARCEL RD: 10015010200900 1.40 7-11 4-	JACKSON, MS	60' X 125' PARCEL NO: 10016021800700	38930
LOT 11 BLOCK 20 11630		LOT 5 BLOCK 5 KIMBROUGH 11997	507 DOUGLAS
HERRY ADDITION	LIE CR-# 802 JACKSON.MS	WEST END ADDITION	ITTA BENA, MS 38941
HENRY ADDITION 109 & 109 1/2 OAK STREET PARCEL NO. 10015010201200	39206	PARCEL NO: 09619040600400	
LOT 11 AS DESC IN DB 103 PG 152 SLOCK 28 HERRY ADD	4901 HCWIL- ELAN, LEON ET AL	LOTS 26 & 27 LESS A STRIP OF 11576	708 AVE D
	JACKSON, MS 39206		38930
PARCEL NO: 10015010701000	CONTRACTOR OF THE CONTRACTOR O	PARCEL NO: 10015012001700	1. 1. 1. 1. 1. 1. 1. 1. 1. 1. 1. 1. 1. 1
LOTS 5-8 BLOCK 22 11641	4901 MCWIL- PANCHER, DONALD E ET UK	LOT 75 GREEN ACRES SUBD 11681 PARCEL NO: 08412030800200	126 COUNTRY
123 LONGINO PARCEL MO: 100 150 10800200	JACKSON,MB 39206	Contribution 1974 in the Contribution of the C	GREENWOOD, MS
LOTS 3-8 ELOCK 22 11641 MERRY ADDITION 121 LONGING 1 122 LONGING 1 123 T 6 8 BLOCK 18 11642 MCSHARE ADDITION 112, 214, 214, 1/2, REAR TAFF PARCEL RO, 1 [0015012601000  LOTS 1-4 BLOCK 12 11643 MCSHARE ADDITION 116, 120 2 118 LAST SCOTT 6 604 6 608 AW 0 PARCEL RO, 10015012800100  LOTS 15-18 BLOCK 4 MENTY INGTON ADDITION 124, 126, 127 LAST SCOTT 144, 126, 127 LAST SCOTT 15-18 BLOCK 4 MENTY INGTON ADDITION 124, 126, 127 LAST SCOTT 124, 126, 127 LAST SCOTT 125, 126, 127 LAST SCOTT 126, 126, 127 LAST SCOTT	4901 MCWIL-	多点数型型型的14分钟的	128 COUNTRY
212.214.214 1/2 REAR TAFT	JACKSON, MS	128 COUNTRY CLUB DRIVE	CLUB DRIVE GREENWOOD, MS
	4901 NCWIL-	Entropy to the control of the contro	38930
MCSHANE ADDITION	LIE CR-# 802 FANCHER, DONALD'E ET UX JACKSON, MS	LOT 12 BLOCK 2 MADISON 11682	128 COUNTRY CLUB DRIVE
604 6 606 AVE G	39206	PARCEL NO: 08411041000800	GREENWOOD MS
	4901 NCWIL- PANCHER, DONALD E ET UK	હું લેવા કર્યું છે. એ પાર્ટિમાર્ગ ૧૯ પાર્ટિસ કર્યા છે. જે કર્યા કર્યા હતા કર્યા છે. તે કર્યા કર્યા કર્યા છે. ક ત્રાંત્ર કર્યા કર્યા કર્યા કર્યા કર્યા કર્યા કર્યા કર્યા છે. જે કર્યા કર્યા કર્યા કર્યા કર્યા કર્યા કર્યા કર્ય	38930
WHITTINGTON ADDITION	LIE CR-#802	ADDITION	CLUB DRIVE GREENWOOD NS
1009 & 1011 ROOSEVELT	JACKSON, MS 39206		38930
ALL BLOCK DESC IN OR 105	PANCHER, DOMALD E ET UX	LOT 1 BLOCK 18 11685 WILLIAMS ADDITION	128 COUNTRY CLUB DRIVE
PG 458 BLOCK 30	LIE CR-4602 JACKSON, MS		GREENWOOD, MS
PARCEL NO: 10015014201700	39206	SOO THIRD AVE NO. PARCEL NO: 10114012500100	
WHITTINGTON ADDITION 124,126,1134,110 WEST STONE 1009 & 1011 RODSEVELT PARCEL NO 10015014001100  ALL RICCK DEEC IN DB 105 1645 pc 450 BLOCK 10 WHITTINGTON ADDITION PARCEL NO 10015014201700 30° FROMTING ON HOWARD ST. 11646 8 655 EAV ITS HORTHERN BOURDARY LIME LOCATED 50° SOUTH OF MORTHERN BOURDARY LIME LOCATED 50° SOUTH OF MORTHERN BOURDARY LIME LOCATED 50° SOUTH OF MORTHERN	4901 MCWIL- PITEPATRICK ROXIE ET AL LIE CR-#802 JACKSON MS	LOT 13 LESS 20' OFF WEST END 11688 THEREOF BLOCK 76 MADISON	1109 MS AVE GREENWOOD, MS
BOUNDARY LINE LOCATED	JACKSOM, MS 39206	JONES ADDITION 919 4 921 BROAD STREET	38930
SOURCE LINE LOCATED  SO' SOUTH OF MORTH SOURDARY LINE OF LOT 23 BLOCK 9 HERRY ADDITION 719 HOWARD STRET PARCEL BO 10015014900300	gattittige i falkstille en sjæle en i 1900. Ottorine en allettige et trekke en en en e	30° X 150°	ta in a said
PARCEL BOY 10015014900500		自然和佛教的 一种心,从此是有种的	
LOT 23 LESS 80 NLS X 65 2 11647	4901 NCWIL-	LOT 14 BLOCK 76 MADISON- 11689	
EAW IN NW CORNER BLOCK 9	LIE CR-#802 JACKSON, MS	PARCEL NO: 10114022202000	38930
721,721 1/2,723,725 6 725 1/2 6/2	39206 PLENING, EUGENE ET UX	LOT 4 11242	RT 2 BX 342 MINTER CITY
LOT 23 LESS 80 NS X 657 11647 EAM NA NA CORMER BLOCK 9 HEMRY ADDITION 721,721 172,723,725 6 725 1/2 HOMARD STREET PARCEL 80 1 10015014900600 22	The state of the s	65' X 156 2' IRREGULAR PARCEL NO: 0102G000001G00	MS 38944
# 1/1 LOT 18 BLOCK 7 HERRY 11598	4901 MCWILC		

		1089-22-10 Contract				44.7838.77	- Table	UQ
	BRADY, ETHEL LEE	LOT 10 LESS 9° OFF WEST SIDE THERE OF BLOCK 1 JOHNSON		WHOSE POST 4.3. OFFICE AND STREET AD-	1107		7001710W-8655 311,311 1/2,3 315 1/2,317, HENRY PARCEL NO: 1	13 13 1/2,315 1 317 1/2 WEST 0011021800100
		SURVEY ADDITION 313 YOUNG PARCEL NO: 08510043101400		DRESS ARE UNKNOWN AFTER DILI- GENT SEARCH AND INQUIRY	CORMWALL, (LE)	SHIRLEY MC	LOTS 2 & 3 BL ADDITION 807 & 809 PUL 217,217 1/2,2 6 225 WEST GI	70N, 215, 215 1/2 21, 223, 223 1/2
	BROOKS, JOHN ET UX	2 PARCELS OF LAND 50' X 75' 1110 DESC. IN DEED BOOK 217 PG 636 AND 658 S19 719 RIW		RT 1 BX 116 ITTA BENA,MS 38941	CORNWALL,	SHIRLEY HC	PARCEL NO: 1 LOTS 15 & 16 WHITTINGTON A	0014021200100 BLOCK 11
	Sur.	PARCEL NO: 09619020200900			CORNWALL.	SHIRLEY NC	PARCEL NO: 10 LOT 12 & LOT	015040201000
	BROWN, ALBERTA WEST	BO' OFF WEST END LOT 10 115: DESC IN DEED BOOK 94 PG 271 BLOCK 60 MADISON JONES ADDITION 309 AVE L		309 AVE L Greenwood, MS 38930	(LE)		WHITTINGTON A	BLOCK 21 DDITION ZE STREET
	BUFORD, ANNIE H	PARCEL NO: 10114021200600 LOT 5 HCGEOY ADDITION NO 1 119	95	111 MORGAN	(LE)	SHIRLEY MC	15' X 25' IN LOT 1 DESC IN BLOCK 23	NW CORNER OF OB. 73 PG 509
	CARPENTER, HENRY	111 HORGAN LANE PARCEL NO: 09620031601900  LOT 1 LESS 47' OFF MORTH: 117:		ITTA BENA,MS 38941 700 AVE E	000000444		PARCEL NO: 1	DDITION 0015040901000 9 LAMAR ADD
		SHOW THE STATE OF STA	: 4	GREENWOOD, MS 38930	(LE)	•	318 SENICA #2	A414011401100
	CARTER, ISIAH JR ET UX	LOT 9 HILES HOME SUBDIVISION 111	95	RT 2 BX 331A		SHIPLEY MC	1211 & 1213 3	7] LAMAR ADD
	CHAU, CHARLES & R GUY	PARCEL NO: 0102000001500 A TRACT OF LAND DESC IN 1115 DB 216 PG 537 S21 T20 RIE	96	MINTER CITY NS - 38944 2206 BRO- WNING RD	French (		PARCEL NO: 1	0114011601100
		DB 216 PG 537 S21 T20 R18 RT. 3 GREENWOOD PARCEL NO: 06521000000800	, v.	WNING RD GREENWOOD, NS 38930	(LE)	SHIRLEY MC	LOT 11 BLOCK 412 & 414 BON PARCEL NO: 10	TIAMAR ADD ) 18 LAME   14011601300
	CLARK, CHARLES L ET UK	LOT 18 SECOND CHAPMAN 1156 SUBDIVISION PARCEL NO: 08401020201600	47? \$3	118 GRENADA LANE GREENWOOD MS	CORNWALL.	SHIRLEY MC	LOT 35 BLOCK 1001 EASTLAND	PEASTLAWN ADD
	CLARK, CHARLES LEE	LOT 20 SECOND CHAPMAN 1 115	48	38930 118 GRENADA	CORRWALL	SHIRLEY MC	LOT 4 BLOCK (	100
	ET UE	PARCEL NO: 08401020201500		GREENWOOD, MB			PARCEL MOI	
si Sul	CLARK, CHARLES LEB	LOT 16 SECOND CHAPMAN 115 SUBDIVISION SI TIPN RIE PARCEL NO: 08401020201700		118 GRENADA LANE GREENWOOD, NS 38930	CORNWALL,	SHIRLEY NC	ADDITION - 60	12 MADISON JOHES 1 15,605 1/2 4
	CLARK, FREDRICK B	45'OFF EAST END LOT 24' 116' BARRENTINE & MCCAIN ADDITION 45' X 60' PARCEL NO: 10114020200300' St. 2	19	BOX 1806 GREENWOOD, NS	CORNWALL, MCVAIR	SHIRLEY	401 6 403 AV	114021900400 BLOCK 2 1 1008 510041500800
	CLARK, WILLIAM B. ET UK	SO' X 125' LOT IN S 1/2 OF 116' SE 1/4 LYING MORTH OF CARROLLTON AVE & SOUTH OF LIFTING RAILROAD SII TIPH RIE 2009 CARROLLTON AVE	21	PO BOX 204 SIDON, NB 18954	CRIGLER,	una Trin	BIL FULTON	SIDE OF W 1/2 13 HERRY ADD 015023200200
		PARCEL NO. 08411041500810	4.	BUT IS	entern to	T MORE PER AT (1981)	LOT 3 BLOCK PARCEL NO: 0	O PEEL ADDITION 1 509042000300
	CLAY, JARES JR. ET UX	WI/7 OF LOT 8 LESS 25' OFF. 1162 M END THEREOF BLOCK 29' HENRY ADDITION 25' X 75' 220 MCLAURIN PARCEL NO: 10015011101000	3	1904 BASKET GREENWOOD, NS 38930		L MRS ET AL	LOT 1 BLOCK	PEEL ADDITION 1
	CLAY, JOSEPH G ET UX	1	23	102 ROBERT			PARCED NO:	
		LOT 2 SLOCK 2 LITTLE SEND 116 PLANTATION ADDITION 100' X 199 700 ROBERT E. LEE PARCEL NO: 08503021300300		E. LEE DR. GREENWOOD, MS 38930	CRUMP, H	L HRS ET AL	W 1/4 OF THAT DESC AS 1019 CLAIBORNE ST	CERTAIN TRACT 1 25' SOUTH OF 1 IN 5W CORNER 1VISION LOT 13
	COLEMAN, H. L.	THAT PART OF E 1/2 OF SE 1/4 1120 LYING SOUTH OF CENTER OF QUIVER RIVER AS DESC IN DB 123 PG 405	A 1	BOX 122 SCHLATER, NS 38952		27.4 apr.	DESC IN DB 5	PG 345 AS DEVISE 6, PG 285 ARREG TRACTS MORTH
	Control of the Contro	LESS ROAD 1.5 ACRES			CURTIS,	IOSEPH DR ET AL	O 23 ACRE TH SW CORNER OF	CT OF LAND IN 1 SE1/4 BOUNDED ON BY RAILROAD &
	COLERAN, H. L.	W 1/2 LESS PART DESC IN 1120 DB 216 PG 596	04	BOX 122 SCHLATER, MS	1004	12 11 22 1 12 11 22 1	ON SOUTH BY	UBLIC ROAD BREG
Å.		VAIZ LESS PART DESC 180  112  128 216 FO 698  228 721 R2W  LESS ROAD J.O ACRES PARCEL NO. 05128000000300  PART OF THE M 1/2 OF THE  112 RE 1/4 OF THE ME 1/4  112 RE 1/4 OF THE ME 1/4		38932			PARCEL NO. 0	2619041300920
	COLEMAN, H. L.	PART OF THE N 1/2 OF THE RE 1/4 OF THE NE 1/4 SJO T21 R2W	09	BOX 122 SCHLATER,MS J8952	1201624		MC SHANE ADD	39 BLOCK 31 ITION
	F	830 T21 R2W LESS ROAD 0.3 ACRES PARCEL NO: 05230000000220 W 1/2 OF HW 1/4 LESS LEFLORE 112		38952			PARCEL NO:	7817-0485 0015013000800
	COLEMAN, H. L.	W 1/2 OF HW 1/4 LESS LEFLORE 112 COUNTY HWY AS DESC IR DB 123 PG 405	10	BOX 122 SCHLATER, MS 38952	entib, di	AMERICA ST. UK	31. AIDE OLL	ENTIRE S/SIDE (6 BLOCK 64
	CORNWALL, 5 N	COUNTY MAY AS DESC IS DB 131 PG 405 S31 T21 R3W PARCEL NO: 05231000000200 25' OFF SOUTH SIDE OF THE 116 H 1/2 OF LOT 18 BLOCK 7 HERRY ADDITION 707 COTTON STREET 707 COTTON STREET 708 COTTON STREET	Alter	4901 10001	DOLLISON	BETT B	PARCEL NO:	RT: 0015022100100 BBD ING SUBDIVISION .1
		N 1/2 OF LOT 18 BLOCK 7 HENRY ADDITION 707 COTTON STREET	4	LIE CR-# 602	A		PHASE 1 PARCEL NO:	8308040103600
	CORMALL, S M	PARCEL NO. 10015021800200	35	1901 NCVIL	DOLLISON	JUANITA	LOT 30 BROWN PHASE 1 PARCEL NO:	THG SUBDIVISION 1
	CORNELL, S.M.	ALL BLOCK 26 116 MINISTREET PARCEL MO. 10015021800200), 116 MINISTRETON ADDITION 301, 303 & 303 SOUTH STREET	•	LIE CR-0 802 JACKSON, MS	DONELSON,	FRANK ET UK	LOT 13 BLOCK HALET WEST D	08308040103000 0 Per 1 1 1 1 1 1 1 1 1 1 1 1 1 1 1 1 1 1 1
	the state of the s					* * * * * * * * * * * * * * * * * * * *		ERA 1

5	0	1 To	ie ca lege	<b>1</b>			198	
7	311,311 1/2,313,313 1/2,315	J	ACKSON, MS	LENTING? HATE: 8	SUBDIVISION NO 1		DRIVE	
	HENRY 317 172 WEST	3	9206		526 TAYLOR DRIVE 70° X 140'		GREENWOOD, MS	
	PARCEL NO: 10015021800100	4.1			PARCEL NO: 08509010809100		20320 -	
	ADDITION		901 MCWIL-	FLOWERS, CLARENCE	THAT PART OF LOT 12 AS DESC	11691	410 OAK	
	807 & 809 FULTON, 215, 215 1/2 217,217 1/2,221,223,223 1/2	J	ACKSON, MS	:	IN DB 140 PG 153 18° E & W X 47° N & S - BLOCK 62 MADISON JONES ADDITION		GREENWOOD, MS 38930	
	PARCEL NO: 10015073200100	•			619 BROAD			
		1650 4	901 MCWIL- IE CR-#802		PARCEL NO: 10114021900800			
	1101,1103 & 1105 ROOSEVELT PARCEL NO: 10015040201000	J	ACKSON, MS	GARDNER PERCY WING- FIELD	LOT 4 LESS 25' OFF WEST END BLOCK 51 MADISON JONES ADDITION	11717	716 HOWARD GREENWOOD, MS	
:	345		901 MCWIL-		PARCEL NO: 10114021601300		38930	
	OFF SOUTH END BLOCK 21 WHITTINGTON ADDITION	L	IE CR-#802 ACKSON, MS	GEE, JENNIE MAE ET AL	LOT 1 LESS 7' OFF NORTH END BLOCK 21 HENRY ADDITION	11722	316 AVE P	
:	221 4 221 MCGEE STREET		9206		316 AVE F PARCEL NO: 10015010300200		GREENWOOD, MS 38930	
. :	15' X 25' IN NW CORNER OF 1: LOT 1 DESC IN DB 73 PG 509	1652 4 L	901 MCWIL- IE CR-#802	GEE, JENNIE HAE ET AL	LOT 8 BLOCK 2 HCSHANE ADD	11723	316 AVE P	
	BLOCK 23 WHITTINGTON ADDITION	J	ACKSON, MS 9206	333, 33,	125 WEST MCLAURIN PARCEL NO: 10015011700900		GREENWOOD, MS	
i	PARCEL NO: 10015040901000		· • • • • • • • • • • • • • • • • • • •	GILBERT, ROSE BROWN	(DAVIS NELA ESTATE)	11252	WHOSE POST	
	LOT 13 BLOCK O LAMAR ADD 1	1653 4 L	901 MCWIL- IE CR-#802		W-1/2 OF S 1/2 LOT 12 BLOCK 11 VARDAMAN ADD		OFFICE AND STREET AD-	
	318 SENICA 62 318 1/2 SENICA 55 PARCEL NO: 10114011401100		ACKSON, NS 9206		PARCEL NO: 12420040400700		DRESS ARE	
;	LOT 15 BLOCK 7 LAMAR ADD 1: 1211 & 1213 JORDAN	1654 4	901 MCWIL-			* 1/2 * 1/2	AFTER DILI- GENT SEARCH	
	PARCEL NO. 10114011601100		IE CR-#802 - ACKSON, MS	Services (MATE)		e de la composição de la c	AND INQUIRY	
1		. 3	9206	GILL, ELEANOR DULIN	LOT 13 LESS 55' OFF NORTH END BLOCK 17 HOWARD ADD	11724	WHOSE POST	
	LOT 11 BLOCK TLAMAR ADD 11	L	901 MCWIL- IE CR-#802		402 CHURCH PARCEL NO: 08510033100600	s But or	STREET AD- DRESS ARE	
	PARCEL NO: 10114011601300	. J.	ACKSON, MS 9206	jaga di Kalender ayak Kalendari	a for a grant production for the	4500	UNKNOWN AFTER DILI-	
	LOT 35 BLOCK TEASTLAWN ADD 11 1001 EASTLAWN DRIVE		901 KCWIL-	Charles a hazar ha	ka silan addi. Karigo a general a shekarin maga		GENT SEARCH AND INQUIRY	
	PARCEL NO: 10114012801500	J	IE CR-#802	GOLDEN DELIA SAMPLE	LOT 11 BLOCK 4 LAMAR ADD	11725	1207 CARVER	
	LOT 4 BLOCK 6 A 1	. 3	320P	ET AL	1207 CARVER 50' X 100' PARCEL NO: 10114011901400		GREENWOOD, MS 38930	
	LOT 4 BLOCK 6 CT. AL. 1: PEEBLES ADDITION	1659 4 L	901 HCWIL- IE CR-#802	GEORGE MERRITT TAX CO.	A PARCEL OF LAND SOUTH OF	11266	BOX 568	
	PEEBLES ADDITION PARCEL NO: 10114020900500	3	ACKSON, MS 9206		A PARCEL OF LAND SOUTH OF LOT 126 LAKEVIEW SUB #4 PARCEL NO: 10124040104408	<b>有效数</b> 。	MERIDIAN, MS 39302	
	LOT 6 BLOCK 62 MADISON JONES 1. ADDITION - 605,605 1/2 6	1660 4	901 HCWIL-	GEORGE HERRITT TAX CO.	40' X 100' IN LOTS 9 & 12	11762	BOX 568	
	ADDITION - 605,605 1/2 6 607 1/2 REAR AVE K	L Lugar J	ACKSON, NS	·····································	BLOCK 63 MADISON JONES ADD		MERIDIAN, MS 39302	
	607 1/2 REAR NUE X PARCEL NO: 10114021900400  LOT 1, 2 & 3 BLOCK 2  A01 & 403 AVEA  PARCEL NO: 06510041500800	3	9206	and the state of the state of	717 BROAD PARCEL NO: 10114022001300	WAS	The second of the	
	HONEILL ADDITION	1661 4 L	901 MCWIL- IE CR-8802 ··	GEORGE MERRITT TAX CO.	LOTS 7 & 8 BLOCK 2	11802	BOX 568	: '
	401 & 403 AVE A PARCEL NO: 08510041500800	3	ACKSON,MS 9206		JOHNSON SURVEY ADDITION 310 STEPHENS, 201 & 207		MERIDIAN, MS 39302	
	251 000 00000000000000000000000000000000	1096 8	11 PULTON	and the state of t	YOUNG PARCEL NO: 08510043001400	en el altre de la	eria.	
	LOT 6 BLOCK 13 HERRY ADD 811 FULTON PARCEL NO: 1015033200200	. G	REENWOOD, MS	GEORGE MERRITT TAX CO.	LOT 6 BLOCK 24 HERBY AND STORE	11000	DOY EED	
			in the property of the first	<b>被</b> 的补充。	50° X 100°	Angel William	MERIDIAN, MS 39302	
	LOT 3 BLOCK 10 PEEL ADDITION 1 PARCEL NO: 08509042000300	1097 2 A	921 HWY 82E		PARCEL NO: 10015011000300		lan Alla	:
	PARCEL NO: 01509042000300	3	REENWOOD, MS	GEORGE MERRITT TAX CO.	310 W. MCLAURIN	lighter of	MERIDIAN, MS	}
•	LOT 1 BLOCK S PEEL ADDITION 1 PARCEL NO: 08509042100200		921 HWY 82E	A transportation of the contract of	AVMCST NO: 10012011001000	ar indicate .	39302	; -
	PARCEL RD: 08509042100200	Ĝ	PT 12D REENWOOD, NS	GREENWOOD LEFLORE REALTY	LOTS 15 & 16 BILLUPS ADD	11728	BOX 1381	•
	W 1/4 OF THA CERTAIN TRACT 1		8930		PARCEL NO: 08509010300600		GREENWOOD, NS 38930	
	DESC AS 1019 25' SOUTH OF CLAIBORNE STE'IN SW CORNER OF LEGAL SUBJIVISION LOT 13	2007 Z	PT 120 REENWOOD, NS	GRIGGS, CHARLES J	LOT 25 BLOCK 1	11269	335 CENTER ITTA BENA, MS	
	OF LEGAL SUBDIVISION LOT 13 DESC IN DB 51 PG 145 AS DEVICED	3	8930	of Equipment	J35 CENTER STREET PARCEL NO: 09619041201800		38941	
	DESC IN DB 51 PG 145 AS DEVISED IN WILL BOOK 6, PG 285 S10 T19 RIZ KIRREG TRACTS NORTH			HAINES, TERRY M	LOT 11 BLOCK 15 WAGNER	11272	BOX 201	ļ
	OF YAZOO RIVER		maria mayor figili		PARCEL NO: 10114041401400	55 (1944) II.	LOUISVILLE	
	O 23 ACRE TRACT OF LAND IN . 1	1219 1	011 DEWEY		LOT 29 BLOCK 1 PASTLAND	11730		ŧ
	SW CORNER OF SE1/4 BOUNDED ON NORTH & WEST(BY RAILROAD & ON SOUTH BY PUBLIC ROAD S19 T19 RIW WEST 196 X 127 X ERREG	``` <b>`</b>	8930		ADDITION		GREENWOOD, MS	
	519 T19 RIW 100				The second of the second section of	No all	al a consideration to	•
	LWKCEP WO. 03013041300350		al si i sa sa jili a	TOTAL DODAGE CONTIGUE	50° OFF SOUTH END LOTS 4, 5	11770	715 AVE K	
	PART OF LOTS 6 5 7 DESC IN 1 DB 113, PG 159 BLOCK 31 HC SHAME ADDITION 04-29881 PB17-0488	1671 1	330 KAIN		MADISON JONES ADDITION			1
		3	8930	4.20	707 AVE K PARCEL NO: 10114022600400	3		. ·
	PARCEL NO: 10015013000800 W 1/2 LOTS 23 6 LESS 1			HARRIS, MARY OLA	LOT 22 BLOCK 3	11280	342 MITCHELL	
	W 1/2 LOTS 23 6 6 LESS 1 21' WIDE OFK ENTIRE S/SIDE OF W 1/2 LOT 6 BLOCK 64	1672 6 G	11 W. HENRY REENWOOD, MS		WESTFIELD PLACE ADD		ITTA BENA, KS 38941	•
	OF W 1/2 LOT 6 BLOCK 64 HENRY ADDITION	3	8930		PARCEL NO: 09619040202900			٠,
	HERRY ADDITION 611 WEST HERRY PARCEL NO: 10015022100100			HARRIS, ROSETTA W	LOTS 1 & 2 BLOCK 9	12005	406 RISING	1. 4
	1. ROISIVIDEUS DAIPHONE SE TOL	1227 4	362 KING CR	逐步的 新物品	PARCEL NO: 09620030305800		GREENWOOD, NS 38930	1.
	PHASE 1 08308040103600	3	REENWOOD, MS 8930	HARRIS, ROSIE M	LOT 98 TWIN LAKES BAST SUBD		217 VALLEYDR	
	LOT 30 BROWLING SUBDIVISION 1	1228 4	358 KING CR		PART NO 3		GREENWOOD, MS	
	PARCEL NO: 108308040103000 -4-12	Service 🖁	REENWOOD, MS 8930		PARCEL NO: 08412040600900	THE PARTY	ederly in A	100
	LOT 13 BLOCK (THE PARTY NEST ENTERNMENT ENTE	1995 22 Hi	E1 E. GRAND	- 18 18 18 18 18 18 18 18 18 18 18 18 18		nere lead	ing Addition of	p that
		n •		a meta alam da kanan da kanan Banan da kanan da ka	See I	10 <b>9</b> 81	e on haffa 12	

### 51

### Public Notice

Continued 4	<u>ivolice</u>				- 1
Continued from page 1	2	, ,		1	BLOCK 2 HOWARD ADDITION
AYS, ARCHIE TRUST	LOTS 5 & 6 BLOCK 6 EOA ADD	11288	WHOSE POST	*	18 K 67 107 HOWARD PARCEL NO: 08510031700900
TATE	100' X 150' 2237 TAFT AVE PARCEL NO: 09917011301000		OFFICE AND STREET AD- DRESS ARE	METCALF, MATHANIEL, JR.	LOT 15 SLOCE 10 LANAR ADD
			UNKNOWN AFTER DILI- GENT SEARCH	. *	49° Z 100° -7 1221 HOLLOWAY, PARCEL NO: 10114011302200
. :	**		AND INQUIRY	MISS MOVING & STORAGE -	LOT 10 BLOCK 5 GREENWOOD LEFLORE INDUSTRIAL PARK 521 T19 RIE
(PHILL, LOUIS	NORTH 1/2 LOT 5 BLOCK 6 PEEBLES ADDITION 50' X 70' - 304 ELM STREET PARCEL NO: 10114020900600	11733	RT 3 BX 96 WINDNA, MS 38967	MONTGOMERY, GERALD	PARCEL NO: 10021010500100
CPHILL, LOUIS	A PART OF LOTS 2 & 3 DESC	11735	415 BARREN		IN 8 L 11 DESC IN DB 199 PG 494 & DB 200 PG 117
grants or established to the	IN DB 205 PG 492 BLOCK 7 PEEBLES ADDITION 318 A, B & C ASH STREET PARCEL NO: 10114021000200		GREENWOOD, MS 38930	HOSES, HAGGILEAN &	PARCEL NO: 08608040900400
PHILL, RICHARD SR	THE SOUTH 2 ACRES IN THE	11290	WHOSE POST OFFICE AND	STEVE	PLOOD LEVEE DESC IN DB 178 PG 476 ALCOK I NCHELL ADD 311 WALKER 47 PARCEL HO: 08510041401200
The second secon	OF W 1/2 OF SE 1/4 S20 T19N R2E		STREET AD- DRESS ARE	MASH, HORACE ET UE	PARCEL NO: 08510041401200 LOT 3 RISING BUN ADDITION
	PARCEL NO: 10220040201010	1.7%	UNKNOWN AFTER DILI- GENT SEARCH		NO 4A PARCEL NO: 10533030802500
	and the first season of the season	****	AND INQUIRY	MATIONS, LOWERY DEAN	LOT 256 LAKEBEND ESTATES SUBD 75' X 125'
DRIX, JOHNNY L ET UX	7' OFF THE EAST SIDE	12010	704 THURMAN ITTA BENA,MS 38941		DADCET NO. 10124020101400 17 65
44 4 23	KIMBROUGH WEST OF DSRR PARCEL NO: 09620031800620	$(v_i)_{i=1}^{n}$		RATIONS, LOWERY DEAM	LOT 255 LAKEBERG ESTATES
NY, WILLIE	PART LOTS 1 2 6 3 BLOCK 3	11741	324 STEPHENS		PARCEL MO: 10124030101500
A Company of the Comp	JOHNSON SURVEY ADDITION J25 STEPHENS PARCEL NO: 08510042902100		GREENWOOD, NS 38930		
LIMAN T L	25' OFF SOUTH END OF NORTH 50' LOTS 5 & 6 BLOCK 7	11315	WHOSE POST	MATIONS, LOWERY DEAR	LOT 254 LAREBEND ESTATES SUBD 75' X 125' PARCEL NO: 10124030101600
	MARTIN ADDITION PARCEL NO: 13336040400400		OFFICE AND STREET AD- DRESS ARE		24 pa 4 pa
1 250	and the second s		UNKNOWN AFTER DILI- GENT SEARCH	HATIONS, LOWERY DEAM	LOT 189 LAKEBEND ESTATES SUBD 59' X 134' X IRREG
			AND INQUIRY		PARCEL BO: 10124030105000 (6)
MAN, SOLOMAN	LOT 7 & 15' OFF M SIDE LOT 10 BLOCK 16 DOUGLAS ADD PARCEL NO: 08510042500300	11753	8 B.OSBORNE 405 WALTHALL GREENWOOD, MS 36930	NATIONS, LOWERY DEAM	LOT 160 LAKEBEND ESTATES SUBD 75' X 125' X IRREG
MES, LAWRENCE EDWARD	02-06-73 WB13-0283 12-27-74 WB14-0229	11755	321 AVE G GREENWOOD, NS	· · · · · · · · · · · · · · · · · · ·	PARCEL NO: 10124030105100
	LOT 11 LESS 50' OFF EAST END BLOCK 27 HENRY ADDITION 321 AVE G PARCEL MO: 10015010600800		38930	MATIONS, LOWERY DEAN	LOT 197 LAKEBEND ESTATES SUBD 75' X 125' PARCEL NO: 10124030105200
MES, LAWRENCE EDWARD	02-06-73 WB13-0283	11756	321 AVE G		
	12-27-74 WB14-0229 50' OFF EAST END LOT 11 : BLOCK 27 HENRY ADDITION		GREENWOOD, NS 38930	MATIONS, LOWERY DEAM	SUBD 73' X 139'X IRREG PARCEL NO: 10124030105300
	PARCEL NO: 10015010600900				
PE LAND, INC.	PART OF A 28.813 ACRE TRACT OF LAND IN THE N 1/2 LYING EAST OF ROAD LESS 50'	11144	3860 RIDGE- WAY PARKWAY SUITE 725	MATIONS, LOWERT DEAM	LOT 185 LAKEBEND ESTATES SUBD 55' X 187'X IRREG
and the second	SQUARE LOT IN NW 1/4 529 T21 R2W PARCEL NO: 05229000000110		MEMPHIS, TH		PARCEL NO: 10124030105400
E LAND, INC.	THAT PART OF A 28.813 ACRE	11059	3866 RIDGE-	MATICHS, LOWERY DEAM	LOT 216 LAKEBEND ESTATES
	TRACT LYING IN THE SW 1/4 EAST OF ROAD S20 T21 R2W PARCEL NO: 0332000000110		WAY PARKWAY SUITE 725 MEMPHIS, TM		EUED 125' X 90'X 1RREG PARCEL MO: 10124030200100
E LAND, INC.	A 1.015 ACRE TRACT OF LAND	11491	5668 RIDGE-	MATIORS, LOWERY DEAR	LOT 213 LARREND ESTATES
	LYING IN THE RW 1/4 WEST OF ROAD 529 T21 R2W PARCEL RO: 05229000000140	•	WAY PARKWAT SUITE 725 MEMPHIS, TW		SUBD 74" X 123" PARCEL NO: 10124030200200
PHAN, DOROTHY N	S 1/2 LOT 9 & ALL LOT 12 BLOCK 1 MCSHANE ADDITION PARCEL NO: 10015011602100	11760	528 AVE H GREENWOOD, MS	MATICHS, LOWERY DEAM	LOT 214 LAKEBEND ESTATES SUBD 74° X 125°
CKSON, CHARLES ARTHUR	LOT 2 BLOCK 84 CONGRESS	11763	38930 1201 MS AVE		PARCEL NO: 10124030200300
* * * * * * * * * * * * * * * * * * * *	HEIGHTS TO HEMRY ADDITION 50' X 138' PARCEL NO: 10015030600610		GREENWOOD, MS 38930	NATIONS, LOWERY DEAR	LOT 213 LAKEREND ESTATES
CKSON, MARY BELL	A LOT 75' X 50' SITUATED IN LOT 2 DESC IN DB 153 PG 339	11323	RT 1 BX 118	and the second second	PARCEL MO: 10124030200400
	GREER COLLEGE SUBD S19 T19 RIW PARCEL NO: 09619020101700	<u>.</u>	38941	NATIONS, LOWERY DEAR	LOT 205 LAKEBEND ESTATES
EEMS, JOHNNY L ET AL	LOTS 67 & 68 RISING SUN ADD	11324	114 BOYD CR GREENWOOD, MS	,	SUBD 75' X 125'
	MO 2 104 X 123 X IRREG PARCEL MO: 10533030405500		38930		
EEMS, JOHNNY L ET UX	LOT 66 RISING SUN ADD #2 PARCEL NO: 10533030405700	11325	114 BOYD CR GREENWOOD, MB 38930	NATIONS, LOWERY DEAN	LOT 204 LAKEBEND ESTATES SUBD 75' X.125'



### Commonwealth, Greenwood, Miss., Thursday, July 14, 1994—Page 13

				3 19
BLOCK 2 HOWARD ADDITION 18 x 67 107 HOWARD PARCEL NO: 08510031700900	38930	PURNELL, JERRY	PART LOT 3 DESC IN DB 55 1186 PG 85 BLOCK 51 HENRY ADD 406 COLLEGE ST. 603.605,607 4 611 W. CHURCH ST.	5 506 DEWEY GREENWOOD, MS 38930
	•	•	PARCEL NO. 10015020500300	
LOT 15 BLOCK 10 LAMAR ADD 11828 49' X 100' 1221 HOLLOWAT PARCEL NO: 10114011302200	1221 HOL- LOWAY GREENWOOD, MS 38930	PURNELL, JERRY	SUBDIVISION C OF LOT 1 1186' BLOCK 52 HENRY ADDITION 709 CHURCH	GREENWOOD, MS 38930
LOT 10 BLOCK 5 GREENWOOD 11833 LEFLORE INDUSTRIAL PARE 521 T19 RIE PARCEL BO: 10021010500100	1500 EAST COUNTRY CLUB JACKSON, MS 39209	PURNELL, JERRY	PARCEL NO. 10015020701400 LOT 5 BLOCK 71 HENRY ADD 1186 606 £ 606 1/2 WEST HENRY PARCEL NO. 10015021100600	GREENWOOD, NS 38930
A PARCEL OF LAND SITUATED 11560 IN 5 L 11 DESC IN DB 199 PG 494 & DB 200 PG 117	RT 3 BOX 48 GREENWOOD, MS 38930	PURMELL, JERRY	LOT 7 BLOCK 57 HENRY ADD 1186 607 APT. A & B HENDERSON PARCEL NO. 10015021300500	506 DEWEY GREENWOOD, NS 38930
PARCEL NO: 08608040900400	311 WALKER	PURNELL, JERRY	50' OFF SOUTH END LOT 3 1187	GREENWOOD, MS
PG 476 BLOCK 1 MCMEILL ADD	GREENWOOD, NS 38930		610 HOMARD A, B & C; 612 & 614 HOMARD, APT. A & B PARCEL NO. 10015021500600	38930
PARCEL NO: 08510041401200 LOT 3 RISING SUN ADDITION 11393	3D6 STONE	PURNELL, JERRY	LOT 14 4 S 1/2 LOT 11 1187: BLOCK 59 HENRY ADDITION 713 DEWEY	506 DEWEY GREENWOOD, HS 38930
MO 4A PARCEL NO: 10533030802500	GREENWOOD, MS 38930		PARCEL NO. 10015022000400	i sana sa sa
LOT 256 LAKEBEND ESTATES 11153 SUBD 75' X 125' PARCEL NO: 10124030101400	B19 PICKENS INDUSTRIAL	PURNELL, JERRY	LOT 1 LESS 66' OFF WEST END 1111: BLOCK 64 HENRY ADDITION PARCEL NO. 10015022100900	GREENWOOD, KE
	DR. SUITE 1 MARIETTA,GA 30062	PURMELL, JERRY	66' OFF WEST END LOT 1 11116 BLOCK 64 HENRY ADDITION 605 W. HENRY	506 DEWEY GREENWOOD,MS 38930
LOT 255 LAKEBEND ESTATES 11154 SUBD 75' X 125' PARCEL NO: 10124030101500	819 PICKENS INDUSTRIAL DR. SUITE 1	PURNELL, JERRY	PARCEL NO. 10015022101000 LOT 12 & 10' OFF SOUTH SIDE 11872	
	MARIETTA, GA 30062		LOT 9 BLOCK 41 HENRY ADDITION : 920 CORNER OF FULTON 4 PALACE	GREENWOOD, MS 38930
LOT 254 LAKEBEND ESTATES 11155 SUBD 75' X 125'	819 PICKENS INDUSTRIAL	<u></u>	310 & 312 JACKSON PARCEL NO. 10015023400200	
PARCEL MO: 10124030101600	DR. SUITZ 1 MARIETTA,GA 30062	PURNELL, JERRY	LOT 8 BLOCK J OAK GROVE TO 11873 HENRY ADDITION 1006 MISSISSIPPI AVE PARCEL NO. 10015024300800	506 DEWEY GREENWOOD, MS 38930
LOT 189 LAKEBEND ESTATES 11156 SUBD 59' X 134' X IRREG	819 PICKERS INDUSTRIAL	PURNELL, JERRY T.	SUBDIVISION B LOT 1 LEGS 11874	506 DEWEY
PARCEL BO: 10124030105000	DR. SUITE 1 MARIETTA,GA 30062	The second secon	25' OFF SOUTH SIDE OF BLOCK 52 HENRY ADDITION 406 WILLIAMSON PARCEL NO. 10015020701200	GREENWOOD, MS 38930
LOT 188 LAKEBEND ESTATES 11157 SUBD 75' X 125' X IRREG PARCEL BO: 10124030105106	819 PICKENS INDUSTRIAL DR. SUITE 1 MARIETTA, GA	PURNELL, JERRY T.	A LOT DESC IN DB 70 PG 196 11875 BLOCK 71 HERRY ADDITION 600 DEWEY PARCEL NO. 10015021101300	506 DEWEY GREENWOOD, MS 38930
LOT 187 LAKEBEND ESTATES 11158 SUBD 75' X 125' PARCEL HO: 10124030105200	30062 819 PICKENS INDUSTRIAL DR. SUITE 1	PURNELL, JERRY T & EAST	化二氯化二甲基乙二甲基乙二甲基乙二甲基	506 DEWEY GREENWOOD, MS 38930
LOT 186 LANGERND ESTATES 11159 SUED 73' X 119'X IRREG	MARIETTA, GA 30062 819 PICKENS INDUSTRIAL	PURNELL, JERRY T ET AL	W 1/2 OF SE 1/4 LESS 3 AC 11417 RR LESS A LOT 100 X 150 IN S 1/2 OF W 1/2 SE 1/4 DESC	506 DEWEY GREENWOOD, MS 38930
PARCEL NO: 10124030105300	DR. SUITE 1 MARIETTA,GA 30062		IN DB 154 PG 10 BEING LOT 4 OF THE PROPOSED BROWNING ROAD SUBD & LESS A LOT DESC IN DB 154 PG 327 BEING	Bream
LOT 185 LAKEBEND ESTATES 11160 SUBD 55' X 187'X IRREG PARCEL NO: 10124030105400	B19 PICKERS INDUSTRIAL DR. SUITE 1 MARIETTA, GA		LOT 3 PROPOSED BROWNING SUB LESS PARTS SE TRIP RZE LESS 14 4 AC ROAD PARCEL NO. 08308040000100	
LOT 216 LAKEBEND ESTATES 11161 SUBD 125' X 90'X IRREG	MARIETTA, GA 30062 819 PICKENS INDUSTRIAL	RANDLE, ROOSEVELT	LOT 15 BLOCK 22 HENRY ADD 11876 50' X 100' PARCEL NO: 10015010801200	WHOSE POST OFFICE AND STREET AD-
PARCEL NO: 10124030200100	DR. SUITE 1 MARIETTA,GA 30062	in in the second se		DRESS ARE UNKNOWN AFTER DILI- GENT SEARCE
LOT 215 LAKEBEND ESTATES 11162 SUBD 74' X 125' PARCEL NO: 10124030200200	819 PICKERS INDUSTRIAL		Partie of the Section Control	AND INQUIRY
	DR. SUITE 1 MARIETTA,GA 30062	RAY, JOHN L ET UX	LOTS 4 4 5 6 E 1/2 OF LOT 6 12051 BLOCK 1 GREER ADDITION PARCEL NO: 09620020701100	102 GREER ITTA BENA,NS 38941
LOT 214 LAKEBEND ESTATES 11163 SUBD 74' X 125' PARCEL MO: 10124030200390	819 PICKERS INDUSTRIAL DR. SUITE 1 MARIETTA, GA	REAL, ROXIE L. ET VIR	LOT 41' EASTOVER HEIGHTS '11419 SUBDIVISION PHASE 1 90' X 133' PARCEL NO: 10220010404800	4302 M.HIGH GREEMWOOD, HS
LOT 213 LAKEBEND ESTATES 11164 SUBD 74 % 125'	30062 819 PICKENS INDUSTRIAL	ROBINSON, RUSSELL B	PARCEL RO: 10220010000000 LOTS 14 & 15 BLOCK 18 11768 WHITTINGTON ADDITION 425 MCGEE 50' X 100'	219 VALLEY DRIVE GREENWOOD, MS 38930
PARCEL NO: 10124030200400	DR. SUITE 1 MARIETTA,GA 30062		PARCEL NO: 10015040501500	
LOT 205 LAKEBERD ESTATES 11165 SUBD 75' X 125' PARCEL NO: 10124030201200	819 PICKERS INDUSTRIAL DR. SUITE 1	RHODES, LIZETTA	THAT PART OF LOT 1 DESC IN 12052 DB 180 PG 420 MAGRUDER SUBDIVISION 124' X 60'S X IRREG PARCEL MO: 09620030300100	BOX 344 CARROLLTON NS 38917
	MARIETTA, GA 30062	SAFFOLD, MADISON EST	F T M BA 48, N T S IN 11883	ND.P.MEAL PO BX 06523

	100	Salar Sa		200		1	- 32	53	
				"大龙"的门。	•	1900			2
	DERRIES, JOHN DAVID	20' X 200' STRIP LYING EAST	11766	205 E. PARE	7.77	311	10 m	- 4,1	•
		OF THE EASTERN BOUNDARY LINE		38930	MATIONS,	LOWERY DEAR	LOT 203 LAKES	PWD ESTATES	111
		OF LOT 3 BLOCK 40 BOULEVARD AN					SUBD 73' X 12	5.	
		PARCEL NO: 08503031700800					PARCEL NO: 10	124030202400	
	JENNINGS, JOHN WILLIAM	LOT 11 BOWIE ADDITION	11767	207 RIVER	MATIONS,	LOWERY DEAM	LOT 202 LAKES	estates	111
		310 GILLIAM PLACE PARCEL NO: 08509041402100		SIDE DR. GREENWOOD, MS			SUBD 75' X 12	5 · : i	
				38930			PARCEL NO: 10	124030301300	
	JENNINGS, JOHN WILIAM	LOT 163 LAKEBEND ESTATES SUBD	11326	207 RIVER				3.4	
		65' X 185' X IRREG PARCEL NO: 10124040103900		SIDE DR GREENWOOD, MS	MATIONS,	LOWERY DEAN	LOT 201 LAKES	There	111
	•	, , , , , , , , , , , , , , , , , , ,		38930	*		SUBD 75' X 12 PARCEL NO: 10	124030201600	
	JOHNSON, MARY E	LOT 6 WESTGATE SUBD	11330	RT 1 BX 6				2.4	
		116 KENNEDY DRIVE PARCEL NO: 09619040201200		ITTA BEKA, MS 38941	**********			<b>E</b> 8	
					RATIONS,	LOWERY DEAN	LOT 200 LAKES SUBD 75' X 12	PUD ESTATES	111
	JONES, ARCHIE L. ET AL	THAT PART OF A RECTANGULAR TRACT OF LAND IN THE E 1/2	11473	RT 1 BOX 30 ITTA BENA,MS			PARCEL NO: 10	124030201700	
		OF THE NW 1/4 BEING IN LOT 3 GREER COLLEGE SUBDIVISION		38941				100	
		LESS PART TO HIGHWAY LESS			MATIONS.	LOWERY DEAR	LOT 199 LAKE	100	111
		TRACT IN SW CORNER DESC IN DB 264 PG 291; LESS LOT DESC	•				SUBD 73' X 12	Co. Sta.	***
	and the second	IN DB 279 PG 616 S19 T19 R11 18'S X 130'S X IRREG	•				PARCEL NO: 10	124030201800	
		PARCEL NO. 09619020200800					•		
	JONES, LILLIE T ET AL	LOT 8 BLOCK 29 NCSHAME ADD .	11771	315 W. TAFT	NATIONS,	LOWERY DEAM	LOT 217 LAKES	END ESTATES	111:
	and the state of the state of	315 WEST TAFT PARCEL NO: 10015013200700		GREENWOOD, NS 36930			SUBD 70' X 12 PARCEL NO: 10	5. 17.	
		·						i i	
	JORDAN ENNA L	LOT 59 TWIN LAKES EAST SUBD	11338	3006 NCKEN- NEDY DR.	••				
		3006 MCKENNEDY DRIVE		GREENWOOD, MS	MATIONS,	LOWERY DEAM	LOT 133 LAKES	END ESTATES	1117
		PARCEL NO: 08412040101900		38930		1 - 1 - 1 - 1	SUBD 75' X 17 PARCEL NO: 10	124030406200	
,	L M. G. COMPANY	80' OFF WEST END LOT 3 BLOCK 60 MADISON JONES ADD	11091	BOX 23053 JACKSON, NS		•			
		PARCEL NO: 10114021200300	1.5	39225-3053	T1010WG		LOT 253 LAKER	7	
	L. H. G. CONPANY	A LOT 30'E & W BY 48'	11804	BOX 23053	-	LOWERY DEAN	SUBD 75' X 12	END ESTATES .	1150
		N & S SITUATED IN SW CORNER LOT 14 BLOCK 3	· · · ·	JACKSON, MS 39225-3053		2	PARCEL NO: 10	124030101700	•
	•	LAMAR ADDITION - HOME	S. a. Berry						
		PARCEL NO: 10114012001600	٠.		MATIONS.	LOWERY DEAN	LOT 252 LAKES	FIN FOTATER	1150
	L. N. G. COMPANY BAR	LOT 10 BLOCK 2 HALEY WEST END ADDITION	12068	DOX 23053 JACKSON, NS			SUBD 75' X 1	25 %; 124030101800	
		PARCEL NO: 09620030400600		39225-3053				121030101800	
	L. M. G. COMPANY	LOTS 11 6 12 BLOCK 19	12075	BOX 23053			2001	in a	
		HALEY WEST END ADDITION.		JACKSON, MS	MATIONS,	LOWERY DEAM	LOT 251 LAKER	ERU ESTATES	1150
	4 4 4	PARCEL NO: 09620031101000		39225-3035			SUBD 73' X 1 PARCEL NO: 10	25 (82) 124030101900	
	LEXLEY, JERRALL	LOT 2 & PART OF LOTS 1 & ' 5 DESC IN DB 39 PG 518	11784	804 W. WASH INGTON ST.		and the second			• .
		BLOCK 4, KIMBROUGH ADD		GREZIMOOD, MS	NEAL, LARK	T .	LOT 5 BLOCK 2	B HENRY ADD	1163
	in the first section of the section	805 WASHINGTON 85' X 208' X IRREG		38930			310 # 315 VAR	G Par	
		PARCEL NO: 08509042600200					PARCEL NO: 10	015010701600	
	LOGAN, WILLIAM J ET AL	LOT 1 AS DESC IN DB 72	11792	218 YOUNG	PAYNE, JA		LOT 11 BLOCK	4 AUSTIN &	1184
		PGS 252, 254 & 463 LESS 20' OFF WEST SIDE BLOCK 5		GREENWOOD, MS 38930	ET UX (L)		WRIGHT ADDITE	ON Design	
•		JOHNSON SURVEY ADD		***	100		PARCEL NO: 1		
		222 YOUNG PARCEL NO. 08510043300100	3.46	are the great	PATHE, JA	MES JR	LOT 3 BLOCK 1		
	LONG, BARBARA H	LOTS 10, 13 & 14 LESS 12.3	11353	RT 2 8X 105			GREER ADDITION PARCEL NO: 0		
		ACDIS TO USE OFSICHEMEN ES		-			***************************************	14	
		TRACT 920E DESC IN DB 147 PG 53 811 T16 R2W		39038	PITTHAN,		THAT PART OF	0.58 ACRES DESC	1204
		PARCEL NO: 16111000000300			THOMAS		IN DS 182 PG	0.5 ACRES DESC 238 LYING WEST 7 RIGHT OF WAY	
	LOTT, WALTER &	8 1/2 LOT 3 BLOCK 5 JOHNSON	11923	413 YOUNG .	1.00		IRREGULAR TRA	CTS ISOUTH OF	
	WILLIAMS, JESSIE L	SURVEY ADDITION		GREENWOOD, MS	100	1.4	YAZOO RIVER 101 JACKSON S	SISTING RIE	
		214 REAR YOUNG 50' X 75'		38930	i version		PARCEL NO: 1	0011014300500	
•	**	PARCEL NO: 08510043300500	1000		PITTHAM,	ANTHONY	THAT PART OF	0.56 ACRE DESC 238 LYING EAST	1111-
	LOTT, WALTER &		11924	413 TOURG	THOMAS	Germany 10	IN DB 182 PG OF MAIN ST RI	238 TLYING EAST	
	WILLIAMS, JESSIE L	JOHNSON SURVEY ADDITION		GREENWOOD, NOS 38930		e de la composición	IRREGULAR TRA	CTS (SOUTH OF	1
		PARCEL NO: 08510043301110	3.74				YAIOO RIVER PARCEL NO: 1	0013014500100	.14 E
	•		at Mysella 	• ##\$\$\$\$\$\$\$	1	SPER D. SR	A PARCEL OF L	AND LOCATED IN	1165
	Marshall, Thelma	LOT 1 MCGEOT ADDITION NO 1 PARCEL NO: 09620031601500	12020	ITTA BERA. HS	.11. 4		LOT 9 DESC IN	AND LOCATED IN DB 248 PG 621 NAM SUDDITION	
		and the second second second		38941		and a second			
	MARTIN, MCARTHUR	01-25-75 0190-0001	11012	709 SO BLVD		SPER DAVID	A 100 40' V 1	25. 60 100 0	11850
	ET UX .	LOT 10 & 20' OFF BORTH SIDE LOT 11 BLOCK 64 HENRY ADD.	3000	GREENWOOD, NS 38930		•	DESC IN DB 93	PG 28 8	11031
		709 SOUTH BLVD PARCEL BO: 10015022100300	40.1			eser A	A LOT 90' X 1 DESC IM DB 93 DB 106 PG 151 VARDAMAN ADDI 90 X 125, 402	BLOCK 3	
	**				•		90 X 125, 402	W. HARDING	
	MARTIN, MCARTKUR	BLOCK 78 DESC IN DB 203		709 SO BLVD GREENWOOD, MS		-			
1	40	PG 280 CONGRESS HEIGHTS TO HENRY ADDITION	14.14	389380		VID C. ET UX	02-16-83	F0221-0324	11857
		507 JACKSON		389380		in the state of	1208 HENDLING	0221-0324 CTO ER ADDITIONAT AT 68. 8503020207600	<del>-</del> .
		PARCEL NO: 10015024600100					PARCEL NO: 0	8393920207600	
	NCHEILL, EARL V	LOT 7 BLOCK 8 SOA ADDITION 50' X 150'		WHOSE POST	PURMELL,	JERRY T.	13' OFF SOUTH	SIDE LOT 1 &	11755
	6.	PARCEL NO: 09917011500400	44.47	STREET AD-		* *	LESS 37 1/2	OFF TEST END 53 MENRY ADDIT	
٠.	Mark to the second	•	2 44 5	DRESS ARE UNKNOWN			PARCEL MO. 1	0013920601000	
·	•		25.2 24.	AFTER DILI-	PURMELL,	JERRY	LOT 9 LESS 23	OF WEST	1186:
				GENT SEARCH AND INQUIRY		JERRY	SIDE & LESS 1	OF WEST 00' IF HORTH B 79 PG 470 SON ONES ADDIT	
	NEERS, EDWIN K ET AL	•		717 PECAN	٠		BLOCK 26 NADI	SON CHES ADDIT	TOM MOI!
••		DESC IN DB 166 PG 13		GREENWOOD, NE			1711 CARROLLT PARCEL NO. 0	ON VAX	

54								_
	matters of the second of the		30062	3 - 1 - 1 - 1 - 1 - 1 - 1 - 1 - 1 - 1 -	PARCEL NO: 10114012001700			
•	LOT 203 LAKEBEND ESTATES SUBD 75' X 125' PARCEL NO: 10124030201400	11167	819 PICKENS INDUSTRIAL DR. SUITE 1 MARIETTA,GA	SAMPLE, DEATRICE	LOTS 11 & 12 BLOCK 13 MCSHANE ADDITION 123 WEST SCOTT PARCEL NO: 10015012780600	11085	123 W. SCOTT GREENWOOD, MS 38930	
4	LOT 202 LAKEBEND ESTATES SUBD 75' X 125' PARCEL NO: 10124030201500	11168	819 PICKENS INDUSTRIAL DR. SUITE 1	SANDERS, JOHNNY V	2 ACRES DESC IN DB 212 PG 288 S21 T22 R1W PARCEL ND: 01221000000600	11431	BOX 5 HINTER CITY MS - 38944	
•	LOT 201 LAKEBERD ESTATES SUED 75' X 125' PARCEL NO: 10124030201600	11169	MARIETTA,GA J0062 B19 PICKENS INDUSTRIAL	SANDERS, JOHNNY V	E1/2 LOT 5 BLOCK 1 ALMARIE SUBDIVISION S32 TZ2 RIW 100 X 166 PARCEL NO: 02032010200600	11432	BOX 5 NINTER CITY MS - 38944	
. '	LOT 200 LAKERPHIN SCHATES	11170	DR. SUITE 1 MARIETTA,GA 30062 819 PICKENS	SANDERS, JOHNNY V	1 AC SITUATED IN S28 T22N RIW PARCEL NO: 0212801010020D	11433	BOX 5 HINTER CITY MS 38944	
;	SUBD 75 X 125 PARCEL NO: 10124030201700		INDUSTRIAL DR. SUITE 1 MARIETTA, GA 30062	SANDERS, JOHNNY V ET UX	2 AC IN LOTS 9 & 10 AS DESC IN DB 107 PG 533 532 T22 AIW PARCEL NO: 02032000000600	11434	BOX 5 HINTER CITY MS - 38944	
	LOT 199 LAKEBEND ESTATES SUBD 75 X 125 35 PARCEL NO: 10124030201800	11171	819 PICKENS INDUSTRIAL DR. SUITE 1 MARIETTA, GA 30062	SANDERS, JOHNNY V ET UX	4 AC IN LOTS 9 & 10 DESC IN DB 82 PG 460 LESS 2 AC AS DESC IN DB 107	11435	BOX 5 HINTER CITY MS - 38944	
	LOT 217 LAKEBEND ESTATES SUBD 70' X 125-XI. PARCEL NO: 1012/030202000	11172	819 PICKENS INDUSTRIAL DR. SUITE 1 MARIETTA, GA 30062	SANDERS, JOHNNY V ET UX	PARCEL NO: 02032000000700 LOT 2 & 20' OFF N END LOT 1 & LOT 3 SMITH SUBDIVISION SJZ TZZN RIW (STORE) PARCEL NO: 02032010102300	11437	BOX 5 MINTER CITY MS - 38944	
, TT		11173	819 PICKENS INDUSTRIAL DR. SUITE 1 MARIETTA, GA 30062	SAVOR, NOLLIE	35' OFF M ENDS LOTS 1 6 2 BLOCK 18 MCSHANE ADDITION 810 ROOSEVELT PARCEL NO: 10015012601400	11689	810 ROOSE- VELT ST GREENWOOD, MS 18930	
	LOT 253 LAKEBERD ESTATES SUBD 75' X 125' A PARCEL MO: 10124030101700	11507	B19 PICKENS INDUSTRIAL DR. SUITE 1 HARIETTA,GA 30062	SERIO, JOHNNY	11.1' OFF N END OF LOT 14 MCSHARE ADDITION LYING IMMEDIATELY SOUTH OF BLOCK 34 MENT ADDITION AS DESC IN DB 169 PG 341 LESS ALLEY AS		605 NICHOL- SON ST. GRZENWOOD, NS 38930	
	LOT 252 LAKEBERD ESTATES SUBD 75' X 125' AT PARCEL NO: 1012(0)0101800 .	11508	819 PICKENS INDUSTRIAL DR. SUITE 1 MARIETTA, GA	SHARKEY, RUBY J	DESC IN SAID DEED MCSHANE ADD PARCEL NO: 10015011300600 LOT 17 BLOCK 6 KIMBROUGH WEST END ADDITION	12058	817 RED LEAF MEMPHIS,TM	
7/4	LOT 251 LAKEBENITESTATES SUBD 75' X 125'8- PARCEL NO: 10124010101900	11509	30062 819 PICKENS INDUSTRIAL DR. SUITE 1	SIDES, BERTIE L	102 MITCHELL 50' X 125' PARCEL NO: 09619040501400 LOTS 2 & 3 & A STRIP OF LAND	,	38109 WHOSE POST	i
44.	LOT 5 BLOCK 28 HUNRY ADD 310 & 312 AVE G 8	11632	MARIETTA, GA 30062 120 MCGEE GREENWOOD, HS 38930		OFF NORTH END LOT 14 AS DESC IN DB 180 PG 420 MAGRUDER SUBDIVISION PARCEL NOI 09620030300300	:	OFFICE AND STREET AD- DRESS ARE UNKNOWN AFTER DILI-	
132	PARCEL NO: 10015510701600  LOT 11 BLOCK 4 AUSTIN 4 WRIGHT ADDITION 1200 LEFLORE	11846	1202 LEFLORE GREENWOOD, MS	SMITH, HALEY ET AL	LOT 15 BLOCK 48 HENRY ADD		GENT SEARCH AND INQUIRY 608 W.HARKET	
	PARCEL NO: 1001 010500411		38930 946 J. W.	SMITH, RALPH GUY	LOT 15 BLOCK 48 HENRY ADD. 608 WEST MARKET 75' x 150' PARCEL NO. 08510032101300 3 AC SITUATED IN 834 T20	11458	GREENWOOD, MS 38930 ROUTE 3	
	PARCEL NO: 0962 020701300		WILLIAMS LN MEMPHIS, TN 38109	SPENCER, WILLIAM ET AL	RIE DESC IN DB 201 PG 205 834 T20 RIE PARCEL NO: 08034000000400 A PARCEL OF LAND LOCATED IN		PT LEFLORE GREENWOOD, NS 36930 WHOSE POST	
:	THAT PART OF 0.5 ACRES DESC IN DB 182 PG 238 EVING MEST OF MAIN STREET RIGHT OF MAY IRREGULAR TRACTS SOUTH OF YAZOO RIVER SISTIN RIE 101 JACKSON STREETS PARCEL NO: 1001 014300500	12047	101 JACKSON GREENWOOD, MS 38930	A service of the serv	THE R 8 SCHLATER SCHOOL SITE AT MORGAN CITY DESC IN DB 247 PG 2 S36 T18 RZW 100 X 135 PARCEL NO: 13336000001010	٠.	WHUSE FUST OFFICE AND STREET AD- DRESS ARE UNKNOWN AFTER DILI- GENT SEARCH	
	THAT PART OF 0.5 CACRE DESC IN DB 182 PG 238 STING EAST OF MAIN ST RIGHT DP MAY TRREGULAR TRACTS SOUTH OF TALOO RIVER S15 [719 R12	11114	101 JACKSON GREENWOOD, MS 38930	ST FRANCIS FEDERAL	S 1/2 OF THE E 1/2 LOT 9 BLOCK 27 MADISON JONES	11122	AND INQUIRY BOX 3730 JACKSON, NS	,
	TRREGULAR TRACTS SOUTH OF TAZOO RIVER SIS 1719 RIE PARCEL MO: 10015014600100 A PARCEL OF LAND LOCATED IN			1 100	ADDITION PARCEL NO: 08411040900610  LOT 5 BLOCK 1 HOWELL ADD PARCEL NO: 08510030700400		39207 HWY 51 50	,
	LOT 9 DESC IN DB 248 PG 621 BLOCK 3 VARDAMAN ADDITION PARCEL MO. 08509010200300	11855	1208 HEMING- MAY GREENWOOD, NS 38930	to the first of the first of the contract of t	W 1/2 OF LOT 12 & W 1/2 OF	11915	GRENDA, MS 38901 HWY 51 SO GRENADA, MS	j.
	A LOT 90' X 125' AH LOT 9  ORSC 1H DB 93 PG 28 A  DB 106 PG 151 BLGT 3  VARDAMAN ADDITION	11856	527 W. PARK GREENWOOD, NS 38930		203 MARTIN PARCEL NO: 08510030900600		38901	
	90 X 125, 402 W. BARDING PARCEL NO. 08509010200600	11857	1208 HEMING-	STANFORD, MARVIN ARNOLD	EAST 1/2 LOT 19 & 5' OFF N SIDE OF E 1/2 LOT 20 DESC IN DB 183 PG 168 BLOCK 3 HOWELL ADD PARCEL NO: 085100309001100		HWY 31 SO GREMADA, MS 38901	
	LOT 6 WHITTINGTON DE ADDITION 1208 MEMNINGSAY 5 PARCEL MO: 0850320207600 13' OFF SOUTH SIDE LOT 1 4 47' OFF BORTH SIDE LOT 4	11759	GREENWOOD, MS 38930 506 DEWEY	STANLEY, MARY ANN	LOT 5 BLOCK 2 HALEY WEST END ADDITION 102 MCKINLEY 50' X 140'		102 MCKINLEY ITTA BENA, MS 38941	
	THEREOF BLOCK 53 EERRY ADDITION	ON	GREENMOOD, MS 38930	STANSBERRY, JOHNNYE M	PARCEL NO: 09620030401400 LOT 21 BISING SUM ADDITION NO 2		306 RISING SUN CIRCLE	
	FARCEL BG. 100 PREST BIDE & LESS 100 PREST BIDE & LESS 100 PROTH BED DESC IN DB 79 PG 470 BLOCK 26 MADISON FURB ADDITI 1711 CARROLLTON AVE PARCEL BG. 0841941602200	11865 ON	506 DEWEY GREENWOOD, NB 38930		PARCEL NO: 10533030300106	ł	GREENWOOD, NS	

See more legals on page 14

LOT 11 824 T20 R1E PARCEL MO: 06424000000400

Contract Contract

55 Page 14—Commonwealth, Greenwood, Miss., Thursday, July 14, 1994 Public Notice This notice is issued in accordance with of 1972, as amended.
This the 11th day of July, 1994. ALL THAT PART STREET SETWEE BLOCKS 4 6 5 5 34' OFF NORT SIDE LOTS 13 6 14 BLOCK 6 MADISON JONES ADDITION 407 APT. A 5 B REAR OF WALKER STREETS 6 418 WALKER APT. A, 8 6 C PARCEL NO: 08411031300200 Willis B. Brumfield Chance Leglore County, Mississipp July 14 , 1994 SEAL NOTICE TO PROPERTY OWNERS OF THE CITY OF GREENWOOD, MISSISSIPPI

You are hereby given notice that the herein described property ass or supposed to be owned by you, was on the 31st day of August, 199 1991 unpaid realty taxes, and that the title to said property will becon the name of the purchaser unless redemption from said tax sale is before the 31st day of August, 1994.

All by and under authority of Section 27 43-3, Mississippi Code amended.

Witness my hand and the official seal of the city of Greenwood, L Mississippi, this 11th day of July, 1994.

(SEAL)

PARCEL HOUNDARY/ADDRESS

DESCRIPTION

SEC-11 THM- FAMILY SECTION TO MISSISSIPPI

SEC-11 THM- FAMILY SECTION TO MESS ADDITION OF SECTION TO MISSISSIPPI

SEC-11 THM- FAMILY SECTION OF SEC LUTS 12 - 13 DESC IN DB 135 11467
PG 238 LESS PART SOLD MILLER
PART LUT 12 DESC IN DB 179 PG 380
619-719-818
PARTEL NO: 09619020100200 RT 1 BOX 30 ITTA BENA,MS 38941 PARCEL NO! 9981920100200

LOT 11 LESS PART DESC IN UB 114
179 PG 380 AS DESC IN DB
135 PAG 238 819 T19 RIW
PARCEL NO: 0961920100300

LOTS 9 & 10 AS DESC IN 114
08 135 PG 238 LESS PART DESC
IN DB 179 PG 380 & DB 180 PG 163
S19-T19-RIW
PARCEL NO! 09619020100400 RT 1 BOX 30 1TTA BENA,MS STEVENSON EIGHETT 900.53 PART OF LOT 7 GREER COLLEGE SUBDIVISION LESS THAT PART IN DB 193 PG 696 S19 T19 R1W PARCEL MO: 09619020100500 RT 1 BOX 30 ITTA BENA, MS 38941 A LOT IN N1/2 LOT 4
GREER COLLEGE SUBDIVISION
S/S NILLER ROAD
210(S) X J\$5(S) X IRR
PARCEL NO: 09619020200700 Section Section LOT 1 BLOCK 8 GREER 2ND ADDITION PARCEL NO: 09620020600900 RT 1 BOX 30 ITTA BENA, MS 38941 STEVENSON EXCITE SEC-11 TWH-15 MING-1E

5 1/2 OF THETE 1/7 LOT 9

5 1/2 OF THETE 1/7 LOT 9

5 COCK 27 PARTISON JONES ADDI.

SEC-11 TWH-15 MING-1E

ADDITION

SEC-11 TWH-15 MING-1E

ADDITION

SEC-11 TWH-15 MING-1E

LOT 12 BLOCKUP, MADISON PLACE

ADDITION

SEC-11 TWH-15 MING-1E

LITCHAR REF

SEC-11 TWH-15 MING-1E

A TRACT OF LAND DESC AS TRACT

ILLYING 75FT-6AST OF MADISON A

VE A FRADTO FLAND DESC AS TRACT

ILLYING 75FT-6AST OF MADISON A

VE A FRADT SEC MING-1E

LOT 1 LOS 221 OFF WEST SIDE A

LESS 100' DFF MORTH END DESC

IN DB 78 PGGATO BLOCK 25 MADI

SON JONES, DDITTION

SEC-11 TWH-15 MING-1E

OF 105 V VIDE IN SE CORRES

DESC IN OB 195 PGG 50

INSCLING THE MADISON

SEC-12 TWH-18 MING-1E

LOT 1 SEC 100 MING-1E

LOT 1 SEC 100 MING-1E

SEC-12 TWH-19 MING-1E

LOT 1 SEC 100 MING-1E

SEC-10 TWH-19 MING-1E

OF 100 MINTINGTON ME ADDITION

1208 HERMINGWAY

SEC-00 TWH-19 MING-1E

OF 100 MINTINGTON ME ADDITION

1208 HERMINGWAY

SEC-01 TWH-19 MING-1E

SEC-01 TWH-19 MING-1E

OF 100 MINTINGTON ME ADDITION

1208 HERMINGWAY

SEC-01 TWH-19 MING-1E

SEC-02 TWH-19 MING-1E

SEC-03 TWH-19 MING-1E

SEC-03 TWH-19 MING-1E

SEC-04 TWH-19 MING-1E

SEC-05 TWH-19 MING-1E

SEC-06 TWH-19 MING-1E

SEC-07 TWH-19 MING-1E

SEC-07 TWH-19 MING-1E

SEC-07 TWH-19 MING-1E

SEC-07 TWH-19 MING-1E

SEC-08 TWH-19 MING-1E

SEC-08 TWH-19 MING-1E

SEC-09 TWH-19 MING-1E

SEC-09 TWH-19 MING-1E

SEC-00 TWH-19 MING-1E

SEC-01 TWH-19 MING-1E

SEC 1.62 ACRES IN SW 1/4 LESS 0.01 AC IN SE 1/4 OF SW 1/4 TO STATE HIGHWAY S18 T19 R1W 09618030200100 535 TAYLOR DRIVE GREENWOOD, MS 38930 OBATICATOCOCCO
FANCHER DONALD E ET UK
P O BOX 167
GREENWOOD, MS 38830 LOT 65 BRALLY CAMPSITE SUBDIVISION 816 T21 RIE 110' X 260'S X IRREG PARCEL NO: 04016000005800 WHOSE POST OFFICE AND STREET AD-DRESS ARE STOREY, JEFF S. LOTS 14 4 15 BLOCK 4 VILLAGE OF HORGAN PARCEL NO: 13336041100100 STRAIM, DIBREL OBA-110A-1501010 WOODS J C WEST CLAIBORNE AVE E GREENWOOD NS 30930 E 1/2 OF NW 1/4 S15 T18 R2 PARCEL NO: 12915000000300 STRAIM E D JR LOTS 13 & 16 BLOCK 4 VILLAGE OF MORGAN PARCEL NO: 13336041100200 HICAGO, IL LOT 7 LESS 140° OFF MORTH END THEROF AS DESC IN DB 192 PG 138 BLOCK 1 GLEESON ADD PARCEL MO: 05036010000500 SUDDUTH, MARY ELIZABETH 11480 BA 1184 150 1800 WOODS J C GREENVOO MS 38930 37 1/2 OFF SOUTH SIDE OF LOT 7 BLOCK 5 VILLAGE OF MORGAN CITY PARCEL NO: 13336041200510 94 12030800200 FAMCHER DOMALD B ET UX 128 COUNTRY CLUB DRE GREENWOOD HS 38830 TATLOR, JAMES ALLER LOT 9 PAIRPIELD ADDITION NO. 2 520 T19 R2E PARCEL NO: 10220010101600 THOMAS, JOHN E. ET UX 050302130D30D CLAY JOSEPH G ET UX 702 ROBERT E LEE ORI GREENWOOD MS 3883G SOW. WILLIE B BLOCK B MORRIS RAIMEY 11139 SCC-OA TWN-10 BBO-1E
LOT 12 STVESTED HEIGHTS AND M
O2726 ALTA VISTA DEIVE
SCC-OA TWN-19 ENG-1E
LOT 3 BLOCK 1 MORE ACRES
ADDITON
1007 POPLAR
SCC-OB TWN-19 RNO-1E
A PARCEL OF LAND LOCATED IN LO
T 9 DIEC IN DB 248-09 829 BLOCK
K 3 VARDAMAM ADDITION 11 BLOCK 08504030501400 BECK VERHON A ET AL 724 ALTA VISTA CIRCL GREENWOOD, MS 38830

DESCADADIDO 100 WALKER CHARLES A JR ET UN'
1302 POPLAR AVE
GREENWOOD MS 38830

SEC-09 TWN-19 RNG-1E HENDERSON INVESTMENT A PARCEL OF LAND LOCATED IN LO T 9 DISC IN 08 728 PG 621 BLOC K 3 VARDAMAN ADDITION

8930

7				- 10 TO 10 T	67
	Control Control				5 /
	AND E		GENT SEARCH AND INQUIRY	OBSOBOIOZOGGOD PITTS CASPER DAVID SR	SEC-09 TWN-19 RNG-1E CITY A LOT 90' X 125' IN LOT 8 DESC
WARD, WILLIE JAMES	A TRACT OFF EAST END LOTS 2	11947	712 HENDER-	GREENWOOD MS 38930	IN DS 93 PG 28 & DS 106 PG 1 51 BLOCK 3 VARDAMAM ADDITION
ET UX	6 3 DESC IN DB 107 PG 145 BLOCK 66 HENRY ADDITION		SON ST. GREENWOOD, MS	÷	eG X 125 602 WEST HARDING
	609 PALACE		38930	08500010300600	SEC-OS TWN-19 RNG-LE PAT O
WARD, WILLIE JAMES	PARCEL NO:10015023700900 63' OFF NORTH END LOT 1	11948	712 HENDER-	GREENWOOD LEFLORE REALTY	LOTS 15 & 16 BILLUPS ADDITION
	DESC IN DB 100 PG 103		SON ST. GREENWOOD, MS	P O BOX 1381 GREENWOOD MS 38930	100 1 100
	BLOCK 69 MADISON JONES ADDITION 410 STATE		38930	08509010809100	
	PARCEL NO: 10114023000800			FLEMING HAYS E 576 TAYLOR DRIVE	SEC-DS TWN-18 RMG-1E LMG P LOT 14 WALLACE E JOHNSON
WEST-BARR, IRC.	PART OF LOTS 142 DESC IN DB 52 PG 119 LESS THAT	11761	902 PARKWAY GREENWOOD, MS	GREENACOD N2 38830	SUBDIVISION NO 1 526 TAYLOR DRIVE
	PART DESC IN DB 82 PG 219		38930	08509011604300	70' X 140'
	BLOCK 1 HENRY ADDITION 322,324,326 & 328 JOHNSON			LEHLCY ELAINE	SEC-DS TWN-IS RNG-IE CHARL LOT 26 GREENWOOD HOMES ADDITIO
	99' X 80' X IRREG PARCEL NO: 10015015400300			GREENWOOD MS 38930	N 350 WEST ADAMS
WHITE, EARNESTINE	LOT 13 BROWNING SUBDIVISION	11517	WHOSE POST	08308042600200	SEC-09 TWM-19 RNG-1E 1892
ansia, muurottus	PHASE 1		OFFICE AND	LEMLEY JERRALL 114 GRENADA LANE	LOT 2 & PART OF LOTS 1 & S DESC IN DB 38 PG 518 BLOCK A
	PARCEL NO: 08308040101300		STREET AD- Dress are	GREENWOOD MS 38930	KIMBROUGH ADDITION
- I			UNKNOWN AFTER DILI-	• •	85' X 208' X IMREG
			GENT SEARCH	DB50B042BD2BDD - LACKEY LYMAN A JR	SEC-US TWN-19 RNG-18 MENDE LOT & SLOCK S WEST KINBROUGH
			AND INQUIRY	GD3 E BARTON AVE GREENWOOD MS 38930	ADDITION 112 KINBROUGH
WHITE, GEORGE	LOT 1 BLOCK 6 KIMBROUGH WEST END ADDITION	12071	WHOSE POST OFFICE AND	00510011200700	- A
	PARCEL NO: 09619040300100		STREET AD- DRESS ARE	CHAMPION JAMES H JR	
	(a. 1)		UNKNOWN AFTER DILI-	SOS BELL AVE	G WILSON & MARRIS ADDITION
	10 to		GENT SEARCH	GREENWOOD MS 36930	1 10 11 1 1 1 1 1 1 1 1 1 1 1 1 1 1 1 1
,		•	AND INQUIRY	08510030700400 STANFORD MARVIN ARNOLD	SEC-10 TWH-19 RNG-1E HENDEL LOT 5 BLOCK 1 HOWELL ADDITION
WHITE, GEORGE E. ET IX	LOT 22 & 45' OFF WEST SIDE .	11518	WHOSE POST OFFICE AND	C/O SUNFLOWER OFFICE	Cor a scock . Housely applicate
	PARCEL NO: 09618030200800		STREET AD- DRESS ARE	GRENADA, MS	
200 m 200 m 200 m			UNKNOWN	08510030900600 STANFORD MARVIN ARNOLD	SEC-10 TWN-18 RNG-1E HENDES W1/2 OF LOT 12 & W1/2 OF THE
the contract of the contract o			AFTER DILI- GENT SEARCH	C/O SUNFLOWER OFFICE	
			AND INQUIRY	GRENADA, MS	OD 203 MARTIN
WHITE, LONZO JR	A PARCEL OF LAND CONTAINING 5.21 ACRES DESC IN DB 176	11519	WHOSE POST OFFICE AND	04510030901100	SEC-10 TWH-19 RHG-1E COTTON
And the second of the second o	PG 370 LESS EASEMENT DESC IN.		STREET AD-	STANFORD MARVIN ARNOLD C/O SUNFLOWER OFFICE	NORTH SIDE OF F 1/2 LOT 28
	DB 208 PG 244 LESS THAT PART DESC IN DB 242 PG 391	٠	DRESS ARE UNKNOWN	HWY SI S Grenada, MS	DESC IN DEED BOOK 183 PAGE
	S13 T19 R1E MEADOWBROOK ROA PARCEL NO: 10113030600200	<b>.</b>	AFTER DILI- GENT SEARCH	00510032101300 ":	SEC-10 TWN-19 RNG-1E THENDER
*114 m 2003 2			AND INQUIRY	SHITH HALEY ET AL	N BOB WEST MARKET
WIER, JOHN W ET UK	0.68 ACRE IN SE 1/4 & 0.37	11522	BOX 1534	GREENWOOD MS 38930	78 H-150'
7	OF ROAD S21 T21N R1E		GREENWOOD, MS 38930	08510033400300 BEASY A VAN SR	76 K-150 8EC-10 TWN-3P RNG-1E 1992 T W 2/3 LOT & E E 2/3 LOT & BLOC
re establish	PARCEL NO: 04021000000700			708 ALTA VISTA DR GREENWOOD, MS 38830	K 72 HENRYSADDITION
WIGGIRS, BERNARD	LOT 5 & LOT 6 BLOCK 3 - WILLIAMS ADDITION	11964	RT 1 BX 166	04310041500800	TOTAL TOTAL TOTAL
tound	2002 CARROLLTON AVE		COILA, MS J892J Z ANA		SEC-10 TWN-18 RMG-1E CITY
e distributes	PARCEL NO: 10114010300100		•	BB1 WINTHROP CIRCLE	DO 1, 2 873 SLOCK 2 MCMESLATA DOAD1 B DOD AVE A THE MATERIAL DOAD1 B DO AVE A THE MATERIAL
WILLIAMS, IRIS L	LOT 47 BROWNING SUBDIVISION PHASE 1	11524	4341 KING CR GREENWOOD, MS	DACKEON NE 38508	SA-MICHAEL
ulia.	PARCEL NO: 08308040104700		38930	HOLMAN SOLOMAN	SEC-10 TWO 19 RNG-1E CITY LOT 7 AND 15FT OFF HORTH SIDE
WILLIAMS, LOUISE .	LOT 12 EAST 12 1/2' LOT 11 BLOCK 5 KINBROUGH ADDITION	12072	WHOSE POST OFFICE AND	SUU MAIN ST GREENWOOD MS 38930	LOT 7 AND 15FT OFF NORTH SIDE LOT 10 SLOCK 16 DOUGLAS ADDI- TION
grad <del>ia nas</del> agos d	WEST OF DSRR		STREET AD	005 1004 2507 100	SEC-10 TWH-19 RNG-1E CITY
5 (5) (5) (5) (5) (5) (5) (5) (5) (5) (5	PARCEL NO: 09620032300910		DRESS ARE UNKNOWN	HENRY WILLIE 376 STEPHENS	JOHNSON SURVEY ADDITION HT SE
20 - 21 - 22 - 23 - 24 - 25 - 25 - 25 - 25 - 25 - 25 - 25			AFTER DILI- GENT SEARCH	GREENWOOD MS 36930	JOHNSON BUSYET ADDITION IN STREET TO THE STREET OF PARTY OF STREET
1, mar 2 - 1			AND INQUIRY	MADDIE MAUDE HILL ET AL	LOTS 7 & P SLOCK 2
WILLIAMS, MARIE P	LOT 30 WESTGATE SUBD	11526	105 8 CARVER		PIR ETERNING ON B ON MA
A THE WARRY TO SELECT THE SELECT	PARCEL NO: 09619041401400		ITTA BENA,MS 38941		UNG PRODUCTION THE PERCHANT
WOOD, DOW TAYLOR	180. KP2 X 100. SPA IN	11976	802 EAST	DRADY ETHEL LEE	
	LOT 15 RIVERSIDE ADDITION 105 X 150 X IRREG		CLAIBORNE GREENWOOD. MS	913 YOUNG ST	A LOT 103LESS 9 FT OFF WEST 8
Sales Bridge State	801 EAST CLAIBORNE	1. 1. 1. 1. 1.	38930		SURVEY ADD 12 12 14 14
400				09810043300100	SEC-10 TWITTS RNG-TE 1992 T.
W0005, J. C.	A TRACT OF LAND DESC AS TRACT II LYING 76' EAST	11977	OFFICE AND	LOGAN WILLIAM J ET AL 218 YOUNG ST	LOT 1 AR DESC IN DEED BOOK 72 PAGES 232, 254 & 463 LESS 20 FT OFF WEST SIDE BLOCK & JOHN
So Same Sign	TRACT II LYING 76' EAST OF MADISON AVE & FRONTING ON CAG RR IRREGULAR TRACT		STREET AD-	COEENWOOD ME BOORD	FT OFF WEST SIDE BLOCK & JOHN
	COUPTH OF YATOO BIVED		UNKHOWN AFTER DILI-	The state of the s	SON SURVEY ADDITION  227 YOUNG  10 11 552  BEC-10 TWO-19 RMG-127 27 CITY (
	NAMEST WOS CONTINUED .	44	GENT SEARCH	08510043300200	BEC-10 TWO-19 RNG-1ET 277 CITY I
		1998		LOGAN WILLIAM J ET AL 218 YOUNG ST GREENWOOD MS 3893D	20 FT OFF: WEST SIDE LOT 1 & 2 0 FT OFF EAST SIDE LOT 2 AS DE SC IN DEED BOOK 72 PAGES 252,
W0008, J. C.	A STRIP 50' WIDE IN SE CORNER DESC IN DB 162 PG 50	11978	WHOSE POST OFFICE AND		254 ALBS DICCY & JOHNSON GUDU
,	IRREGULAR TRACTS SOUTH OF VALOO RIVER		STREET AD- DRESS ARE	GES 16043301110 SUNBURST BANK	SEC-10 TWO 12 ENG-1ETTE LNG PRE
<u> </u>	PARCEL NO: 08411841501800		UNKNOWN AFTER DILI-	SUNBURST BANK	SOUTH SPECTOL S BLOCK BY AND PRO
77 M. 155	•		GENT SEARCH		20 Tibb,
YUET, CHAU BIK	25' OFF SOUTH END LOT 6	11979	AND INQUIRY WHOSE POST	CLEMENTS GAYLE B	SEC-08 THE-19 RNG-1E CITY (
AMEL, CHAN BIX	BLOCK 3 PEEBLES ADDITION		OFFICE AND .	701 HAGNOLIA GREENWOOD, NE 38830	A TRACT OF LAND IN SOUTH PART OFLOT 9 35 TIS RIE COUNTY
	209 AVE H PARCEL MO: 10114020600600		STREET AD- DRESS ARE	10015010200000	SEC-15 THE SEC SPENDS
	**	, · ·	unknown After Dili-	CORNWALL SHIRLEY MC (LE) HARRIS M L (REM)	LOT & BLOCK OF MENON ADDRESS.
			GENT SEARCH AND INQUIRY	BB1 WINTHROP JACKSON MS 39208	700 CARDULTON DESCRIPTIONS
Section Section 2		1.	A second		TOPRATI ATE
				•	1
- Proport of	ng Salahan Salah			\$ · · · ·	
-					· · · · · · · · · · · · · · · · · · ·

ORDER RECEIVING DISBURSMENTS OF THE BOARD OF SUPERIVSORS, LEFLORE COUNTY, MISSISSIPPI FOR THE MONTH OF JUNE 1994

DISSURSEMENT OF THE BOARD OF SUPERVISORS, LEFLORE COUNTY, MISSISSIPPI

JUNE 1994

•	
GENERAL COUNTY ADMINISTRATION	\$71,670.84
CHANCERY CLERK	3,170.28
CIRCUIT CLERK	3,987.58
TAX COLLECTOR	14,020.27
COUNTY ADMINISTRATION	6,411-69
PURCHASING ADMINISTRATION	3,371.25
MAINTENANCE OF PUBLIC BUILDINGS	30,998.67
VETERANS SERVICE	992.52
PBX TELEPHONE	
CHANCERY COURT	8,068.32
	14,143.67
CIRCUIT COURT	20,918.90
COUNTY COURT	17,125.13
LUNACY COURT	4,786.50
JUSTICE COURT	16,662.29
CORONER'S INQUEST	3,441.47
PROSECUTING ATTORNEY	2,640.54
ELECTION	3,748.98
SHERIFF	46,697.21
JAIL	56,212.21
RED CROSS	833.33
AMBULANCE	15,416,67
CIVIL DEFENSE	4,795.34
NATIONAL GUARD AND ARMORY	50.00
CONSTABLES	599.08
AIRPORT	8,214.08
HEALTH	16,375.08
MENTAL HEALTH	8,857.92
WELFARE	26,587.23
COMMODITIES DISTRIBUTION	
FAMILY & CHILDRENS' SERVICES	537.61
REGION III	2,052.70
	2,666.79
COTTONLANDIA	3,333.33
CIVIC CENTER	20,591.08
LIBRARY	11,638.00
SOIL CONSERVATION	1,184.63
FARM AND HOME	7,294.00
ADVERTISING COUNTY RESOURCES	11,553.12
EMS GRANT	745.45
E-911	19,070.76
LAW LIBRARY	3,376.63
SHERIFF'S NARCOTICS	143.40
SOLID WASTE	32,835.30
MS DELTA COMM COLLEGE MAINTENANCE	5,114.44
MS DELTA COMM COLLEGE BUILDING	2,557.25
AGRICULTURE RESEARCH	2,352.67
TAX ASSESSOR	8,954.20
DATA PROCESSING	11,767.22
MAPPING & REAPPRAISAL	11,170.02
BURN CENTER	639.33
VOCATIONAL REHABILITATION SERVICES	60,624.00
FIRE PROTECTION	9,670.06
GO PUBLIC IMPROVEMENT-1993	73,384.28
ROADS AND BRIDGES	172,901.76
MUNICIPAL SHARE OF ROAD TAX	1,588.72
GO PUBLIC IMPROVEMENT 3&I	67,560.22
INDUSTRIAL DEVELOPMENT	228.86
LANDFILL DEVELOPMENT	36,441.70
FUGNITOR ACARPALMENT	307441-10

THIS IS A SUMMARY OF EXPENDITURES FOR JUNE 1994 LISTING TOTAL DISBURSEMENTS BY EACH DEPARTMENT. A COMPLETE LISTING OF ALL EXPENDITURES REPRESENTING THESE TOTALS IS RECORDED IN SUPERVISORS DOCCET AND IS AVAILABLE FOR PUBLIC INSPECTION IN THE CHANCERY CLERK'S OFFICE AT ANY TIME DURING REGULAR HOURS.

TOTAL

WILLIS B. BRUMFIELD CHANCERY CLERK AND CLERK OF THE BOARD OF SUPERVISORS

\$992,779.58

59

DISBURSEMENT OF THE BOARD OF SUPERVISORS, LEFLORE COUNTY, MISSISSIPPI

JULY 1994

GENERAL COUNTY ADMINISTRATION	\$36,559.53
CHANCERY CLERK	3,077.95
CIRCUIT CLERK	3,240.22
TAX COLLECTOR	12,452.04
COUNTY ADMINISTRATION	6,216.43
PURCHASING ADMINISTRATION	2,852.33
MAINTENANCE OF PUBLIC BUILDINGS	20,538.45
VETERANS SERVICE	1,121.27
PBX TELEPHONE	8,250.39
CHANCERY COURT	12,862.60
CIRCUIT COURT	39,188.46
COUNTY COURT	17,042.95
JUSTICE COURT	3,060.66
CORONER'S INQUEST	15,666.32 1,829.05
PROSECUTING ATTORNEY	2,640.54
ELECTION	24,894.43
SHERIFF	57,995.56
JAIL	45,697.67
RED CROSS	833.33
AMBULANCE	15,416.67
CIVIL DEFENSE	4,731.63
NATIONAL GUARD AND ARMORY	50.00
CONSTABLES	651.18
AIRPORT	8,214.08
HEALTH	16,386.08
MENTAL HEALTH	8,857.92
CONGREGATE MEALS	2,138.01
WELFARE	26,773.98
COMMODITIES DISTRIBUTION	1,273,47
FAMILY & CHILDRENS' SERVICES	679.36
REGION III	1,906.31
COTTONLANDIA	3,333.33
CIVIC CENTER	30,671.20
LIBRARY	11,638.00
SOIL CONSERVATION	1,184.63
FARM AND HOME	4,712.47
NORTH CENTRAL PLANNING & DEVELOPMENT	8,740.00
EMS GRANT	745.45
E-911	19,809.07
LAW LIBRARY Sheriff's Narcotics	1,643.84
SOLID WASTE	191.74 45,653.77
MS DELTA COMM COLLEGE MAINTENANCE	42785.60
MS DELTA COMM COLLEGE BUILDING	2,392.80
AGRICULTURE RESEARCH	2,201.38
TAX ASSESSOR	10,225.52
DATA PROCESSING	12,078.62
MAPPING & REAPPRAISAL	10,702.01
BURN CENTER	598.19
VOCATIONAL REHABILITATION SERVICES	35992.80
FIRE PROTECTION	11,783-99
GO PUBLIC IMPROVEMENT 1993	52469.40
ROADS AND BRIDGES	206,046.25
MUNICIPAL SHARE OF ROAD TAX	1,094.54
ROAD & BRIDGE, B&I, S 1989	27,868.21
CIVIC CENTER B&I	66,831.13
AIRPORT 98I	52,908.00
INDUSTRIAL DEVELOPMENT, B&I	48,106.25
LANDFILL DEVELOPMENT	6,492.55
PUBLIC WORKS	69400.53
TOTAL	1,153,400.14

THIS IS A SUMMARY OF EXPENDITURES FOR JULY 1994 LISTING TOTAL DISBURSEMENTS BY EACH DEPARTMENT. A COMPLETE LISTING OF ALL EXPENDITURES REPRESENTING THESE TOTALS IS RECORDED IN SUPERVISORS DOCCET AND IS AVAILABLE FOR PUBLIC INSPECTION IN THE CHANCERY CLERK'S OFFICE AT ANY TIME DURING REGULAR HOURS.

WILLIS B. BRUMFIELD CHANCERY CLERK AND CLERK OF THE BOARD OF SUPERVISORS

ORDER RECEIVING STATEMENT FROM SUNBURST BANK FOR THE MONTH OF JUNE 1994 5312

July 13, 1994

Leflore County Chancery Clerk P.O. Drawer 1468 Greenwood, MS 38930

We hand you herewith your June, 1994 bank statements of Leflore County, MS funds on deposit with our bank as follows:

ACCOUNT	BALANCE
Leflore County General Account Leflore Co. Drainage Imp. Chancery Court Assess. Leflore Co. State Aid Road Bond Leflore Co. Cir. Clk. Jurors Act. Leflore Co. Payroll Clearing Leflore Co. Public Imp. Leflore Co. Urgent Needs Leflore Co. General OB Nursing Home	\$ 00.00 \$ N/A \( \infty \) 00 \( \infty \) \( \frac{N}{A} \) \( \log \) 00 \( \infty \) \( \frac{N}{A} \) \( \log \) \( \log \) \( \frac{N}{A} \) \( \log \) \( \frac{N}{A} \) \( \log \) \( \log \) \( \frac{N}{A} \) \( \log \) \( \
TOTAL	\$13,101.01

Beth Thomas Beth Thomas, Secretary

Received of Sunburst Bank, Greenwood detailed statements above for the month of June, 1994 and we hereby certify that we have examined said statements and found them to be true and correct.

\_ day of July, 1994

Dynne Ban No. D.C.
Leffore County Board of Supervisors

ORDER RECEIVING PROOF OF PUBLICATION OF DISBURSEMENTS OF THE BOARD OF SUPERVISORS, LEFLORE COUNTY, MISSISSIPPI FOR THE MONTH OF JUNE 1994 5313

61

PI	ROOF OF PUBLICATION	
		STATE OF MISSISSIPPI. CITY OF GREENWOOD.
	/ DISBURSEMENT	LEFLORE COUNTY
	OF THE BOARD OF SUPERVISORS.	7 7
1	/ LEFLORE COUNTY,	Before me, tan Journa, a Notary Public.
	/ MISSISSIPPI JUNE 1994	V
	1.	of said County, personally appeared Colerk of the Greenwood Commonwealth, a newspaper published in
1	General County Administration \$71,670.84	Clerk of the Greenwood Commonwealth, a newspaper published in Leflore County, who, on oath, stated that the notice attached hereto was
	Chancery Clerk 3,170.28 Circuit Clerk 3,987.58	
	Tax Collector 14,020.27	published in said newspaper for times, beginning
1	County Administration 6,411.69	18 - 1. Od 18 - 1.
	Purchasing	18 July 1999, and ending 18 July
	Maintenance of Public	19_94, in the following issues, to-wit:
1	Buildings 30,998.67	
-	Veterans Service	Vol. 98 No. 169 Dated 18 July 1999
	PBX Telephone	VolNo
	Chancery Court 14,143.67 Circuit Court 20,918.90	
	County Court 17,125,13	VolNo19
	Lunacy Court	VolNo
	Coroner's	W-1 W- Date 1
]	Inquest	VolNo19
1	Attorney 2,640.54	VolNo Dated
1	Sheriii	
1	Jail 56,212.21 Red Cross 833.33	Printer's Fee \$Clerk's Fee
	Ambulance 15,416.67	Printer's Fee \$Clerk's Fee
1	Civil Defense	derbert clerk
	and Armory 50.00	The state of the s
· f	Constables	Sworn to and subscribed before me, this Elawar day of
1	Health	3.0.
ı	Welfare 26,587.23	1900
1	Commodities Distribution	Landela (1) 1 Millio
1	Family & Childrens' 2,052.70	Later Series Sent 24 1998 Notany Public U
	Region III 2,668.79	Notary Public V
	Cottonlandia	ب <u>يسي </u>
	Library 11,638.00 Soil	
	Conservation 1,184.63	
	Farm and Home 7,294.00 Advertising County	
	Resources 11,558.12	
	EMS Grant	
	Law Library 3,376.63	
	Narcotics 143.40	
	Solid Waste	
	College	
1	Maintenance 5,114.44 Miss. Delta Comm.	
	Miss. Delta Comm. College Building	
	Agriculture	
	Research	
	I Data	
	Processing 11,767.22 Mapping and	
	Reappraisal	
	Vocational Rehabilitation	
	Services	
	G O Public Improvement :) 1993 73,384,28	
	Roads & Bridges 172,901.76	
	Municipal Share of Road Tax	
	G O Public Improvement	
	B&1	
	Development 228.86	
	Landfili Development 36,441.70	
	<del></del>	
	Total\$992,779.58 This is a summary of expen-	
	ditures for June 1994 listing total disbursements by each de-	
	partment. A complete listing of	
	all expenditures representing these totals is recorded in	
	Supervisors' Docket and is	
	available for public inspection in the Chancery Clerk's Office at	
	una Connegry Clerk's Office of	

WILLIS B. BRUMFIELD,
CHANCERY CLERK AND
CLERK OF THE
BOARD OF SUPERVISORS
July 18, 1994

SPECIAL ORDERS

JULY 18, 1994

Ordered that warrant issue to North Central Planning & Development District in accordance with CDBG Project # 2-1139-037-UN-01 conditions in the amount of \$460.98 and payable from Leflore County Urgent Needs Account.

Ordered that warrant issue to Sunburst Bank in accordance with CDBG Project # 2-1139-037-UN-01 conditions in the amount of \$39.21 and payable from Leflore County Urgent Needs Account.

SPECIAL ORDERS

JULY 20, 1994

Ordered that warrant issue to Willis Engineering, Inc. & Grenada Bank at Grenada in accordance with CDBG Project # 2-1139-037-UN-01 conditions in the amount of \$8,297.60 and payable from Leflore County Urgent Needs Account

of his is in

۷.۱۸

1.

5317	Order that warrant issue to College Investment Company in the amount of \$2117.88 representing overbid on tax sales redeemed May 1994 in the amount of \$1739.36 and tax sales redeemed June 1994 in the amount of \$378.52 and payable from General Account (General County)
5318	Order that warrant issue to Henderson Investments, Inc. in the amount of \$65.49 representing overbid on tax sales redeemed June 1994 and payable from General Account (General County)
5319	Order that warrant issue to Pat N. Jemison, Jr. in the amount of \$492.76 representing overbid on tax sales redeemed June 1994 and payable from Genral Account (General County)
5320	Order that warrant issue to Jewell Jones in the amount of \$335.21 representing overbid on tax sales redeemed April 1994 in the amount of \$129.99 and tax sales redeemd May 1994 in the amount of \$205.22 and payable from General Account (General County)
53২।	Order that warrant issue to Jennings Electric Company in the amount of \$12,131.42 representing payment for camping utility facilities at the Leflore County Civic Center and payable from General Account (Civic Center)
5322	Order that warrant issue to MS Delta Community College in the amount of

Contribution of the contribution of the contribution of the contribution of the contribution of

- 5322 \$4785.60 representing maintenance advalorem collections and payable from General Account (MDCC Maintenance)
- Order that warrant issue to MS Delta Community College in the amount of \$2392.80 representing building advalorem collections and payable from General Account (MDCC Building) 5323
- Order that warrant issue to MS State University in the amount of \$2201.38 representing advalorem collections and payable from General Account (Agriculture Research) 5324
- Order that warrant issue to MS Firefighters' Burn Center in the amount 5395 of \$598.19 representing advalorem collections and payable from General Account (Burn Center)
- Order that warrant issue to Administrative Office of Courts in the amount of \$3623.09 representing net pay for court reporters as mandated by House Bill 548, Effective August 1, 1993, and payable from General 5326 Account (General County)
- Order that warrant issue to Administrative Office of Courts in the amount of \$6482.92 representing gross pay together with fringe benefits for court administrators as mandated by Senate Bill 3096, Effective July 5327 1, 1994, and payable from General Account (General County)

Order that warrant issue to Leflore County Economic Development Project No. 2-1139-037-ED-IF93 in the amount of \$6674.55 representing program income transfer from previous project and payable from General Account (CDBG Project No. 6-99-037-C9-01) 5328

IT IS ORDERED THAT THE BOARD DO NOW RECESS UNTIL THURSDAY, JULY 21, 1994.

THURSDAY, JULY 21, 1994, AT 4:00 P.M., BOARD MET PURSUANT TO RECESS. ALL MEMBERS PRESENT. THE AGENDA FOR SAID MEETING TO-WIT:

PHILLIP B. WOLFE, Dat. 1 GREENWOOD, MS

### **BOARD OF SUPERVISORS**

### LEFLORE COUNTY

**POST OFFICE BOX 1468** 

GREENWOOD, MISSISSIPPI 38935-1468

TELEPHONE (601) 455-3904 FAX (601) 455-7965

REGULAR MEETINGS EACH MONDAY AT 4:00 P.M.

LEFLORE COUNTY BOARD OF SUPERVISORS

AGENDA

JULY 21, 1994

4:00 P.M.

Representatives of The Principal Financial Group and Blue Cross-Blue Shield making final presentations, before the board makes their decision on health insurance for 1994-95.

4:20 P.M.

4:30 P.M.

4:35 P.M.

Official determination on cafeteria plan provider.

Order ending Equalization period on tax roll and issuing notice to the public that rolls are available for their

inspection.

Order declaring emergency as a result of continuous tor-rential rainfall beginning Friday, July 15, 1994 through Sunday July 17, 1994 and approving emergency over time for road department called out for emergency services.

4:40 P.M.

Approval of recommendation of Chris Andrews, Director Leflore County Department of Human Services, for the employment of Yolanda Wright in the place of Rebecca Kwong.

4:45 P.M.

Unit System Business - Road Manager, Eugene Walker report.

5329 ORDER ACCEPTING PROPOSAL OF BLUE CROSS BLUE SHIELD FOR HEALTH BENEFITS FOR LEFLORE COUNTY EMPLOYEES

BE IT REMEMBERED that this Board of Supervisors has heretofore provided a health benefits plan for Leflore County employees and be it further remembered that said health benefits contract anniversary date is August 8th.

Having requested information from several providers, notably Principal Financial Group and Blue Cross Blue Shield, presentations were then made by representatives of each company.

Comes now, for the record, comparison figures of those two companies plans for consideration by this Board to-wit:

### GROUP HEALTH CARE COMPARISON Leflore County Board of Supervisors

Description	PRINCIPAL	•	BLUE CROSS	
RATES:	Medical PCS drug card life AD&D	135.67 21.32 5.00 .76	Medical/drug accidental injury outpatient/lab/Xray wellness/preventive life	127.14 2.25 4.50 4.28 5.60
EMPLOYEE ONLY (cost to the county)	TOTAL	\$162.75	TOTAL  add optional dental county-paid	.50 [\$144.274] +12.76 \$157.03
SPOUSE ONLY (employee- paid)	(includes all abo EXCEPT life/AD&D	ve 148.75	(includes all above EXCEPT life/AD&D) add optional dental employee-paid	130.32 +25.08 \$155.40
CHILD/ CHILDREN (employee- paid)	NOTE: This is app 1 child only; 2 o be at full family	r more must	NOTE: This is rate for regardless of number optional dental may 25.08 more regardles for a total of:	covered be added for
FULL FAMILY (employee- paid)	(includes all ben fits above EXCEPT life/AD&D)	e- 247.55	(includes all bene- fits above EXCEPT life/AD&D) add optional dental employee-paid	+25.08 258.27
686202256868666	RATES GUARANTEED	- <u>i</u>	RATES GUARANTEED AT I	
PRESCRIPTION DRUG BENEFIT	PCS card	10.00	Drug Co-Pay (brand) (generic	[10]00 )
	(used at pharmaci PCS cards; other for prescription bursed all over	wise you pay & be reim- 10.00.)	(co-pay done at point if in Blue Cross Com Network; otherwise y prescription & be re over the 10.00 or 5.	munity Pharm ou pay for imbursed all 00.)
DOCTOR'S OFFICE VISITS	You pay full amou visit until meet tible; then visit to the 80/20.	nt of office 300.00 deduc-	Physician co-pay is visit with injections to outpatient, lab wor is pald 100%. (If the member of Key Physici 15.00 is accepted as wise you pay for ofc bursed all except the	15.00; per ; with lab k in dr. ofc doctor is a an Network payment; other- visit & reim-
			NOTE: Use of Key Phys Community Pharmacy i VOLUNTARY. You may or pharmacy you wist just handled different noted above.	use any doctor i; payments are
DEDUCTIBLE	Calendar year	300.00	Calendar year	300.00
	\$300 per person c year (5 people covered	7	\$300 per year, up to max (5 people covered =	•
OUT-OF- POCKET MAX	:ee###################################	\$2000.00	***************************************	\$1500.00

J. A. C. A. J. B.

#### GROUP HEALTH CARE COMPARISON Page 2

#### PRINCIPAL

SPECIAL NOTES

4 / 1

Accidental injury

\$300 deductible applies

18 W. C.

Preventive/Wellness

\$300 deductible applies

Outpatient/lab/Xray

\$300 deductible applies

Room rate

Private, semi-private

(will pay private rate only
if no semi-private room is
available; if semi is available & you choose private, will only pay semi rate)

Age of covered dependents

Birth to 19, or 24 if a full-time student & not

married

\*12-month exclusion for new employees with a pre-existing condition ( no exclusion to employees currently Covered )

\*Pre-admission certification

Lifetime Max benefit \$1,000,000

**BLUE CROSS** 

Accidental injury

Pays 100%

<u>राज्यक्रम्</u>यार प्राप्त का

Preventive/Wellness

Pays 100%

Outpatient/lab/Xray

Pays 100% of 1st \$200, then 80/20

Room rate

Private, semi-private, or special unit

(will pay private rate re-gardless of semi-private

availability)

Age of covered dependents

Birth to 19, or 25 if a full-time student & not

married

\*12-month exclusion for new employees with a pre-existing condition (no exclusion for employees currently covered)

\*Pre-admission certification

Lifetime Max benefit \$1,000,000

SPECIAL NOTE: According to Blue Cross rep Doug Henley, any amount you have already paid toward your calendar year deductible with Principal will transfer to count toward your calendar year deductible with Blue Cross. You would only need to provide a copy of an "Estimate of Benefits" showing the accumulated amount applied toward the deductible.

Our COBRA insurance participants will transfer to Blue Cross with no problem or loss of benefits. We have two (2) participants at present with one more retiree expressing a desire for COBRA continuation.

NOTE: This comparison was done from current information provided by both companies at the July 11, 1994 Board meeting and correspondence received.

Having considered the foregoing and having found and determined that the plan proposed by Blue Cross Blue Shield provides the most extensive benefits of the two companies considered and at a more affordable price to Leflore County thus resulting in a savings to the taxpayers, on motion made by Supervisor Stewart, duly seconded by Supervisor Moore and unanimously approved by the Board, it is hereby ordered that the proposal of Blue Cross Blue Shield be and it hereby is accepted by this Board effective August 1,1994. So ordered on this the 21st day of July, 1994.

Manager Manager

#### ORDER REAPPOINTING COLONIAL LIFE AND 5330 ACCIDENT TO ADMINISTER LEFLORE COUNTY CAFETERIA PLAN

BE IT REMEMBERED that Colonial Life and Accident Insurance Company has heretofore administered a cafeteria plan for the Leflore County Board of Supervisors and has done a thorough and professional job with this responsibility.

Having heard presentations from numerous insurance companies and plan administrators, the Board could find no reason to change from Colonial Life and Accident. On motion made by Supervisor Wolfe, duly seconded by Supervisor Stewart, and unanimously approved by the Board, it is hereby ordered that the Board continue with Colonial Life and Accident Insurance Company, who shall administer the cafeteria plan for Leflore County employees for another year ending July 31, 1994.

SO ORDERED on this the 21st day of July, 1994.

)					
Form 71-008 (Replaces 27056)					•
3,81				•	•
		1994			
STATE OF MISSIS	SIPPI	July	_	July	: 0/
LEFLORE	G	Supervisor's	Court	July	19 <u>94</u> Ter
5		OF THE BOARD PERSONAL PROP			
This day came on to	be considered by the Board of S	Supervisors of	Leflore		Cour
to this Board that property for the said year	o be considered by the Board of S ssment of personal property for Sara Kenwright r; that the said Assessor filed the r	, Tax Assessor	of said County,	has completed the assessn olls with the clerk of this Bo	nent of both real and perso ard of Supervisors on or bef
property in said county; or partiality; that he requ	of July ed it to each of said rolls; that sai that he did not omit any person o irred every taxpayer to make the c ed with the rolls, under oath, a lig	r thing, and did not pla bath required to be take t showing the name of	ce upon, or accep n by the person r	ot, an under-valuation of ar rendering a list of his taxab who failed or refused to ma	ly property through fear, fav le property, wherever possit ke oath to his tax list; that t
Board of Supervisors, in	nmediately at itsJuly 5 such equalization at least ten day			, 19 <u>94</u> meeting	proceeded to equalize the s
the land roll and saw tha United States, according certainty; that there are Supervisors, or under its correctly or was under-va have been done; IT IS THEREFOR tained, be, and they are h	mitted from said rolls, and cause it it embraced all the land in said of to the fact; that it was taxable or no double assessments; that all direction; that all land incorrect alued has been classified and valu E. ORDERED by the Board of ! ereby approved, with corrections	county, and that it repre not taxable according it land improperly omitte ly and insufficiently de ed properly; that all cor Supervisors of the said s, subject to the right of	esented said land of law; that all sucted from the real escribed has been rections have be County, that the parties in interest	s as being the property of a property is correctly deep property rolls has been a a properly described; that een made in said rolls; and e said assessment rolls, an	ndividuals, or the State, or ribed so as to be identified w dded thereto by this Board all land which was not clas that all things required by the d the assessments therein c
subject to further change It is further ordered Gr	es and corrections by this Board, d by this Board of Supervisors eenwood Commonwealt	as Authorized by law. that a notice be posted		use, or Courthouses, in s	aid County, and be publish
	enwood				a newspaper published
1. That the said ass	essment rolls, so equalized, are r	eady for inspection and	fexamination, a	nd,	the tax payers of said cour
C1+	be in session for the purpose		s to the said as		*
the Cit	y of Augus	Greenwood	19 94 and		said County and State, on
the roll.	emain in session from day to day by this Board that notice shall b	•	id to the taxpaye		• •
• .	TO THE PUBLIC AND TO T		T PITT OF	RE	
	COUNTY, MISSISSIPPI: "You are hereby notified the county, for the year 1924 have	at the real and persons been equalized acco	al property asses	sment rolls of the above n	amed ly for
:	inspection and examination, and shall be made in writing and filed	with the clerk of the E	Board of Supervi	y assessment therein contr isors of said	inea,
	County, on or before the said county, and that all assess approved by said Board of Supwhich may be corrected and pre Supervisors, and that said roll Board of Supervisors; and that	ments to which no observisors, and that all operly determined by is and the assessment	ojection is then a assessments to this Board, will	which objection is made be made final by this Boa	inally , and ird of
	"1. This Board will be in		oose of hearing	objections to the said a	ssess-
•	ments which may be filed, at the	courthouse in the	City	-	·
•	of Greenwood August	Si	aid County and	State on the 1st	_day
. '	of	·		., 19	
	"2. This Board of Superv lawfully filed, shall have been dis	isors will remain in s sposed of and all prope	session from da	ly to day until all object ide in the said rolls.	tions,
	"Witness the signature and s July	seal of the said Board o		21	. day
	THE ROARD OF SUPERVIS	ORSOF	LEFLORE	col	INTY
	Ву	/s/ Dr. Willi	am J. Ster President	wart	
		/s/ Willis B.	Brumfiel	<u>d</u>	<del></del>
ı	Ordered and adjudged this	July 21,	Clerk."	1994	
	•	, v.	President	~~~~	

74 N

5333 ORDER DECLARING EMERGENCY DUE TO TORRENTIAL RAINFALL AND APPROVING OVERTIME FOR CERTAIN COUNTY EMPLOYEES

DUE TO severe torrential rainfall and flash flooding as a result thereof, county employees were called out to work July 15, 16, and 17 and overtime was experienced.

It appearing that said overtime was incurred in order to protect property and save human lives, it is hereby ordered that this Board declare an emergency, at this the first Board meeting since said overtime occurrence and flooding, said declaration of emergency being for the purpose of compliance with the necessary laws of the State of Mississippi for such an occasion as this and said expenses incurred including overtime, the purchase of materials, and the use of equipment be allowed and approved under this declaration of emergency.

The foregoing having been introduced by Supervisor Stewart, duly seconded by Supervisor Moore, and unanimously approved by the Board on this the 21st day of July, 1994.

JUL-20-94 WED 8:56 UNIT SYSTEM

JULY 21, 1994

TO THE LEFLORE COUNTY BOARD OF SUPERVISORS, I GENE WALKER, ROAD MANAGER FOR THE LEFLORE COUNTY UNIT SYSTEM, ASKED THE FOLLOWING EMPLOYEES TO WORK SUNDAY JULY 17, 1994 DURING HEAVY RAINS THAT WERE EXPERIENCED THROUGH OUT LEFLORE COUNTY.

I RECOMMEND TO THE BOARD THE FOLLOWING EMPLOYEES BE PAID FOR THE TIME THEY PUT IN DURING THE RAIN STORM.

MARION MYERS	6.0 HOURS
ROGER CRIGLER	13.5 HOURS
NATHANIEL CRIGLER	13.5 HOURS
FREDDIE DAVENPORT	8.0 HOURS
LENNON POWELL	10.5 HOURS
JACKSON BROWN	10.5 HOURS
GENE WALKER	15.0 HOURS
HERMAN WALKER	4.0 HOURS
CLINION GRANTHAM	5.0 HOURS
JERRY EDWARDS	5.0 HOURS
SULLIVAN HAWKINS	15.0 HOURS
JERRY SMITH	15.0 HOURS

GENE WALKER, ROAD MANAGER Lene Walker . . .

#### RESOLUTION AUTHORIZING AND APPROVING EXECUTION 5333 OF AN EQUIPMENT LEASE-PURCHASE AGREEMENT WITH FIRST CONTINENTAL LEASING, A DIVISION OF BANK OF MISSISSIPPI FOR THE PURPOSE OF LEASE-PURCHASING CERTAIN EQUIPMENT

WHEREAS, the Board of Supervisors (the "Governing Body") of Leflore County, Mississippi (the "Lessee"), acting for and on behalf of the Lessee hereby finds, determines and adjudicates as follows:

- The Lessee desires to enter into an Equipment Lease-Purchase Agreement with the Exhibits attached thereto in substantially the same form as attached hereto as Exhibit "A" (the "Agreement") with First Continental Leasing, a division of Bank of Mississippi (the "Lessor") for the purpose of presently purchasing the equipment as described therein for the total cost specified therein (collectively the "Equipment") and to purchase such other equipment from time to time in the future upon appropriate approval;
- The Lessee is authorized pursuant to Section 31-7-13(e) of the Mississippi Code of 1972, as amended, to acquire equipment and furniture by Lease-purchase agreement and pay interest thereon by contract for a term not to exceed 5 years;
- It is in the best interest of the residents served by Lessee that the Lessee acquire 3. the Equipment pursuant to and in accordance with the terms of the Agreement;
- It is necessary for the Lessee to approve and authorize the Agreement. 4.
- 5. The Lessee desires to designate the Agreement as a qualified tax-exempt obligation of Lessee for purposes of Section 265(b)(3) of the Internal Revenue Code of 1986 (the "Code").

NOW, THEREFORE, BE IT RESOLVED by this Governing Body for and on behalf of the Lessee as follows:

Section 1. The Agreement and Exhibits attached thereto in substantially the same form as attached hereto as Exhibit "A" by and between the Lessor and the Lessee is hereby approved and Dr. William J. Stewart (the "Authorized Officer") is hereby authorized (the "Authorized Officer") is hereby authorized and directed to execute said Agreement on behalf of the Lessee.

Section 2. The Agreement is being issued in calendar year 1994.

Section 3. Neither any portion of the gross proceeds of the Agreement nor the Equipment identified to the Agreement shall be used (directly or indirectly) in a trade or business

carried on by any person other than a governmental unit, except for such use as a member of the general public.

- Section 4. No portion of the rental payments identified in the Agreement (a) is secured, directly or indirectly, by property used or to be used in a trade or business carried on by a person other than a governmental unit, except for such use as a member of the general public, or by payments in respect of such property; or (b) is to be derived from payments (whether or not to Lessee) in respect of property or borrowed money used or to be used for a trade or business carried on by any person other than a governmental unit.
- Section 5. No portion of the gross proceeds of the Agreement are used (directly or indirectly) to make or finance loans to persons other than governmental units.
- Section 6. Lessee hereby designates the Agreement as a qualified tax-exempt obligation for purposes of Section 265(b) of the Code.
- Section 7. In calendar year 1994, Lessee has designated \$\( \frac{2,558,320.00}{2,558,320.00} \) of tax-exempt obligations (including the Agreement) as qualified tax-exempt obligations. Including the Agreement herein so designated, Lessee will not designate more than \$10,000,000 of obligations issued during calendar year 1994 as qualified tax-exempt obligations.
- Section 8. Lessee reasonably anticipates that the total amount of tax-exempt obligations (other than private activity bonds) to be issued by Lessee during calendar year 1994 will not exceed \$10,000,000.
- Section 9. For purposes of this resolution, the amount of Tax-exempt obligations stated as either issued or designated as qualified tax-exempt obligations includes tax-exempt obligations issued by all entities deriving their issuing authority from Lessee or by an entity subject to substantial control by Lessee, as provided in Section 265(b)(3)(E) of the Code.
- Section 10. The Authorized Officer is further authorized for and on behalf of the Governing Body and the Lessee to do all things necessary in furtherance of the obligations of the Lessee pursuant to the Agreement, including execution and delivery of all other documents necessary or appropriate to carry out the transactions contemplated thereby in accordance with the terms and provisions thereof.

Following the reading of the foregoing resolution, James M. Hooper, Jr. moved that the foregoing resolution be adopted, Robert E. Moore seconded the motion for its adoption. The President put the question to a roll call vote and the result was as follows:

Voted: AYE Phillip B. Wolfe

Voted: \_AYE Robert E. Moore

Dr. William J. Stewart Voted: AYE

Voted: (Absent) Alix H. Sanders

Voted: AYE

James M. Hooper, Jr.

The motion having received the affirmative vote of all members present, the resolution adopted this the  $\frac{21st}{July}$ ,  $\frac{94}{July}$ . President day of

ATTEST:

(SEAL)

#### PAYROLL MANUAL CHECKS

July 1994

#### 5334 DEPOSIT GUARANTY NATIONAL BANK

Warrant #1919 Order that warrant issue to Deposit Guaranty National Bank in the amount of \$58336.70 representing employee withholdings for Federal Tax Deposit at this July Term of the Board of Supervisors and payable from Payroll Clearing Account.

#### 5335 STATE TAX COMMISSION

Warrant #1920 Order that warrant issue to the State Tax Commission in the amount of \$3760.56 representing amount withheld from employees at this July Term of the Board of Supervisors and payable from Payroll Clearing Account.

#### DEFERRED COMPENSATION PLAN c/o PERS

Warrant #1921 Order that warrant issue to the Government Employees' Deferred Compensation Plan of MS in the amount of \$1666.69 representing amount withheld from employees at this July Term of the Board of Supervisors and payable from Payroll Clearing Account.

#### BANK OF COMMERCE

5337 Warrant #1922 Order that warrant issue to the Bank of Commerce in the amount of \$72.98 representing amount withheld from an employee for a note payment re: State Tax Commission at this July Term of the Board of Supervisors and payable from Payroll Clearing Account.

#### THE VALLEY BANK

Warrant #1923 Order that warrant issue to The Valley Bank in the amount of \$1000.00 representing amount withheld from R. Moore for assignment of wages at this July Term of the Board of Supervisors and payable from Payroll Clearing

#### TUNICA COUNTY DHS--CHILD SUPPORT

Warrant #1924 Order that warrant issue to Tunica County DHS-Child Support in the amount of \$160.00 representing amount withheld from employees at this July Term of the Board of Supervisors and payable from Payroll Clearing Account.

#### LEFLORE COUNTY DHS--CHILD SUPPORT

5340 Warrant #1925 Order that warrant issue to Leflore County DHS--Child Support in the amount of \$1848.00 representing amount withheld from employees at this July Term of the Board of Supervisors and payable from Payroll Clearing Account.

#### MS DHS FEDERAL CREDIT UNION

Warrant #1926 Order that warrant issue to MS DHS Federal Credit Union in the amount of \$86.18 representing amount withheld from employees at this July Term of the Board of Supervisors and payable from Payroll Clearing Account.

#### JACKSON AREA FEDERAL CREDIT UNION

Warrant #1927 Order that warrant issue to Jackson Area Federal Credit Union in the amount of \$100.00 representing amount withheld from employees at this July Term of the Board of Supervisors and payable from Payroll Clearing Account.

#### MARION TAYLOR

5343 Warrant #1928 Order that warrant issue to Marion Taylor in the amount of \$165.00 representing amount withheld from a county employee for child support at this July Term of the Board of Supervisors and payable from Payroll Clearing Account.

#### UNIFORM IMAGE

Warrant #1929 Order that warrant issue to Uniform Image in the amount of \$336.00 representing amount withheld from employees at this July Term of the Board of Supervisors and payable from Payroll Clearing Account.

V.Tr. See July 1994

Page 2

#### PRINCIPAL MUTUAL GROUP INSURANCE

5345 Warrant #1930 Order that warrant issue to Principal Mutual Group Insurance in the amount of \$31904.21 representing amounts appropriated on and withheld from employees of the county, Chancery Clerk's office and the Circuit Clerk's office at this July Term of the Board of Supervisors and payable from Payroll Clearing Account.

#### EVLICO

1.7

5346 Warrant #1931 Order that warrant issue to EVLICO in the amount of \$136.30 representing amount withheld from employees at this July Term of the Board of Supervisors and payable from Payroll Clearing Account.

#### AMERICAN PUBLIC INSURANCE

5347 Warrant #1932 Order that warrant issue to American Public Insurance in the amount of \$141.45 representing amount withheld from employees at this July Term of the Board of Supervisors and payable from Payroll Clearing Account.

#### SECURITY LIFE INSURANCE

5348 Warrant #1933 Order that warrant issue to Security Life Insurance in the amount of \$25.43 representing amount withheld from employees at this July Term of the Board of Supervisors and payable from Payroll Clearing Account.

#### LAMAR LIFE INSURANCE

5349 Warrant #1934 Order that warrant issue to Lamar Life Insurance in the amount of \$222.51 representing amount withheld from employees at this July Term of the Board of Supervisors and payable from Payroll Clearing Account.

#### METROPOLITAN LIFE INSURANCE

5350 Warrant #1935 Order that warrant issue to Metropolitan Insurance in the amount of \$80.75 representing amount withheld from employees at this July Term of the Board of Supervisors and payable from Payroll Clearing Account.

#### AMERICAN FAMILY INSURANCE

535| Warrant #1936 Order that warrant issue to American Family Insurance in the amount of \$1366.88 representing amount withheld from employees at this July Term of the Board of Supervisors and payable from Payroll Clearing Account.

#### TREY EVANS, CIRCUIT CLERK

Warrant #1937 Order that warrant issue to Trey Evans, Circuit Clerk, in the amount of \$1088.81 representing amount withheld through July 1994 for Garnishment #14,967 at this July Term of the Board of Supervisors and payable from Payroll Clearing Account.

#### PUBLIC EMPLOYEES' RETIREMENT SYSTEM OF MS

5353 Warrant #1938 Order that warrant issue to the Public Employees Retirement System of MS in the amount of \$44257.63 representing amounts withheld and appropriated on employees at this July Term of the Board of Supervisors and payable from Payroll Clearing Account.

#### COMMONWEALTH NATIONAL INSURANCE

5354 Warrant #1939 Order that warrant issue to Commonwealth National Insurance in the amount of \$575.20 representing amount withheld from employees at this July Term of the Board of Supervisors and payable from Payroll Clearing Account.

#### NEW YORK LIFE INSURANCE

5355 Warrant #1940 Order that warrant issue to New York Life Insurance in the amount of \$176.00 representing amount withheld from employees at this July Term of the Board of Supervisors and payable from Payroll Clearing Account.

July 1994 Page 3

#### LIBERTY NATIONAL INSURANCE

Warrant #1941 Order that warrant issue to Liberty National Insurance in the amount of \$937.91 representing amount withheld from employees at this July Term of the Board of Supervisors and payable from Payroll Clearing Account.

#### COLONIAL INSURANCE

Warrant #1942 Order that warrant issue to Colonial Life & Accident Insurance Company in the amount of \$3785.16 representing amount withheld from employees at this July Term of the Board of Supervisors and payable from Payroll Clearing Account.

#### MS EMPLOYMENT SECURITY COMMISSION

Warrant #1943 Order that warrant issue to MS Employment Security Commission in the amount of \$17.39 representing amount due for Quarter 1, 1994 including interest, for two excluded employees on the first quarter report at this July Term of the Board of Supervisors and payable from Payroll Clearing Account.

#### MS EMPLOYMENT SECURITY COMMISSION

Warrant #1944 Order that warrant issue to MS Employment Security Commission in the amount of \$1588.56 representing amount due for Quarter 2 1994 for unemployment tax for employees of the county at this July Term of the Board of Supervisors and payable from Payroll Clearing Account.

IT IS ORDERED THAT THE BOARD DO NOW RECESS UNTIL MONDAY, JULY 25, 1994.

PRESIDENT

MONDAY, JULY 25, 1994, AT 4:00 P.M., BOARD MET PURSUANT TO RECESS. ALL MEMBERS PRESENT WITH THE EXCEPTION OF SUPERVISOR WOLFE. THE AGENDA FOR SAID MEETING

HILLIP B. WOLFE, Dies. 1 GREENWOOD, MS

**BOARD OF SUPERVISORS** 

LEFLORE COUNTY

POST OFFICE BOX 1468 GREENWOOD, MISSISSIPPI 38930

> TELEPHONE (601) 455-3904 FAX (601) 453-7460

REGULAR MEETINGS EACH MONDAY AT 4:00 P.M.

LEFLORE COUNTY BOARD OF SUPERVISORS

AGENDA

JULY 25, 1994

4:00 P.M.

Bid Opening for construction of Grade, Drain, Base and Hot Bituminous Surface Course on Streets in the Greenwood-Leflore Industrial Park in Greenwood, Leflore County, designated as CDBG Project No. 2-1139-037-ED-1F93

4:15 P.M.

Richard Delahoussaye, Corrections Corporation of America -Presentation to familiarize the Board and Prison Authority in their experience and expertise in finance, design, construction, renovation and management of new or existing

4:30 P.M.

Order appointing Mike Bruce authority to requisition and receive for the Unit System during the week of July 25, 1994 while Judy Burgoon is out.

4:35 P.M.

Other New Business

ORDER RECEIVING BIDS AND AWARDING CONTRACT FOR THE CONSTRUCTION OF GRADE, DRAIN, BASE AND HOT BITUMINOUS SURFACE COURSE ON STREETS IN THE GREENWOOD-LEFLORE INDUSTRIAL PARK IN RE: CDBG PROJECT NO. 2-1139-037-ED-IF93

BE IT REMEMBERED that this Board of Supervisors has heretofore published its Notice of Intention to receive bids on this the 25th day of July, 1994 for the construction of grade, drain, base and hot bituminous surface course on streets in the Greenwood-Leflore Industrial Park, said publication having been made in the Greenwood Commonwealth, a local newspaper with general circulation in the area, said publication having been made in the manner and form as required by law and as evidenced by the Proof of Publication made a part of this order.

 $\label{eq:construction} \mbox{There being the bids of J. J. Ferguson Sand and Gravel, Inc.} \\ \mbox{and Guy Jones, Jr. Construction Company to-wit:} \\$ 

O	1
Х	1

### PROOF OF PUBLICATION

BOARD OF SUPERVISORS
OF LEFLORE COUNTY
STATE OF
MISSISSIPPI
SECTION 900
NOTICE TO CONTRACTORS

Sealed bids will be received by the Board of Supervisors of Le fore County in Greenwood, Mississippi until 4:00 o'clock, P.M., Mon day, July 25, 1994 and shortly thereafter publicly opened for the construction of Grade, Drain, Base and Hot Bilaminous Surfact Course on Streets in the Greenwood-Lellore Industrial Park it Greenwood, Lellore County, designated as CDBG Project No 2-1139-037-ED-IF93.

_	CITY OF GREENWOOD	o.	
i	LEFLORE COUNTY	•	
	Before me, Pan	Downing, a Notary	Public,
	of said County, personally app	cared Kristi Herber	+
1-	Clerk of the Greenwood Comm Leflore County, who, on oath, sta	ited that the notice attached he	reto was
er En	published in said newspaper for	Two_times, b	eginning
·	23 June 19 9, an	d ending 30 June	
	19_94, in the following issue	s, to-wit:	
·	Vol. 98 No. 199	Dated 23 June	_19_99
a)	Vol. 98 No. 105	Dated 30 June	_199
	VolNo	Dated	19
a)	VolNo	Dated	_19
	VolNo	Dated	19
1	VolNo	Dated	19
	Printer's Fee \$	Clerk's Fee	
	K^	iste Harbert	Clerk
0	Sworn to and subscribed be	ore me ship the track	_day of
s)	Jues	94	
ďί			

My Commission Emires Sept. 24, 1993

#### PROPOSAL

•		Date	ly 25 . 1994
Proposal of	Lerguson	Sand + Tha	uel clne
-00		1 30 Draw	er 660
	Thoone	wood ms 3	8935-0660
for constructing the fo	llowing designate	d project within the	time hereinafter specified
Board of Supervisors			-
Leflore	County,	Greenwood	
Sirs: The following is	made on behalf of	J.J. Fergu	sand +
,			
			<u> </u>
<del></del>	· · · · · · · · · · · · · · · · · · ·	(Names and Address	ses of those interested)

and no others. Evidence of my (our) authority to submit the Proposal is hereby furnished. The Proposal is made without collusion on the part of any person, firm or corporation. I (we) certify that I (we) have carefully examined the proposal. On this basis, I (we) propose to furnish all necessary machinery, tools, apparatus and other means of construction and do all the work and furnish all the materials in the manner specified. I (we) understand that the quantities mentioned below are approximate only and are subject to either increase or decrease, and hereby propose to perform any increased or decreased quantities of work at the unit prices bid.

The following is my (our) itemized Proposal:

				CDBG PROJ	CDBG PROJECT NO. 2-1139-037-ED-1F93	139-037-EI	)-IF93		
SECTI	SECTION 902 PROPOSAL (Sheet No. 2-A)	2-A)			LEPLORE	ORE	100	COUNTY	
FOR: PROJE	FOR: CONSTRUCTION OF GRADE, D PROJECT NO. 2-1139-037-ED-IF9	F GRADE, DRAIN, 037-ED-IF93 IN	BASE & SUI	RAIN, BASE & SURFACING ON STREETS IN THE GREENWOOD-LEFLORE INDUSTRIAL PARK AND BEING CDBG 3 IN THE COUNTY OF LEFLORE.	EFLORE INDU	STRIAL PAS	R AND BEING	CDBG	
M) I	(We) agree to complete the		entire project within	within 100 working days.	ر د د				
	BII	BIDS WILL NOT BE	*** S CONSIDERED	*** SPECIAL NOTICE TO BIDDERS: **** BE CONSIDERED UNLESS BOTH UNIT PRICES AND ITEM TOTALS ARE ENTERED	ALS ARE ENTI	ERED			
REF.	PAY 1 ITEM NO. 1	APPROX.	1 TIND	DESCRIPTION	I UNIT	PRICE	I TEM I	TOTAL	3.
ROADV	ROADWAY ITEMS						No.	N ACT	. , .
Ξ	S-200-A	Lump Sum	L.S.	Mobilization	XXXXXXX XXXXXXXX X XXXXXXXX X X X X X	II XXXXXXXX	14000	00	
(3)	S-201-A	Lump Sum	L.S.	Clearing & Grubbing	XXXXXXXXXX	XXXXXXX II	7 500	00	• •
(3)	S-203-A	3,242.0	Cu. Yd.	Unclassified Excavation (PM)	7	1 96	15,885	₹ 0¢	,
9	S-203-E	884.0	Cu. Yd.	Borrow Excavation (A.H.) (Contractor Furnished) LVM, Cl. 9	8	11 00	7072	00	
(5)	S-204-A	15,623.0	Sta. Id.	. Haul of Unclassified Excavation (PM)	, I	11 0/1	7.562	30	
9)	S-208-A	13.47	Station	Light Linear Grading	200	11 20	6, 735	00	
8	S-301-A(W)	276.6	Ton	Plant Mix Bituminous Base Course, (Trench Widening)	077	11 00 07	11,064	00	`

84										_			
COUNTY	ral cent	50	00	So	00	00	00	00	00	00	00	7	
37-ED-IF93	ITEM TOTAL DOLLAR I	74 782	14 789	2/2 73/	1,4/4	1 100	8447	000	740	4,728	500	7250	
. 2-1139-0: LEFLORE	RICE II CENT II	ء ا = =	== == == == == == == == == == == == ==	::	==== 0S	===	ا] ا ا کو اا		20	00	00	00	
CDBG PROJECT NO. 2-1139-037-ED-IF93	UNIT PRICE DOLLAR ! CI	7		37	29	550	31	500	8/	51	500	26	
CDBG 1	DESCRIPTION	Granular Material (LVM) (Class 4, Group "B")	Mixing, Shaping and Compaction	Hot Bituminous Pavement Surface Course	24" Reinforced Concrete Pipe, Class III	24" Reinforced Concrete End Section	22" x 13½" Concrete Arch Pipe, Class A III	22" x 131" Concrete Arch Pipe End Sections	. 15" Pipe Removed and Relaid	Concrete Curb, (Header)	Adjustment of Manhole	Concrete Island Pavement	
	UNIT 1	Cu. Yd.	Sq. Yd.	Ton	Lin. Ft.	Each	0 Lin. Ft.	0 Each	Lin. Pt.	Lin. Ft.	L.S.	278.87 Sq. Yd.	
2-B)	APPROX. I	9,971.0	14,789.0	5,749.5	48.0	2.0	56.0	2.0	40.0	315.2	1.0	278.87	
neet No.	PAY 1 ITEM NO. 1	S-304	s-310-p	S-403-C	S-603-C-A	S-603-C-B	S-603-C-E	S-603-C-F	S-603-R-B	S-609-B	s-613-D	S-616-A	
SECTION 902 PROPOSAL (SI	3EF. 1	(8)	(6)	(10)	(11)	(12)	(13)	(14)	(15)	(91)	(11)	(18)	·

				CDBC	CDBG PROJECT NO.	- 1	2-1139-037-ED-IF93	
SECTION 902 PROPOSAL (SI	SECTION 902 PROPOSAL (Sheet No. 2-C)	<b>©</b>			Le	Leflore		COUNTY
EF.	I PAY I I ITEM NO. I	APPROX. 1 QUANTITY !	UNIT !	DESCRIPTION	DOLLAR 1 C	RICE !!	ITEM TO DOLLAR	TOTAL 1 CENT
(19)	901-8-618	Lump Sum	L.S.	Maintenance of Traffic	XXXXXXXXX XXXXXXXXX	XXXXXXX II	3.000	, 00
(20)	901-S-618-A	0.0	Sq. Pt.	Additional Construction Signs	9	11 00 <sup>1</sup> 9		00,00
(21)	901-S-619-B	0.596	Hile	Traffic Stripe (Skip Yellow) (Code FDWBIY)	クガカ	0	292	72
(22)	901~S-619-D	2.060	Mile	Traffic Stripe (Continuous White)(Gode FDWBIW)	0	===	0,0	iki 🤸
(23)	901-S-619-E	5,519.0	Lín. Ft.	Traffic Stripe (Continuous Yellow)(Code FDWBIY)	2 0	20 7	772	27
(24)	901~S~106	270.0	Lin. Pt.	Detail Traffic Stripe	0		87/	50
(23)	s-630-1	7.0	Each	Reflectorized Traffic Warning Sign (Encapsulated Lens)	/2/	65	850	1050
(26)	S-630-2	8.0	Each	Reflectorized Traffic Regulatory Sign (Encapsulated Lens)	121	50	972	00
			-	SUB-TOTAL ROADWAY ITEMS	ADWAY ITEMS		\$ 35/3	35/463.72
ROSIC	ROSION CONTROL ITEMS							
(27)	S-212-B	2.0	Ton	Commercial Pertilizer (13-13-13)	85		00.	00

Seeding
Vegetative Materials for Mulch
.Asphalt Emulsion for Mulch
í
•
1

#### PROPOSAL (Continued)

I (we) further propose to execute the attached contract agreement as soon as the work is awarded to me (us), and to begin and complete the work on a timely basis satisfactory to Leflore County.

Respectfully submitted,

Title Monident

Address Palacular 660

Journal of Sagas

Our corporation is chartered under the Laws of the State of Mississippi

and the names, titles and business addresses of the executives

are as follows:

Address

#### CONTRACT

CONTRACT FOR CDBG Pro	ject No. 2-1	139-03	37-ED-IF93	*	
Located in the County of	Leflore			,	
State of Mississippi County of Leflore				,	

This contract entered into by and between the Board of Supervisors of <a href="Leflore">Leflore</a> County, Mississippi, on the one hand, and the undersigned contractor, on the other, witnesseth:

That, in consideration of the payment by the Board of Supervisors of the prices set out in the proposal hereto attached, to the undersigned contractor, such payment to be made in the manner and at the time or times specified in the specifications and the special provisions, if any, the undersigned contractor hereby agrees to accept the prices stated in the proposal in full compensation for the furnishing of all materials and equipment and the executing of all the work contemplated in this contract.

It is further agreed that for the same consideration, the undersigned contractor shall be responsible for all loss or damage arising out of the nature of the work aforesaid, or from the action of the elements, and unforeseen obstructions or difficulties which may be encountered in the prosecution of the same and for all risks of every description connected with the work for faithfully completing the whole work in good and workmanlike manner according to the requirements of the Board of Supervisors.

It is further agreed that the work shall be done under the direct supervision and to the complete satisfaction of the County Engineer, or his authorized representatives.

It is agreed and understood that each and every provision of law and clause required by law to be inserted in this contract shall be deemed to be inserted herein and this contract shall be read and enforced as though it were included herein, and, if through mere mistake or otherwise any such provision is not inserted, or is not correctly inserted, then upon the application of either party hereto, the contract shall forthwith be physically amended to make such insertion.

The Contractor agrees that he has read each and every clause of this Contract, and fully understands the meaning of same and that he will comply with all the terms, covenants and agreements therein set forth.

Witness our signatures this the 25 <sup>11</sup>	day of, 1997
(1)	(2) BOARD OF SUPERVISORS
Contractor(s)	1 LEFLORE County
BY	- Ble Ellian & Terrait X
TITLE	President
Signed and Sealed in the presence of: (names and addresses of witnesses)	
(1) Willia 13to Remysel A	
Award authorized by the Board of Supervis	cors of My County in session on the 19 79 Minute Book No. 139 Page

#### PROPOSAL

1900年 安格

		Date <u>づ</u>	5 July 1994
Proposal of	vy Jones	In Consti	D: 100f MIST. T8978
	<u>,</u>		time hereinafter specified
Board of Supervisors			·
Leflore	County,	Greenwood	, Mississippi
irs: The following is	s made on behalf of	Greenwood	es Jr Const. Co. Mar 3897;
			· · · · · · · · · · · · · · · · · · ·
		(Names and Addres	ses of those interested)

and no others. Evidence of my (our) authority to submit the Proposal is hereby furnished. The Proposal is made without collusion on the part of any person, firm or corporation. I (we) certify that I (we) have carefully examined the proposal. On this basis, I (we) propose to furnish all necessary machinery, tools, apparatus and other means of construction and do all the work and furnish all the materials in the manner specified. I (we) understand that the quantities mentioned below are approximate only and are subject to either increase or decrease, and hereby propose to perform any increased or decreased quantities of work at the unit prices bid.

The following is my (our) itemized Proposal:

90 FOR: CONSTRUCTION OF GRADE, DRAIN, BASE & SURFACING ON STREETS IN THE GREENWOOD-LEFLORE INDUSTRIAL PARK AND BEING CDBG PROJECT NO. 2-1139-037-ED-IP93 IN THE COUNTY OF LEFLORE. CDBG PROJECT NO. 2-1139-037-ED-IF93 LEFLORE working days. 100 I (We) agree to complete the entire project within SECTION 902 PROPOSAL (Sheet No. 2-A)

\*\*\* SPECIAL NOTICE TO BIDDERS: \*\*\*\*
BIDS WILL NOT BE CONSIDERED UNLESS BOTH UNIT PRICES AND ITEM TOTALS ARE ENTERED

REF.	l PAY	APPROX.			I UNIT	UNIT PRICE	ITEM TOTAL	OTAL
0	I ITEM NO.	QUANTITY	I UNIT I	DESCRIPTION	DOLLAR	CENT !!	DOLLAR	CENT
		• ,				= =		
ROADW	ROADWAY ITEMS			Sart.		=======================================	-	<u>.</u>
3	S-200-A	Lump Sum	L.S.	Wobilization	XXXXXXX XXXXXXXX	XXXXXXX II	3500 00	00
(2)	S-201-A		L.S.	Clearing & Grubbing	XXXXXXX XXXXXXX XXXXXXXX XXXXXXXX XXXXXX	II XXXXXXXX	5000 00	00
(3)	S-203-A	3,242.0	Cu. Yd.	Cu. Yd. Unclassified Excavation (PH)	<b>√</b>	76	29/2/8	29
(4)	S-203-E	884.0	Cu. Yd.	Borrow Excavation (A.H.) Cu. Yd. (Contractor Furnished) LVM, Cl. 9	9	09	5 834 HB	04
(5)	S-204-A	15,623.0	Sta. Id.	Sta. Yd. Haul of Unclassified Excavation (PM)		4	70 HU81	12
(9)	S-208-A	13.47	Station	Station Light Linear Grading	135:00	11 00	1683 178	18
(2)	S-301-A(#)	276.6	Ton	Plant Mix Bituminous Base Course, (Trench Widening)	1/2/00	93	12 HW 00	00

7		. 1									1		- i 1	91
	COUNTY	TAL	100 S	£37.	36	00	00	00	00	00	707	, 00	53	
7	2-1139-037-ED-1F93	ITEM TOTAL DOLLAR !	6174618		238604 26	044/	980	00 0891	086	720 00	OH 4666	400	5298 53	
	CDRG PROJECT NO. 2-1139-0	UNIT PRICE II	8 75		41,50	30,00	490:00	30108	1165,00	18.00	25 6	400 00	19 00	
	CDRG P	DESCRIPTION	Granular Material (LVM) (Class 4, Group "B")	Mixing, Shaping and Compaction	Hot Bituminous Pavement Surface Course	24" Reinforced Concrete Pipe, Class III	24" Reinforced Concrete End Section	22" x 13}" Concrete Arch Pipe, Class A III	22" x 13}" Concrete Arch Pipe End Sections	15" Pipe Removed and Relaid	Concrete Curb, (Header)	Adjustment of Manhole	Concrete Island Pavement	
		UNIT 1	Cu. Yd.	Sq. Yd.	Ton	Lin. Pt.	Each	Lin. Pt.	Each	Lin. Pt.	Lin. Pt.	L.S.	278.87 Sq. Yd.	
	2-B)	APPROX. 1	9,971.0	14,789.0	5,749.5	48.0	2.0	56.0	2.0	40.0	315.2	1.0	278.8	
]	neet No.	PAY 1 ITEM NO. 1	S-304	S-310-D	S-403-C	S-603-C-A	S-603-C-B	S-603-C-K	S-603-C-F	S-603-R-B	S-609-B	S-613-D	S-616-A	
]	SECTION 902 PROPOSAL (SI	REF. I	(8)	(6)	(10)	(11)	(12)	(13)	(14)	(15)	(16)	(17)	(18)	

TEM	J	]		DESCRIPTION OF THE PERSON OF T	The state of the s				}
1 TEM NO. 2-C)	• •					•			95
Traffic Stripe (Continuous   1901		6			8	ING PROJECT N	- 1	-037-ED-IF93	
TEM NO.   QUANTITY   UNIT   DESCRIPTION   TOULAR   CENT	PROPOSA	L (Sheet No.	2- C)				Leflore		COUNTY
901-5-618	REF.	PAY I ITEM NO. I	APPROX. QUANTITY	I UNIT !	DESCRIPTION	I DOLLAR	PRICE   CENT	II ITEM TO	1 1
901-S-619-A 0.0 Sq. Ft. Additional Construction Signs 6 00    901-S-619-B 0.596 Mile (Code FDMERT) 350 00    901-S-619-D 2.060 Mile White) (Code FDMERT)	(19)	901-S-618	Lump Sum	L.S.	Maintenance of Traffic	XXXXXXX	T	ľ	
901-S-619-B 0.596 Mile (Code FONBIT)  901-S-619-B 2.060 Mile (Code FONBIT)  901-S-619-E 5.519.0 Lin. Ft. Traffic Stripe (Continuous HOD DO HOD NOTE)  901-S-619-E 5.519.0 Lin. Ft. Traffic Stripe (Continuous HOD DO HOD NOTE)  901-S-619-E 5.519.0 Lin. Ft. Traffic Stripe (Continuous HOD DO HOD HOD NOTE)  901-S-619-E 5.519.0 Lin. Ft. Traffic Stripe (Continuous HOD DO HOD HOD NOTE)  901-S-619-E 5.519.0 Lin. Ft. Traffic Stripe (Continuous HOD DO HOD HOD DO HOD HOD DO HOD HOD DO HO	(20)	901-S-618-A	0	Sq. Ft.	Additional Construction Signs		00 19	===	00,00
901-5-619-D 2.060 Mile White) (Code FDWEIV)  100	(21)	901-S-619-B	0		Traffic Stripe (Skip Yellow) (Code FDWBTY)	 iv	00 0		
901-S-619-E 5,519.0 Lin. Pt. Tellow) (Code FDWBYY) 901-S-619-H 270.0 Lin. Pt. Detail Traffic Stripe  S-630-1 7.0 Each Sign (Encapsulated Lens)  S-630-2 8.0 Each Sign (Encapsulated Lens)  Sign (Encapsulated Lens)  Sign (Encapsulated Lens)  SUB-TOTAL ROADWAY ITEMS  S-212-B 2.0 Ton Commercial Fertilizer (13-13-13)  1480:00	(22)	901-S-619-D	2	0 Mile	Traffic Stripe (Continuous White)(Code FDWBIW)	<i>1</i> #	00,00	          	00
S-619-H   270.0   Lin. Pt.   Detail Traffic Stripe   60	(23)	901-S-619-E	5,519	Lin. Pt.	Traffic Stripe (Continuous Yellow)(Code FDWBIY)	<b></b>	 e/	===	38
S-630-1 7.0 Each Sign (Encapsulated Lens) /36.00		901-S-619-H	270	Lin. Pt.	Detail Traffic Stripe		09	16.2	00
S-630-2 8.0 Each Sign (Encapsulated Lens) /35100	(25)	S-630-1	7.0	Each	Reflectorized Traffic Warning Sign (Encapsulated Lens)		2.00	11 948	100
CON CONTROL ITEMS $s_{-212-B} = 2.0  Ton \qquad Commercial Fertilizer (13-13-13) \qquad 1/8D \mid DO \mid 11 \mid 11 \mid 11 \mid 11 \mid 11 \mid 11 \mid 1$	(26)	s-630-2	8.0	· I	Reflectorized Traffic Regulatoring Sign (Encapsulated Lens)		- 5.00	1080	00:
CONTROL ITEMS		· ·			SUB-TOTAI	L ROADWAY IT	EMS	\$ 3986	43.57
S-212-B 2.0 Ton Commercial Pertilizer (13-13-13)   1480   0.0   11   11   11   11   11   11	EROSIO	IN CONTROL ITE	ZMS					===	
	(27)	S-212-B	2.0	l J	Commercial Pertilizer (13-13-		0010	111 960	100

	ר		, 1 ,	1		·	_ · · _	1301		agir I	1	I	·	1	93
	<u> </u>	COUNTY	AL CENT	20	90	ر ایر ایر	2,00	* 405318.57	, h & 6						
			ITEM TOTAL DOLLAR 1	312500	3000 000	20. 25.65	, 7336,80	4053							·
	37-80-1								===	_==	===	===	===	===	===
	CDBG PROJECT NO. 2-1139-037-ED-IP93	LEFLORE	CE !!	" OC	= = = 2	20	SUB-TOTAL EROSION CONTROL ITEMS:	TOTAL BID:							
	) 8 8	LEF	UNIT PRICE	125,00	200 00		N CONTRO	TOT							
	G PROJEC		1 000.	7	Z		EROSIO								
	ě				ılch		IB-TOTAL								
	1		7		s for Mu	r Mulch	S								) .   1 .
1	i i		DESCRIPTION		Vegetative Materials for Mulch	Asphalt Emulsion for Mulch									,
	l		DES	lng	tative P	alt Emul									
				Seeding	Vege	Asph				.,					
			UNIT	Acre	Ton	Gal.									
	]		APPROX. 1 QUANTITY 1	5.0	10.0	1,500.0									
	j	2-D)	1 1			1,5									
	1	SECTION 902 PROPOSAL (Sheet No.	PAY I	14	S-215-A	S-215-B									
	]	SECTION 902 PROPOSAL (SP		S-214											
	}	SECT PROP(	REF.	(28)	(29)	(30)									

1	. ,
	PROPOSAL (Continued)
I (we) further propose as the work is awarded to m timely basis satisfactory to I	to execute the attached contract agreement as soon e <del>(us),</del> and to begin and complete the work on a leftore County.
	Respectfully submitted,
	By Jun Amer In Contractor
	Title Owner
· .	Address ///9 MEloon Street
Date 25 July	19 94 Creminal Mis. 3
(To be filled in if a corporat	ion)
Our corporation is char	tered under the Laws of the State of
and the n	ames, titles and business addresses of the executives
are as follows:	
President	Address
Secretary	Address
Treasurer	Address

Finding that the bid of J. J. Ferguson Sand and Gravel, Inc. was the lowest and best bid received, Supervisor Sanders introduced a motion that the Board accept said bid. Supervisor Stewart seconded the motion which, when voted upon, was approved unanimously. So ordered on this the 25th day of July, 1994. It is noted that Supervisor Wolfe was absent and not voting.

ORDER APPOINTING MIKE BRUCE, RECEIVING CLERK IN THE ABSENCE OF JUDY BURGOON THE WEEK OF JULY 25 - 29

IT APPEARING to this Board that Judy Burgoon is the only person in the Unit System Office designated as Receiving Clerk and that said Judy Burgoon will be on vacation the week of July 25 - 29; and,

IT APPEARING to this Board that it needs to appoint a person in interim to serve as Receiving Clerk in her absence, it is hereby ordered that Mike Bruce, Assistant Road Manager, be and he hereby is appointed Receiving Clerk in the Unit System Office during the absence of Judy Burgoon.

SO ORDERED on this the 25th day of July, 1994.

ORDER APPROVING EMPLOYMENT OF YOLANDA WRIGHT FOR LEFLORE COUNTY DEPARTMENT OF HUMAN SERVICES

97

THERE NEXT CAME ON FOR CONSIDERATION the matter of receiving a request from Chris M. Andrews, Director, Leflore County Department of Human Services who is being represented by Inez Gilmore, that Yolanda Wright be approved for employment to replace Rebecca Kwong, who is now Leflore County Purchase Clerk. Said request to-wit:



#### STATE OF MISSISSIPPI DEPARTMENT OF HUMAN SERVICES

JULY 20, 1994

TO: THE LEFLORE COUNTY BOARD OF SUPERVISORS

Urnio Um. andrews

FROM:

CHRIS M. ANDREWS, DIRECTOR LEFLORE COUNTY DEPARTMENT OF HUMAN SERVICES

I WOULD LIKE TO REPLACE REBECCA KWONG, WHO IS NOW THE COUNTY PURCHASING CLERK WITH YOLANDA WRIGHT. SHE WILL WORK 32 HOURS PER WEEK AND HER SALARY WILL BE \$ 4.50 AN HOUR.

Will begin 8-2-94

Having considered the foregoing, on motion made by Supervisor Stewart, duly seconded by Supervisor Hooper, and unanimously approved by those members in attendance, it is hereby ordered that the employment of Yolanda Wright, at the salary of \$4.50 per hour be and it hereby is approved. So ordered on this the 25th day of July, 1994.

It is noted that Supervisor Wolfe was absent and not voting.

ORDER RECEIVING NOTICE OF INTENTION OF THE LEFLORE COUNTY BOARD OF SUPERVISORS TO RECEIVE BIDS FOR FUEL

#### NOTICE OF INTENTION OF THE LEFTORE COUNTY BOARD OF SUPERVISORS TO RECEIVE BIDS

The Leflore County Board of Supervisors, Greenwood, Mississippi, requests your firm bid for any or all of the following items: DIESEL FUEL, REGULAR UNLEADED, PREMIUM UNLEADED, and LP GASOLINE.

Bids will be received until 4:00 P.M., Monday, August 22, 1994, and opened immediately thereafter.

Specifications can be obtained from the Purchasing Department located in the Leflore County Courthouse, P.O. Box 8165, Greenwood, Mississippi 38930 or by calling (601) 453-1549.

Only firm bids for a period of time commencing Tuesday, August 23, 1994 and running until Monday, November 21, 1994, will be considered. Any bid which is not a firm bid will be rejected.

A contract for the purchase of fuel shall be based upon the lowest firm price submitted, and if the bids received are unsatisfactory, the Board reserves the right to reject any and all said bids.

Sealed bids should be plainly marked "BID". Bids should be filed with the Chancery Clerk's office in the Leflore County Courthouse, P.O. Box 1468, Greenwood, Mississippi 38930.

Given by order of the Leflore County Board of Supervisors on the 25th day of July, 1994.

(SEAL)

BECKY M. KWONG, PURCHASING AGENT LEFLORE COUNTY, GREENWOOD, AUGUST 1 & 8, 1994

#### 5364 ORDER ALLOWING TRAVEL EXPENSE TO BE INCURRED BY BECKY KWONG, PURCHASE

Comes now Becky Kwong, Purchase Clerk, Leflore County, Mississippi, who represents to this Board of Supervisors that she should incur travel expenses in the performance of her job by traveling to: Meridain, MS, October 16-18, 1994, to attend MAGPA annual convention, and further requests that this Board of Supervisors authorize said request for travel authority on county business and that Leflore County, Mississippi, pay the actual costs incurred, not exceeding the legal limitations approved by law and only for those official expenses authorized by law.

Having received the above request and having determined that it is in the best interest of Leflore County that Becky Kwong be allowed to incur travel related expenses in the performance of her duties, and to later be reimbursed for said expense upon filing a documented travel voucher.

Be it Resolved that Becky Kwong be and she hereby is authorized to incur travel related expense in the performance of her duties and present to the Clerk of this Board of Supervisors a documented travel voucher consisting of cash receipts, invoices and other supporting data verifying expenses for allowance by this Board.

So ordered on this the 25th day of July, 1994

5365

ORDER RECEIVING AGREEMENT CONCERNING LEFLORE COUNTY, MISSISSIPPI GENERAL OBLIGATION ROAD AND BRIDGE BONDS, SERIES 1994, FIRST SECURITY BANK, BATESVILLE, MS

## AGREEMENT CONCERNING LEFLORE COUNTY, MISSISSIPPI GENERAL OBLIGATION ROAD AND BRIDGE BONDS, SERIES 1994

First Security Bank, Batesville, Mississippi (the "Bank"), hereby acknowledges receipt of the Bond Resolution adopted by the Board of Supervisors of Leflore County, Mississippi (the "Board" of the "County"), wherein the Bank was designated as the paying agent, registrar and transfer agent (the "Paying Agent") for the General Obligation Road and Bridge Bonds, Series 1994 (the "Bonds") of the County, and hereby accepts said designation. The Bank further acknowledges that it has reviewed the Bond Resolution for the Bonds and agrees to act as Paying Agent pursuant to the provisions thereof. provisions thereof.

A copy of the Bank's schedule of compensation which details its current bond registrar/transfer/paying agent fees is attached. However, the Bank reserves the right to adjust the fees upon sixty (60) days prior written notice to the Chancery Clerk of the County.

This the 20th day of July, 1994.

Officer: William R. Fleming
Name of Bank: First Security Bank
Batesville, Mississippi

The foregoing Agreement Concerning the Leflore County, Mississippi, General Obligation Road and Bridge Bonds, Series 1994, has been accepted by the Board of Supervisors of Leflore County, Mississippi, and entered on its minutes.

This the 25th day of July

- 10 mail

## FIRST SECURITY BANK PAYING AGENCY FEE SCHEDULE

#### I. REGISTRAR/TRANSFER/PAYING AGENT UNDER BOND/NOTE INDENTURE

#### A. Acceptance Fee:

\$700.00 for the first million (or lesser fraction thereof) of Principal Bonds or Notes issued.

\$300.00 per million (or lesser fraction thereof) for each of the next four million of Principal Bonds or Notes issued.

\$100.00 per million (or lesser fraction thereof) for each million thereafter of Principal Bonds or Notes issued.

#### B. Annual Administrative Fee:

\$600.00 for the first million (or lesser fraction thereof) of Principal Bond or Notes outstanding.

\$200.00 per million (or lesser fraction thereof) for each million thereafter of Principal Bonds or Notes issued.

#### C. Registration and Transfer Fee:

Initial Charge for Registration: \$ 1.00 per Bond
Transfer Fee to successor Agent: 1/10th of 1% of principal balance or \$1,000.00 whichever is less

#### D. Principal and Interest Payment Fee:

One-half of one percent of the amount of interest paid, and, One-eighth of one percent of the amount of principal paid regarding scheduled payments; and in addition, for early redemption/Call: \$150.00 per maturity.

#### E. Miscellaneous Charges and Fees:

Cost of printing bonds, forms, postage, insurance and other actual out-of-pocket expenses.

ORDER RECEIVING LEGAL NOTICE OF PUBLICATION OF FINAL SETTLEMENT OF CONTRACT IN RE: FEDERAL AID PROJECT NO. RSG-0042(10)B

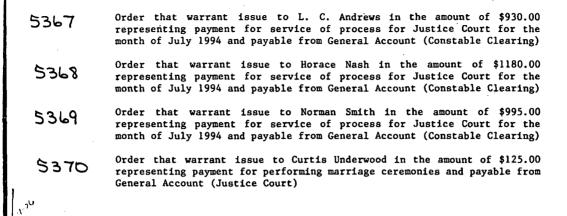
### LEGAL NOTICE OF PUBLICATION OF FINAL SETTLEMENT OF CONTRACT

Notice is hereby given that the contract between the Board of Supervisors of Leflore County, Mississippi, on the one part, and Traffic Control Products, Inc., on the other part, dated the 17th day of September, 1993, for the construction of Federal Aid Project No. RSG-0042(10)B being a section of "A thru "Z" & "AA" thru "HH"Road in Leflore County, Mississippi, has been fully and completely performed and final settlement thereunder has been made.

This notice is given under Section 31-5-53, Mississippi Code of 1972, in pursuance of the authority conferred upon me by order of the Board of Supervisors of Leflore County, in Minute Book 139, Page  $\boxed{02}$ .

Dated this <u>25</u> day of <u>July</u>, 19 94.

Clerk of the Board of Supervisors Leflore County, Mississippi



The same of the same of the same of the same of

- Order that warrant issue to Leflore Credit Bureau & Collection Agency, Inc. in the amount of \$926.05 representing payment for fees for collection Justice Court fines and payable from General Account (Justice Court)
- 5372 Order that warrant issue to Mort Jordan in the amount of \$109.92 representing overibd on tax sales redeemed April 1994 and June 1994 and payable from General Account (General County)
- Order that warrant issue to Sunburst Bank, Greenwood in the amount of \$66,831.13 representing payment of principal in the amount of \$65,000.00, interest in the amount of \$1,787.50 and fee in the amount of \$43.63 on Leflore County General Obligation Public Improvement Bonds, Series 1979 and payable from General Account (Civic Center B & I)
- 5374 Order that warrant issue to First Continental Leasing in the amount of \$4009.07 representing first rental in advance on Schedule No. 18 and payable from General Account (Sheriff's Department)
- S375 Order that warrant issue to Franklin D. Abraham in the amount of \$56.74 representing overbid on tax sales redeemed June 1994 and payable from General Account (General County)

"á\

Order that warrant issue to Postmaster in the amount of \$3000.00 representing payment for postage for Department of Human Services and payable from General Account (DHS)

ORDER RECEIVING BUDGET AMENDMENTS FOR THE MONTH OF JULY 1994

LEFLORE COUNTY

FIND	ACCOUNT	ADICINAL BILIDGET	AMENOMENT	אונישטכט פווספדר	מיייים אונישטאניין
General County	Rental Income	100,000.00	12,131,42	112.131.42	Unbudgeted Revenue
	Concessions	10,000.00	5,000.00	15,000.00	Unbudgeted Revenue
	Reimb-Ct Cost-Other Counties	68,000.00	5,000.00		Unbudgeted Revenue
	Total General Co. Revenue Amends.		22,131.42		
General County	Tax Collector				
	Personal Services	163,855,00	(400.00)	163,455.00	Amend to other category
	Consumable Supplies	4,315.00	400.00		Unbudgeted Expenditures
	Total Tax Coll. Expend. Amends.		0.00		
General County	County Administration				
	Capital Outlay	1,110.00	500.00	1,610.00	Unbudgeted Expenditures
	Total Co. Admn. Expend. Amends.		500.00		
General County	Maint of Public Buildings				
	Personal Services	37,589.00	10,530.00	48,119.00	Unbudgeted Expenditures
	Contractual Services	174,650.00	8,000.00	182,650.00	Unbudgeted Expenditures
	Total Maint, of Pub. Bldgs. Expend. Amends.		18,530.00		
General County	Veterans Service				
	Consumable Supplies	0.00	128.75	128.75	Unbudgeted Expenditures
	Total Veterans Serv. Expend. Amends.		128.75		
General County	Justice Court				
	Contractual Services	8,895.00	1,500.00	10,395.00   U	Unbudgeted Expenditures
	Total Justice Court Expend. Amends.		1,500.00		
General County	Sheriff				
	Personal Services	397,876.00	30,300.00	428,176.00	Unbudgeted Expenditures
	Debt Service	1,152.00	12,028.00	13,180.00	Unbudgeted Expenditures
	Capital Outlay	18,044.00	5,000.00	23,044.00	Unbudgeted Expenditures
	Total Sheriff Expend. Amends.		47,328.00		
General County	bil				
	Personal Services	166,818.00	29,200.00	196,018,00 Ur	Unbudgeted Expenditures
	Consumable Supplies	275,500.00	35,000.00	310,500.00	
	Total Jail Expend. Amends.		64,200.00		

BUDGET AMENDMENTS

JULY 1 994

# BUDGET AMENDMENTS

	-	91 000 00		Total Sol Waste Rev Amends	
Proceeds from Notes	91,000,00	91,000.00	0.00	Proceeds from Notes	Solid Waste
		500.00		Total Co. Ct. Expend. Amends.	
Unbudgeted Expenditures	2,800.00	500.00	2,300.00	Contractual Services	
				County Court	Circuit Clerk Juror
					2
		6,000.00		Total Cir. Ct. Expend. Amends.	
Unbudgeted Expenditures	90,000	0,000.00	44,700.00	Contractual Services	
	-		11 700 00	Circuit Court	Circuit Clerk Juloi
				Circuit	Circuit Clark hugar
		6,500.00		Total Cir. Cik. Juror Rev. Amends.	
Transfer from General County	53,500.00	6,500.00	47,000.00	Transfers In	Circuit Clerk Juror
		22,131.42		TOTAL GEN. CO. EXPEND. AMENDS.	
	_				
Unbudgeted Expenditures	681,841.85	(170,286.79)	852,128.64	Estimated Ending Balance	General County
		0,000.00		reserving truits; exponer retroings.	
	4	6 500 00		Total Int Trans Expend Amends	
Transfer for Juror Warrants	288,306,04	6,500,00	281,806,04	Interfund Transfers	
				Interfund Transactions	General County
		12.131.42		Total Civ. Ctr. Expend. Amends.	
Unbudgeted Expenditures	92,012.42	12,131.42	79,881,00	Contractual Services	
				Civic Center	General County
		600.00		Total Comm. Distrib. Expend. Amends.	
Unbudgeted Expenditures	3,845.00	600.00	3,245.00	Personal Services	
				Commodities Distribution	General County
		41.000.00	-	Total Hum. Serv. Expend. Amends	
Unbudgeted Expenditures	128,000,00	8.000.00	120,000,00	Capital Outlay	
Unbudgeted Expenditures	17,335.00	3,000.00	14,335.00	Consumable Supplies	
Unbudgeted Expenditures	219,777.00	30,000.00	189,777.00	Contractual Services	
				Human Services Department	General County
		0.04		Total Congregate Meals Expend. Amends.	
Unbudgeted Expenditures	8,552.04	0.04	8,552.00	Grants, Subsidies & Allocations	
				Congregate Meals Program	General County
REASON FOR AMENDMENT	AMENDED BUDGET	AMENDMENT	ORIGINAL BUDGET	ACCOUNT	FUND

JULY 1 994

LEFLORE COUNTY

LEFLORE COUNTY

# BUDGET AMENDMENTS

מאט	ACCOUNT	ORIGINAL BUDGET	AMENDMENT	AMENDED BUDGET	REASON FOR AMENDMENT
Solid Waste	Solid Waste				
	Contractual Services	9,800.00	83,000.00	92,800.00	Unbudgeted Expenditures
	Consumable Supplies	31,965.00	8,000.00	39,965.00	Unbudgeted Expenditures
	Total Sol. Waste Expend. Amends.		91,000.00		
Mapping & Reapprsl	Tax Assessor				
	Contractual Services	5,200.00	1,100.00	6,300.00	Unbudgeted Expenditures
	Consumable Supplies	4,750.00	(1,100.00)	3,650.00	Unbudgeted Expenditures
	Total Tax Assr. Expend. Amends.		0.00		
Fire Protection	Fire Protection				
	Personal Services	25,952.00	1,150.00	27,102.00	Unbudgeted Expenditures
	Contractual Services	15,830.00	3,800.00	19,630.00	Unbudgeted Expenditures
	Consumable Supplies	15,250.00	3,100.00	18,350.00	Unbudgeted Expenditures
	Grants, Subsidies, & Alloc	48,000.00	(8,050.00)	39,950.00	Amend to other Categories
	Total Fire Pro. Expend. Amends.		0.00		
Door o Division		200	25 200 20	25 222 22	
Noava & Diluges		0.00	23,000.00	20,000.00	Oliphonera Veverine
	Total Road & Bridges Rev. Amends.		25,000.00		
Roads & Bridges	County Unit Road				
	Capital Outlay	12,386.00	25,000.00	37,386.00	Unbudgeted Expenditures
	Total Roads & Bridges Expend. Amends.		25,000.00		
Civic Center I & S	Prior Year Advalorem	0.00	9.76	9.76	Unbudgeted Revenue
	Total Civ Ctr I & S Rev. Amends.		9.76		
Civic Center I & S	Civic Center I & S				
	Debt Service	89,835.00	9.76	89,844.76	Unbudgeted Expenditures
	Total Civ. Ctr. I & S Expend. Amends.		9.76		

PAGE 3

66 I J.INI

IT IS ORDERED THAT THE BOARD DO NOW ADJOURN UNTIL THE NEXT MEETING IN

COURSE.

PRESIDENT

AUGUST	1994	MOOK	13
CLAIM	NO.	PAGE	NO
5380- 5787	Claims Docket	108	
	Order approving claims docket except for certain state claims	108	
	Order of Board of Supervisors at the opening session for hearing objections to the assessments of real apersonal property		
	Resolution of the Board of Supervisors of Leflore County, Mississippi authorizing the signing and distribution of an information statement pertaining to the sale of \$530,000 General Obligation Public Improvement Bonds, Series 1994, of Leflore Co., MS	: 112	2
	Resolution directing the sale and award of general obligation public improvement bonds, series 1994, of Leflore County, Mississippi, dated August 1, 1994, it the principal amount of five hundred thirty thousand dollars	. n	
5792	Order receiving no bids for installation of concret culvert and authorizing county engineer to solicit contractor for said installation		
5793	Order approving transfer of vehicle from Sheriff's Department inventory to Unit System inventory	154	
5794	Order approving official bond of Becky M. Kwong, Purchase Clerk	155	•
5795	Order approving deletions from county inventory	15	7
	Resolution of the Board of Supervisors approving the "Policies, Procedures, and Guidelines" of HOME Propose. M92-SG-28-0128 for Leflore County, Mississippi		9
5797	Order receiving Notice of Intention of the Board of Supervisors of Leflore County to receive bids for t renovation of the municipal building located in Schlater, MS		
5798	Order receiving and accepting resignation of L. W. Williams, Leflore County Unit System	187	

.

AUGUST 1994 BOOK 139 CLAIM NO. PAGE NO. 5799 Order receiving Proof of Publication of legalnotice of final settlement of contract in re: Federal Aid Project No. RSG-0042(10)B 188 5800 Order receiving Greenwood Leflore Airport report for the month of July 1994 189 5801 Order receiving Leflore County Restitution Center report for the month of July 1949 194 5802 Order receiving bids for renovation of the vocational rehabilitation office and taking said bids under 197 advisement 5803 Order approving transfer of vehicle from Unit System inventory to Building Inspector inventory Order approving the collateral security agreement for Mississippi public funds deposits and the amendment thereto and the custodial agreement for holding collateral securing Mississippi public funds and the amendment thereto and authorizing the Chancery Clerk of Leflore County to execute said agreements on behalf of Leflore County 200 Order approving official bond of Patricia R. Didlake, Assistant Receiving Clerk 211 5805 Order allowing travel expense to be incurred by Becky Kwong, Purchase Clerk 213 5806 Order receiving notice of intention of the Board of Supervisors of Leflore County to receive bids for the renovation and repair of interior office space 5807 in the Leflore County Courthouse 214 Order receiving notice of intention of the Board of Supervisors of Leflore County to receive bids for the purchase or lease/purchase of one or more compressed air foam systems for the Leflore County Volunteer Pire Department 215 5809 Order receiving Yazoo Mississippi Delta Joint Water Management District report for the month of July 216

AUGUST 1994

BOOK 139

CLAIM NO.

PAGE NO.

- 5810 Order that warrant issue to Leflore Credit Bureau & Collection Agency, Inc. in the amount of \$766.42 representing payment for fees for collection Justice Court fines and payable from General Account (Justice Court)
- 5811 Order that warrant issue to LMG Properties and Sunburst Bank in the amount of \$5585.28 representing overbid on tax sales collected May 1994 in the amount of \$3384.43 and tax sales collected June 1994 in the amount of \$2200.85 and payable from General Account (General County)
- 5812 Order that warrant issue to First Continental Leasing Corporation in the amount of \$4009.07 representing lease payment no. 2 on Schedule No. 18 and payable from General Account (Sheriff's Department)
- 5813 Order that warrant issue to R & T Company in the amount of \$27,321.70 representing pay request No. 2 on Juvenile Housing Center Project and payable from General Account (GO Public Improvement Bonds, S 1993) 220
- 5814 Order receiving tabulation of bids for investment of \$1,235,621.08 GO Public Improvement Bonds, Series 1993 Funds 221
- Order that warrant issue to Bank of Commerce in the amount of \$1,235,621.08 representing investment of GO Public Improvement Bonds, Series 1993 funds in certificate of deposit until September 9, 1994 and payable from General Account (GO Public Improvement Bonds, Series 1993)
- 5816 Order that warrant issue to State Treasurer in the amount of \$\$6717.44 representing assessment collections and payable from General Account (State Assessment Fund)
- 5817 Order that warrant issue to Trustmark National Bank, Jackson, MS in the amount of \$750.00 representing payment of fees on General Obligation Airport Bonds, Series 1988 and payable from General Account (Airport Bond and Interest Fund)

AUGUST 1994

BOOK 139

CLAIM NO.

PAGE NO.

5818	Order receiving recommendation of architect in re: bids received fro renovation of vocational rehabi- litation building and continuing same under advise- ment	223
5819	Order approving priority work on CDBG projects	230
5820	Order receiving executed contract for legal services between Leflore County and James W. Burgoon, Jr. in re: CDBG Project No. 2-1139-037-ED-IF93	231
5821	Order receiving American Red Cross report for the month of July 1994	237
5822	Order that warrant issue to James W. Burgoon, Jr. in the amount of \$8,825.00 representing payment of legal services rendered in connection with \$1,500,000 Gener Obligation Road and Bridge Bonds, Series 1994, and payable from General Account (Road and Bridge Bond Burd, Series 1994)	
	Fund, Series 1994)	230

- Order that warrant issue to Commonwealth Publishing Company in the amount of \$593.53 representing payment for legal advertising costs in connection with the issuance of \$1,500,000 General Obligation Road and Bridge Bonds, Series 1994, and payable from General Account (Road and Bridge Bond Fund, Series 1994)
- Order that warrant issue to First Security Bank in the amount of \$1134.00 representing payment for acceptance fee and initial registration fee in connection with issuance of \$1,500,000 General Obligation Road and Bridge Bonds, Series 1994 and payable from General Account (Road and Bridge Bond Fund, Series 1994)
- 5825 Order that warrant issue to Webb Franklin, State's Bond Attorney in the amount of \$500.00 representing payment for services rendered in connection with validation of \$1,500,000 General Obligation Road and Bridge Bonds, Series 1994 and payable from General Account (Road and Bridge Bond Fund, Series 1994
- Order that warrant issue to Watkins, Ludlam and Stennis in the amount of \$13,295.86 representing payment for services rendered and expenses incurred in connection with the issuance of General Obligation Road and Bridge Bonds, Series 1994 in the amount of \$9,127.36 and payment for services rendered and expenses incurred in connection

.

AUGUST 1994

BOOK 139

CLAIM NO.

PAGE NO.

with the Official Statement pertaining to the issuance and sale of said bonds in the amount of 44,168.50 and payable from General Account (Road and Bridge Bond Fund, Series 1994)

- Order that warrant issue to Leflore County General
  Account-Road Fund in the amount of \$147,326.78 representing funds paid from road fund for engineering fees and repair costs to bridges on county road 528 and road 526 until proceeds of bond issue were received and payable from General Account (Road and Bridge Bond Fund, Series 1994)
- 5828 Order that warrant issue to Willis B. Brumfield in the amount of \$526.50 representing payment for costs in connection with \$1,500,000 General Obligation Road and Bridge Bonds, Series 1994 and payable from General Account (Road and Bridge Bond Fund, Series 1994) 238
- Order that warrant issue to Jackson Construction of Grenada, Inc. in the amount of \$19,126.80 representing payment for request No. 6 for additions and renovations to Allied Enterprises and payable from General Account (Vocational Rehabilitation)
- Order that warrant issue to Administrative Office of Courts in the amount of \$3623.09 representing net pay for court reporters as mandated by House Bill 548, effective August 1, 1993, and payable from General Account (General County)
- 5831 Order that warrant issue to Administrative Office of Courts in the amount of \$6241.28 representing gross pay together with fringe benefits for court administrators as mandated by Senate Bill 3096, effective July 1, 1994 and payable from General Account (General County) 238
- 5832 Order receiving bids and awarding contract for the purchase of fuel 240
- 5833 Petition and order for reduction of assessment of personal property of Federal Compress 243
- Order approving payment of certain issuance costs in relation to \$1,500,000.00 General Obligation Road and Bridge Bonds, Series 1994, Leflore County, MS 244
- 5835 Order adopting the Leflore County Policy for an
  Alcohol and Drug Free Workplace, and providing for
  its implementation 251

ر- ر

AUGUST 1994 BOOK 139 PAGE NO. CLAIM NO. Order receiving proof of publication of Leflore County Delinquent Tax Sale Order that warrant issue to MS Delta Community College in the amount of \$7,170.27 representing maintenance advalorem collections and payable from General Account 5837 (MDCC Maintenance) Order that warrant issue to MS Delta Community College in the amount of \$3585.13 representing building advalorem collections and payable from General Account (MDCC Building) Order that warrant issue to MS State University in the amount of \$3,298.32 representing advalorem 5839 collections and payable from General Account(Agriculture Research) Order that warrant issue to MS Firefighters' Burn Center in the amount of \$896.29 representing advalorem collections and payable from General Account (Burn 304 Order that warrant issue to Public Employees' Retirement System of Mississippi in the amount of \$2.59 representing interest due for delinquent report and payable from General Account (General County Admininstration) Order that warrant issue to Leflore County Schools in the amount of \$270.00 representing amount required to be placed in the Minimum Program Funds for the year beginning July 1, 1994 from the severance tax refunds in accordance with provisions of MS Code Ann., Sections 37-19-37 and 37-19-39 and payable from General Account (General County) Order receiving statement from Sunburst Bank, Greenwood for the month of July 1994 Order that warrant issue to Willis Engineering, Inc. and Grenada Bank at Grenada in accordance with CDBG Project # 2-1139-037-PF-01 conditions in the amount of \$8,363.25 and payable from Leflore County Drainage Improvements Account Order that warrant issue to ADS in accordance with CDBG Project # 2-1139-037-PF-01 conditions in the amount of \$14,956.70 and payable from Leflore County Drainage Improvements Account 306

AUGUST 1994 BOOK 139 PAGE NO. CLAIM NO. Order that warrant issue to Clark Fence Company in accordance with CDBG Project # 2-1139-037-PF-01 conditions in the amount of \$2,983.05 and payable from Leflore County Drainage Improvements Account 306 Order that warrant issue to J. J. Ferguson in accordance with CDBG Project # 2-1139-037-PF-01 conditions in the amount of \$500.45 and payable from Leflore County Drainage Improvements Account 306 Order that warrant issue to North Central Planning and Development District in accordance with CDBG Project # 2-1139-037-PF-01 conditions in the amount of \$1,954.82 and payable from Leflore County Drainage 306 Improvements Account Order that warrant issue to Leflore County General Account-Road in accordance with CDBG Project # 2-1139-037-PF-01 conditions in the amount of \$40,189.96 and payable from Leflore County Drainage Improvements 306 Account Order that warrant issue to Leflore County General 5850 Account-Maintenance in accordance with CDBG Project # 2-1139-037-PF-01 conditions in the amount of \$1,110.83 and payable from Leflore County Drainage Improvements Account Order that warrant issue to Mort Jordan in the amount of \$675.79 representing overbid on tax sale redemptions for July 1994 and payable from General Account (General 5851 County) Order that warrant issue to Leflore County Drainage Improvements Account in the amount of \$25,797.27 representing county's 44% share of Request No. 14 on CDBG Project # 2-1139-037-PF-01 and payable from General Account (Road Fund) 5852 307 Order that warrant issue to Leflore County Drainage Improvements Account in the amount of \$488.77 representing county's 44% share of Request No. 14 on CDBG Project # 2-1139-037-PF-01 and payable from General Account (General County) 5853 307

Order that warrant issue to James M. Hooper, Jr. in the amount of \$794.10 representing reimbursement for ex-

penses incurred while attending NACO Conference in Las Vegas, NV and payable from General Account (General County Administration)

5854

• • 

AUGUST 1994 BOOK 139 PAGE NO. CLAIM NO. 5855 Order that warrant issue to L. C. Andrews in the amount of \$1460.00 representing payment for service of process for Justice Court for August 1994 and payable from General Account (Constable Clearing) 307 5856 Order that warrant issue to Horace Nash in the amount of \$1350.00 representing payment for service of process for Justice Court for the month of August 1994 and payable from General Account (Constable Clearing) 307 5857 Order that warrant issue to Norman Smith in the amount of \$1550.00 representing payment for service of process for Justice Court for the month of August 1994 and payable from General Account (Constable Clearing) 307 5858-5881 Orders regarding issuance of warrants relative to withholdings and county appropriations for July 1994 308 payable in August 1994 Order approving preparation of Leflore County Budget for fiscal year ending September 30, 1995 5882 Order authorizing the condemnation of certain lands in Leflore and Carroll County, Mississippi, for road and bridge purposes and directing James W. Burgoon, Jr. attorney for the Board of Supervisors of Leflore County, Mississippi, to institute eminent domain pro-314 ceedings Order accepting proposal to install concrete culvert on county road no. 164 5884 318 5885 Order of the Board of Supervisors in re: real and personal property assessment rolls 320 5886 Order acknowledging that Delta Correctional Facility Authority has the right to select the site for the construction of the proposed facility 321 5887 Order allowing travel expense to be incurred by Trey Evans, Circuit Clerk 322 Order approving employment of Willie Dixon for the Leflore County Unit System 5888 323 Order receiving executed application for certification of Leflore County for the fiscal year of 1994-1995 for authority to expend the one mill according to Section 27-39-32(b), Mississippi Code of 1972 as Amended 5889

AUGUST	1994	воок	139
CLAIM	NO.	PAGE	NO.
890	Order receiving proposed budget for the Greenwood Leflore Hospital for the fiscal year beginning October 1, 1994	:	331
5891	Order receiving executed Letter of Understanding between Leflore County and MEA Medical Clinics in Drug and Alcohol Testing Services		335
5892	Order recording Benefits Confirmation Report provi by Blue Cross Blue Shield to Leflore County employ Contract Type C127, Group No. 098890	ees,	338
5893	Order receiving statement from Trustmark National for the month of July 1994		344
5894	Order that warrant issue to J. J. Ferguson Sand an Gravel, Inc. in the amount of \$43,305.84 represent payment for Estimate No. 1 on Itta Bena-Quiver Riv Road and payable from General Account (Road Fund)	ing er	345
5895	Order that warrant issue to Franklin D. Abraham in amount of \$1005.69 representing overbid on tax sal redeemed July 1994 and payable from General Account (General County)	es t	345
5896	Order that warrant issue to Henderson Investments, in the amount of \$570.91 representing overbid on t sales redeemed July 1994 and payable from General (General County)	ax Acco	
5897	Order that warrant issue to Pat N. Jemison, Jr. in amount of \$2223.35 representing overbid on tax sal redeemed July 1994 and payable from General Account (General County)	es t	345
5898	Order that warrant issue to Valley Bank in the amoof \$7230.65 representing interest due on fire departments and payable from General Account (Fire Rebat Fund)	rtme: e	nt 345
5899	Order that warrant issue to Valley Bank in the amoof \$117.40 representing interest due on fire depar notes and payable from General Account (Fire Prote Fund)	tmen	
5900	Order receiving budget amendments for the month of August 1994		346
901-			

, .

STATE OF MISSISSIPPI COUNTY OF LEFLORE

BE IT REMEMBERED that this the first meeting of the Board of Supervisors of Leflore County, Mississippi, was held on the first Monday and the 1st day of August, 1994, the same being the time and place for holding said meeting when there were present Dr. William J. Stewart, President of said Board and Supervisor from District Three; Phillip B. Wolfe, Supervisor from District One; Robert E. Moore, Supervisor from District Two; Alix H. Sanders, Supervisor from District Four; James M. Hooper, Jr., Supervisor from District Five; Willis B. Brumfield, Clerk of the Board; James W. Burgoon, Jr., Attorney for the Board; and Ricky Banks, Sheriff, and the agenda for said meeting to-wit:

PHILLIP B. WOLFE, Dist. 1 GREENWOOD, MS

ROBERT E. MOORE, Dist. 2

WILLIAM J. STEWART, Dist. 3, President

ALIX H. SANDERS, Dist. 4

JAMES M. HOOPER, JR., Dist. 6, Vice-Presider SIDON, MS

# **BOARD OF SUPERVISORS**

LEFLORE COUNTY

POST OFFICE BOX 1468
GREENWOOD, MISSISSIPPI 38935-1468

TELEPHONE (601) 455-3904 FAX (601) 455-7965 WILLIS B. BRUMFIELD, Clerk GREENWOOD, MS

JAMES W. BURGOON, JR., Attorney
GREENWOOD MS

REDRICK B. CLARK, Special Counsel GREENWOOD, MS

> REGULAR MEETINGS EACH MONDAY AT 4:00 P.M.

## LEFLORE COUNTY BOARD OF SUPERVISORS

# AGENDA

# AUGUST 1. 1994

4:00 P.M.

Opening session to hear objections to real and personal property assessment filed with the clerk of the board prior to August 1, 1994.

Resolution Authorizing the distribution of information statement pertaining to \$530,000 GO Public Bond.

Bid Opening for the sale of General Obligation Public Improvement Bonds, Series 1994, Leflore County, Mississippi.

Bid Opening for the installation of various sizes of concrete culvert.

Opening Session to hear objections to real and personal property
assessment filed with the clerk of the board prior to August 1, 1994.

4:30 P.M.

Capitol Security - Presentation to the board on their company's expertise and experience on the construction and operation of a private prison.

4:45 P.M.

Members of Malmaison Water & Sewer District requesting assistance from the board of supervisors to upgrade their system.

5:00 p.m.

Approval of Official Bond for Becky Kwong as purchasing clerk for Leflore County.

5:05 P.M.

Request to transfer one (1) 1992 Delta 88, 4 door Gray Oldsmobile, SS# 1G3HN53L2N1820590, property # 6-201-52 from the Sheriff Department inventory to the Unit System inventory.

# 5788 ORDER APPROVING CLAIMS DOCKET EXCEPT FOR CERTAIN STATED CLAIMS

It appearing to the Board of Supervisors of Leflore County, Mississippi, that the Claims Docket has been called and the claims passed on in the order of the entries and allowed or rejected, on due proof; and

It appearing to the Board that the Claims Docket specifies the name of each claimant, the number of the claim, the amount allowed, and on what account; and

It appearing to the Board that the President of the Board of Supervisors has checked the claims docket at the close of each day's business; and

It appearing to the Board that the claims hereinafter referred to, payment of which is directed, have been in all respects duly and legally audited, filed and entered in the Claims docket, passed upon and approved by the Board and the President hereof, all as required by law, and that said claims are lawful claims against the county and should be allowed and paid;

It is therefore ordered by this Board that the following claim numbers entered in the August Claims Docket, excepting therefrom no claims, be and the same are approved, allowed, and payment therefore authorized and directed as required by law.

FUND NAME	FROM	THROUGH
General County	5380	. 5642
EMS Grant	5643	5643
E911 Emergency Communications	5644	5653
Law Library	5654	5656

Sheriff's Narcotics	5657	5657
Solid Waste	5658	5673
Mapping and Reappraisal	5674	5697
Fire Protection	5698	5715
Palusha Bayou Project	5716	5716
Roads and Bridges	5717	5784
Landfill Development Fund	5785	5787

It is further ordered by the Board that no claims be continued. All members present voting "AYE". Ordered on this the 1st day of August, 1994.

PRESIDENT

5789 ORDER OF BOARD OF SUPERVISORS AT THE OPENING SESSION FOR HEARING OBJECTIONS TO THE ASSESSMENTS OF REAL AND PERSONAL PROPERTY

IN THE MATTER OF REAL AND PERSONAL ASSESSMENT ROLLS OF LEFLORE COUNTY, MISSISSIPPI

This day came on to be considered by the Board of Supervisors of Leflore County, Mississippi, the matter of objections to the real and personal assessment rolls for the year 1994, and it appearing that the said assessment rolls have been heretofore filed by the County Assessor of this County, and have been examined and equalized by this Board of Supervisors as required by law, and that the required notice has been given to the public and to the taxpayers in the manner provided by law at least ten (10) days prior to this meeting.

PROOF OF PUBLICATION	OT LOT OF MICCIOSIDA
	STATE OF MISSISSIPPI.
1	CITY OF GREENWOOD,
PUBLIC NOTICE	LEFLORE COUNTY
"TO THE PUBLIC AND TO	
THE TAXPAYERS OF LEF-	Before me, tam Downing, a Notary Public,
LORE COUNTY, MISSISSIPPI:	Before me,, a Notary Public,
You are hereby notified that	$A = \{0, 1, \dots, N\}$
the real and personal property assessment rolls of the above	of said County, personally appeared Co. Sti Horocart
named county, for the year	of said County, personally appeared to the Harborn
1994 have been equalized	Clerk of the Greenwood Commonwealth, a newspaper published in Leflore County, who, on oath, stated that the notice attached hereto was
according to law, and that said	Lenore County, who, on oath, stated that the notice attached hereto was
rolls are ready for Inspection	\ \nabla_{-a}
and examination, and that any	published in said newspaper for times, beginning
objections to said rolls or any	
assessment therein contained,	22 July 19 St, and ending 22 July
shall be made in writing and	1991, and ending
filed with the clerk of the Board	
of Supervisors of said County, on or before the 1st of August,	19.91, in the following issues, to-wit:  Vol. 98 No. 113  Dated 22 July 19.91
1994 at his office in the Court-	00 13 C
house of said county, and that	Vol. So No. 115 Dated 22 SOIL 19 SA
all assessments to which no	
objection is then and there	VolNo1919
made, will be finally approved	
by said Board of Supervisors:	VolNo
and that all assessments to	7 disease and a second
which objection is made, and	VolNo Dated
which may be corrected and properly determined by this	Vol.
Board, will be made final by this	VolNo
Board of Supervisors, and that	VolNo1919
said rolls and the assessments	VolNo
contained therein will be	VolNo
approved by this Board of	
Supervisors; and that,	
*1. This Board will be in ses-	Printer's Fee \$Clerk's Fee
sion, for the purpose of hearing	Vtomment
objections to the said assess-	Clerk
ments which may be filed at the	Clerk
courthouse in the City of Green-	
wood, said County and State, on the 1st day of August, 1994.	Sworn to and subscribed before me, this the day of
2. This Board of Supervisors	
will remain in session from day	
to day until all objections, law-	
fully filed, shall have been dis-	
posed of and all proper correc-	TOTTOLOUNGURLA
tions made in the said rolls.	
Witness the signature and seal of the said Board of Super-	My Commission Expires Sept. 24, 1995 Notary Public
seal of the said Board of Super-	art commission exhinas sahr 54' 1835
visors this the 21st day of July,	<del></del>
THE BOARD OF SUPERVI	
SORS OF LEFLORE COUNTY	

And Bridge &

111

Now, therefore, it is ordered that this Board of Supervisors will proceed to hear and determine any and all objections and exceptions thereto which may be filed with respect to said assessment rolls and the assessments therein contained, that this Board will sit from day to day until all objections and exceptions have been heard and determined and all proper corrections made, that this Board will proceed further to equalize the said assessments and wherever it appears equitable will increase or diminish the valuation of any property so that property of the same value shall be assessed for an equal sum, that this Board will add to the rolls any property found to have been omitted, that where an individual assessment is increased or where any omitted property is added to the rolls due notice will be given of such increase or addition and the owner of the property be given an opportunity to present objections as required by Section 27-35-89, Mississippi Code of 1972, and this Board will correct and change any erroneous assessment discovered or brought to its attention, and that this Board will proceed to do and perform any and all things required by law with respect to the said assessment rolls and the assessments therein contained so that all property of every taxpayer will be assessed equally and uniformly.

Ordered and adjudged this the 1st day of August, 1994.

There came on for consideration by the Board of Supervisors the matter of the sale of the General Obligation Public Improvement Bonds of Leflore County, Mississippi, in the principal amount of Five Hundred Thirty Thousand Dollars (\$530,000), to be issued to raise money for the purpose of purchasing fire fighting equipment and apparatus, and providing housing for the same, and purchasing machinery and equipment which have an expected useful life in excess of ten (10) years. After a discussion of the subject, Supervisor Alix H. Sanders offered and moved the adoption of the following resolution:

RESOLUTION OF THE BOARD OF SUPERVISORS OF LEFLORE COUNTY, MISSISSIPPI, AUTHORIZING THE SIGNING AND DISTRIBUTION OF AN INFORMATION STATEMENT PERTAINING TO THE SALE OF FIVE HUNDRED THIRTY THOUSAND DOLLARS (\$530,000) GENERAL OBLIGATION PUBLIC IMPROVEMENT BONDS, SERIES 1994, OF LEFLORE COUNTY, MISSISSIPPI.

WHEREAS, the Board of Supervisors of Leflore County, Mississippi (the "Board" of the "County"), is receiving bids until the hour of 4:00 o'clock P.M., on August 1, 1994, for the sale of the \$530,000 General Obligation Public Improvement Bonds, Series 1994 (the "Bonds") of Leflore County, Mississippi, dated August 1, 1994; and

WHEREAS, the Information Statement pertaining to the sale of the Bonds should be approved by the Board, and copies thereof distributed to prospective purchasers of the Bonds.

NOW, THEREFORE, BE IT RESOLVED BY THE BOARD AS FOLLOWS:

SECTION 1. The Board hereby approves and adopts the Information Statement pertaining to the sale of the Bonds in substantially the form attached hereto.

SECTION 2. The Board hereby approves the signing by the President and Clerk of such Information Statement pertaining to the sale of the Bonds for and on behalf of the County, and the distribution of such Information Statement pertaining to the sale of the Bonds is hereby approved.

Supervisor Phillip B. Wolfe seconded the motion to adopt the foregoing resolution, and the question was put to a roll call vote, and the result was as follows:

Supervisor Robert Moore voted: Yes
Supervisor William Stewart voted: Yes
Supervisor Alix H. Sanders voted: Yes
Supervisor James Hooper, Jr. voted: Yes
Supervisor Phil Wolfe voted: Yes

The motion having received the affirmative vote of all the Supervisors present, the President declared the motion carried and the resolution adopted this the <a href="https://linear.com/l

President, Board of Supervisors

ATTEST:

Contraction of the second

Clerk, Board of Supervisors

\_

#### INFORMATION STATEMENT

#### \$530,000

#### GENERAL OBLIGATION PUBLIC IMPROVEMENT BONDS, SERIES 1994

OF

## LEFLORE COUNTY, MISSISSIPPI

DATED: August 1, 1994

DUE: August 1 as shown below

Interest payable semiannually on February 1 and August 1 of each year, commencing February 1, 1995. The Bonds, in registered form and in the denomination of \$5,000 each, or integral multiples thereof up to the amount of a single maturity, will mature on August 1, with option of prior payment, in the years and principal amounts as follows:

YEAR OF MATURITY	PRINCIPAL AMOUNT	YEAR OF MATURITY	PRINCIPAL AMOUNT
1995	\$40,000	2000	\$55,000
1996	45,000	2001	55,000
1997	45,000	2002	60,000
1998	50,000	2003	65,000
1999	50,000	2004	65,000

The Bonds are being offered for sale in accordance with the official Notice of Bond Sale dated June 27, 1994.

Sealed bids for the Bonds will be received at 4:00 o'clock P.M. on August 1, 1994, by the Board of Supervisors of Leflore County, Mississippi, in its regular meeting place in the County Courthouse in the City of Greenwood, Mississippi.

The Bonds are being offered as qualified tax-exempt obligations within the meaning of Section 265(b)(3) of the Internal Revenue Code of 1986.

The Bonds are offered subject to the final approval of the legality thereof by Watkins Ludlam & Stennis, Jackson, Mississippi, Bond Counsel.

The date of this Information Statement is June 27, 1994.

## INFORMATION STATEMENT

14.5

AND AND

### \$530,000

## GENERAL OBLIGATION PUBLIC IMPROVEMENT BONDS, SERIES 1994

#### LEFLORE COUNTY, MISSISSIPPI

#### Introduction

The purpose of this Information Statement is to set forth certain information in connection with the sale of the General Obligation Public Improvement Bonds, Series 1994, dated August 1, 1994 (the "Bonds"), of Leflore County, Mississippi "(the "County").

The Bonds are being issued to provide funds for the following purposes: (a) \$350,000 for purchasing fire fighting equipment and apparatus, and providing housing for the same, and purchasing machinery and equipment which have an expected useful life in excess of ten years and (b) \$180,000 for paying the principal of the Promissory Notes of the County to The Valley Bank, Greenwood, Mississippi, dated March 2, 1992.

## General Description

The County, named for the Choctaw Indian Chief, property owner and outstanding citizen of the area, Greenwood Leflore, is located in the Yazoo-Missisippi soil area of the State which is referred to as the Mississippi Delta. The County, formally organized on March 15, 1871, has an area of 605 square miles. With the exception of industries and business located in the City of Greenwood, the county seat, the major source of income in the County is the sale of agricultural products including cotton, rice, soybeans, small grains and catfish.

The county seat, the City of Greenwood, is located 96 miles north of Jackson, the capital city of the State, 130 miles south of Memphis, Tennessee, and 225 miles southwest of Birmingham, Alabama.

## <u>Population</u>

The population of the County has been recorded as follows:

<u> 1990</u>	<u>1980</u>	<u> 1970</u>	<u>1960</u>
37,341	41,525	42,111	47,142

SOURCE: United States Department of Commerce, Bureau of the Census, <u>1990 Census of Population and Housing</u>, August, 1991.

United States Department of Commerce, Bureau of the Census, 1980 Census of Population and Housing, March,

United States Department of Commerce, Bureau of the Census, Census of Population: 1960, May, 1963.

## <u>Government</u>

The governing body of the County is the Board of Supervisors consisting of five supervisors, all of whom are elected from a separate district or "beat." The members of the Board of Supervisors are elected for concurrent four year terms. The current members of the Board of Supervisors are:

<b>N</b>		Position Held Since		
Name	Occupation Held			
James M. Hooper, Jr.	Owner - travel agency/			
-	Real estate	January 1, 1964		
Robert E. Moore	University professor	January 1, 1992		
Alix H. Sanders	Attorney	January 1, 1980		
Dr. William J. Stewart	University professor	January 1, 1992		
Phillip B. Wolfe	Owner - security alarm			
	company	January 1, 1992		

## Transportation

The County is served by U. S. Highways 49 and 82 and State Highway 7. A number of county highways provide access to many outlying areas in the County.

age section

Other major forms of transportation are available in the County. The Illinois Central Railroad, the Norfolk Southern Railroad and the Columbus & Greenville Railway provide rail service to the County. At least 11 motor freight carriers are authorized to serve the County, with two carriers having terminal facilities in the City of Greenwood. Commercial air transportation is available at Greenville Municipal Airport in the City of Greenwolle, 52 miles from the City of Greenwood. Commuter air service is available within the County at Greenwood-Leflore Airport. Limited port facilities are available at the Port of Greenwood, which has a channel depth of six feet and is located on the Yazoo River. Complete port facilities are available at the Port of Greenville in Washington County on the Mississippi River.

## Unemployment Statistics

	<u> 1994</u>	<u> 1993</u>	1992	<u> 1991</u>	<u> 1990</u>
January	14.8	12.8	14.8	18.2	13.4
February	14.8	12.6	14.3	18.1	12.3
March	13.0	10.8	12.3	17.5	9.9
April	10.7	10.0	9.7	13.8	8.6
May	-	9.7	9.7	12.9	8.4
June	-	12.5	12.5	14.9	11.6
July	<b>-</b> ,	10.4	10.8	11.9	10.9
August	-	10.6	10.7	11.3	10.1
September	-	10.2	9.8	10.1	9.4
October	-	8.7	8.2	8.7	8.0
November	-	8.8	8.2	8.4	10.2
December	-	10.1	9.2	10.0	12.5
Annual					
Average	-	10.7	10.9	13.0	10.5

SOURCE: Mississippi Employment Security Commission, Research and Statistics Department, June, 1994.

# Per Capita Income

Year	County	<u>Mississippi</u>	United <u>States</u>	County as %
1992	\$14,411	\$14,082	\$20,105	71.68
1991	13,431	13,218	19,091	70.35
1990	12,567	12,578	18,635	67.44
1989	11,632	11,915	17,696	65.73
1988	10,849	11,181	16,615	65.30

SOURCE: United States Bureau of Economic Analysis, Regional Economics Information System, <u>Personal Income by Major Source, 1987-1992</u>, May, 1994.

Assessed Val	<u>luation</u>			
Assess-		· · · · · · · · · · · · · · · · · · ·	Public	·
ment	Real	Personal	Utility	
<u>Year</u>	Property	<u>Property</u>	Property	<u>Total</u> * .
1993	\$77,251,397	\$32,538,964	\$13,121,185	\$122,911,546
1992	77,965,947	31,955,191	13,600,828	123,521,966
1991	79,243,192	31,415,297	13,678,942	124,337,431
1990	79,169,168	30,390,180	13,771,844	123,331,192
1989	79,667,614	28,443,195	13,619,852	121,730,661

SOURCE: Mississippi State Tax Commission, Ad Valorem Assessments
- All Counties, 1989 through 1993.

# Tax Levy Per \$1,000 Valuation.

## (Year In Which Taxes Levied)

General Purposes	<u>1993</u>	<u>1992</u>	<u>1991</u>	<u>1990</u>	<u>1989</u>
General County	\$33.94	\$32.43	\$31.47	\$30.15	\$29.15
Section 27-39-329 A Levy	1.00	1.00	1.00	1.00	1.00
Road & Bridge Maint. & Const.	1.81	1.81	1.81	1.81	1.81
Bridge & Culvert Maint. & Const.	8.74	8.74	7.74	7.74	7.74
Ms. Delta Jr. College Imp.					
& Maint.	2.00	2.00	2.00	1.49	1.00
Ms. Delta Jr. College Ed.					
Fac. Dev.	1.00	1.00	1.00	1.00	1.00
Mapping & Reappraisal	3.46	3.46	2.53	3.00	3.63
Escrow Fund - Reappraisal	1.00	1.00	1.00	1.00 *	1.00
Agricultural Research	.92	.92	.92	.97	.89
Yazoo-Miss. Delta Levee Dist.	.91	.83	.75	.75	.75
Road & Bridge Int. & Skg. Fund	1.55	1.51	1.37	1.73	1.73

# Tax Levy Per \$1,000 Valuation. - Continued

(Year In Which Taxes Levied)

	1993	1992	<u> 1991</u>	<u>1990</u>	<u>1989</u>
Hospital Int. & Skg. Fund	\$ 1.17	\$ 2.57	\$ 2.54	\$ 2.48	\$ 3.42
Civic Center Int. &					
Skg. Fund	.81	.74	.74	.58	.67
General Note & Int.					
Skg. Fund	-	.32	.32	.26	.65
Yazoo-Miss. Delta Joint Water					
Mgt. Dist.	.50	.50	.62	.62	.23
Airport Bond & Int.					
Skg. Fund	.31	.31	.26	.27	.18
Ind. Dev. Bond & Int. Skg. Fund	1.21	1.21	1.18	1.33	.60
County Volunteer Fire Dept.	1.00	.25	.25	.25	.25
Road & Bridge Refunding Int.					
& Skq. Fund	.82	.51	.42	.35	-
Hospital Refunding Int.					
& Skg. Fund	3.26	1.86	1.76	1.55	-
Burn Center	.25	.25	.25	.25	_
Rubbish & Garbage Disposal	4.00	-	_	_	_
Public Imp. Bond & Int.					
Skg. Fund	.64	.45	.76	-	_
Ind. Dev. II Bond & Int.					
Skg. Fund	. 60	.63	. 87	_	_
Road & Bridge Bond & Int.				,	
Skg. Fund	_	35	14	_	_
ong. runu					
	\$ <u>70.90</u>	\$ <u>64.65</u>	\$ <u>61.70</u>	\$ <u>58.58</u>	\$ <u>55.70</u>
School Purposes -					
Leflore County School Distric	+				
ACTIONS SERVING PROCESS	<u>. =</u>				
Minimum Education Program	\$ 2.76	\$ 2.67	\$ 2.55	\$ 2.54	\$ 2.38
District Maintenance	35.75	37.30	32.64	31.41	29.77
Bond Int. & Skg. Fund	_	-	_	-	.72
Limited Note Int. & Skg. Fund	1.93	1.95	2.05	1.67	1.26
Shortfall Note Int. &	2020	-175	2.00	2.0.	2.20
Skq. Fund	_	_	_	_	.72
1991 Bond & Int. Skg.					. / 2
Fund	2.16	6.45	4.64	_	_
*					
	\$42.60	\$48.37	\$41.88	\$35.62	634 85

\_

The County levies a drainage tax against benefits assessed on all property liable therefor as follows:

(Year In Which Taxes Levied)

	<u> 1993</u>	1992	<u>1991</u>	1990	1989
Pelucia	·- ` *		- 8	- %	1.3870%
Teoc-Sub	.0025	.0025	.0025	.0025	.0025
Cude	2.5000	2.0000	1.0000	1.0000	1.000
Lake Henry	4.0000	2.0000	1.0000	1.0000	1.000
Abiaca	3.0000	3.0000	3.0000	3.0000	3.000
Pecan Bayou	1.0000	1.0000	2.0000	2.0000	2.000
Big Sand.	5.0000	5.0000	5.0000	5.0000	5.000
Fighting Bayou	.0050	.0050	1.0000	1.0000	2.000
New Jones Walton	.0050	.0050	1.0000	1.0000	1.000
Rucker-Ellsberry	.0050	.0050	1.0000	1.0000	1.000

The County levies a tax of nine cents per acre on all timber and uncultivated land in the County.

SOURCE: Office of the County Chancery Clerk, June, 1994.

# Legal Debt Limit Statement

(as of	June 27, 1994)	•
	15% Limit	20% Limit
Authorized Debt Limit (Last Completed Assessment for Taxation - \$122,911,546)	\$18,436,731.90	\$24,582,309.20
Present Debt Subject to Debt Limits	12,310,000.00	12,750,000.00
Margin for Further Debt Under Debt Limits	\$ 6,126,731.90	\$11,832,309.20
Less: This Offering	530,000.00	530,000.00
Margin for Further Debt Under Debt Limits after Issuance of the Bonds	\$_5,596,731.90	\$11,302,309.20

12/

#### Statutory Debt Limits

The County is subject to a general statutory debt limitation under which no county in the State may incur general obligation bonded indebtedness in an amount which will exceed 15 percent of the assessed value of all taxable property within such county according to the last completed assessment for taxation.

THE PROPERTY OF THE PARTY OF TH

4 (4 P ) 4 P

In computing general obligation bonded indebtedness for purposes of this 15 percent limitation, there may be deducted all bonds or other evidences of indebtedness issued prior to July 1, 1978, for the construction of hospitals, ports or other capital improvements payable primarily from the net revenues to be generated from such hospital, port or other capital improvement in cases where such revenue is pledged to the retirement of the indebtedness, together with the full faith and credit of such county.

The total general obligation indebtedness of a county, both bonded and floating (including bonds excepted from the 15 percent limit above), may not exceed 20 percent of the assessed value of all taxable property within such county, but bonds issued for school purposes and industrial development bonds issued under the State's Balance Agriculture with Industry Program are specifically excluded from both the 15 percent limitation and the 20 percent limitation (but are subject to statutory limits applicable to bonds of each type, respectively). Bonds issued for washed-out or collapsed bridges apply only against the 20 percent limitation. Industrial development revenue bonds are excluded from all limitations on indebtedness, as are contract obligations subject to annual appropriations.

The 15 percent limit and the 20 percent limit set out above will revert to limits of 10 percent and 15 percent, respectively, after September 30, 1995, unless the debt limit statute is amended prior to such date.

## Outstanding General Obligation Bonded Debt

(as of June 27, 1994)

<u>Issue</u>	Date of Issue	<u>Amount</u>
Hospital Improvement Bonds	4/1/72	\$ 330,000
Nursing Home Bonds	11/1/77	440,000
Public Improvement Bonds	8/1/79	65,000
Airport Bonds	8/1/88	490,000
Road and Bridge Bonds	5/1/89	350,000
Hospital Refunding Bonds	6/1/89	1,155,000
Bridge Refunding Bonds	6/1/89	610,000
Road and Bridge Bonds	2/1/90	830,000
Industrial Bonds	2/1/90	1,060,000
Industrial Bonds	5/1/90	1,085,000
Building Bonds	7/1/91	555,000
Public Improvement Bonds	12/1/93	1,600,000
Refunding Bonds	3/1/94	2,430,000
Solid Waste System Notes <sup>2</sup>	6/1/94	250,000
Road and Bridge Bonds <sup>3</sup>	8/1/94	1,500,000
	• • • • • • • • • • • • • • • • • • • •	\$12.750.000

- Subject only to the 20 percent debt limitation.
- Sold but not yet delivered.
- $^{3}$  Authorized and directed to be issued but not yet sold. To be sold on July 11, 1994.

NOTE: Does not include \$380,000 outstanding principal amount of the General Obligation Public Improvement Bonds dated August 1, 1979; \$485,000 of the outstanding principal amount of the General Obligation Road and Bridge Bonds dated May 1, 1989; or \$1,250,000 of the outstanding principal amount of the General Obligation Hospital Refunding Bonds dated June 1, 1989, all of which are to be refunded with a portion of the proceeds of the Refunding Bonds dated March 1, 1994. Sufficient monies have been placed in escrow for such purpose.

74 6 B

## General Obligation Bonded Debt

(Fiscal Year Ended September 30)

<u>Issue</u>	1993	<u>1992</u>	<u>1991</u>	1990	1989
Hospital Improvement Bonds (6/1/68)	<b>s</b>	\$ 15,000	8 30,000	8 45,000	8 60,000
Hospital Improvement Bonds (4/1/72)	440,000	550,000	655,000	760,000	865,000
Nursing Home Bonds (10/1/76)	-	-	-	•	235,000
Nursing Home Bonds (11/1/77)	535,000	625,000	710,000	795,000	875,000
Public Improvement Bonds (8/1/79)	445,000	505,000	\$60,000	615,000	665,000
Hospital Bonds (6/1/83)	-	140,000	270,000	385,000	490,000
Bridge Bonds (6/1/83)	-	40,000	80,000	120,000	160,000
Mapping and Reappraisal Loan (9/1/85)	-	-	-	-	95,000
Negotiable Notes (9/30/87)	-	-	-	-	48,500
Airport Bonds (8/1/88)	490,000	520,000	550,000	575,000	590,000
Negotiable Notes (9/1/88)	-	35,000	68,000	98,000	126,000
Road and Bridge Bonds (5/1/89)	890,000	935,000	960,000	980,000	1,000,000
Hospital Refunding Bonds (6/1/89)	2,595,000	2,625,000	2,645,000	2,645,000	2,645,000
Bridge Refunding Bonds (6/1/89)	660,000	670,000	670,000	670,000	670,000
Road and Bridge Bonds (2/1/90)	875,000	920,000	960,000	1,000,000	* - >
Industrial Bonds (2/1/90)	1,115,000	1,165,000	1,210,000	1,250,000	-
Industrial Bonds (5/1/90)	1,120,000	1,150,000	1,175,000	1,200,000	-
Building Bonds (7/1/91)	555,000	570,000	600,000	-	-
Public Improvement Bonds (12/1/93)	-	•		-	-
Refunding Bonds (3/1/94)	-	-	-	-	-
Solid Waste System Notes (6/1/94)	-	• -	_	· <b>-</b>	<del>-</del> '
Road and Bridge Bonds (8/1/94)				<u> </u>	

A committee a constitution of the first the street of the street of the street of the street of the street of

\$<u>9.720.000</u> \$<u>10.465.000</u> \$<u>11.143.000</u> \$<u>11.138.000</u> \$<u>8.524.500</u>

# Legal Proceedings

There are no pending legal proceedings which might be expected to affect the County's ability to perform its obligations to the registered owners of the Bonds.

## Sovereign Immunity

In 1982, in <u>Pruett v. City of Rosedale</u>, the Mississippi Supreme Court (the "Supreme Court") abolished the judicial common law doctrine of sovereign immunity, effective July, 1984, and invited a legislative response by creation of statutory sovereign immunity.

In 1984, the Legislature enacted a tort claims act (the "Act") that gave statutory sovereign immunity to the State and its political subdivisions, and then provided for a limited and

capped waiver of that immunity, all to become effective in 1985; until 1985, the Legislature provided that the case law of sovereign immunity as it existed at common law prior to the <a href="Pruett">Pruett</a> decision would remain in effect.

From 1985 through 1992, the Legislature annually postponed the effective date of statutory sovereign immunity and extended for one year the continuation of the case law on sovereign immunity as it existed at common law prior to <a href="Pruett">Pruett</a>.

On August 31, 1992, the Supreme Court decided <u>Presley v. Mississippi</u> State <u>Highway Commission</u>, which declared unconstitutional Section 11-46-6 of the Act which continued the case law of sovereign immunity as it existed at common law prior to <u>Pruett</u> on the grounds that it violated Sections 1 and 144 (separation of powers) and Section 61 (enactment by reference) of the Mississippi Constitution. By a plurality vote the <u>Presley Court</u> said it intended to only apply this ruling prospectively; thus, common law sovereign immunity would still be a defense for claims arising on or before August 31, 1992, to the extent that it was a defense at common law prior to <u>Pruett</u>.

In response to <u>Presley</u>, the Mississippi Legislature enacted House Bill No. 2, 1992 First Extraordinary Session ("House Bill No. 2"), which was signed into law on September 16, 1992. This amendment to the Act provided for the immediate implementation of statutory sovereign immunity and granted authority to any political subdivision to obtain liability insurance to the extent such authority had not previously been granted. Political subdivisions were also granted discretion to pay the deductible amount, if any, contained in their liability insurance coverage.

On February 25, 1993, the Supreme Court appeared to further limit the effectiveness and scope of sovereign immunity in Churchill v. Pearl River Basin Development District. This decision held that the sovereign immunity defense had no application to claims based on the existence of an implied contract, which could arise wherever a governmental entity charged a fee for use of its facilities or services. The effect of Churchill was limited by the subsequent March 25, 1993, Supreme Court decision in Womble v. Singing River Hospital. In Womble the Supreme Court upheld the right of the Legislature to immunize the State and its political subdivisions from liability arising out of the breach of an implied contract where it clearly manifests its intent to do so. Although the statute construed by the Supreme Court in Womble only applies to community hospitals, identical language is found in Section 11-46-3, a part of the Act first adopted in 1984. Even though Section 11-46-3 had only prospective application until the passage of House Bill No. 2, it would still seem to be a clear manifestation of legislative intent.

But the star

· ... . ... sake mildelienen

The plurality ruling in <u>Presley</u> was called into question by <u>dicta</u> in the <u>Churchill</u> opinion and by the September 2, 1993, Supreme Court decision in <u>Morgan v. City of Ruleville</u>, which held that the only point of <u>Presley</u> which is precedential is that Section 11-46-6 is unconstitutional. Therefore, the possibility was raised that <u>Presley</u> could be applied retroactively. However, on January 27, 1994, the Court in <u>Coplin v. Francis</u> upheld the dismissal of a political subdivision on the grounds of sovereign immunity for a pre-<u>Presley</u> tort based upon the plurality opinion in <u>Presley</u>. Thus <u>Presley</u> is prospective only.

House Bill No. 417, enacted by the 1993 Legislature further revised Section 11-46-3 of the Act to even more explicitly provide immunity for the breach of an implied contract, and also purports to give that immunity retroactive application.

The Act, as amended, now provides as follows:

- Beginning October 1, 1993, for political subdivisions, the Act creates a broad statutory sovereign immunity for acts and omissions of governmental entities, whether governmental, proprietary, discretionary or ministerial, including for breach of an implied contract, and without regard to whether a fee, charge or other consideration was paid.
- The Act waives this statutory sovereign immunity up to certain maximum limits of liability, except for specified circumstances.
- The maximum liability arising out of a single occurrence is:
  - \$50,000 for claims arising on or after July 1, 1993, and before July 1, 1997;
  - \$250,000 for claims arising on or after July 1, 1997, and before July 1, 2001;
  - \$500,000 for claims arising on or after July 1, 2001
- Attorney fees and punitive damages are not allowed unless otherwise specifically authorized by law.
- Trial of claims arising under the Act shall be conducted without a jury.
- A claimant must exhaust his administrative remedies before he files suit, and he must file within one year after the cause of action arises.

- Governmental entities and their employees acting within the course and scope of their employment shall not be liable for any claims under specified circumstances.
- On and after October 1, 1993, all political subdivisions must purchase liability insurance or set up self-insurance reserves sufficient to cover risks of claims under the Act.
- All governmental entities may purchase liability insurance in excess of the maximum liability and immunity shall be waived to the extent of the excess liability insurance.
- Any two or more political subdivisions may enter into agreement to pool liabilities through insurance or self-insurance reserves.

Under existing law, the defense of sovereign immunity would not be available to the County against a claim for payment, when due, of principal of or interest on the Bonds.

#### Approval of Legal Proceedings

All legal matters in connection with the authorization and issuance of the Bonds are subject to the final approval of the legality thereof by Watkins Ludlam & Stennis, Bond Counsel. Copies of such opinion will be available at the time of delivery of the Bonds. No representation is made to the registered owners of the Bonds that Bond Counsel has verified the accuracy, completeness or fairness of the statements in the Information Statement and Bond Counsel assumes no responsibility to the registered owners of the Bonds except for the matters set forth in such opinion.

#### Tax Exemption

Exclusion from Gross Income Pursuant to Section 103 of the Internal Revenue Code. In the opinion of Bond Counsel, under existing statutes, regulations, rulings and decisions, as presently interpreted and construed, and based on the assumptions described below, and subject to the exceptions, conditions and limitations described below, interest on the Bonds earned by the respective owners thereof is excludable from gross income for federal income tax purposes pursuant to Section 103 of the Internal Revenue Code of 1986, as amended (the "Code").

The Code includes certain restrictions, conditions and requirements, compliance with which subsequent to issuance of the

Beth Brown

127

Bonds is necessary in order that interest on the Bonds be (and continue to be) excludable from gross income for federal income tax purposes pursuant to Section 103 of the Code. In rendering its opinion, Bond Counsel will assume continuous compliance with all provisions of the Code, compliance with which subsequent to the date of issuance of the Bonds is necessary in order that interest on the Bonds be and continue to be excludable from gross income for federal income tax purposes pursuant to Section 103 of the Code. The County has covenanted to comply with each such requirement, and failure of the County to comply with such requirements may cause interest on the Bonds to be includable in gross income for federal income tax purposes, retroactive to the date of issuance of the Bonds.

Alternative Minimum Tax. Pursuant to Section 55 of the Code, an alternative minimum tax is imposed if a taxpayer's regular income tax for a year is less than such taxpayer's "tentative minimum tax" for such year. "Tentative minimum tax" is computed on the basis of "alternative minimum taxable income." "Alternative minimum taxable income" is taxable income determined with certain adjustments and increased by certain items of tax preference.

Among the adjustments applicable in determining "alternative minimum taxable income" for corporations (other than S corporations, regulated investment companies, real estate investment trusts and real estate mortgage investment conduits, as such terms are defined in the Code) is 75 percent of the amount by which "adjusted current earnings" exceeds the "alternative minimum taxable income" (determined without regard to the adjustments based on "adjusted current earnings" and the alternative net operating loss deduction described in Section 56 of the Code). Interest on the Bonds will be included in computing "adjusted current earnings."

Among the items of tax preference for all taxpayers is interest on any "specified private activity bond," reduced by any deduction (not allowable in computing the regular tax) which would have been allowable if such were included in gross income. In the opinion of Bond Counsel, the Bonds will not be "specified private activity bonds."

Certain Other Provisions of the Code Affecting Owners of the Bonds: Other Federal Tax Consequences of Interest on the Bonds. For tax years beginning before 1992, interest on the Bonds earned by a corporation will be included in calculating "modified alternative minimum taxable income" for purposes of computing the environmental tax imposed by Section 59A of the Code. Interest on the Bonds earned by certain foreign corporations doing business in the United States may be subject to the branch profits tax imposed by Section 884 of the Code. Interest on the

Bonds will be includable in calculating the tax on "excess net passive income" imposed by Section 1375 of the Code on certain Subchapter S corporations that have Subchapter C earnings and profits.

Interest on the Bonds held by persons who also receive Social Security or Railroad Retirement Benefits may have the effect of subjecting part of such benefits to federal income taxation. Pursuant to Section 832 of the Code, deductible underwriting losses of property and casualty insurance companies will be reduced by 15 percent of the amount of interest earned on the Bonds. (If the amount of the reduction exceeds the amount otherwise deductible as losses incurred, such excess may be includable in income).

A taxpayer may not deduct amounts which would otherwise be deductible pursuant to Section 212 of the Code (relating to expenses for production of income) which are allocable to tax-exempt interest on obligations such as the Bonds. No deduction is allowed for a taxpayer's interest expense incurred or continued to purchase or carry tax-exempt obligations such as the Bonds. Additionally, with respect to financial institutions, no deduction is allowed for that portion of the taxpayer's otherwise deductible interest expense which is allocable to tax-exempt interest on obligations acquired after August 7, 1986, except tax-exempt interest on "qualified tax-exempt obligations;" and, with respect to certain financial institutions, a taxpayer's otherwise allowable interest expense deduction is reduced by an amount equal to 20 percent of the interest allocable to "qualified tax-exempt obligations" and obligations acquired after December 31, 1982, and before August 8, 1986. Subsection 265(b) of the Code sets forth conditions under which obligations may be designated as "qualified tax-exempt obligations," and the County has determined that the Bonds may be so designated and has designated the Bonds as "qualified tax-exempt obligations."

Bond Counsel will not address or opine with respect to any federal tax consequences arising with respect to the Bonds, other than its opinion with respect to the exclusion of interest on the Bonds from gross income for federal income tax purposes pursuant to Section 103 of the Code and its opinion that the Bonds are not "specified private activity bonds." Any party considering purchasing the Bonds should consult with its own tax advisor concerning the effects of various provisions of the Code before acquiring the Bonds.

Future Federal Legislation. Legislation which may affect the tax consequences of owning municipal bonds is constantly being considered by the United States Congress. There can be no assurance that legislation enacted after the date of issuance of the Bonds will not adversely affect the tax consequences of

owning the Bonds, the exclusion of interest on the Bonds from gross income for federal income tax purposes or the market price of the Bonds.

# Miscellaneous

The references, excerpts and summaries of all documents referred to herein do not purport to be complete statements of the provisions of such documents, and reference is directed to all such documents for full and complete statements of all matters of fact relating to the Bonds, the security for the payment of the Bonds and the rights and obligations of the registered owners thereof.

The information contained in this Information Statement has been taken from sources considered reliable, but is not guaranteed. To the best of our knowledge, information in this Information Statement does not include any untrue statement of material fact; nor does the information omit the statement of any material fact required to be stated therein or necessary to make the statements therein, in the light of the circumstances under which they were made, not misleading.

The County will provide up to 25 copies of this Information Statement to the purchaser of the Bonds without charge within seven business days after the award of the bid. The purchaser must notify the Clerk of the Board of Supervisors in writing within five business days of the award of the bid if the purchaser requires additional copies of this Information Statement to comply with applicable regulations. The cost for such additional copies will be paid by the purchaser requesting

such copies. A copy of this Information Statement as well as the Notice of Bond Sale and Bid Form may be obtained from:

Willis B. Brumfield Clerk, Board of Supervisors County Courthouse Greenwood, Mississippi 38930

LEFLORE COUNTY, MISSISSIPPI

BY:/s/ William J. Stewart
President, Board of Supervisors

/s/ Willis B. Brumfield Clerk, Board of Supervisors

# NOTICE OF BOND SALE

# \$530,000

# GENERAL OBLIGATION PUBLIC IMPROVEMENT BONDS, SERIES 1994

# LEFLORE COUNTY. MISSISSIPPI

NOTICE IS HEREBY GIVEN that the Board of Supervisors of Leflore County, Mississippi (the "Board" of the "County") will receive sealed bids in its regular meeting place in the Courthouse of the County until the hour of 4:00 o'clock P.M. on August 1, 1994, at which time said bids will be publicly opened and read for the purchase in its entirety, at not less than par and accrued interest to the date of delivery thereof, of an issue of Five Hundred Thirty Thousand Dollars (\$530,000) General Obligation Public Improvement Bonds, Series 1994, of the County (the "Bonds").

THE BONDS: The Bonds will be dated and bear interest from August 1, 1994; will be delivered in definitive form as registered bonds; will be in the denomination of \$5,000 each, or integral multiples thereof up to the amount of a single maturity; will be numbered from one upward in the order of issuance; will be payable as to principal at a bank or trust company to be named by the Board in the manner hereinafter provided; and will bear interest, payable on February 1, 1995, and semiannually thereafter on February 1 and August 1 of each year, at the rate or rates offered by the successful bidder in its bid in accordance with this Notice of Bond Sale.

MATURITIES: The Bonds will mature serially, with option of prior payment, on August 1 in each of the years and amounts as follows:

YEAR	AMOUNT
1995	\$40,000
1996	45,000
1997	45,000
1998	50,000
1999	50,000
2000	55,000
2001	55,000
2002	60,000
2003	65,000
2004	65,000

SEDEMPTION: The Bonds maturing after August 1, 2000, are subject to redemption prior to their respective maturities at the option of the County on and after August 1, 2000, either in whole on any date, or in part on any interest payment date, with the maturities and principal amounts thereof to be determined by the

County, at the principal amount thereof together with accrued interest to the date fixed for redemption. Notice of each such redemption shall be mailed, postage prepaid, not less than thirty (30) days prior to the redemption date, to all Registered Owners of the Bonds to be redeemed at their addresses as they appear on the registration books of the County kept by the Paying Agent. If less than all of the outstanding Bonds of a maturity are to be redeemed, the particular Bonds to be redeemed shall be selected by the County by lot or random selection in such manner as the County shall deem fair and appropriate. The County may provide for the selection of portions of the principal of Bonds (in integral multiples of \$5,000), and for all purposes of the Bond Resolution, all provisions relating to the redemption of the Bonds shall relate, in the case of any Bond redeemed or to be redeemed only in part, to the portion of the principal of such Bond which has been or is to be redeemed.

AUTHORITY AND SECURITY: The Bonds will be issued pursuant to the provisions of Sections 19-9-1 through 19-9-31 and Sections 31-15-1 through 31-15-19, Mississippi Code of 1972 (the "Aet"), and shall be general obligations of the County payable as to principal and interest out of and secured by an irrevocable pledge of the avails of a direct and continuing tax to be levied annually without limitation as to rate or amount upon the taxable property within the geographical limits of the County. The County will levy annually a direct and continuing tax upon all taxable property within the geographical limits of the County, which tax, together with any other moneys available for such purpose, shall be adequate and sufficient to provide for the payment of the principal of and the interest on the Bonds as the same falls due.

PURPOSE: The Bonds are being issued to provide funds for the following purposes: (1) \$350,000 for purchasing fire fighting equipment and apparatus, and providing housing for the same, and purchasing machinery and equipment which have an expected useful life in excess of ten (10) years, and (2) \$180,000 for paying the principal of the Promissory Notes of the County to The Valley Bank, Greenwood, Mississippi, date March 2, 1992.

FORM OF BIDS: Bids should be addressed to the Board of Supervisors and should be plainly marked "Bid for General Obligation Public Improvement Bonds, Series 1994, of Leflore County, Mississippi," and should be filed with the Clerk of the Board of Supervisors of the County on or prior to the date and hour hereinabove named. All bids should be submitted substantially in the form prepared by the County, copies of which may be obtained from the Clerk of the Board of Supervisors of the County at the address shown below.

INTEREST RATE AND BID RESTRICTIONS: The Bonds shall not bear a greater overall maximum interest rate to maturity than six

percent (6%) per annum, nor shall the interest rate for any one maturity exceed six percent (6%) per annum. No Bond shall bear more than one (1) rate of interest; each Bond shall bear interest from its date to its stated maturity date at the interest rate specified in the bid; all Bonds of the same maturity shall bear the same rate of interest from date to maturity; and the lowest interest rate specified shall not be less than seventy percent (70%) of the highest interest rate specified. Each interest rate specified in any bid must be a multiple of one-eighth of one percent (1/8 of 1%) or one-tenth of one percent (1/10 of 1%) and a zero rate of interest cannot be named.

W. Contin

GOOD FAITH DEPOSIT: Each bid must be accompanied by a cashier's check, certified check, or exchange, issued or certified by a bank located in the State of Mississippi, payable to the Board of Supervisors of Leflore County, Mississippi, in the amount of Ten Thousand Six Hundred Dollars (\$10,600) as a quaranty that the bidder will carry out its contract and purchase the Bonds if its bid be accepted. All checks of unsuccessful bidders will be returned immediately on award of the Bonds. If the successful bidder fails to purchase the Bonds pursuant to its bid and contract, then the amount of such good faith check shall be retained by the County as liquidated damages for such failure. No interest will be allowed on the amount of the good faith deposit.

AWARD OF BONDS: The award, if any, will be made to the bidder complying with the terms of sale and offering to purchase the Bonds at the lowest net interest cost to the County, which shall be determined by computing the aggregate interest on the Bonds over the life of the issue at the rate or rates of interest specified by the bidder, less premium offered, if any. It is requested that each bid be accompanied by a statement of the net interest cost (computed to six decimal places), but such statement will not be considered a part of the bid. All bids shall remain firm for three (3) hours after the time specified for the opening of bids, and an award of the Bonds, or rejection of bids, will be made by the Board within said period of time.

RIGHT OF REJECTION, CANCELLATION: The Board reserves the right to reject any or all bids submitted, as well as to waive any irregularity or informality in any bid. The successful bidder shall have the right, at its option, to cancel its agreement to purchase the Bonds if the Bonds are not tendered for delivery within sixty (60) days from the date of sale thereof, and in such event the Board shall return to said bidder its good faith deposit. The Board shall have the right, at its option, to cancel its agreement to sell the Bonds if within five (5) days after the tender of the Bonds for delivery the successful bidder shall not have accepted delivery of and paid for the Bonds and in such event the Board shall retain the successful bidder's good faith deposit as liquidated damages as hereinabove provided.

PAYING AGENT, TRANSFER AGENT, AND REGISTRAR: The successful bidder may designate a bank or trust company located within the State of Mississippi to serve as paying agent (the "Paying Agent") for the Bonds within forty-eight (48) hours of the date of sale of the Bonds, subject to the approval of the Board. The Board's approval of the Paying Agent shall be contingent on a determination as to the willingness and ability of the Paying Agent to perform the duties of registrar and transfer agent and on the satisfactory negotiation of service fees. The Paying Agent shall be subject to change by order of the Board under the conditions and in the manner provided in the Bond Resolution under which the Bonds are issued. Both principal of and interest on the bonds will be payable by check or draft mailed to registered owners of the Bonds as of the 15th day of the month preceding the maturity date for such principal or interest payment at the addresses appearing in the registration records of the County maintained by the Paying Agent. The Bonds will be transferable only upon the books of the Paying Agent, and payment of principal at maturity shall be conditioned on the proper presentation and surrender of the Bonds to the Paying Agent.\*

DELIVERY: The successful bidder must designate within thirty (30) days of the date of sale, or at such other later date as may be designated by the Board, the names and addresses of the registered owners of the Bonds and the denominations in which the Bonds of each maturity are to be issued. If the successful bidder fails to submit such information within the required time, one Bond may be issued for each maturity in the full amount maturing on that date registered in the name of the successful bidder. The Bonds will be delivered at a place to be designated by the purchaser and without cost to the purchaser, and payment therefor shall be made in immediately available funds.

CUSIP NUMBERS: It is anticipated that CUSIP identification numbers will be printed on the Bonds unless specifically declined by the purchaser, but neither the failure to print such number on any bond nor any error with respect thereto shall constitute cause for a failure or refusal by the purchaser thereof to accept delivery of and pay for the Bonds in accordance with the terms of the purchase contract. All expenses in relation to the printing of CUSIP numbers on the Bonds shall be paid by the County; the CUSIP Service Bureau charge for the assignment of said numbers shall be the responsibility of and shall be paid for by the purchaser.

LEGAL OPINION; CLOSING DOCUMENTS: The Bonds are offered subject to the unqualified approval of the legality thereof by Watkins Ludlam & Stennis, Jackson, Mississippi, Bond Counsel. In the opinion of Watkins Ludlam & Stennis, interest on the Bonds is exempt from federal and Mississippi income taxes under existing laws, regulations, rulings and judicial decisions with such exceptions as shall be described in the Information Statement for the Bonds. A copy of the opinion of Bond Counsel, which will be

printed on the back of each Bond, together with the usual closing papers, including a non-litigation certificate dated the date of delivery of the Bonds, evidencing that no litigation is pending in any way affecting the legality of the Bonds or the taxes to be levied for the payment of the principal thereof and interest thereon, and a transcript of the proceedings relating to the Bonds will be delivered to the successful bidder without charge. The County will pay for all legal fees and will pay for the printing and validation of the Bonds.

INFORMATION FROM PURCHASER: The purchaser must certify to the County the initial offering price to the public (excluding bond houses, brokers and other intermediaries) of each maturity of the Bonds at which a substantial amount of Bonds of that maturity were sold, to enable the County to compute the yield on the Bonds for federal arbitrage law purposes.

FURTHER INFORMATION: The County has prepared an Information Statement relating to the Bonds which the County deems to be final and complete as of this date. The County will furnish up to 25 copies of the Information Statement to the successful bidder of the Bonds without charge within seven (7) business days after the award of the bid. The successful bidder must notify the Chancery Clerk of the County in writing within five (5) business days of the award of the bid if the bidder requires additional copies of the Information Statement to comply with applicable regulations. The cost for such additional copies will be paid by the successful bidder requesting such copies. A copy of the Information Statement including the bid form may be obtained from the Office of the Chancery Clerk, P.O. Box 1468, Greenwood, Mississippi 38930.

By order of the Board of Supervisors of Leflore County, Mississippi, on June 27, 1994.

/s/ Willis B. Brumfield Clerk of the Board of Supervisors

The Board of Supervisors of Leflore County, Mississippi, acting for and on behalf of Leflore County, Mississippi, took up for consideration the matter of the sale and issuance of General Obligation Public Improvement Bonds, Series 1994, of Leflore County, Mississippi, in the principal amount of Five Hundred Thirty Thousand Dollars (\$530,000) to raise money for the following purposes: (1) \$350,000 for purchasing fire fighting equipment and apparatus, and providing housing for the same, and purchasing machinery and equipment which have an expected useful life in excess of ten (10) years, and (2) \$180,000 for paying the principal of the Promissory Notes of the County to The Valley Bank, Greenwood, Mississippi, dated March 2, 1992.

The Clerk of the Board of Supervisors reported that pursuant to a resolution adopted June 27, 1994, he did cause to be published in the <u>Commonwealth</u>, a newspaper published in and having a general circulation in Leflore County, Mississippi, and qualified under the provisions of Section 13-3-31, Mississippi Code of 1972, a notice that sealed proposals for the purchase of the aforesaid bonds would be received by the Board of Supervisors at its regular meeting place in the Courthouse in the City of Greenwood, Mississippi, until the hour of 4:00 o'clock P.M. on Monday, August 1, 1994; said notice was published in said newspaper on July 14 and 21, 1994, the first publication having been made at least ten (10) days preceding the date set for the receipt of bids.

The Clerk then and there presented a publisher's affidavit as proof of publication of said notice in the aforesaid newspaper, a copy of which was directed to be inserted in the minutes of this Board and is as follows:

A Marie Marie Comment of the Comment

# PROOF OF PUBLICATION

NOTICE OF BOND SALE
\$530,000
GENERAL OBLIGATION
PUBLIC IMPROVEMENT
BONDS
SERIES 1994
LEFLORE COUNTY,
MISSISSIPPI

NOTICE IS HEREBY GIVEN that the Board of Supervisors of Leftore County, Mississippl (the Board of the "County") will receive sealed bids in its regular meeting place in the County below of the County until the hour of 4:00 o'clock P.M. on August 1, 1994, at which time said bids will be publicly opened, and read for the purchase in its entirety, at not less than par, and accrued interest to the date of delivery thereof, of an Issue of Five Hundred Thirty Thousand Dollars (\$530,000) General Obligation Public Improvement Bonds, Series 1894, of the

THE BONDS: The Bonds will be dated and bear interest from August 1, 1894; will be delivered in definitive form as registered bonds; will be in the denomination of \$5,000 each, for integral multiples thereof up to the amount of a single maturity, will be numbered from one upward in the order of issuance; will be payable as to principal at a bank or furst company to be named by the Board in the manner hereinatter provided; and will bear interest, payable on February 1, 1995, and semi-annually thereafter on February 1 and August 1 of each year, at the rate or rates offered by the successful bidder in its bid in accordance with this Notice of Bond Sale.

MATURITIES: The Bonds will mature serially, with option of prior payment, on August 1 in each of the years and amounts as follows:

JNT
000
000
000
000
000
000
000
000
$\tilde{000}$
<u>~~</u>

REDEMPTION: The Bonds maturing after August 1, 2000, are subject to redemption prior to their respective maturities at the option of the Courry on and after August 1, 2000, either in whole on any date, or in part on any interest payment date, with the maturities and principal; amounts thereof to be determined by the County, at the principal amounts thereof to be determined by the County, at the principal amounts thereof to be determined by the County, at the principal amount thereof together with accural interest to the date fixed for redemption. Notice of each such redemption. Notice of each such redemption hall be mailed; postage prepaid, not less than thirty (30) days prior to the redemption date, to all Registered Owners of the Bonds to be redeemed at their addresses as they appear on the registration books of the County kept by the Paying Agent. If less than all of the outstanding Bonds of a maturity are to be redeemed, the particular Bonds to be redeemed shall be selected by the County by lot or random selection in such manner as the County shall deem tair and appropriate. The County may provide for the selection of profices of the principal of Bonds (in integral multiples of \$5,000), and for all purposes of the Bond Resolution, all provisions relating to the redemption of the Bonds shall relate, in the case of any Bond redeemed or to be redeemed. AUTHORITY AND SECURITY. The Bonds will be issued pursuant to the provisions of \$6000 the principal of such Bonds which has been or is to be redeemed.

AUTHORITY AND SECURITY.

STATE OF MISSISSIPPI. CITY OF GREENWOOD, LEFLORE COUNTY

V. S. SHOW

Baron Tan T	Downing, a Notary	D. 11.
Before me,	V , a Notary	/ Public,
of said County, personally app	veared Lristi Herb	ert_
Clerk of the Greenwood Com- Leflore County, who, on oath, sta	monwealth, a newspaper pub ated that the notice attached h	lished in ereto was
	Tim	
published in said newspaper for		-
12014 1204, an	nd ending 21 July	
1994, in the following issue	<u> </u>	
Vol. 98 No. 166	Dated M JUly	1994
vol. 98 No. 112	Dated ZI JUIN	19 <u>9</u> 4
VolNo	Dated	19
VolNo	Dated	19
VolNo,	Dated	19
VolNo	Dated	19
Printer's Fee \$	Clerk's Fee	
	ustimmeter best	Clerk
Sworn to and subscribed be	The state of the	day of
Sworn to and subscribed be	Total management of the control of t	≃day or
\ulletul	70/10 98h 10	

Code to the company of the County payable as to principal and interest out of and secured by an inevocable piedge of the avails of a direct and continuing tax to be leviced annually without limitation as to rate or amount upon the taxable property within the geographical limits of the County. The County will levy annually a direct and continuing tax upon all taxable property within the geographical limits of the County, which tax, together with any other moneys available for such purpose, shall be adequate and sufficient to provide for the payment of the principal of and the interest on the Bonds as the same falls.

PURPOSE: The Bonds are being issued to provide funds for the following purposes: (1) \$350,000 for purchasing fire fighting equipment and apparatus, and providing housing for the same, and purchasing machinery and equipment which have an expected useful life in excess of ten (10) years, and (2) \$180,000 for paying the principal of the Promissory Notes of the County to The Valley Bank, Greenwood, Missisppi, date March 2, 1992.

FORM OF BIDS: Bids should be addressed to the Board of Supervisors and should be plainly marked 'Bid for General Obligation Public Improvement Bonds, Series 1944, of Leflore County, Missisalippl.' and should be filed with the Clerk of the Board of Supervisors of the County on or prior to the date and hour hereinabove named. All bids should be submitted substantially in the form prepared by the County, copies of which may be obtained from the Clerk of the Board of Supervisors of the County at the

INTEREST RATE AND BID RESTRICTIONS: The Bonds shall not bear a greater overall maximum interest rate to maturity than six percent (6%) per annum. No Bond shall bear more than one (1) rate of interest each Bond shall bear interest from its date to its stated maturity date at the interest rate specified in the bid; all Bonds of the same naturity shall bear the same rate of interest from date to maturity, and the lowest interest rate specified. Each interest rate specified. Each interest rate specified in any bid must be a multiple of one-eighth of one percent (1/10 of 1%) and a zero rate of interest cannot be named.

GOOD FAITH DEPOSIT:
Each bid must be accompanied
by a cashier's check, certified
check, or exchange, issued or
certified by a bank located in
the State of Mississippi, payable
to the Board of Supervisors of
Leffore County, Mississippi, in
the amount of Ten Thousand
SIX Hundred Dollars (\$10.600)
as a guaranty that the bidder
will carry out its contract and
purchase the Bonds if its bid be
accepted. All checks of unsuccessful bidders will be returned
immediately on award. of the
Bonds. If the successful bidder
talls to purchase the Bonds pur
suant to its bid and contract
then the amount of such good
faith check shall be retained by
the County as liquidated dans
ages for such failure. No interest will be allowed on the
amount of the good faith
deposit.

AWARD OF BONDS: The ward, if any, will be made to the bidder complying; with the terms of sale and offering to purchase the Bonds at the lowest net interest cost to the County, which shall be determined by computing the aggregate interest on the Bonds over the life of the issue at the rate or rates of interest specified by the bidder, less premium offered, if any, it is requested that each bid be accompanied by a statement of the net interest specified by the bidder, less premium offered, if any, it is requested that each bid be accompanied by a statement of the net interest cost (computed to six decimal piaces), but such statement will not be considered a part of the bid. All bids shall remain lim for three (3) hours after the lime specified for the opening of lots, and an award of the Bonds, or rejection of bids, will be made by the Board within sald period of time.

RIGHT OF REJECTION, CANCELLATION: The Board reserves the right to reject any or all bids submitted, as well as to wave any irregularity or informality in any bid. The successful bidder shall have the right, at its option, to cancel its agreement to purchase the Bonds if, the Bonds are not tendered for delivery within bothy (60) days from the date of sale thereof, and in such event the Board shall return to said bidder its good faith deposit. The Board shall have the right, at its option, to cancel its agreement to sell the Bonds for delivery the successful bidder shall not have accepted delivery of and pald for the Bonds for delivery the successful bidder and in such event the Board shall retain the successful bidder's and in such event the Board shall retain the successful bidder's and in such event the Board shall retain the successful bidder's agod faith deposit as liquidated damages as hereinshote promidets.

PAYING AGENT, TRANSFER AGENT, AND REGISTRAR: The successful bidder may deelignate a bank or trust and the state of Mississippl to serve as a gapant (the "Paying Agent") for the Bonds within the State of Mississippl to serve as a gapant (the "Paying Agent") for the Bonds within the control of the date of sale of the Bonds, subject to the approval of the Board. The Boards approval of the Paying Agent shall be contingent on a determination as to the willingness and ability of the Paying Agent to perform the cuttles of registrar and transfer agent and on the satisfactory negotiation of service fees. The Paying Agent shall be subject to change by order of the Board under the conditions and in the manner provided in the Bond are issued. Both principal of and interest on the Bonds will be payable by check or draft mailed to the gistered owners of the Bonds as of the 15th day of the month preceding the maturally date for such principal or interest payment at the addresses appearing in the registration records of the County main-records of the County main-records of the County main-records of the Paying agent. The Bonds will be transferable only upon the books of the Paying Agent. and payment of principal at maturity shall be conditioned on the proper presentation and surrender of the Bonds to the Paying Agent.

Paying Agent.

DELIVERY: The successful bidder must designate within thirty (30) days of the date of sale, or at such other later date as may be designated by the Board, the names and addresses of the registered owners of the Bonds and the denominations in which the Bonds of each maturity are to be issued. If the successful bidder fails to submit such information within the required time, one Bond may be issued for each maturity in the full amount maturing on that date registered in the name of the successful bidder. The Bonds will be delivered at a place to be designated by the purchaser and without cost to the purchaser, and payment therefor shall be made in immediately exhalible funds.

CUSIP NUMBERS: It is anticipated that CUSIP identification numbers will be printed on
the Bonds unless specifically
declined by the purchaser, but
number on any bond nor any
error with respect thereto shall
constitute cause for a failure or
refusal by the purchaser thereof
to accept delivery of and pay for
the Bonds in accordance with
the terms of the purchase contract. All expenses in relation to
the printing of CUSIP numbers
on the Bonds shall be paid by
the County, the CUSIP Service
Bureau charge for the assignament of said numbers shall be
the responsibility of and shall be
he responsibility of and shall be

paid for by the purchaser.

LEGAL OPINION; CLOSING

DCUMENTS: The Bonds are

offered subject to the unqualified approval of the legality
thereof by Watkins Ludiam &

Stennis, Jackson, Misssleppi,
Bond Counsel: In the opinion of
Watkins Ludiam & Sjennis,
Interest on the Bonds is exempt
from federal and Mississippi
income taxes under existing
laws, regulations, rulings and
judicial decisions with such
exceptions as shall be
exceptions.

Exceptions as shall be
exceptions as shall be
exceptions as shall be
exceptions.

Exceptions as shall be
exceptions as shall be
exceptions as shall be
exceptions.

Exceptions as shall be
exceptions as shall be
exceptions.

Exceptions as shall be
exceptions.

Exceptions as shall be
exceptions.

Exceptions as shall be

INFORMATION FROM PUR-CHASER: The purchaser must certify to the County the initial offering price to the public (excluding bond houses, brokers and other intermediaries) of each maturity of the Bonds at which a substantial amount of Bonds of that maturity were sold, to enable the County to compute the yield on the Bonds for faderal arbitrage law purposes.

FURTHER INFORMATION: The County has prepared an information Statement relating to the Bonds which the County deems to be final and complete as of this date. The County will until the county will the county of the county in writing within five (5) business days after the award of the bid. The successful bid-ler must notify the Chancery clerk of the County in writing within five (5) business days of the award of the bid if the bid-ler must notify the Chancery comply with applicable regular constitutions. The cost for such additional copies will be paid by the successful bidder requesting uch copies. A copy of the information Statement including he bid form may be obtained on the Office of the Chancery lerk, Post Office Box 1488, incremenced, Mississippl 38930.

By order of the Board of

/s/Willis B. Brumfield Clerk of the Board of Supervisors AL)

July 14 & 21, 1994

The hour of 4:00 o'clock P.M. on Monday, August 1, 1994, having arrived, the Clerk reported that pursuant to the aforesaid Notice of Bond Sale there had been filed with him at or prior to said hour on said date  $\underline{\quad \text{four} \quad \quad (\underline{\quad 4\quad })}$  sealed proposals for the purchase of the aforesaid bonds and the Clerk then and there presented said sealed proposals to the Board.

Thereupon it was ordered by the Board of Supervisors that the Clerk proceed to open said sealed proposals and to read same aloud in the presence and hearing of the Board and of the bidders and other persons assembled. The Clerk thereupon proceeded to open and read the aforesaid bids which are as follows:

# OFFICIAL BID FORM August 1, 1994

mestandibili violeelb viilosens kuu Leflore County, Mississippi Greenwood, Mississippi 38930
Gentlemen:

We hereby offer to pay \$ 535,000.00 plus accrued interest to the date of delivery for the Five Hundred Thirty Thousand Dollars (\$530,000) principal amount General Obligation Public Improvement Bonds, Series 1994, dated August 1, 1994 (the "Bonds"), of Leflore County, Mississippi (the "County"), as described in the Notice of Bond Sale dated June 27, 1994, maturing and bearing interest as follows:

	YEAR	OF S	PRINC	IPAL .	INT	ERES?	P	EAR	OF.	PRI	NCIP	AL.	INTE	RES	T.
		ITY													
3	3		A	Section 4	\$5.4815.2	空路	· 1984	图在特别		1.44.5	ن عدد	(C)	30	SET TO	
		5													
ġ.	199	6	45,	000	6.	00%	4	200	1	55	,000		5.	.30%	
	199	7	₹ 45,	000 🛴	<b>6.</b>	00%	4.04	200	<b>2</b> (A)	) <u> </u>	,000		, Š.	40%	V
• 2	199	82	50,	000 🕸	5.	758.	dit.	₹200	3	§ 65	,000			.50%	
	; 199	9	50,	000 🔡	₹ 5.	10%	18.00	200	4	. 65	,000	管理	5.	50%	1.1

1998 50,000 5.75% 2004 65,000 5.50%

Based upon the interest rate or rates specified above, we compute the gross interest cost to the County to be \$\frac{17}{230.00}\$, the net interest cost (deducting premium of \$\frac{1}{2}\$ of any) to be \$\frac{17}{21230.00}\$ and the average annual net interest rate from the date of the Bonds to their respective maturities to be \$\frac{144515}{244515}\$ percent.

If there is any discrepancy as between the actual interest cost computed upon the rate or rates of interest above specified and the interest cost or average rate hereinabove set forth, the interest rate or rates above specified and the actual interest cost or average interest rate computed upon said rate or rates shall prevail

shall prevail. 

A cashier's check, certified check or bank exchange, issued or certified by a bank located in the State of Mississippi and payable to the order of the Board of Supervisors of Leflore County, Mississippi, in the amount of Ten Thousand Six Hundred Dollars (\$10,600) accompanies this proposal as a guarantee that we will carry out this contract and accept delivery of the Bonds if this proposal is accepted, which shall be returned to the undersigned (a) if this bid be not accepted or (b) if the County should fail to deliver the Bonds to the undersigned in accordance with the terms of this proposal, or applied as and for liquidated damages in the event that the undersigned fails to take up and pay for the Bonds. 

This proposal is submitted subject to all of the terms and conditions of the Notice of Bond Sale, dated June 27, 1994, which by reference is hereby made a part of this bid.

BIDDER: Deposit Guaranty National Bank

LOCATION Jackson, Mississippi

Associates (if any):

Return of good faith deposit is hereby acknowledged.

DATE: 8-1-94

BY: Douglas (a Douglas ACCEPTANCE

The above proposal accepted The above proposal accepted by resolution of the Board of Supervisors of the County and receipt of the within-mentioned check is hereby acknowledged.

LEFLORE COUNTY, MISSISSIPPI

BY: Clerk, Board of Supervisors

# OFFICIAL BID FORM

August 1, 1994

Board of Supervisors

Board of Supervisors
Leflore County, Mississippi
Greenwood, Mississippi 38930

Gentlemen:

We hereby offer to pay \$ 530,000.00 plus accrued interest to the date of delivery for the Five Hundred Thirty Thousand Dollars (\$530,000) principal amount General Obligation Public Improvement Bonds, Series 1994, dated August 1, 1994 (the "Bonds"), of Leflore County, Mississippi (the "County"), as described in the Notice of Bond Sale dated June 27; 1994, maturing and bearing interest as follows:

YEAR OF PRINCIPAL INTEREST YEAR OF PRINCIPAL INTEREST.

						(B) 280 1 1 1 1 1 1 1 1 1 1 1 1 1 1 1 1 1 1 1
<b>Y</b>	EAR OF	PRINCIPAL	INTEREST	YEAR OF	PRINCIPA	L INTEREST
MA	TURITY 🖖	AMOUNT	RATE	MATURITY	<u> AMOUNT</u>	RATE
		(4) 100 mm (4) 100 mm	district and Table	Better trough	(2) 1000年1月1日	<b>经研究与1990度</b>
4-2-	1995	\$40,000				5.25
NS.	1996		4.60.7			3.30 S
	1997		4.90			5.30
3	1998		5.10 Exist			5.40
4	1999	50,000	5.20	2004	65,000	5.50

Based upon the interest rate or rates specified above, compute the gross interest cost to the County to be \$166,145.00; the net interest cost (deducting premium of \$0.00; if any) to be \$166,145.00 and the average annual net interest rate from the date of the Bonds to their respective maturities to be 5.2828 percent: percent.

If there is any discrepancy as between the actual interest cost computed upon the rate or rates of interest above specified and the interest cost or average rate hereinabove set forth, the interest rate or rates above specified and the actual interest cost or average interest rate computed upon said rate or rates shall prevail.

A cashier's check, certified check or bank exchange, issued or certified by a bank located in the State of Mississippi and payable to the order of the Board of Supervisors of Leflore County, Mississippi, in the amount of Ten Thousand Six Hundred Dollars (\$10,600) accompanies this proposal as a guarantee that we will carry out this contract and accept delivery of the Bonds if this proposal is accepted, which shall be returned to the undersigned (a) if this bid be not accepted or (b) if the County should fail to deliver the Bonds to the undersigned in accordance with the terms of this proposal, or applied as and for liquidated damages in the event that the undersigned fails to take up and pay for the Bonds.

conditions of the Notice of B by reference is hereby made a	ond Sale, part of t	dated J	une 27,	1994, W	nich
	BIDDER:_	Trustmark	National	Bank	
	LOCATION:		reenwood	W. C.	
	ву:	en K	un he		etikorii Li
	TITLE:	Cecil R. President	Burnham //		
ssociates (if any):					
None ***					
	A				
			4		
Return of good faith dep	osit is he	reby acl	cnowledge	ed. **	
DATE:					
BY: Che De Sinlin					100
	CEPTANCE				
The above proposal acce	中中华的特殊的集				
upervisors of the County a heck is hereby acknowledged	nd receip	t of th	e within	-mentic	oned
	LEFLORE C	OUNTY.	(ISSISSI	PPT	XX.
		o per Villa			
	ву:				
	Clerk,	Board o	of Super	/isors	
SEAL)					
Committee of Village					
	i san i		<b></b>		

# OFFICIAL BID FORM

Service of the servic

CANADA CANADA

August 1, 1994

Board of Supervisors Leflore County, Mississippi Greenwood, Mississippi 38930

Gentlemen:

We hereby offer to pay \$ 530,000.00 plus accrued interest to the date of delivery for the Five Hundred Thirty Thousand Dollars (\$530,000) principal amount General Obligation Public Improvement Bonds, Series 1994, dated August 1, 1994 (the "Bonds"), of Leflore County, Mississippi (the "County"), as described in the Notice of Bond Sale dated June 27, 1994, maturing and bearing interest as follows:

YEAR OF PRINCIPAL INTEREST YEAR OF PRINCIPAL INTEREST

' Y	EAR OF	PRINCIPAL	INTEREST	YEAR OF	PRINCIP	AL INTEREST
M	ATURITY	TRUOMA	RATE	MATURIT	<u> AMOUN</u>	rate RATE
· 6>	<u>ار چې</u> د	KARANA PARA			A PARTY OF THE	abilities of the
	1995	\$40,000	6.00	2000	\$55,000	5.375
1	1996					0.20分数
j	1997					0 5.25 / J
f.	1998 (3)					O 5.30
ì	1999	50,000	<b>5.875</b>	2004	65,00	D 5.40

Based upon the interest rate or rates specified above, we compute the gross interest cost to the County to be \$\frac{171.650.00}{171.650.00} the net interest cost (deducting premium of \$\frac{none}{none}\$ , if any) to be \$\frac{171.650.00}{171.650.00} and the average annual net interest rate from the date of the Bonds to their respective maturities to be \$\frac{5.457870}{5.457870}\$ percent.

If there is any discrepancy as between the actual interest cost computed upon the rate or rates of interest above specified and the interest cost or average rate hereinabove set forth, the interest rate or rates above specified and the actual interest cost or average interest rate computed upon said rate or rates shall prevail **学校**对抗 shall prevail.

A cashier's check, certified check or bank exchange, issued or certified by a bank located in the State of Mississippi and payable to the order of the Board of Supervisors of Leflore County, Mississippi, in the amount of Ten Thousand Six Hundred Dollars (\$10,600) accompanies this proposal as a guarantee that we will carry out this contract and accept delivery of the Bonds if this proposal is accepted, which shall be returned to the undersigned (a) if this bid be not accepted or (b) if the County should fail to deliver the Bonds to the undersigned in accordance with the terms of this proposal, or applied as and for liquidated damages in the event that the undersigned fails to take up and pay for the Bonds.

This proposal is submitted subject to all of the terms and conditions of the Notice of Bond Sale, dated June 27, 1994, which by reference is hereby made a part of this bid.

BIDDER: Duncan-Williams Inc.

BIDDER: Duncan-Williams, LOCATION: Memphis, TN BY: Henry Herren 1-800-827-0827;
TITLE Vice President Associates (if any): Return of good faith deposit is hereby acknowledged.

DATE: 8-3-94

BY: 15/P ACCEPTANCE

The above proposal accepted by resolution of the Board of Supervisors of the County and receipt of the within-mentioned check is hereby acknowledged.

LEFLORE COUNTY: MISSISSEE OF THE COUNTY OF THE CO

Clerk, Board of Supervisors

(SEAL)

建制度

1995年1986年1996年19

145

P002/065

## OFFICIAL BID FORM

· See Chapt

August 1, 1994

Board of Supervisors Leflore County, Mississippi Creenwood, Mississippi 38930

# Gentlemen:

We hereby offer to pay \$\frac{\sum\_{30}}{\sum\_{3.70}}\$ plus accrued interest to the date of delivery for the Five Hundred Thirty Thousand Dollars (\$530,000) principal amount General Obligation Public Improvement Bonds, Series 1994, dated August 1, 1994 (the "Bonds"), of Leflore County, Mississippi (the "County"), as described in the Notice of Bond Sale dated June 27, 1994, maturing and bearing interest as follows:

YEAR OF MATURITY	PRINCIPAL AMOUNT	INTEREST RATE	YEAR OF MATURITY	PRINCIPAL AMOUNT	Interest Rate
1995	\$40,000		2000	\$55,000	<u> </u>
1996	45,000	6	2001	55,000	5.10
1997	45,000	6	2002	60,000	5.20
1998	50,000	5.50	2003	65,000	1
1999	50,000	4.90	2004	65,000	b

Based upon the interest rate or rates specified above compute the gross interest cost to the County to be \$/\(\frac{14.465.00}{5.2245.25}\) , if any) to be \$/\(\frac{14.30}{3/\ldots 2}\) and the average annual net interest rate from the date of the Bonds to their respective maturities to be \$\(\frac{5.2245.25}{2.245.25}\) percent.

If there is any discrepancy as between the actual interest cost computed upon the rate or rates of interest above specified and the interest cost or average rate hereinabove set forth, the interest rate or rates above specified and the actual interest cost or average interest rate computed upon said rate or rates shall prevail.

A cashier's check, certified check or bank exchange, issued or certified by a bank located in the State of Mississippi and payable to the order of the Board of Supervisors of Leflore County, Mississippi, in the amount of Ten Thousand Six Hundred Dollars (\$10,600) accompanies this proposal as a guarantee that we will carry out this contract and accept delivery of the Bonds if this proposal is accepted, which shall be returned to the undersigned (a) if this bid be not accepted or (b) if the County should fail to deliver the Bonds to the undersigned in accordance with the terms of this proposal, or applied as and for liquidated damages in the event that the undersigned fails to take up and pay for the Bonds.

(SEAL)

LEFLORE COUNTY, MISSISSIPPI

RETURN OF GOOD FAITH BOND DIVISION TO 918014534158 F003/003

This proposal is submitted subject to all of the terms and conditions of the Notice of Bond Sale, dated June 27, 1994, which by reference is hereby made a part of this bid.

BIDDER: FIST TENNESSEE BANK NALOCATION: Memphis TN.

BY: JOHN N. Lordy

TITLE: V.P. hy. Municipal Undersule

Associates (if any):

ACCEPTANCE

The above proposal accepted by resolution of the Board of Supervisors of the County and receipt of the within-mentioned check is hereby acknowledged.

Following the reading of the bids, the Board of Supervisors proceeded to consider them for the purpose of determining which was the best and most advantageous bid submitted. Whereupon, the following resolution was presented, read and its adoption and passage moved by Supervisor Alix H. Sanders;

RESOLUTION DIRECTING THE SALE AND AWARD OF GENERAL OBLIGATION PUBLIC IMPROVEMENT BONDS, SERIES 1994, OF LEFLORE COUNTY, MISSISSIPPI, DATED AUGUST 1, 1994, IN THE PRINCIPAL AMOUNT OF FIVE HUNDRED THIRTY THOUSAND 2791 DOLLARS (\$530,000).

WHEREAS, the Board of Supervisors of Leflore County, Mississippi (the "Board"), acting for and on behalf of Leflore County, Mississippi (the "County"), hereby finds, determines, adjudicates and declares as follows:

- 1. This Board on June 27, 1994, did adopt a resolution directing that General Obligation Public Improvement Bonds, Series 1994 (the "Bonds"), of the County in the principal amount of Five Hundred Thirty Thousand Dollars (\$530,000) be offered for sale on sealed bids to be received up to and until the hour of 4:00 o'clock P.M. on Monday, August 1, 1994.
- 2. As directed by the aforesaid resolution, notice of sale of the Bonds was duly published in the <u>Commonwealth</u>, a newspaper published and having a general circulation in the County and qualified under the provisions of Section 13-3-31, Mississippi Code of 1972, said notice having been published in said newspaper on July 14 and 21, 1994, the first publication having been made at least ten (10) days preceding August 1, 1994, all as shown by the proof of publication of said notice filed in the office of the Clerk.
- 3. The Board did meet at its regular meeting place in the Courthouse in the City of Greenwood, Mississippi, at 4:00 o'clock P.M. on Monday, August 1, 1994.
- 4. At said time and place  $\frac{\text{four}}{\text{were}}$  (4) sealed proposals for the purchase of the Bonds were received, examined and considered by the Board, said bids having heretofore been presented by and being on file with the Clerk of the Board.
- 5. The Board does now find, determine and adjudicate that the highest and best bid made and offered for the Bonds on the basis of the lowest net interest cost over the life of the issue was made by FIRST TENNESSEE BANK, N.A., MEMPHIS, TENNESSEE (the "Purchaser"), and said bid was accompanied by a cashier's check, certified check or exchange payable to the Board, in the amount of Ten Thousand Six Hundred Dollars (\$10,600), issued or certified by a bank located in the

State of Mississippi, as a guarantee that said bidder would carry out its contract and purchase the Bonds if its bid be accepted.

NOW, THEREFORE, BE IT RESOLVED BY THE BOARD AS FOLLOWS:

SECTION 1. The Bonds are hereby awarded and sold to the Purchaser in accordance with the offer submitted to the Board in words and figures as follows:

## OFFICIAL BID FORM

August 1, 1994

Board of Supervisors Leflore County, Mississippi Greenwood, Mississippi 38930

### Gentlemen:

We hereby offer to pay \$\int \int 30, \sqrt{3.70}\$ plus accrued interest to the date of delivery for the Five Hundred Thirty Thousand Dollars (\$530,000) principal amount General Obligation Public Improvement Bonds, Series 1994, dated August 1, 1994 (the "Bonds"), of Leflore County, Mississippi (the "County"), as described in the Notice of Bond Sale dated June 27, 1994, maturing and bearing interest as follows:

YEAR OF MATURITY	PRINCIPAL AMOUNT	INTEREST RATE	YEAR OF MATURITY	PRINCIPAL AMOUNT	INTEREST RATE
1995	\$40,000		2000	\$55,000	5-
1996	45,000	6	2001	55,000	5.10
1997	45,000		2002	60,000	5.20
1998	50,000	5.50	2003	65,000	
1999	50,000	4.90	2004	65,000	b

Based upon the interest rate or rates specified above, we compute the gross interest cost to the County to be \$/\(\frac{1/4}{4\sigma}\) open the net interest cost (deducting premium of \$\frac{1/3.70}{3\sigma}\), if any) to be \$\frac{3/4.30}{3\sigma}\) and the average annual net interest rate from the date of the Bonds to their respective maturities to be \$\frac{5.224525}{3\sigma}\) percent.

If there is any discrepancy as between the actual interest cost computed upon the rate or rates of interest above specified and the interest cost or average rate hereinabove set forth, the interest rate or rates above specified and the actual interest cost or average interest rate computed upon said rate or rates shall prevail.

A cashier's check, certified check or bank exchange, issued or certified by a bank located in the State of Mississippi and payable to the order of the Board of Supervisors of Leflore County, Mississippi, in the amount of Ten Thousand Six Hundred Dollars (\$10,600) accompanies this proposal as a guarantee that we will carry out this contract and accept delivery of the Bonds if this proposal is accepted, which shall be returned to the undersigned (a) if this bid be not accepted or (b) if the County should fail to deliver the Bonds to the undersigned in accordance with the terms of this proposal, or applied as and for liquidated damages in the event that the undersigned fails to take up and pay for the Bonds.

	B. Warring	<b>美国企业中央</b>	149
conditions of the	Notice of Borner Notice	ed subject to all of nd Sale, dated June 2 part of this bid.	7, 1994, which
	1	BIDDER: FIRST TENNE	SEE BANK NA
	,	LOCATION: MEMPHIS	TN.
	•	BY: Joanne N. 2	Sanda .
•		or the state of th	
	7	FITLE: V.P., hage, Mus	vicins underweiting
Associates (if an	y):		
			*
			•
D-46	-4 6-442 3		
_		sit is hereby acknowl	eagea.
DATE:	· · · · · · · · · · · · · · · · · · ·	<del></del>	
BY:		-	
		_	
	ACC	EPTANCE	
The above pr Supervisors of t check is hereby a	roposal accept he County and cknowledged.	ed by resolution of a receipt of the wi	the Board of thin-mentioned
•	I	LEFLORE COUNTY, MISSI	SSIPPI
	P	ex: William Su	nevisors
(SEAL)			

SECTION 2. The President and Clerk of the Board are hereby authorized and directed to endorse upon a copy or duplicate of the aforesaid offer a suitable notation as evidence of the acceptance thereof, for and on behalf of the County.

SECTION 3. The good faith checks filed by all unsuccessful bidders shall forthwith be returned to them upon their respective receipts therefor, and the good faith check filed by the successful bidder shall be retained by the Board as a guarantee that said bidder will carry out its contract and purchase the Bonds. If said successful bidder fails to purchase the Bonds pursuant to its bid and contract, the amount of such good faith check shall be retained by the County as liquidated damages for such failure.

SECTION 4. The Bonds shall be in registered form; shall be dated August 1, 1994; shall be of the denomination of \$5,000 each or integral multiples thereof up to the amount of a single maturity; shall be numbered from one (1) upward in order of issuance; shall be payable, both as to principal and interest, in lawful money of the United States of America at FIRST NATIONAL BANK OF CLARKSDALE, said bank to act as paying agent, registrar and transfer agent for said bonds; shall bear interest from the date thereof at the rates hereinafter set forth, payable on February 1, 1995, and semiannually thereafter on February 1 and August 1 in each year; and shall mature and become due and payable serially, with option of prior payment as heretofore provided, on August 1 in the years and principal amounts as follows:

<u>YEAR</u>	AMOUNT	RATE
1995	\$40,000	_6• <u>00</u> .%
1996	45,000	6.00
1997	45,000	6.00
1998	50,000	5-50
1999	50,000	4.90
2000	55,000	5.00
2001	55,000	$\frac{1}{5} \cdot \frac{10}{10}$
2002	60,000	5.20
2003	65,000	$\overline{5.20}$
2004	65,000	<u>5.20</u>
	•	

SECTION 5. All orders, resolutions or proceedings of this Board in conflict with the provisions of this resolution shall be and are hereby repealed, rescinded and set aside, but only to the extent of such conflict.

SECTION 6. For cause, this resolution shall become effective immediately upon the adoption thereof.

A STATE OF THE PARTY OF THE PAR

151

Supervisor Phillip B. Wolfe seconded the motion to adopt the foregoing resolution, and the question being put to a roll call vote, the result was as follows:

and the mean of the little of

Supervisor Robert Moore voted: Yes
Supervisor William Stewart voted: Yes
Supervisor Alix H. Sanders voted: Yes
Supervisor James Hooper, Jr. voted: Yes
Supervisor Phil Wolfe voted: Yes

The motion having received the affirmative vote of a majority of the members present, the President of the Board of Supervisors declared the motion carried and the resolution adopted, on this the 1st day of August, 1994.

President, Board of Supervisors

ATTEST:

Clerk, Board of Supervisors

\_

5792 ORDER RECEIVING NO BIDS FOR INSTALLATION OF CONCRETE CULVERT AND AUTHORIZING COUNTY ENGINEER TO SOLICIT A CONTRACTOR FOR SAID INSTALLATION

BE IT REMEMBERED that this Board of Supervisors has heretofore published its Notice of Intention to receive bids on this the 1st day of August, 1994 for the installation and/or furnishing and installation of various sizes of concrete culvert, said publication having been made in the <u>Greenwood Commonwealth</u>, a local newspaper with general circulation in the area, said publication having been made in the manner and form as required by law and as evidenced by the Proof of Publication made a part of this order.

There being no bids received, the Board then, having twice advertised and twice received no bids, found and determine that the County Engineer be authorized to solicit a contractor, by means of negotiation, for the immediate installation of concrete culvert pipe, so as to enable Leflore County to proceed with the necessary repairs to the county road near Fairfield Subdivision, so as to provide for a safe and permanent installation replacing the old wooden bridge on said location.

It is noted, for the record, that for this particular site, the concrete culverts needed are already on hand in the inventory and paid for but are of such size and weight that Leflore County has no equipment than can lift and transport or deliver in place at the repair site and must contract for said service. An emergency condition exists at this site and must be corrected as expeditiously as possible prior to anticipated winter rainfall. So ordered on this the 1st day of August, 1994.

Not apoliti.

153

# PROOF OF PUBLICATION

STATE OF MISSISSIPPI. CITY OF GREENWOOD, LEFLORE COUNTY Before me, Pan Downing

 $(S_{i_1}, i_2, \dots, y))_{i_1 \in I}$ 

of said County, personally appeared Kristi Herbert
Clerk of the Greenwood Commonwealth, a newspaper published i Leflore County, who, on oath, stated that the notice attached hereto wa
published in said newspaper for times, beginnin
B July 1994, and ending 20 July
1994, in the following issues, to-wit:
98 1105 - 13 T.1. 0

My Commission Expires Sept. 24, 1995

154.

5793 ORDER APPROVING TRANSFER OF VEHICLE FROM SHERIFF'S DEPARTMENT INVENTORY TO UNIT SYSTEM INVENTORY

THERE NEXT CAME ON FOR CONSIDERATION the matter of receiving a request from Ricky Banks, Sheriff for approval of transfer of vehicle from Sheriff's Department Inventory to Unit System Inventory. Said request to-wit:

The following item(s) heretofore on the inventory of Sheriff's

Department were within fiscal year 1993-1994 transferred to the department as indicated to wit:

Property

Serial Number

Property Number

Value

1992 Delta 88, 4 dr. (Gray)

1G3HN53L2N1820590

6-201-52

16,570.05

(Transferred from Sheriff's Dept. to Unit System)

I herewith request The Board of Supervisors authorize the final transfer of the above and entry of the forgoing transferred item(s) to the department receiving same as herein above indicated.

NAME

Sheriff Department

EPARTMENT

8-1-94

DATE

Having considered the foregoing, on motion made by Supervisor Sanders, duly seconded by Supervisor Moore, and unanimously approved by the Board, it is hereby ordered that the request for transfer of vehicle be and it hereby is approved. So ordered on this the 1st day of August, 1994.

155

5794 ORDER APPROVING OFFICIAL BOND OF BECKY M. KWONG, PURCHASE CLERK

 $\begin{tabular}{ll} \textbf{THERE NEXT CAME ON FOR CONSIDERATION the matter of receiving} \\ \textbf{The following official bond:} \\ \end{tabular}$ 

Land Enclosed Cal Balanca Miller St.

NAME

. . J.

COMPANY

BOND NO.

Becky M. Kwong

U.S.F. & G.

44.5

32-0170-12980-94-4

and it appearing that said bond is in the proper amount and form as required by law, it is hereby approved on this the 1st day of August, 1994.

UNITED STATES FIDELITY AND GUARANTY COMPANY BALTIMORE, MARYLAND

BOND NO. 32-0170-12980-94-4

KNOW ALL MEN BY THESE PRESENTS: That we, <u>BECKY M. KWONG</u>, and UNITED STATES FIDELITY AND GUARANTY COMPANY, a corporation incorporated under the laws of the State of Maryland, as Surety, are held and firmly bound unto <u>STATE OF MISSISSIPPI</u>

Obligee, in the sum of  $\frac{\$}{1000.00}$  for the payment of which we bind ourselves, our heirs, executors, administrators, successors and assigns, jointly and severally, firmly by these presents.

WHEREAS, the Principal was duly appointed Purchase Clerk, for an indefinite term beginning 7/11/94.

WHEREAS, the parties hereto mutually agree that regardless of the number of years this bond shall continue in force and the number of premiums which shall be payable or paid, the limit of the Surety's liability shall be the penal sum of the bond and shall not be cumulative from year to year or from period to period.

The condition of this obligation is such, that if the Principal, BECKY M. KWONG shall well and faithfully perform the duties of his office, then this obligation shall be void, otherwise to remain in full force and effect.

The parties hereto mutually agree that the Surety may cancel this bond by giving thirty (30) days notice in writing to the Obligee. Such cancellation shall be effective only as to acts committed by the Principal after the expiration of said thirty (30) day period. The Surety shall, upon surrender of this bond and its release from all liability thereunder, refund the premium paid, less a pro rata part thereof for the time this bond shall have been in force.

SIGNED, SEALED AND DATED: July 21, 1994

BECKY M. KWO (Principal)

COUNTERSIGNED BY:

UNITED STATES FIDELITY AND GUARANTY COMPANY

Haw

Resident Mississippi Agent

BY: MICL S. HAWKINS Autorney-in-Fact عادا

735648

# UNITED STATES FIDELITY AND GUARANTY COMPANY

# POWER OF ATTORNEY NO. 108119



KNOW ALL MEN BY THESE PRESENTS: That UNITED STATES FIDELITY AND GUARANTY COMPANY, a corporation organized and existing under the laws of the State of Maryland and having its principal office at the City of Baltimore, in the State of Maryland, does hereby constitute and upport Michael W. Vann, Diane M. Jackson, Janice S. Hawkins, Sherry D. Sutton, Ford Mosby, Melinda J. Williams, Terry Sensing and Andy Everett

of the City of Jackson State of Mississippi its true and lawful Attorney(s)-in-Fact, each in their separate capacity if more than one is named above, to sign its name as surety to, and to execute, seal and acknowledge any and all bonds, undertakings, contracts and other written instruments in the nature thereof on behalf of the Company in its business of guaranteeing the fidelity of persons; guaranteeing the performance of contracts; and executing or guaranteeing bonds and undertakings required or permitted in any actions or proceedings allowed by law.

In Witness Whereof, the said UNITED STATES FIDELITY AND GUARANTY COMPANY has caused this instrument to be sealed with its corporate seal, duly attested by the signatures of its Senior Vice President and Assistant Secretary, this 23Td day of December , A.D. 19 93.



BALTIMORE CITY

UNITED STATES FIDELITY AND GUARANTY COMPANY

(Signed) By Pale Ann Senior Vice President

Assistant Secretary

STATE OF MARYLAND

Cilda. On this 23rd day of December A.D. 19 93, before me personally came Robert J. Lamendola

Senior Vice President of the UNITED STATES FIDELITY AND GUARANTY COMPANY and Paul D. Sims

Assistant Secretary of said Company, with both of whom I am personally acquainted, who being by me severally duly sworm, said, that they, the said Robert J.

Lamendola and Paul D. Sims were respectively the Senior Vice President and the Assistant Secretary of the said UNITED STATES FIDELITY AND GUARANTY COMPANY, the corporation described in and which executed the foregoing Power of Attorney; that they each knew the seal of said corporation; that the seal affixed to said Power of Attorney was such corporate seal, that it was so affixed by order of the Board of Directors. Robert J.
I the Assistant Secretary of TIED SIA 160...
the seal of said corporation; that the continue and that they signed their names thereto
My Commission expires the 11th day in

th day in March A.D. 1995.
(Signed) Mysela 1 Fabrum

This Power of Attorney is granted under and by authority of the following Resolutions adopted by the Board of Directors of the UNITED STATES
FIDELITY AND GUARANTY COMPANY on September 24, 1992:

RESOLVED, that in connection with the fidelity and surety insurance business of the Company, all bonds, undertakings, contracts and other instruments relating to said business may be signed, executed, and acknowledged by persons or entities appointed as Attorney(s)-in-Fact pursuant to a Power of Attorney issued in accordance with these resolutions. Said Power(s) of Attorney for and on behalf of the Company may and shall be executed in the name and on behalf of the Company, either by the Chairman, or the President, or an Executive Vice President, or a Senior Vice President, or a Vice President or an Assistant Vice President, jointly with the Secretary or an Assistant Secretary, under their respective designations. The signature of such officers may be engraved, printed or lithographed. The signature of each of the foregoing officers and the seal of the Company may be affixed by facsimile to any Power of Attorney or to any certificate relating thereto appointing Attorney(s)-in-Fact for purposes only of executing and affesting bonds and undertakings and other writings obligatory in the nature thereof, and, unless subsequently revoked and subject to any limitations set forth therrin, any such Power of Attorney or certificate bearing such facsimile seal shall be valid and binding upon the Company and any such power so executed and certified by such facsimile signature and facsimile seal shall be valid and binding upon the Company and any such power of Attorney is sued to them, to execute and deciver on behalf of the Company and facsimile seal shall be valid and binding upon the Company to the nature thereof, and any such instrument executed by such Attorney(s)-in-Fact shall be as binding upon the Company as if signed by an Executive Officer and sealed and attested to by the Secretary of the Company, as adopted by its Board o

Assistant Secretary

FS 3 (10-92)

7-502-119

7-502-112

-0-

110.00

च १४**५ म् । प्राप्त**ापुर

# 5795 ORDER APPROVING DELETIONS FROM COUNTY INVENTORY

14 K 4 1 1 4

THERE NEXT CAME ON FOR CONSIDERATION the matter of receiving a report from the inventory clerk of items which should have been deleted from the county inventory for fiscal year ending September 30, 1993. Said report to-wit:

I request The Leflore County Board of Supervisors authorize deletion from inventory accountability the following item(s).

### ITEMS BROKEN, DISCARDED Property Serial Number Property Number Weed Eater. Gas 1. XR-50 7-502-30 (Inoperable) Vacuum Cleaner (Inoperable) 35467 7-502-92 Vacuum Cleaner 292856569 7-502-93 -0-Eureka (Inoperable) 4. Flashlight 20704556 7-502-112 -0-(Inoperable) Royal Vacuum Cleaner Model 618 SR# 86A010137 7-502-114 (Inoperable) 4HP highwheeler Mower J073634-J 7-502-117 (Inoperable)

J07354T

SM 58

Civic Center Department

4HP highwheeler lawn mower

(Inoperable)

1 Shure

8..

Date

I request The Leflore County Board of Supervisors authorize deletion from inventory accountability the following item(s).

# ITEMS BROKEN, DISCARDED

Property		Serial Number	Property Number	Value
1. Stapler, Armis	:	N/A	7-103-MD-19	\$ 63.00
Tan (Heavy Duty)		* * .		

Mapping Department
Department Sept.

13,1993

# SHERIFF'S DEPARTMENT LEFLORE COUNTY, MISSISSIPPI ST OFFICE BOX 903 TELEPHONE 453-5141 POST OFFICE BOX 905 TELEPHONE GREENWOOD, MISSISSIPPI 38830

# September 8,1992

1.	Handcuffs	7-201-15	\$15.00
2.	Handcuffs	7-201-17	15.00
3.	Handcuffs	7-201-21	15.00
4.	Handcuffs	7-201-23	15.00
5.	Handcuffs	7-201-24	15.00
6.	Handcuffs	. 7-201-33	15.00
7.	Chair	7-201-199	25.00
8.	Chair	7-201-209	
9.	File Cabinet	7-201-232	25.00
10.	File Cabinet	1: 7-201-234	15.00
11.	Chair	7-201-237	25.00
12.	Card file	7-201-241	
13.	Dollie	7-201-472	31.96
14.	Typewriter	7-201-249	150.00
15.	Folding Chair	7-201-485	
16.	Folding Chair	7-201-487	
17.	Folding Chair	7-201-488	13.92
18.		7-201-493	
19.	Folding Chair	7-201-483	13.92
20.	Gas Blower/w vac		130.91
21.	Vaccum cleaner	7-201-639	299.00
•		1 1944	44 (10)

Items to be removed from 1992 inventory. Above items have been torn up and discarded.

I request The Leflore County Board of Supervisors authorize deletion from inventory accountability the following item(s).

# ITEMS BROKEN, DISCARDED

Down and a			•
Property	Serial Number	Property Number	<u>Value</u>
1. Tool Kit (Inoperable)	N/A	7-151-68	19.96
2. Lawn Mower (Inoperable)	E730070355	7-151-73	99.99
3. Lawn Mower (Inoperable)	G73521269	7-151-74	99.99
4. Lawn Mower, Lazyboy (Inoperable)	N/A	7-151-76	192.00
<ol><li>Lawn Mower, Lazyboy (Inoperable)</li></ol>	N/A	7-151-77	192.00
6. Belt Sander 3" x 18" (Inoperable)	N/A	7-151-67	47.00
7. Shop Vaccum, 10 gallon (Inoperable)	8671554	7-151-80	180.00
8. Table Saw (Inoperable)	К9129	7-151-81	327.00

Maintenance Department
Department

I request The Leflore County Board of Supervisors authorize deletion from inventory accountability the following item(s).

# ITEMS BROKEN, DISCARDED

1.	Property Calculator, Monroe 2830, Beige (Inoperable)	Serial Number	Property Number 7-103-40	<u>Value</u> \$ 370.00
2.	Typewriter, IBM (Trade-In)	1474 .	7-103-169	\$ 350.00
3.	Typewriter, Underwood, (Inoperable)	Tan 0820	7–103–173	350.00
4.	Typewriter, IBM Selectric-Light-Green (Trade-In)	0845	7–103–175	600.00
5.	Typewriter, IBM Selectric, II, Tan (Trade-In)	0846	7-103-176	600.00
	Computer, Terminal (Destroyed by Lighting	00K0000536 September 10, 1991)	7-103-189	664.00
7.	Computer, Terminal (Destroyed by Lighting	00K004775 September 10, 1991)	7-103-190	664.00
8.	Computer, Terminal (Destroyed by Lighting	00K0000533 September 10, 1991)	7-103-191	664.00
9.	Computer, Terminal (Destroyed by Lighting	00K0000539 September 10, 1991)	7-103-192	664.00
10.	Computer, Terminal (Destroyed by Lighting	00K0000991 September 10, 1991)	7-103-193	664.00

Tax Assessor/Collector's
Department

Date

I request The Leflore County Board of Supervisors authorize deletion from inventory accountability the following item(s).

# ITEMS BROKEN, DISCARDED

						•
	Property	•	Serial N	umber	Property Number	Value
1.	Adding Machine, Monro	oe .	124347	(Donated	to Vo Tech Center)	\$ -0-
*	Gray/Black	:	•			φ -U
	Prev. Prop. #0343				v 1	***
	(Inoperative)			•		
2.	Box, File, Portable,	Green	N/A	*.	7-102-8	\$ 5.00
٠.	Prev. Prop. #0349	oreen	M/A		7-102-0	Ψ 3.00
					A contract of	
3.	Box, File, Portable,	Green	N/A		7-102-9	\$ 5.00
	Prev. Prop, #0350				:	
	(Inoperative)		•		•	
4.	Par File Pertoble	Cmann	N/A		7 102 0	<b>*</b> E 00
4.	Box, File, Portable, Prev. Prop. #0351	Green	N/A		7-102-9	\$ 5.00
	(Inoperative)					
-	(,			•	•	
5.	Box, Jury, Metal, Muc	Color	N/A	,	7-102-11	\$ 10.00
	Prev. Prop, #0353					
	(Inoperative)	*		٠.	• •	
۲.	Box Voting, Metal, G		N/A		7-102-12	3.00
0.	Prev. Prop. #0444	Lay	N/A	•	7-102-12	3.00
•	(Inoperative)					
			* *	•		•
7.		Gray	N/A		7-102-13	3.00
	Prev. Porp, #0445					
	(Inoperative)	•				
8.	Box, Voting, Metal,	Craw .	N/A		7-102-14	3.00
٠.	Prev. Prop. #0446	oruj	21, 22		7 102 14	3.00
	(Inoperative)		•			,
	*	••				
9.	Box, Voting, Metal,	Gray	N/A	. •	7-102-15	3.00
٠	Prev. Prop. #0447					•
10.	Box, Voting, Metal,	: C≠av	N/A		7-102-16	3.00
10.	Prev. Prop. #0448	Gray	N/A		7-102-10	3.00
	(Inoperative)		•			
	•		•			
11.	Box, Voting, Metal,	Gray	N/A		7-102-17	3.00
	Prev. Prop. #0449					
	(Inoperative)					
10	Daw Watsian Man-1	C	M / A		7-102-18	3 00
12.	Box, Voting, Metal, Prev. Prop. #0450	eray	N/A		/-102-10	3.00
	(Inoperative)	•	*			
		t	- '.		•	
13.		Gray	N/A		7-102-19	3.00
	Prev. Prop. #0451	_		٠.		
		<b>,</b> .				

Circuit Clerk's Department

Date

I request The Leflore County Board of Supervisors authorize deletion from inventory accountability the following item(s).

# ITEMS BROKEN, DISCARDED

	•		THE PLANT DISCHARED			
	Property	· }.	Serial Number	Property Number		<u>Value</u>
14.	Box, Voting, Metal, Prev. Prop. #0452 (Inoperative)	Gray	N/A	7–102–20	\$	3.00
15.	Box, Voting, Metal, Prev. Prop. #0453 (Inoperative)	Gray	N/A	7-102-21		3.00
16.	Box, Voting, Metal, G Prev. Prop. #0454 (Inoperative)	ray	N/A	7-102-22		3.00
17.	Box, Voting, Metal, Prev. Prop. #0455 (Inoperative)	Gray	N/A	7-102-23		3,00
18.	Box, Voting, Metal, Prev. Prop. #0456 (Inoperative)	Gray	N/A	7-102-24		3.00
19.	Box, Voting, Metal, Prev. Prop. #0457 (Inoperative)	Gray	N/A	7-102-25		3 <b>.</b> 00
20.	Box, Voting, Metal, Prev. Prop. #0458	Gray	N/A	7–102–26		3.00
21.	Box, Voting, Metal, Prev. Prop. #0459 (Inoperative)	Gray	N/A	7–102–27		3.00
22.	Box, Voting, Metal, Prev. Prop. #0460 (Inoperative)	Gray	N/A	7-102-28		3.00
23.	Box, Voting, Metal, G Prev. Prop. #0461 (Inoperative)	Gray	N/A	7-102-29		3.00
24.	Box, Voting, Metal, Prev. Prop. #0462 (Inoperative)	Gray	N/A	7–102–30	•	3.00
25.	Box, Voting, Metal, G Prev. Prop. #0463 (Inoperable)	Gray	N/A	7–102–31		3.00

Circuit Clerk's Department

- Alexander - Alexandro

I request The Leflore County Board of Supervisors authorize deletion from inventory accountability the following item(s).

ITEMS BROKEN, DISCARDED							
	Property		Serial Number	Property Number		<u>Value</u>	
26.	Box, Voting, Metal, Prev. Prop. #0464 (Inoperable)	Gray	N/A	7–102–32	\$	3.00	
27.	Box, Voting, Metal, Prev. Prop. #0465 (Inoperable)	Gray	N/A ·	7–102–33		3.00	
28.	Box, Voting, Metal, Prev. Prop. #0466 (Inoperable)	Gray	N/A	7–102–34		3.00	
29.	Box, Voting, Metal, Prev. Prop. #0467 (Inoperable)	Gray	N/A	7–102–35		3.00	
30.	Box, Voting, Metal, Prev. Prop. #0468 (Inoperable)	Gray	N/A	7–102–36		3.00	
31.	Box, Voting, Metal, Prev. Prop. #0469 (Inoperable)	Gray	N/A	7–102–37		3.00	
32.	Box, Voting, Metal, Prev. Prop. #0470 (Inoperable)	Gray	N/A	7-102-38		3.00	
33.	Box, Voting, Metal, Prev. Prop. #0470 (Inoperable)	Gray	N/A	7–102–38		3.00	
34.	Box, Voting, Metal, Prev. Prop. #0471 (Inoperable)	Gray	N/A	7–102–39		3.00	
35.	Box, Voting, Metal, Prev. Prop. #0472 (Inoperable)	Gray	N/A	7–102–40		3.00	
36.	Box, Voting, Metal, Prev. Pro. #0473 (Inoperable)	Gray	N/A	7-102-41		3.00	
37.	Box, Voting, Metal, Prev. Prop. #0474 (Inoperable)	. Ġray	N/A	7–102–42		3.00	
	TOEY	Fin	.10				

I request The Leflore County Board of Supervisors authorize deletion from inventory accountability the following item(s).

### ITEMS BROKEN, DISCARDED

	•		DROKEN, DISCARDED		
38.	Property Box, Voting, Metal, Prev. Prop. #0475	Gray	Serial Number	Property Number 7-102-43	* 3.00
30	(Inoperable)  Box, Voting, Metal,	Cwan	N/A ·	7-102-44	3.00
37.	Prev. Prop. #0476 (Inoperable)	Clay	N/A	7-102-44	3.00
	Box, Voting, Metal, Prev. Prop. #0477 (Inoperable)	Gray	N/A	7-102-45	3.00
41.	Box, Voting, Metal, Prev. Prop. #0478 (Inoperable)	Gray	N/A	7-102-46	3, 00
42.	Box, Voting, Metal, Prev. Prop. #0479 (Inoperable)	Gray	N/A	7-102-47	3.00
•	Box, Voting, Metal, Prev. Prop. #0480 (Inoperable)		N/A	7-102-48	3.00
44.	Box, Voting, Metal, Prev. Prop. #0481 (Inoperable)	Gray	N/A	7-102 <b>-49</b>	3.00
45.	Box, Voting, Metal, Prev. Prop. #0482 (Inoperable)	Gray	N/A	7–102–50	3.00
46.	Box, Voting, Metal, Prev. Prop. #0483 (Inoperable)	Gray	N/A	7-102-51	3.00
47.	Box, Voting, Metal, Orev. Prop. #0484 (Inoperable)	Gray	N/A	7-102-52	3.00
48.	Box, Voting, Metal, Prev. Prop. #0485 (Inoperable)	Gray	N/A	7-102-53	3.00
49.	Box, Voting, Metal, Prev. Prop. #0486 (Inoperable)	Gray	N/A - ·	7-102-54	3.00

Department

I request The Leflore County Board of Supervisors authorize deletion from inventory accountability the following item(s).

### ITEMS BROKEN, DISCARDED

	Property		Serial Number	Property Number	Value
50.	Box, Voting, Metal, Prev. Prop. #0487 (Inoperable)	Gray	N/A	7–102–55	\$ 3.00
51.	Box, Voting, Metal, Prev. Prop. #0488 (Inoperable)	Gray	N/A	7–102–56	3.00
52 <b>.</b>	Box, Voting, Metal, Prev. Prop. #0489 (Inoperable)	Gray	N/A	7–102–57	3.00
53.	Box, Voting, Metal, ( Prev. Prop. #0490 (Inoperable)	Gray	n/A	7-102-58	3.00
54.	Box, Voting, Metal, Prev. Prop. #0491 (Inoperable)	Gray	N/A	7–102–59	3.00
55.	Box, Voting, Metal, Prev. Prop. #0490 (Inoperable)	Gray	N/A	7–102–60	3.00
56.	Box, Voting, Metal, Prev. Prop. #0493 (Inoperable)	Gray	N/A	7-102-61	3.00
57.	Box, Voting, Metal, Prev. Prop. #0494 (Inoperable)	Gray	N/A	7–102–62	3.00
58	Box, Voting, Metal, Prev. Prop. #0495 (Inoperable)	Gray	N/A	7–102–63	3.00
59.	Box, Voting, Metal, Prev. Prop. #0496 (Inoperable)	Gray	N/A	7-102-64	3.00
60.	Box, Voting, Metal, Prev. Prop. #0497 (Inoperable)	Gray	N/A	7–102–65	3.00
61.	Box, Voting, Metal, Prev. Prop. #0498 (Inoperable)	Gray	N/A	7–102–66	3.00

Department

I request The Leflore County Board of Supervisors authorize deletion from inventory accountability the following item(s).

#### ITEMS BROKEN, DISCARDED

	•		DROKEN, DISCARDED		
	Property		Serial Number	Property Number	Value
62.	Box, Voting, Metal, G Prev. Prop. #0499 (Inoperable)	ray	N/A	. 7–102–67	\$ 3.00
63.	Box, Voting, Metal, Prev. Prop. #0500 (Inoperable)	Gray	N/A	7-102-68	3.00
64.	Box, Voting, Metal, Prev. Prop. #0501	Gray	N/A	7-102-69	3.00
65.	Box, Voting, Metal, ( Prev. Prop. #0502 (Inoperable)	Gray	N/A	7-102-70	3.00
66.	Box, Voting, Metal, Prev. Prop. #0503 (Inoperable)	Gray	N/A	7-102-71	3.00
67.	Box, Voting, Metal, Prev. Prop. #0504 (Inoperable)	Gray	N/A	7-102-72	3.00
68.	Box, Voting, Metal, Prev. Prop. #0505 (Inoperable)	Gray	N/A	7~102~73	3.00
69.	Box, Voting, Metal, Prev. Prop. #0506 (Inoperable)	Gray	N/A	7–102–74 ·	3.00
70.	Box, Voting, Metal, Prev. Prop. #0507 (Inoperable)	Gray	N/A	7–102–75	3.00
71.	Box, Voting, Metal, Prev. Prop. #0508 (Inoperable)	Gray	N/A	7-102-76	3.00
72.	Box, Voting, Metal, Prev. Prop. #0509 (Inoperable)	Gray	N/A	7–102–77	3.00
73.	Box, Voting, Metal, Prev. Prop. #0510 (Inoperable)	Gray	N/A	7-102-78	3.00

Department

A PROPERTY

I request The Leflore County Board of Supervisors authorize deletion from inventory accountability the following item(s).

#### ITEMS BROKEN, DISCARDED

	ILLEMS BROKEN, DISCARDED							
	Property	Serial Number	Property Number	Value				
74.	Box. Voting, Metal, Gray Prev. Prop. #0511 (Inoperable)	N/A	7-102-79	\$ 3.00				
.75.	Box, Voting, Metal, Gray Prev. Prop. #0512 (Inoperable)	N/A	7-102-80	3.00				
	Box, Voting, Metal, Gray Prev. Prop. #0513 (Inoperable)	N/A	7–102–81	3.00				
77.	Box, Voting, Metal, Gray Prev. Prop. #0514 (Inoperable)	N/A	7-102-82	3:00 -				
78.	Box, Voting, Metal, Gray Prev. Prop. #0515 (Inoperable)	N/A	7-102-83	3.00				
79.	Box, Voting, Metal, Gray Prev. Prop. #0516 (Inoperable)	N/A	7-102-84	3.00				
80.	Box, Voting, Metal, Gray Prev. Prop. #0517 (Inoperable)	N/A	7–102–85	3.00				
81.	Box, Voting, Metal, Gray Prev. Prop. #0518 (Inoperable)	N/A	7–102–86	3.00				
82.	Box, Voting, Metal, Gray Prev. Prop. #0519 (Inoperable)	N/A	7-102-87	3.00				
83.	Box, Voting, Metal, Gray Prev. Prop. #0520 (Inoperable)	N/A	7-102-88	3.00				
84.	Box, Voting, Metal, Gray Prev. Prop. #0521 (Inoperable)	N/A	7–102–89	3.00				
85.	Box, Voting, Metal, Gray Prev. Prop. #0522 (Inoperable)	N/A -	7–102–90	3.00				

I request The Leflore County Board of Supervisors authorize deletion from inventory accountability the following item(s).

# ITEMS BROKEN, DISCARDED

	TIETS BRUKEN, DISCARDED					
	Property		Serial Number	Property Number		Value
86.	Box, Voting, Metal, Prev. Prop. #0523 (Inoperable)	Gray	N/A	. 7-102-91	\$	3.00
87.	Box, Voting, Metal, Prev. Prop. #0524 (Inoperable)	Gray :	N/A	7–102–92		3.00
88.	Box, Voting, Metal, Prev. Prop. #0525 (Inoperable)	Gray	N/A	7-102-93		3.00
89.	Box, Voting, Metal, Prev. Prop. #0526 (Inoperable)	Gray	N/A	7-102-94		3,400
90.	Box, Voting, Metal, Prev. Prop. #0527 (Inoperable)	Gray	N/A	7–102–95		3.00
91.	Box, Voting, Metal, Prev. Prop. #0528 (Inoperable)	Gray	N/A	7-102-96		3.00
92.	Box, Voting, Metal, Prev. Prop. #0529 (Inoperable)	Gray	N/A	7–102–97		3.00
93.	Box, Voting, Metal, Prev. Prop. #0530 (Inoperable)	Gray	N/A	7-102-98		3.00
94.	Box, Voting, Metal, Prev. Prop. #0531 (Inoperable)	Gray	n/A	7-102-99		3.00
95.	Box, Voting, Metal, Prev. Prop. #0532 (Inoperable)	Gray	N/A	7-102-100		3.00
96.	Box, Voting, Metal, Prev. Prop. #0533 (Inoperable)	gray	N/A	7–102–101		3.00
97.	Box, Voting, Metal, Prev. Prop. #0534 (Inoperable)	Gray	N/A .	7-102-102		3.00

Department

I request The Leflore County Board of Supervisors authorize deletion from inventory accountability the following item(s).

#### ITEMS BROKEN, DISCARDED

	ITEMS	BROKEN, DISCARDED		
	Property	Serial Number	Property Number	Value
98.	Box, Voting, Metal, Gray Prev. Prop. #0535 (Inoperable)	N/A	7-102-103	\$ 3.00
99.	Box, Voting, Metal, Gray Prev. Prop. #0536 (Inoperable)	N/A	7-102-104	3.00
100.	Box, Voting, Metal, Gray Prev. Prop. #0537 (Inoperable)	n/A	7-102-105	3.00
101.	Box, Voting, Metal, Gray Prev. Prop. #0538 (Inoperable)	N/A	7–102–106	3:00 -
102.	Box, Voting, Metal, Gray Prev. Prop. #0539 (Inoperable)	N/A	7–102–107	3.00
103.	Box, Voting, Metal, Gray Prev. Prop. #0540 (Inoperable)	N/A	7-102-108	3.00
104.	Box, Voting, Metal, Gray Prev. Prop. #0541 (Inoperable)	N/A	7-102-109	3.00
105.	Box, Voting, Metal, Gray Prev. Prop. #0542 (Inoperable)	N/A	7-102-110	3.00
106.	Box, voting, Metal, Gray Prev. Prop. #0543 (Inoperable)	N/A	7–102–111	3.00
107.	Box, Voting, Metal, Gray Prev. Prop. #0544 (Inoperable)	N/A	7-102-112	3.00
108.	Box, Voting, Metal, Gray Prev. Prop. #0545 (Inoperable)	N/A	7-102-113	3.00
109.	Box, Voting, Metal, Gray Prev. Prop. #0546 (Inoperable)	n/a -	7-102-114	3.00

Name 1 EET CUANS

Department /

The second secon

I request The Leflore County Board of Supervisors authorize deletion from inventory accountability the following item(s).

#### ITEMS BROKEN, DISCARDED

		BRUKEN, DISCARDED		
	Property	Serial Number	Property Number	Value
110.	Box, File, Metal, Black Prev. Prop. #0422 (Inoperable)	N/A	7-102-115	\$ 2.00
111.	Box, File, Metal, Black Prev. Prop. #0423 (Inoperable)	N/A .	7-102-116	2.00
	Chair, Folding, Metal, Tan Prev. Prop. #0364 (Inoperable)	N/A	7-102-208	5.00
113.	Chair, Folding, Metal, Tan Prev. Prop. #0365 (Inoperable)	N/A	7-102-209	5 <b>,</b> 00 <u>,</u>
114.	Chair, Folding, Metal, Tan Prev. Prop. #0366 (Inoperable)	N/A	7-102-210	5.00
115.	Chair, Folding, Metal, Tan Prev. Prop. #0367 (Inoperable)	N/A	7-102-211	5.00
116.	Chair, Folding, Metal, Tan Prev. Prop. #0368 (Inoperable)	N/A	7-102-212	5.00
117.	Chair, Folding, Metal, Green Prev. Prop. #0369 (Inoperable)	N/A	7-102-213	5.00
118.	Clock, GE, Black w/White Fac Prev. Prop. #0358 (Inoperable)	e N/A	7-102-218	10.00
119.	Compartment, Storage, Brown w/Brass Handles Prev. Prop. #0397	N/A	7-102-219	1.00
120.	Compartment, Storage, Brown w/Brass Handles Prev. Prop. #0398 (Inoperable)	N/A	7-102-220	1.00
121.	Compartment, Storage, Brown w/Brass Handles Prev. Prop. #0399 (Inoperable)	N/A	7-102-221	1.00

I request The Leflore County Board of Supervisors authorize deletion from inventory accountability the following item(s).

#### ITEMS BROKEN, DISCARDED

	•		DROKEN, DISCARDED	•	
	Property	; ;	Serial Number	Property Number	Value
122.	Compartment, Storage, w/Brass Handles Prev. Prop. #0400 (inoperable)	Brown	N/A	7-102-222	\$ 1.00
123.	Compartment, Storage, w/Brass Handles Prev. Prop. #0401 (Inoperable)	Brown	N/A	7–102–223	1.00
124.	Compartment, Storage, w/Brass Handles Prev. Prop. #0402 (Inoperable)	Brown	N/A	7-102-224	1.00
125.	Compartment, Storage, w/Brass Handles Prev. Prop. #0403 (Inoperable)	Brown	N/A	7-102-225	1.00
126.	Compartment, Storage, w/Brass Handles Prev. Prop. #0404 (Inoperable)	Brown	N/A	7-102-226	1.00
127.	Compartment, Storage, w/Brass Handles Prev. Prop. #0405 (Inoperable)	Brown	N/A	7-102-227	1.00
128.	Compartment, Storage, w/Brass Handles Prev. Prop. #0406 (Inoperable)	Brown	N/A	7-102-228	1.00
129.	Compartment, Storage, w/Brass Handles Prev. Prop. #0407 (Inoperable)	Brown	N/A	7-102-229	1.00
130.	Compartment, Storage, w/Brass handles Prev. Prop. #0408 (Inoperable)	Brown	N/A	7–102–230	. 1.00

Department

I request The Leflore County Board of Supervisors authorize deletion from inventory accountability the following item(s).

#### ITEMS BROKEN, DISCARDED

		KOKEN, DISCARDED		
	Property	Serial Number	Property Number	Value
131.	Compartment, Storage, Brown w/Brass Handles Prev. Prop. #0409 (Inoperable)	N/A	7-102-231	\$ 1.00
132.	Compartment, Storage, Brown w/Brass Handles Prev. Prop. #0400 (Inoperable)	N/A	7–102–232	1.00
133.	Compartment, Storage, Brown w/Brass Handles Prev. Prop. #0411 (Inoperable)	N/A	7–102–233	1.00
134.	Fan, Electric, 18 inch Prev. Prop. #1428 (Inoperable)	N/A	7–102–256	50.00
135.	Fan, Electric, 12 inch Prev. Prop. #1429 (Inoperable)	N/A	7–102–257	25.00
136.	File, Card, Card Board, Brown Prev. Prop. #0434 (Inoperable)	N/A	7–102–262	2.00
137.	File, Card, Card Board, Brown Prev. Prop. #0435 (Inoperable)	N/A	7-102-263	2.00
138.	File, Card, Card Board, Brown Prev. Prop. #0436 (Inoperable)	N/A	7-102-264	2.00
139.	File, Card, Card Board, Brown Prev. Prop. #0437 (Inoperable)	N/A	7-102-265	2.00
140.	File, Card, Card Board, Brown Prev. Prop. #0438 (Inoperable)	N/A	7–102–266	2.00
141.	Typewriter, IBM, Selectric Prev. Prop. #1549 (Inoperable)	6567235	7–102–300	600.00

Department

I request The Leflore County Board of Supervisors authorize deletion from inventory accountability the following item(s).

# ITEMS BROKEN, DISCARDED

	Property	Serial Number	Property Number	
142.	Typewriter, Underwood, Gray Prev. Prop. #0269 (Inoperable)		7-102-302	\$ 25.00
143.	Typewriter, Underwood, Gray Prev. Prop. #0336 (Inoperable)	15-7632933	7-102-303	25.00
144.	Typewriter, Underwood, Gray Prev. Prop. #0337 (Inoperable)	15-6843062	7-102-304	25.00
145.	Typewriter, Underwood Five Light Gray Prev. Prop. #0338 (Inoperable)	15-9185384	7–102–305	25, 00
146.	Typewriter, IBM, Green/Gray Prev. Prop. #0339 (Inoperable)	6509137	7-102-306	100.00

Department Date

I request The Leflore County Board of Supervisors authorize deletion from inventory accountability the following item(s).

#### ITEMS NOT FOUND BY INVENTORY

	Property	Serial Number	Property Number		Value
1.	Adding Machine, Burroughs Prev. Prop. #1457 (Not Found by Inventory 1992	1585-2298-7 2)	7–102–2	\$	250.00
2.	Chair, Secretarial on coaster Beige, Upholstery, Walnuts Prev. Prop. #0252 (Not Found by Inventory 1992		7-102-173		100.00
3.	Chair, Rocker w/wicker back/bottom Mahogany w/arms Prev. Prop. #0326 (Not Found by Inventory 1992)	N/A	7-102-201	•	10.00
4.	Heater, Electric, Arvin, Brow Prev. Prop. #0352 (Not Found by Inventory 1992)		7-102-267		10.00
5.	Locker, Medart, 2-door, Beige Metal Previous. Prop. #0293 (Not Found by Inventory 1992)	N/A	7-102-268		75.00
6.	Stool, Wood, Brown 22" x 19" x 12½ Prev. Prop. #0427 (Not Found by Inventory 1992)	N/A	7-102-283		5.00
7.	Typewriter, IBM, Electronic 6 Tan/Black Prev. Prop. #1488 (Not Found by Inventory 1992)		7-102-311		1,337.00
8.	Typewriter, IBM, Wheelwriter Beige Prev. Prop. #1568 (Not Found by Inventory 1992)	0032780	7-102-314		836.00
9.	Cannon CP 1001 Cal. (Not Found by Inventory 1992)	N/A	7-102-323		149.47
10.	Cannon CP 1001 Cal. (Not Found by Inventory 1992)	N/A	7-102-324		149.47

Circuit Clerk's DEPARTMENT

DATE

I request The Leflore County Board of Supervisors authorize deletion from inventory accountability the following item(s).

#### ITEMS BROKEN, DISCARDED

	Property	Serial Number	Property Number	Value
	Cutter, Motor Grader Mounted (Five) (SOLD)	n/A	6-300-22	\$ 2000.00
	Trailer, Taylor (Non-usable)	TA2716	6-300-159	\$ 1200.00
	Truck, Ford, White LN8000, 1980 (one) (C2283) (SOLD)	R80UVJA7534	6-300-176	\$ 20000.00
	Truck, Ford, ITon Pickup, Beige (three) (Sold Board Order 1-1		6-300-191	*
5.	Truck, Ford, Tandem As Bob Dump (Destroyed by Fire) (		6-300-223	\$ 4000.00
6.	Truck, Tractor, White Manufacture (Wrecked 11-14-91)	5PGCFG013327	6-300-224	\$ 15000.00
7.	Truck, Yellow Chev. 1984 C10 (One) (Sold Board Order 01/	1GCCC14H6EF303413	6-300-243	
8.	Radio, Mobile w/Control Panel (Two)	(Stolen 01/15/91)	7-300-249	\$ 600.00
9.	Calculator, Monroe (Stolen 12-18-90)	NO94860	7-300-259	\$ 99.00
10.	Calculator (Stolen 12-18-9 <b>6</b> )	E18301	7-300-264	\$ 47.00

Name Cal Slaught

Unit System

Department

9-23-93

SWATH CO.

177

I request The Leflore County Board of Supervisors authorize deletion from inventory accountability the following item(s).

#### ITEMS BROKEN, DISCARDED

	Property	Serial Number	Property Number	Value
1.	Cab & Frame, Truck, White 1977, Junked on 6-20-85 Replace by 1985 White "Glider Kit" with SM-1WYD (Sold)	10GFRGG848433		
2.	Pump, Water 3", Teel (Junked)	Model 3P600	6-340-17	
3.	Truck, 1972, Ford 1 Ton F100, Pickup, Yellow/White (Sold)	F10YLM82305	6-340-25	
4.	Truck, 1979, Ford CT8000 (Junked)	Q81DVFE9104	6-340-28	
5.	Impact ½" Driver (Stolen)	Model 231A	6-340-36	٠
6.	Saw, Chain, Homelite LX12 (Stolen 08/16/93)	303390089	7-340-7	\$ 75.00
7.	Walkie Talkie w/recharger (Inoperable)	794194604 19D900654G	7-340-301	\$ 348.00
8.	Heater, Kerosense (Inoperable)	N/A	7-340-11	62.97
9.	Battery Charger, NAPA (Inoperable)	236222	6-340-1	75.00
10.	Box, Tool w/General Mechanic (Inoperable)	: N/A	6-340-3	50.00
11.	Body, Collection, Front Loader, 30 yd. Pak-Mor, Body Mounted on Ford CT8000 Truck, SN-Q81DVFE9104 (Inoperable)	PL6322979543LT	6-340-7	4,500.00
12.	Torch, Cutting, Victor (Inoperable)	R-707181579822	6-340-20	100.00
13.	Camper Shell (Inoperable)	N/A	6-340-44	75.00

Sanitation Department

I request The Leflore County Board of Supervisors authorize deletion from inventory accountability the following item(s).

### ITEMS BROKEN, DISCARDED

403121611F

Property

Terminal, Wyse 60 w/ASCII Keyboard

Serial Number 01319802976

Property Number 7-101-215 7-101-216

Value 495.00

(Kai

Date

Having found and determined that the foregoing listings were prepared by the various departments as indicated and submitted to the inventory clerk as required by law and inadvertently not presented for recordation on the minutes after approval by the Board and should now be deleted, it is hereby ordered that the foregoing be and they hereby are accepted by the Board for deletion and be it further ordered that the inventory clerk be and she hereby is authorized to note said deletions from the official records of her office and be it further ordered that said records be submitted to the State Auditor of Public Accounts where other inventory records of this county are maintained.

So ordered on this the 1st day of August, 1994.

MINUTE BOOK 139 PAGE
LEFLORE COUNTY, MISSISSIPPI

#### REGULAR BOARD MEETING

**279**6

A RESOLUTION OF THE BOARD OF SUPERVISORS approving the "Policies, Procedures and Guidelines" of HOME Project No. M92-SG-28-Ø128 for Leflore County, Mississippi.

WHEREAS, Leflore County was funded a 1992 HOME project by the Mississippi Department of Economic and Community Development (MDECD) for new construction of rental units, project number M92-SG-28-Ø128; and

WHEREAS, certain policies, procedures and guidelines governing the program have been submitted to and accepted by MDECD.

NOW, THEREFORE BE IT RESOLVED, that the Leflore County Board of Supervisors hereby approve and adopt the attached "Policies, Procedures and Guidelines" of HOME Project No. M92-SG-28-0128.

PASSED AND APPROVED THIS THE DAY OF AUGUST, 1994.

William J. Stewart

President

Leflore Co.

Board of Supervisors

Willis B. Brumfield
Clerk of the Board

Upon a motion by Supervisor Hooper and duly seconded by Supervisor (101/2), a vote on the foregoing resolution was taken with the following results: 5 Yes, Nays.

ś

# POLICIES, PROCEDURES AND GUIDELINES HOME PROJECT NO. M92-SG-28-Ø128 LEFLORE COUNTY, MISSISSIPPI

#### I. GENERAL

On January 29, 1993, the Leflore County Board of Supervisors was awarded a HOME Investment Partnership Program Grant (HOME) of \$438,000.00 by the Department of Economic and Community Development (DECD). The grant award requires that these funds be used in a new rental housing construction program which involves the construction of 12 three bedroom one bath duplex apartments for low and very low incomed families.

T.R. Gregory, Jr., d/b/a OMNI Investment Co., Greenwood, MS 38930, herein called the "owner", will develop, own, administer and manage the apartments. Leflore County, Mississippi herein called the "grantee" will be responsible for administrative and financial management of the program. A contract between the owner and grantee, executed on May 17, 1993, will insure all compliances required by the 1992 HOME program for a period of thirty (30) consecutive years.

#### II. TARGET AREA

The designated target area for units to be built under the HOME program shall be an area located between the western corporate limits of the City of Itta Bena, MS and U.S. Highway 82 West. The HOME project will be called "Leflore Villas".

#### III. CONSTRUCTION QUALITY AND WORKMANSHIP

The Owner will construct the apartment complex according to housing standards set out in the Southern Code Building Code Congress, Inc., which have been adopted by Leflore County, MS.

#### IV. PROGRAM ACTIVITIES

- A. Home Investment Partnership Program
  - 1. All units designated as "handicapped

Page No. 2

accessible" will meet the handicapped accessibility guidelines set out by the 1992 HOME program. All twelve (12) units will comply with the Model Energy Code requirements set out by DECD.

- In addition to the new construction, there will be ample off street parking, sidewalks, landscaping and a "Tot Lot".
- The real estate will be owned by T.R. Gregory, Jr. d/b/a OMNI Investment Co.
- 4. T.R. Gregory, Jr. d/b/a OMNI Investment Co. will be responsible for matching the \$500,000 HOME funds with a minimum of \$150,000 private funds (cash or in-kind services). The HOME funds will be a grant to the owner with a period of affordability of thirty (30) years.
- 5. MINORITY AND WOMEN-OWNED BUSINESSES PARTICIPATION

In accordance with federal policy requirements pertaining to the promotion of Minority Business Enterprises (MBE) and Women Business Enterprises (WBE) as set forth in Public Law 95-507. Executive Order 12432; and the Mississippi Minority Business Enterprise Act of 1988. The Leflore County Board of Supervisors will take the following actions during the implementation of the HOME Grant:

- (a) Contact at least two (2) minority/women-owned businesses by certified mail and allow them the opportunity of contracting on any third-party professional service required under the HOME program that is not being undertaken by the owner.
- (b) Contract with the owner to:
  - Maintain records to document the extent of MBE/WBE contracting and subcontracting and submit to DECD

Page No. 3

subcontracting and submit to DECD the Semi-Annual MBE Reports in a timely manner.

- 2. Develop local MBE/WBE Directory.
- (c) Has already adopted a resolution establishing local goals for MBE/WBE participation, which are as follows: 12.5 percent MBE and 7.5 percent WBE.
- 6. During the course of the work, monthly progress inspections shall be conducted by a qualified building inspector. Interim payments equivalent to 90 percent of the contract shall be authorized. Payments shall be requested by letter from the contractor with 15-20 days turnaround time for payment. Final payment shall be drawn following final acceptance.
- 7. Upon final acceptance, the units will be occupied by tenants with incomes as follows: 20% of the units with incomes that are at or below 50% of median; 70% of the units with incomes that are at or below 60% or less of median; and 10% of the units with incomes that are at or below 80% of median.
- After initial occupancy, a monthly maintenance and repair program will be put into effect by the owner.
- 9. An annual audit will be conducted.
- 10. Incomes of tenants will be recertified by the owner for eligibility purposes and rent calculations on an annual basis. The managing agent will conduct a personal interview and explain the effect of the recertification to each tenant for compliance with low and very low income standards.
- 11. Since this project is for new construction on a site that is now vacant, there will be no displacement and/or relocation of anyone.

1. 67 64

Page No. 4

- 12. Tenant Participation Plan
  The owner will adhere to the Pair Lease and
  Grievance procedure approved by the State
  and will, prior to rent-up, provide a plan
  and follow a program of tenant participation
  in management decisions.
  - (a) Lease. The lease between a tenant and the owner will be for not less than one year, unless by mutual agreement between the tenant and the owner.
  - (b) Prohibited lease terms. The lease shall NOT contain any of the following provisions:
    - (1) Agreement to be sued. Agreement by the tenant to be sued, to admit guilt, or to a judgment in favor of the owner in a lawsuit brought in connection with the lease;
    - (2) Treatment of Property. Agreement by the tenant that the owner may take, hold or sell personal property of household members without notice to the tenant and a court decision on the rights of the parties. This prohibition, however, does not apply to an agreement by the tenant concerning disposition of personal property out of the unit. The owner may dispose of this personal property in accordance with state law;
    - (3) Excusing the owner from responsibility. Agreement by the tenant not to hold the owner or the owner's agent legally responsible for any action or failure to act, whether intentional or negligent;
    - (4) Waiver of notice. Agreement of the tenant that the owner may institute a lawsuit without notice to the tenant;
    - (5) Waiver of legal proceedings. Agreement by the tenant that the owner

Page No. 5

may evict the tenant or household members without instituting a civil court proceeding in which the defendant has the opportunity to present a defense, or before a court decision on the rights of the parties;

- (6) Waiver of jury trial. Agreement by the tenant to waive any right to a trial by jury;
- (7) Waiver of right to appeal court decision. Agreement by the tenant to waive the tenant's right to appeal, or to otherwise challenge in court, "a court decision in connection with the lease; and
- (8) Tenant chargeable with cost of legal actions regardless of outcome. Agreement by the tenant to pay attorney's fees or other legal costs even if the tenant wins in a court proceeding by the owner against the tenant. The tenant, however, may be obligated to pay costs if the tenant loses.
- (c) Termination of tenancy. The owner may not terminate the tenancy or refuse to renew the lease of a tenant except for serious or repeated violation of the terms and conditions of the lease; for violation of applicable federal, state, or local law, or for other good cause. Any termination or refusal to renew must be preceded by not less than 30 days by the owner's service upon the tenant of a written notice specifying the grounds for the action.
- (d) Maintenance and replacement. The owner will maintain the premises in compliance with all applicable housing quality standards and local code requirements
- (e) Tenant selection. The owner will adopt

Page No. 6

#### criteria that:

 Are consistent with the purpose of providing housing for very low income and low income families.

· , ź .

- (2) Are reasonably related to program eligibility and the applicants' ability to perform the obligations of the lease,
- (3) Give reasonable consideration to the housing needs of families whose incomes fall in the 50%-80% of median for Leflore County, MS. Income limits for initial rent-up shall be those set out in the March 22, 1993 issuance by HUD under by Section 3 (b) (2) of the Housing Act of 1937, as amended and with Title VIII of the Cranston-Gonzalez National Affordable Housing Act of 1990.
- (4) Provide for:
   (i) The selection of tenants from a written waiting list in the chronological order of their application, insofar as is practicable; and (ii) The prompt written notification to any rejected applicant of the grounds for any rejection.

5797 ORDER RECEIVING NOTICE OF INTENTION
OF THE BOARD OF SUPERVISORS OF LEFLORE
COUNTY TO RECEIVE BIDS FOR THE RENOVATION
OF THE MUNICIPAL BUILDING LOCATED IN
SCHLATER, MISSISSIPPI

NOTICE OF INTENTION OF THE LEFLORE COUNTY BOARD OF SUPERVISORS TO RECEIVE BIDS

The Leflore County Board of Supervisors, Greenwood, Mississippi, requests your firm bid for the renovation of the Municipal Building located in Schlater, Mississippi.

Sealed bids will be received by the Leflore County Board of Supervisors in the Board Room of the Leflore County Courthouse located in Greenwood, Mississippi until 4:00 P.M., Tuesday, September 6, 1994, at which time they will be publicly opened and read. The Owner reserves the right to waive any informalities and to accept or reject any of all bids.

Bids will be on a lump sum basis and include all general work and site work. Bids shall be based on the material brands and performance standards specified.

Bid documents will be available at the office of Bowman and Bowman, Ltd. - 608 Tallahatchie Street - Greenwood, Mississippi 38930. A deposit of \$50.00 will be required, made payable to the Architect. This deposit shall be refunded upon the return of each complete set in good condition within 10 days after the bids have been opened.

All prime bidders must be licensed in the State of Mississippi.

Bidder shall carefully examine the site to determine the actual conditions of the work to be performed. Submission of a bid shall constitute acceptance by the bidder of existing site conditions as a part of the requirements for this work.

Bid security shall be a certified check or bid bond issued by a surety licensed to do business in the State of Mississippi. Bid bond or check shall be made payable to the Owner in the amount of five percent (5%) of the bid amount. The successful bidder's security will be retained for a period of thirty (30) days or until a contract has been executed and payment and performance bonds have been signed and delivered. The Owner reserves the right to retain the security of the next low bidder until a contract has been executed or until thirty (30) days after the bid opening. All other bid security will be returned upon demand.

"The Standard Form of Agreement Between Owner and Contractor where the Basis of Payment is a Stipulated Sum," AIA Document A101, latest edition, will be the form used as a contract for this work.

A performance bond in the amount of 100% of the contract sum will be required. Performance/Labor Material A311, latest edition, will be the form used as a Performance Bond for this work.

Given by order of the Board of Supervisors on the 1st day of August,

BECKY M. KWONG, PURCHASING AGENT LEFLORE COUNTY, GREENWOOD, MS AUGUST 4 & 11, 1994

3798 ORDER RECEIVING AND ACCEPTING RESIGNATION OF L. W. WILLIAMS, LEFLORE COUNTY UNIT SYSTEM

5 4 1 1 gray

P.O. Box 132 Schlater, MS 38952 July 27, 1994

To Leflore County Unit System

I, L. W. Williams, regretfully submit this as my letter of resignation effective August 8, 1994. I've really enjoyed the many years I've worked with my supervisor and co-workers of the Leflore County Unit System. It has been a great experience. I would like to thank the Leflore County Unit System for giving me the opportunity to work for our community. I will sincerely miss being employed with the Leflore County Unit System, and would like to wish you the best of luck in the coming years. Once again, thanks for the marvelous opportunity.

Sincerely yours,

L. W. Williams

L. W. Williams

579 ORDER RECEIVING PROOF OF PUBLICATION OF LEGAL NOTICE OF FINAL SETTLEMENT OF CONTRACT, IN RE: FEDERAL AID PROJECT NO. RSG-0042(10)B

PROOF OF PUBLICATION	STATE OF MISSISSIPPI. CITY OF GREENWOOD.
LEGAL NOTICE OF PUBLICATION OF FINAL SETTLEMENT OF CONTRACT.  Notice is hereby given that the contract between the Board of Supervisors of Leftere Coun- ty, Mississippi, on the one part, and Traffic Control Products, inc. on the other part, dated the 17th day of September, 1993, for the construction of Federal Aid Project No. RSG-00-42(10)B being a section of "A" thru "Z" & "AA" thru "HI" Road in Leftere County, Mississippi, has been tully and completely performed and final settlement thereunder has been made.  This notice is given under Section 31-5-53, Mississippi Code of 1972; in pursuance of the authority conferred upon me by order of the Board of Super- visors of Leftere County, in Minute Book 139, Page Dated this 25 day of July, 1994.  /AWIIIIB B. Brumfield Clerk of the Board of Supervisors Leftore County, Mississippi Leftore County, Mississippi	Before me. Pan Downing, a Notary Public, of said County, personally appeared to SH Heroert Clerk of the Greenwood Commonwealth, a newspaper published in Leftore County, who, on oath, stated that the notice attached hereto was published in said newspaper for times, beginning 28 July 1994, and ending 28 July 1994, in the following issues, to-wit: Vol. Sho. 178 Dated 19 Vol. No. Dated 19 Vol. No. Dated 19 Vol. No. Dated 19 Vol. No. Dated 19 Printer's Fee Clerk's Fee  Clerk's Fee Sworn to and subscribed before me, this to the county of the county

(連續) 经分别证据

4 Sec. 1

S. S. S. S.

189

SSOO ORDER RECEIVING GREENWOOD LEFLORE AIRPORT REPORT FOR THE MONTH OF

GREENWOOD-LEFLORE AIRPORT BOARD MEETING JULY 18, 1994

#### BOARD OF SUPERVISORS AND CITY COUNCIL

#### IN RE: ITEMS OF BUSINESS DISCUSSED AT THIS MEETING

1. Mr. Allen presented his proposal for the 1994-95 airport budget before the board for their approval. There was nothing outstanding to report for this fiscal year. Mr. Bowie made the suggestion to make a separate revenue account to show what part of the land rental income was being used for aircraft apron parking. A motion to approve the 1994-95 airport budget was made by W. Granville Jordan, Jr. and a second to the motion by W. M. Whittington, III. A vote was taken by a show of hands with the following results; All members present voted YEA.

The 1994-95 Airport Budget approved by the Airport Board:

TOTAL REVENUE: (\$302,094.)
TOTAL SALARIES: \$172,291.
TOTAL FRINGE BENEFITS: \$38,713.
TOTAL SUPPLIES: \$14,750.
TOTAL OTHER SERVICES & CHARGES: \$66,360.
TOTAL CAPITAL OUTLAY: \$9,980.
TOTAL EXPENSE: (\$302,094.)

- 2. Mr. Allen reported that Willis Engineering was in the process of developing the specifications to paint the water tank at the airport.
- 3. Under misc. business Mr. Allen brought up the subject of possibly numbering the airport buildings. He presented a draft of a proposed locator sign which might be placed at the entrance to the airport, indicating who and where each building is located. After some discussion the board members requested Mr. Allen to compile more information on the subject.

GREENWOOD-LEFLORE AIRPORT BOARD MEETING JULY 18, 1994

4. Also under misc. business, Mr Allen brought up the matter of putting another board member on the signature card at the bank in addition to himself. This needs to be done in the event the airport manager is unavailable to sign airport checks. A motion was made by David Branham to approve the chairman of the board and the vice-chairman to sign checks for this purpose. A second to the motion was made by W. Granville Jordan, Jr. A vote was taken by a show of hands with the following results; All members present voted YEA.

| ,   |           |  | T T   |  |  | 1   
  | 3  |  |  |  | |
   |  | 1  | # 2  | B # S  |  |  
  |  |  |  |  |  
   |  |  |  |   |  | <u> </u>  
  |  | N   |  |  | 8 8 9 9 9 9 9 9 9 9 9 9 9 9 9 9 9 9 9 9 |  |  
   |   |  |                |  |  |   |   
  |   |   |   |   |  
   |   |  |
|---|-----------|--|---|--|--
--	--	--	--
--	--	--	---
--	--	--	--
--	--	--	---
--	--	---	--
--	---	--	----------------
---	--	---	---
---	---	--	---
		Reve	$\prod$
  | l  |  |  |  |  
   |  |  |  | ١  | 11   | 111  
  |  | 4  | 7     7  |  | | |
   |  |  |  |   |  |   
  | 1  |   | <u> </u>   |  |   |  |  
   |   |  |                |  | ;;;;;;;;;;;;;;;;;;;;;;;;;;;;;;;;;;;;;; |   |   
  |   |   |   | '   | 344 EEG 1017 SET 1017 | 394 SAL<br>398 RET<br>101A<br>399 RET<br>101A | 399 RET  
   |
|   |           | NUE  | JERAL ATO GRAN  | INTY APPROPR   | 1 6 600011   | 100000000000000000000000000000000000000   
  | THE STATE OF THE S | בייייייייייייייייייייייייייייייייייייי   | O KENTALS  | CESSIONS   | NO NOTESTA   | CECLAMENDS  
  | UKANCE PKUL  | C 1 X 1 C 1 ) 1 - F 4  | THE PLACE  | 1  | State and   | L REVENUE  
   | ATHEO SEVEN  | TINED SEVEN  | THEO SEVENUES  | THEO SEVEN   | THEO SEVEN  
  | THEO SEVEN<br>TREVENUES  | TIMED SEVENUES   | IL REVENUES   | THEO SEVEN   | THEO SEVEN   | THEO SEASY   
   | IL REVENUES   | THEO SEVENUES  | TINEO PEVENUES   | TINEO PEVENUES                          | THEO SEVEN   | THEO SEASA   | THEO PEVENUES   
   | TINEO PEVENUES   | TINEO PEVENUES | THEO PEPEN<br>THEO PEPEN   | THEO PEVENUES                          | TINEO PEVENUES  | THEO PEPEN<br>L REVENUES   | TINEO PEVENUES   
  | TINEO PEVENUES  | THEO SEVENUES   | THEO SEVENUES   | THEO SEVENUES  | THEO REVENUES                                 | THEO PEVENUES   
  |
|   | Ģ.        |  | ANT   | TATION   | UKANIS   | 100   
  |  | 5  |  |  | רטבנ   
   | KEVEMUES   | STAR   | 2  | PACKET I   |  |  
  |  | UES  | dE2  | ues  | de S   
   | ues  | de3  | ues  | UE\$  | des  | ue \$   
  | des  | des   | ap   | ues  | ues                                     | nes  | des  
   | des   | ues  | ues            | des  | ues                                    | ue \$   | des   
  | ues   | ue \$   | ue \$   | ues.  | ue \$  
   | ue s  | de \$  |
| PREV                                      | TEAS.     | The state of the state of  | - Chilestana  | 631  |  | 143   
  |  | 277  | 116  |  | 90   
   | (2   |  |  |  |  | 1022   
  |  |  |  |  | | |
   |  |  |  |   |  |   
  |  |   |  |  |   |  |  
   |   |  |                |  |  |   |   
  |   |   |   |   |  
   |   |  |
| HONTH                                     | 2150 01   | ASSESSED OF  | 1 1 1 1 1 1 1 1 1 1 1 1 1 1 1 1 1 1 1   | . 1  |  | 301.77  
  | 40.01  | 210.00-  | 68-97-   |  | -01.001  
   | 578-35-  |  |  |  | ١  | l  
  |  |  |  |  | | |
   |  |  |  |   |  |   
  |  |   |  |  |   |  |  
   |   |  |                |  |  |   |   
  |   |   |   |   |  
   |   |  |
| MANAMA                                    | ביים ביים | 100  |   | 108569-00  | 2  | 000000  
  | 1000   | 1.00.4274c   | 30131-00   | 1. N. 1.   | 900000   
   | 1885-00  |  | The Confidence   |  | 1  | 00.0144.00   
  | 1,77   |  |  |  | | |
   |  |  |  |   |  |   
  |  |   |  |  |   |  |  
   |   |  |                |  |  |   |   
  |   |   |   |   |  
   |   |  |
| E-WEXPENDED                               | Bubget    | THE PERSON NAMED IN  |   | 142898-32  |  | 1001001   
  | 04.104   | One and Trees  | 1037-77  | 着学生  | - 1  
   | 9300.03  |  | A STATE OF THE PARTY OF THE PAR |  |  | Teranian.   |   
  |  |  |  |  |  
   |  |  |   |  |  |   
  |   |  |  |   |  |  |  
  |  |                |  |  |   |  |   
   |   |   |   |  |   |  
   |
| 1 19                                      |           |  |   |  |  | 10001   
  |  | 270760   | 3900.0   | 2000   | 2985   
   | 139.4  |  |  |  |  | |
  |  |  |  |  |  
   |  | •  |  |   | •  |   
  |  |   |  |  |   |  |  
   |   |  |                |  |  |   |   
  |   |   |   |   |  
   |   |  |
| 71  | F         |  |   | •  |  |   
  |  | -  | , T  |  | 1  
   | ď  |  |  |  |  | |
  |  |  |  |  |  
   |  |  |  |   |  |   
  |  |   |  |  |   |  |  
   |   |  |                |  |  |   |   
  |   |   |   |   |  
   |   |  |
| UNENCUMBERED                              | 무         |  |   | 26428-18   | t  |   
  |  | 70400  | 4943-41- 20 BUDGET EX  |  | 333531   
   | 2141.623   |  |  |  |  | İ  
  | 160  | 160  | 150  | 1 1 2  |  
   |  |  |  |   |  |   
  |  |   |  |  |   |  | 1  
   | 1600  | 1906   | 1608           | 1608   | 91608-68                               |   | | | | | | | | | | | | | | | | | | | | | | | | | | | | | | | | | | | | | | | | | | | |
  |   |   |   |   |  
   |   |  |
| では、これには、これには、これには、これには、これには、これには、これには、これに | CORRENT   | AND THE CONTRACT OF THE CONTRA | ANNAPASSA CARACTER STATE TO THE STATE CHARLES CHARLED CHARLES CONTROL CHARLES | CURRENT COUNTY CANADATE CONTROL CONTRO | CONNENT STATES OF STATE AT TO GRANT STATES OF ST | CULL COULT CENERIL TO GENETAL TO COULT CENERIL CONTRACTOR CONTRACTOR CONTRACTOR CONTRACTOR CONTRACTOR CONTRACTOR CONTRACTOR COULT CENERIL COULT COULT CENERIL COULT CENERI | REVENUE COUNTY ARABITO DESTRUCTION CORANT COUNTY ARABITO COUNTY ARABITO COUNTY ARABITO COUNTY ARABITO COUNTY ARABITO COUNTY ARABITORY COUNTY COUNTY ARABITORY C | REVENUE  TEAS. TO DATE  TEAS. TO DATE  TO GRANT  TO COUNTY ORANTS  TO GRANTS  TO COUNTY ORANTS   CONTRACTOR   CON | CONTINUES   CONT | CONTROL   CONT | CONTINUES   CONT | CONCESSIONS   POSCELLENGED   CORNERS   CONCESSIONS   CON | CHARLES   COUNTY GRANTS   CO   | CONTENSION OF PURE   CONTENSION OF STATE   CONTENSION OF STATE | REVENUE  240 REVENUE  240 PEDERAL ATO GRANT  250 STATE ATO GRANT  260 COUNTY APPROPRIATION  270 COUNTY APPROPRIATION  270 INTEREST EXECUTES  270 INTEREST EXECUTES  341 EVILLING RENTALS  342 CONCESSIONS  345 CONCESSIONS  345 CONCESSIONS  346 CONTISSION ON PUEL  350 PESCELLANGEOUS SEVENUES  350 EXECUTEFAR  360 ELECTRICITY-FAR  361 SALE OF FIXED PROPERTY  364 SALE OF FIXED PROPERTY  365 INSURANCE PROPERTY  366 STATE OF FIXED PROPERTY | CONCESSIONS   CONCESSIONS | CHARLESTON ON PUEL   STEEL   STEEL | CONTROL   CONT | REVENUE  240 REVENUE  240 PEDERAL ATO GRANT  250 STATE ATO GRANT  250 ST | REVENUE  240 PEDERAL ATO GRANT  250 STITE ATO GRANT  270 CHUNTY APPROPRIATION  270 PEDERAL ATO GRANT  270 CHUNTY APPROPRIATION  270 FURITH ATO GRANT  270 CHUNTY APPROPRIATION  270 FURITH APPROPRIATION  270 FURITH APPROPRIATION  270 FURITH CHANTS  270 FURITH CHANTS  270 FURITH CHANTS  270 FURITH CHANTS  271 CHUNTY CHANTS  271 CHUNTY CHANTS  271 CHUNTY CHANTS  272 CHUNTY CHANTS  273 CHUNTY CHANTS  274 CHUNTY CHANTS  275 CHUNTY CHANTS  276 FURITH CHANTS  277 CHUNTY CHANTS  278 CHANTS  278 CHANTS  278 FURITH CHANTS  278 FURI | REVENUE  240 REVENUE  240 STATE ATO GRANT  250 STATE ATO GRANT  250 CHART ATO GRANT  250 CHART ATO GRANT  275 CHART ATO GRANT  276 CHART APPRUPATATION  277 CHART APPRUPATATION  278 CHART APPRUPATATION  279 CHART APPRUPATATION  270 CHART APPRUPATATION  270 CHART APPRUPATATION  271 CHART APPRUPATATION  271 CHART APPRUPATATION  272 CHARD RENTALS  273 CHARD RENTALS  274 CHARD RENTALS  275 CHARD RENTALS  276 CHARD RENTALS  277 CHARD RENTALS  278 CHARD | REVENUE  240 REVENUE  240 REVENUE  240 REVENUE  240 REVENUE  250 STATE ATO GRAWI  250 STATE ATO GRAWI  250 CHUNTY APPROPRIATION  271 CHY & COUNTY APPROPRIATION  272 CHUNTY APPROPRIATION  273 CHUNTY APPROPRIATION  274 CHUNTY APPROPRIATION  275 CHUNTY APPROPRIATION  276 CHUNTY APPROPRIATION  277 CHUNTY APPROPRIATION  278 CHUNTY APPROPRIATION  279 CHURTH STORY  270 REVENUE  270 REVENUE  270 CHURTH STORY  271 CHO GRAWI  271 CHUNTY APPROPRIATION  272 CHUNTY APPROPRIATION  273 TAND REVINUE  274 CHUNTY APPROPRIATION  275 CHURTH STORY  276 CHUNTY APPROPRIATION  277 CHUNTY APPROPRIATION  278 CHURTH STORY  279 CHURTH STORY  270 REVENUE  271 CHURTH STORY  272 CHURTH STORY  272 CHURTH STORY  273 CHURTH STORY  274 CHURTH STORY  275 CHURTH STORY  275 CHURTH STORY  275 CHURTH STORY  277 CHU | REVENUE REVENUE TO GRANT TO GR | REVENUE  240 REVENUE  240 FEDERAL ATO GRANT  250 STATE ATO GRANT  260 CITY COUNTY APPROPRIATIO  270 CUNTY APPROPRIATIO  271 CUNTY APPROPRIATIO  371 COUNTY APPROPRIATIO  372 COUNTY APPROPRIATIO  373 COUNTY APPROPRIATIO  374 COUNTY APPROPRIATIO  375 COUNTY APPROPRIATIO  376 COUNTY APPROPRIATIO  377 COUNTY APPROPRIATIO  378 COUNTY APPROPRIATIO  378 COUNTY APPROPRIATIO  379 COUNTY APPROPRIATIO  370 COUNTY APPROPRIATIO  370 COUNTY APPROPRIATIO  371 COUNTY APPROPRIATIO  371 COUNTY APPROPRIATIO  371 COUNTY APPROPRIATIO  372 COUNTY APPROPRIATIO  374 COUNTY APPROPRIATIO  375 COUNTY APPROPRIATIO  376 COUNTY APPROPRIATIO  377 COUNTY APPROPRIATIO  378 COUNTY APPROPRIATIO  370 COUNTY APPROPRIATIO  371 COUNTY APPROPRIATIO  371 COUNTY APPROPRIATIO  371 COUNTY APPROPRIATIO  372 COUNTY APPROPRIATIO  373 COUNTY APPROPRIATIO  374 COUNTY APPROPRIATIO  375 COUNTY APPROPRIATIO  376 COUNTY APPROPRIATIO  377 COUNTY APPROPRIATIO  378 COUNTY APPROPRIATIO  370 COUNTY APPROPRIATIO  37 | REVENUE REVENUE 10-2017 COUNTY APPRIPRIATION 100-2017-3-10-300-2018-3-10-10-10-10-10-10-10-10-10-10-10-10-10- | REPUNUE ATO GRANT ANNAUGRANT ANNAUGRANT ENCHRENT CORRENT DIDGET ENCHRESSES AND TABLE DIDGET AND TABLE DI | Revenue  240 Februar ato Grant  250 SINTE ATO GRANT  270 CHUNTY APPROPRIATION  271 CHUNTY APPROPRIATION  272 LIVE COUNTY CHANTS  273 SINTEREST EARTHORS  274 CHUNTRY APPROPRIATION  275 CHUNTY APPROPRIATION  276 CHUNTY APPROPRIATION  277 CHUNTRY APPROPRIATION  278 CHUNTRY APPROPRIATION  279 CHUNTRY APPROPRIATION  270 SINTEREST EARTHORS  270 FERRITALS  271 COUNTY FARINGES  271 COUNTY APPROPRIATION  272 CHUNTRY APPROPRIATION  273 COUNTY APPROPRIATION  274 COUNTY APPROPRIATION  275 COUNTY APPROPRIATION  276 COUNTY APPROPRIATION  277 COUNTY APPROPRIATION  278 COUNTY APPROPRIATION  279 COUNTY APPROPRIATION  279 COUNTY APPROPRIATION  270 COUN | Revenue Court of Grant Court Charts Property Pro | Revenue  240 PEURIAL ATO GRAVI  250 STATE ATO GRAVI  270 CIUNT'A PROUPERATION  271 CIUNT'A PROUPERATION  271 CIUNT'A PROUPERATION  272 CIUNT'A PROUPERATION  273 CIUNT'A PROUPERATION  274 CIUNT'A PROUPERATION  275 CIUNT'A PROUPERATION  276 CIUNT'A PROUPERATION  277 CIUNT'A PROUPERATION  278 CIUNT'A PROUPERATION  279 CIUNT'A PROUPERATION  270 CIUNT'A PROUPERATION  270 CIUNT'A PROUPERATION  271 CIUNT'A PROUPERATION  270 CIUNT'A PROUPERATION  271 CIUNT'A PROUPERATION  272 CIUNT'A PROUPERATION  273 CIUNT'A PROUPERATION  274 CIUNT'A PROUPERATION  275 CIUNT'A PROUPERATION  276 CIUNT'A PROUPERATION  277 CIUNT'A PROUPERATION  277 CIUNT'A PROUPERATION  278 CIUNT'A PROUPERATION  278 CIUNT'A PROUPERATION  279 PROUPERATION  270 CIUNT'A PROUPERATION  270 CIUNT'A PROUPERATION  271 CIUNT'A PROUPERATION  271 CIUNT'A PROUPERATION  271 CIUNT'A PROUPERATION  271 CIUNT'A PROUPERATION  272 CIUNT'A PROUPERATION  273 CIUNT'A PROUPERATION  274 CIUNT'A PROUPERATION  275 CIUNT'A PROUPERATION  276 CIUNT'A PROUPERATION  277 CIUNT'A PROUPERATION  277 CIUNT'A PROUPERATION  278 CIUNT'A PROUPERATION  278 CIUNT'A PROUPERATION  279 CIUNT'A PROUPERATION  270 CIUNT'A PROUPERATION | CONTRIBUTE   COUNTRIBUTE   COUNTRIBUTE   COUNTRIBUTE | ### CHARLES COUNTY PARTIES TO GRAVE    240   FRUENIE ATO GRAVE | ### REVENUE TO GRANT                    | CHARLES   COUNTY APPROPRIATE   COUNTY APPROPRIATE | ### CONTROL STATE OF THE CONTR | 100   100 | CHARGE   CONTROL   CONTR |                | CHARGE   CONTROL   CONTR | 18   18   18   18   18   18   18   18  | 1982   1980 | 1980/19   1980 | 240   STATE   10 CANT   240   STATE   10 CANT   240   STATE   10 CANT   240   STATE   240   STATE | The country   The country | 240   REVENUE   240   CANAL   240   CANAL | 240   REPUBLIC   240 | 1992      | 240   STATE   TO GRANT                        | Control   Cont |

AIRPORT- SALARIES O AIRPORT-MANAGE O AIRPORT-MANAGE O AIR FRAFIC CO O SECRETARY O LABBRES TOTAL SALARIES TOTAL SALARIES TOTAL SECURITY NORMAL FRINGE BE FORTAL SECURITY OFFICE SUPPLIES OFFICE CLUBRICA JANTITORIAL SUPPLIES OTHER SERV 6 CH LEGAL 6 PRUPES TRAVEL SAPENSE	ARRORS					2000年であり、			
ALRORIT	ARRORT			4		A TOTAL PROPERTY.			
ALRECT	AIRDREST					S. D. S.			
ALREAGE   ALRE	ARRORS								
SALARIES	AIRPORT								
AIRBORT	AIRPORT					A PARTY OF THE PAR		INTERFUND TRANSFERS	360-645
ALARTES	AIRPORT		1.0000.00		100000-00-	-00-00-u		MAINT-WATER TOWER	
SALARIES	AIRBORT	*	1357-19	23-04	1390.23-	1500-00-	109.77	MAINT-TOKER	129-045
AIRPORT	ARRORT	·	898-36	136-80	1035715	1500.00-	45.45.64	MAINT-MADIO EUGIPMENT	1
AIRONAT	AIRPORT	1	2000-00		-000.005	2000-00-		MAINT-RUNWAYS	-
ALRENG    ALRENd    ALRE			;	925-72	908-30-	-000 -00-	1.	WAINT-EQUIPMENT	-
AIRDRY		-	<u>:</u> -	754.49	2980:31=	5000-00-	12	MAINT-BUILDINGS	
ARRORT	AIRDRES	, 44 0000E1 EAC	2170		6403.45-	00-00-00-00-		ELECTRICITY	1
AIRORET   PREV - 100410   PR	AIRPORT	- ca minger exca	OF CRITICAL TO		2857 .00	# 11000 00-		TUSORANCE-GEN CIAS	_
AIRPORT	AIRDORT		3895-00	-	3895-00-	-00-000-00		THISUKS NCE BUILDINGS	560-626
AIRPORT   COMPENS   COMPEN	AIRPORT		1013600	14.04		900	. 13	INSURANCE-AUTOMOBILE	560-625-
AIRPORT	AIRPORT	İ			1190 135			TRAVEL SAPPRAF	560-015
AIRPORT  AIR	PREVAIUUS-LEFLUNE AIRUNK		10.77.00	347.68	7400.45	3200-00-	299.34	TOLEPHONE	560-605
AIRPORT   CONTROLLER   CONTROLL	REPARTORIAL FRANCES					/g::	780-00	LEGAL & PROPESSIONAL	1
AIRPORT	PRICE   PRIC						100	THER SERV C CHARGES	
AIRPORT	PREVAINDED_LEFTURE AIRPURI   PREVAINTH		5807-49	1101862	-02.4868	-00.0C14T		CIME SCHIEFES	
AIRPORT  AIR	PREV   PREV		06.964		170.00	2100000	j.	71001466	L
AIRPORT	PREV	1			300		ľ		Į.
AIRPORT	PREVAMBUS-LEFTURE AIRPURI   PREV - MONTH   PREVAMBURE   JUNE NEW PENDED   CURPENT   UNSKCUMSERED		650.39	00.00	713.34-	A COLOUR TOWN	100001	מטוראי בנטחו כ טטררבי	560-585
AIRPORT	PREVAMUUS-LEFLURE AIRFURI	ì	150 50 06 96 h T		100000	100.00	11000	TOTAL POST OF THE STATE OF THE	
AIRPORT   AIRPOR	PRENTURE ALREADY   PREV   MATH   MA	1	300.00		-00.000	00000		OTO SETTING THOO TEST	
AIRPORT	PREVAIUS   PREV - 1041   STANNOL   SUGEL   S		600-54	218412	-66.96601	-00.0001.	٠.	CENT CATAC SOFFICION	
AIRPORT TANAGER TEASTIC CONTROLLER TANAGER TOTAL FRINGE BENEFITS T	PRÉTAMBUS-LEFLURE ALMBURI   PRÉTA - 1004TH   MARMUNAL   UNE VARIDE   CURRENT   UNENCUMSEREU		21715	62.062	2021-32-	1000000-	01.20	- פרר מ רפיילוראאיים	1000
AIRPORT	PREMARKED   PRÉV -MONTH   DESTRUCTION   PRÉV -MONTH   PR		C111.98	-66-1291	1510-01-	3500-00-		SULL STEKTLANI	C T C = 0.0 C
AIRPORT	### PREVIOUS	- 1	113.10	1.90	115.00	150.00-		PUSTAGE	200-201
AIRPORT   SALARIES   23246-00   244669-00   11023-00   2905-75   1270-744    **********************************	AIRPORT		441.19	271.38	115.51	-00-00ZI	54-184	OFFICE SUPPLIES	200-200
AIRPORT  AIR	OPEENMUND-LEFTURE AIRPURT						4	SUPPLIES	
AIRPORT   MANAGER   MANAGE	CHRENNUMB-LEFTURE AIRPURI   PREV 10NTH   WARNING   CURPENT   UNENCUMSERFU					A CONTRACTOR OF THE PARTY OF TH	Ŀ		
AIRPORT MANAGER 23245-00 11023-00 2995-75 15724-41- 430 AIRPORT MANAGER 23245-00 2795-30 12571-32 15724-41- 430 AIRPORT MANAGER 475-00 2795-00 2795-20 11171-92 1572-54-90 1256-11 270-54-90 12575-00 2795-75 15724-41- 430 AIR TRAFFIC CONTROLLER 475-00 2795-20 2705-30 125717-53 12717-54-90 1256-11 270-54-90 12575-00 12575-00 125717-33 125717-54-90 12575-00 12575-00 125717-33 125717-54-90 12575-00 12	CREENWILLD-LEFT UNE AIRPURT		46296-89	26725-58-	73022-47-	# 01848-00-	-	FOT-PERSONAL SERVICES	
AIRPORT   MANAGER   MANAGE	COMMENSION   COMPENSION   COM	•	3816-06	82*4125	9030-34-	## B 1863 - UU-	ان	וטואר רעזאפר מבאברדום	
AIRPORT   SALARIES   23245-00   24469-00   2405-75   2577-31   257	OPEENMUND-LEFTURE AIRPURT		22-0691	1769473	266.0662	7000-00-	-	הטארויאל פ לורב ואט	
AIRPORT	OPERATORI	7	3881.00		3887-90		1 00 1 00	ONEMPLOTMENT COMPENSAT	144.
AIRPORT AIRPORT TANNOCK TOTALER TOTALER TOTALER TOTALER TOTAL SALARIES TOTAL SALA	OFFICIAL SECURITY   OFFICE		Y 0.11.0.77	56.242	61.56	3130-00-	1	HONNING OF CONTINUES FOR	- P - P P P
AIRPORT AIRPORT 23245-00 11623-00 2995-75 1171-92 1171-92 1285-14 2995-00 2992-13 2171-30 2992-31 2992	PREV HONTH   PREV HONTH   WARNINGEL   UNEXPENDED   CURPENT   UNEXPENDED   CURPENT   UNEXPENDED   CURPENT   UNEXPENDED   CURPENT   UNEXPENDED   CURPENT   UNEXPENDED   CURPENT		0.000	62.4091	-04.2144	00-6462			100
PRÉV -104TH		Ī	1:0176	1097607	1410.02	#17100.00		DOTAL STREET	100
AIRPORT AIRPORT TANAGER 2376-00 11623-00 2191-33 11171-92 415 AIR FACT CONTROLLER 47808-71 27972-19 27972-19 27972-19 27972-19 27972-19 27972-11 27	######################################							**************************************	١.
PRÉV HONTH   MANHUAL   UNEMPÉNDED   CURPENT   UNEMPÉNDED	### ARRORT   PREV MONTH   WARNOULL UNEXPENDED   CURPENT UNEXPENDED   CUR					4.46		ERTNOE BENEFITS	
PREV -10NTH	### ARPORT   PRTV 10NTH   WARNING   CURPENT UNSN    ###################################		0.00424	06.11617	-61.074669	-009482-00-		C-31 03137460	
PRÉV -10NTH	### OPEENMUND-LEFTURE AIRPURI    PREV -100TH		15719.4	5387633	22105.95-	-00-8668h	- 1	LABURERS	
PRÉV HONTH MANNAL UNE VENUDED CURPENT UNS NIER NEUDEN CURPENT UNS NIER NIER NIER NIER NIER NIER NIER NIER	######################################		1320-64	1945-40	2367:04-	War 5813-00-	-1	SECRETARY	06-090
AIRPORT MANAGER 23246-00 11623-00-2905-75	AIRPORT MANAGER 23296-00 23466-00 11623-00 2905-75		10724-41	711111	27896.23-	75705-00-	- 1	AIR IRAFFIC CONTROLLER	2417
PREV -104TH ANNUAL UNEXPENDED CURPENT TEAS TU-DATE TO ATRPORT TEAS TU-DATE TO ATRPORT TABLE TAB	OPEENWOOD-LEFLURE AIRPURI  PRÉV HONTH  TEAS_IV_DAIE  AIRPORT	Ĭ	2.1119	2405-75	1102300-	24869-00-	00.042.02	ALTOUR MANAGER	717
PREV -104TH AMMUNI UNEXPENDED CURRENT TEAS IN DATE 19 AMMUNI UNEXPENDED CURRENT AIRPORT	OPEENWOOD-LESLURE AIRPORT  PREV MONTH TEABLIL DATE DUDGET ENCUBERSED  AIRPORT  AIRPORT					i.			l
PREV HONTH TO ANAMANI UNEXPENDED CURPENT TEAS. ILLUDATE THE MUDGET SUGGET.	OREENAGUS-LESLURE AIRPURI  PREV HONTH AIRPUNGEI - UNEXPENSED CURPENT - SUUGEI - ENCUBERSED - SUUGEI - ENCUBERSED - SUUGEI - SUUGE						1.6	AIRFURI	
PREV HONTH BURNEY PROBED CURPENT - C	OREENAUUD-LEFELURE AIRPURI  PREV 10411 WARNUNI UNEKVENDED CURDENI TEABLIU-DAIE HUNGEI HUNGEI ENGUDBERED					1000	,	IBAGGI	
PRITY HONTH ANNUAL UNEXPENDED CURPENT	GREENWOOD-LEFLURE AIRPURI  PREV MONTH ARMUNIC - ONEXPENDED CURPENT	•	THE DUTY THE	ENCHREEEE	- Hadriget		YEAS-IU-DAIE		
	GREENWOOD-LEFLURE AIRPURI	)	···UNENCUMBEREI	CUKP ENT:	UNEXPENDED		HENDE ASK		
	GREENWOOD-LEFTURE AIRPURI		****						1

ā				
, .	199		A SECURITY OF THE PARTY OF THE	
-			6,777,6	
5				
				2.5
		The second of th	The state of the s	
)		the second of the second of		
•		日のから、 このとのは		2. 10 1 1 1 1 1 1 1 1 1 1 1 1 1 1 1 1 1 1
				のは、大きなない。
•		State Section 1	W-	1、1、1、1、1、1、1、1、1、1、1、1、1、1、1、1、1、1、1、
ö				
4				では、一般の一般の一般の一般の一般の一般の一般の一般の一般の一般の一般の一般の一般の一
				こことが、 ここのでは、これでは、これでは、これでは、これでは、これでは、これでは、これでは、これ
_1				では、一般の一般の一般の一般の一般の一般の一般の一般の一般の一般の一般の一般の一般の一
_				
_ E				では、これでは、これでは、これでは、これでは、これでは、これでは、これでは、これ
				このでは、これには、これには、これには、これには、これには、これには、これには、これに
				では、これには、これには、これには、これには、これには、これには、これには、これに
. *				rac.
¥				
<u> </u>				
2 .				ない。これは、これでは、これでは、これでは、これでは、これでは、これでは、これでは、こ
				The state of the s
3		A STATE OF THE STA	A TO THE STATE OF	
×			1	
)		THE PARTY OF THE P		
<u>v</u> (	25616.81	21655-20		TOTAL SURPLUS/OPPICIT
-	Been the minister of the second second second		3.5. A. S.	3
4 7		の の の の の の の の の の の の の の の の の の の	N. 10 100 100 100 100 100 100 100 100 100	TOTAL EXPENSES
	Access to the contract of the		A service the service of the Co.	
		\$90 CO 1994 A TO 1994 A		ENDING FUND BALANCE
- 2				
-	77287-49-	111454-51- 34167-02	309978#00-	TOTAL PAPPAGE STOCKERS
ä	3266-19	3266-19	-00-08612	TOTAL CAPITAL OUTLAY
6	C358-53 00 BUBGET EXCEEDED		12000-00	
	494.04	994.04-	4000-00	MACHINERY & EQUIPMENT
0	C3901-70) •• BUDGET EXCEEDED	3901 - 70	5980-00	560-110 BUILDINGS 9881-70
-				CAPITAL OHTLAY EVOIDER などのは、一般の対象を表現を表現を表現を表現を表現を
T	28449.30	33309-03-4859-73	71400+00-	TOT OTHER SERV & CHGS
=	331.92		3200:00	TAXES-CARROLL COUNTY
Ξ	456,5}	459,392,68	500.00	
•			300-00	DUES C SUBSCRIPTIONS
i	1947-35		2000000	SOUTH THE STATE OF THE SHEET SHEET STATE OF THE STATE OF
	547-41-	647.41	4000.00	UCATING
	-	1	-T35GHB	TEAR_IO_DATE
	UNENCUMBERED		ANNUAL	HINDH A384
,				750 GREENWOOD-LETLURE AIRPURI
_			AS UF 7/21/94	
4	PAGE 1		ENADUD	,
				<b>3</b>

ORDER RECEIVING LEFLORE COUNTY RESTITUTION CENTER REPORT FOR THE MONTH OF JULY 1994 5801

# Mississippi Department of Corrections

Division of Continunity Services

Greenwood/Leffore Chilnly Restitution Center P. U. Box 1346 Greenwood, Mississippi 38930 (601) 453-5134

DATE: JULY 27, 1994

Raymond "Tip" bumpkin TO:

LEFLORE COUNTY RESTITUTION CENTER GEORGE D. STANSBERRY, DIRECTOR FROM:

Monthly Report RE:

Enclosed is a copy of the monthly report for JULY 1994 along with a cumlative report for our first 184operation.

If you need additional information, please advise.

ballas Brown
Willis Brumfield
Judge Eugene Bogen
Judge Gray Evans
Judge Howard Q. Davis
File

#### AREA SUPERVISOR'S FORM

# JULY 27, 1994

۸.	POPU	LATION DATA		
	1.	Resident population at beginning of month		48
	2.	Number received	11	
	3.	Number completed program	9	
	4.	Number revoked	7	
	5.	Number absconded	3	
	6.	Number transferred	. 0	
	7.	Other exits .	0	<b>*</b> .
	8.	Resident population at end of month	,	40
	9.	Average daily resident population	45	
	10.	Number of Inmate camp support	6	
B.	PINA	NCIAL DATA		
	1.	Number of hours of community service work	`	
	2.	Number of hours of paid employment	9945.2	
	3.	Gross earnings	•	\$47,788.00
	4.	Taxes and FICA	\$5212.98	
	5.	Other deductions	\$ 0	
	6.	Net earnings	•	\$42575.02
	7.	Miscellaneous income		\$ 0
	8.	Net Income		42575.02
	9.	Restitution paid	\$13,507.00	•
	10.	Fines and Court costs	\$14,703.02	
	11.	Family support	<u>\$ 0</u>	•
	12.	Holding accounts	\$ 4545.00	
	13.	Personal allowances	\$ 3555.00	
	14.	Room and board	\$ 6265.00	
	15.	Total disbursements		\$42575.02
	16.	Medical bills paid by residents	\$ 1268.75	

IT IS ORDERED THAT THE BOARD DO NOW RECESS UNTIL MONDAY, AUGUST 8, 1994.

PRESIDENT Pleuart

MONDAY, AUGUST 8, 1994, AT 4:00 P.M., BOARD MET PURSUANT TO RECESS. ALL MEMBERS PRESENT. THE AGENDA FOR SAID MEETING TO-WIT:

PHILLIP B. WOLFE, Diet. GREENWOOD, MS

ROBERT E. MOORE, Diet. 2

WILLIAM J. STEWART, Dist. 3, President

ALIX H. SANDERS, Dist. 4

IAMES M. HOOPER, JR., Dist. 5, Vice-Presiden SIDON, MS

### **BOARD OF SUPERVISORS**

LEFLORE COUNTY

POST OFFICE BOX 1468

GREENWOOD, MISSISSIPPI 38935-1468

TELEPHONE (601) 455-3904 FAX (601) 455-7965 WILLIS B. BRUMFIELD, Clork

JAMES W. BURGOON, JR., Attorney

FREDRICK B. CLARK, Special Coursel
GREENWOOD, MS

REGULAR MEETINGS

LEFLORE COUNTY BOARD OF SUPERVISORS A G E N D A AUGUST 8, 1994

4:00 P.M.

Bid opening for the renovation of the Vocational Rehabilitation Office located at the corner of Commerce Street and the Highway 82 By-Pass in Greenwood, Mississippi.

4:15 P.M.

Request to transfer one (1) 1986 Elcamino Truck, blue, SS# 3GCCW80H8G5914046, property # 6-300-250 from the Unit System inventory to the Building Inspector inventory.

4:20 P.M.

A Second

Approval of Official Bond for Patricia Didlake as assistant receiving clerk for the Department of Human Services.

71.

ORDER RECEIVING BIDS FOR RENOVATION OF THE VOCATIONAL REHABILITATION OFFICE AND TAKING SAID BIDS UNDER ADVISEMENT

BE IT REMEMBERED that this Board of Supervisors has heretofore published its Notice of Intention to receive bids on this the 8th day of August, 1994 for the renovation of the Vocational Rehabilitation Office, said publication having been made in the Greenwood Commonwealth, a local newspaper with general circulation in the area, said publication having been made in the manner and form as required by law and as evidenced by the Proof of Publication made a part of this order.

On motion made by Supervisor Wolfe, duly seconded by Supervisor Hooper, an unanimously approved by the Board, it is hereby ordered that all bids received be taken under advisement for tabulation and recommendation of Bowman and Bowman, Ltd., Architects. So ordered on this the 8th day of August, 1994.

#### PROOF OF PUBLICATION

NOTICE OF INTENTION OF THE LEFLORE COUNTY BOARD OF SUPERVISORS TO RECEIVE BIDS

The Lettore County Board of Supervisors, Greenwood, Missispip, requests your firm bid for the renovation of the Vocational. Rehabilitation, Office aborated at the comer, of Comerco Street and the Highway 82. By Pass and

Sealed bids will be received by the Leflore County Board of Supervisors in the Board Room of the Leflore County Counthouse located in Greenwood, Mississippl until 4:00 P.M. Wonday, August 8, 1994, at which time they will be publicly opened and read. The Owner ceserves the right to walve any informalities and to accept or reject any of all bids. August 8 Bids will be on a lump sumbasis and include all general

dards specified.

Bid documents will be available at the office of Bowman and Bowman, Ltd.—608 Tallahatchie Street.— Greenwood.

Mississippi 38930. A deposit of \$50.00 will be required, made payable to the Architect. This deposit shall be refuned upon the return of each complet: see in good condition within 10 days after the bids have been

All prime bidders must be licensed in the State of Mississippi.

Bidder shall carefully examine the site to determine the actual conditions of the work to be performed. Submission of a bid shall-constitute acceptance by the bidder of existing site conditions as a part of the requirements for this work.

Bid security shall be a certified check or bid bond issued by a surely licensed to do business in the State of Mississippl. Bid bond or check shall be made payable to the Owner in the amount of live percent (5%) of the bid amount. The successful bidder's security will be retained for a period of thirty (30) days or until a contract has been executed and payment and performance bonds have been signed and delivered. The Owner reserves the right to retain the security of the next low bidder until a contract has been executed or until thirty (30) days after the bid opening. All other bid security will be returned upon demand.

"The Standard Form of Agreement Between Owner and Contractor where the Basis of Payment is a Stipulated Sum." AIA Document A101, latest edition, will be the form used as a

A performance bond in the amount of 100% of the contract sum will be required Performance/Labor Material A311, latest edition, will be the form used as a Performance Bond for this work.

Given by order of the Board of Supervisors on the 27th day of June, 1994.

> A/Barbara A Young BARBARA A YOUNG, PURCHASING AGENT LEFLORE COUNTY, GREENWOOD, MS

	STATE OF MISSISSIPPI.
1	CITY OF GREENWOOD, LEFLORE COUNTY
	Before me, Pam Downing, a Notary Public,
	V : 1 1 1 - 1 1
	of said County, personally appeared that the Description of Clerk of the Greenwood Commonwealth, a newspaper published in Leflore County, who, on oath, stated that the notice attached hereto was
	published in said newspaper for times, beginning
į	6 July 1994, and ending 13 July
	1999, in the following issues, to-wit:
	Vol. 98 No. 159 Dated 6 July 1999
	Vol. 98 No. 165 Dated 13 July 1999
	VolNo19
	VolNo Dated19
	VolNo19
	VolNo Dated19
ļ	Printer's Fee \$ Clerk's Fee
	Kusti Herbert Clerk
	Sworn to and subscribed before me, this the touch day of
	day of
	THEY EVANS
	SIRCUIT CLERK
1	Dia MANG A Delma Note Public

ORDER APPROVING TRANSFER OF VEHICLE 5103 FROM UNIT SYSTEM INVENTORY
TO BUILDING INSPECTOR INVENTORY

> THERE NEXT CAME ON FOR CONSIDERATION the matter of receiving a request from Eugene Walker, Road Manager for approval of transfer of vehicle from Unit System Inventory to Building Inspector Inventory. Said request to-wit:

The following item(s) heretofore on the inventory of <u>Unit System</u>
Department were within fiscal year 1993-1994 transferred to the department as indicated to wit:

**Property** 

Serial Number

Property Number

Value

Truck, Elcamino, 1986 Blue Chem. (One)

3GCCW80H8G5914046

6-300-250

\$ 7,650.00

(Transferred from Unit System to Building Inspector)

I herewith request The Board of Supervisors authorize the final transfer of the above and entry of the forgoing transferred item(s) to the department receiving same as herein above indicated.

Having considered the foregoing, on motion made by Supervisor Wolfe, duly seconded by Supervisor Moore, and unanimously approved by the Board, it is hereby ordered that the request for transfer of vehicle be and it hereby is approved. So ordered on this the 8th day of August, 1994.

ORDER APPROVING THE COLLATERAL SECURITY AGREEMENT FOR MISSISSIPPI PUBLIC FUNDS DEPOSITS AND THE AMENDMENT THERETO AND THE CUSTODIAL AGREEMENT FOR HOLDING COLLATERAL SECURING MISSISSIPPI PUBLIC FUNDS AND THE AMENDMENT THERETO AND AUTHORIZING THE CHANCERY CLERK OF LEFLORE COUNTY TO EXECUTE SAID AGREEMENTS ON BEHALF OF LEFLORE COUNTY

There next came on for consideration the matter of receiving the Custodial Agreement for Holding Collateral Securing Mississippi Funds and the Collateral Security Agreement for Mississippi Public Funds Deposits. The foregoing named agreements having been prepared by the State Audit Department for the State of Mississippi for execution by Leflore County and its depositories in order to comply with the requirements of FIRREA.

Upon close examination of said documents, it is apparent that, as presently prepared, Leflore County would have no control over substitute collateral. The Chancery Clerk directed the Boards' attention to a letter he had received from the Nashville Branch, Federal Reserve Bank of Atlanta, Nashville, Tennessee, dated June 24, 1994, which appeared to be written for the purpose of informing all public bodies transacting securities business with the Sixth Federal Reserve District that the pledgee (Leflore County) should have control over custody accounts and must approve all substitute collateral pledged. The letter referred to here appears later as an exhibit to this order.

Having considered the foregoing and having been informed by the Clerk that an amendment to the agreement limiting the entire document in the area of substitute collateral to the provisions of the Nashville Branch, Federal Reserve Bank of Atlanta, Nashville, Tennessee, letter dated June 24, 1994 and signed by Margaret Thomas, Assistant Vice President, Securities Product Manager, is advisable, the Board next proceeded and approved both the Collateral Security Agreement and the Custodial Agreement with the amendment proposed by the Clerk added to each document to-wit:

# Nashville Branch Federal Reserve Bank of Atlanta Nashville. Tennessee 37203-4407

MARGARET THOMAS ASSISTANT VICE PRESIDENT SECURITIES PRODUCT MANAGER

June 24, 1994

## TO: ALL PUBLIC BODIES TRANSACTING SECURITIES BUSINESS WITH THE SIXTH FEDERAL RESERVE DISTRICT

In March 1994, you were notified that the Federal Reserve System had developed standard operating procedures for the Bookentry Safekeeping and Transfer Service. The most significant change associated with these procedures effective July 1, 1994 is that the pledgee must approve all substitute collateral pledged to custody accounts. This change will not affect the deposit of securities to these accounts but will directly affect the substitutions and withdrawals. Therefore, it will be the responsibility of the financial institution who has pledged securities to your account to communicate to you the matching instructions that the Reserve Bank will require for completing the transaction. If matching withdrawal instructions are not received from the pledgee, the transaction will not be completed and the security will remain pledged to your account. The purpose of this change is to give you, the pledgee, more control over your account.

With the July 1 effective date approaching, we wanted to remind you of your new responsibility to provide the Federal Reserve with approval instructions to release or substitute collateral pledged to your account when necessary. In order to process a collateral release or substitution, it is necessary to follow specific instruction and verification procedures. This can be accomplished by the following:

- Submit an original letter of instructions signed by an authorized individual (an individual listed
  on your pledgee signature authorization agreement on file with the Federal Reserve) to the
  Federal Reserve Bank, Nashville Branch for subsequent signature verification.
- Telephone request to the Federal Reserve Bank, Nashville Branch from an authorized individual with subsequent callback to a second authorized individual at your organization.
- Submit a fax request signed by an authorized individual to the Federal Reserve Bank, Nashville Branch with subsequent callback to a second authorized individual at your organization.

It is important for you to communicate with your depository institution and notify the Federal Reserve in a timely manner concerning collateral transactions, maturing pledged securities, etc. Please be assured that we are committed to providing superior quality to our customers. If you have any questions concerning these changes, please contact Trev Brown at (615) 251-7222, Rick Gross at (615) 251-7220, or Pat Dyer at (615) 251-7150. Thank you for your assistance.

Sincerely,

Margaret Thomas

### **COLLATERAL SECURITY AGREEMENT**

### FOR MISSISSIPPI PUBLIC FUNDS DEPOSITS

THIS	COLLATERAL	SECURITY	AGREEMENT	is mad	de and	entered into
on this	day by and betwe	en theLe	flore County	Chancery C	lerk	_, hereinafter
called	"Depositor", and	Trust	mark National	Bank	<del></del>	, a
	· · · · · · · · · · · · · · · · · · ·	banking	association,	organize	d under	the laws of
	<u> </u>	, and	authorized by	law to do	banking b	usiness in the
state o	of Mississippi, he	reinafter calle	d "Bank".			

### **RECITALS**

Through action of its governing Board, Depositor has designated Bank as a depository for funds of the Depositor. During the term of this Collateral Security Agreement, the Depositor will, through appropriate action of its governing Board, designate the officer, or officers, who singly or jointly will be authorized to represent and act on behalf of the Depositor in any and all matters of every kind arising under the Collateral Security Agreement. Bank's Customer Service, Depositor or other pertinent Agreement, is incorporated herein for all purposes; however, to the extent that any provisions therein conflict with any provisions herein, this Collateral Security Agreement will control.

Funds on deposit with Bank to the credit of the Depositor are required to be secured by Collateral as provided for by the laws and statutes of the State of Mississippi. Under the terms of this Agreement, as hereinafter described, Bank shall grant to Depositor a security interest in certain Collateral. The parties shall name and designate a statutory third party custodian (hereinafter called the "Custodian,") which will hold the Collateral in a joint custody account for the benefit of the Depositor. Depositor shall have entered into or shall in the future enter into a separate Custodial Agreement with such Custodian, which is incorporated herein by reference.

Page 1 of 5

The same of the sa

THEREFORE, in consideration of the foregoing and for other good and valuable considerations, the receipt and sufficiency of which are hereby acknowledged, it is agreed as follows:

- I. Bank hereby pledges to Depositor, and grants to Depositor a security interest in, those assets (hereinafter called the "Collateral" or "substitute Collateral") owned by Bank and held by Custodian for the benefit of Depositor, in accordance with the terms of this Collateral Security Agreement, to secure the deposits held by Bank for Depositor. Depositor shall at all times have a first priority perfected security interest in the Collateral held by Custodian for the benefit of Depositor, and Bank shall not incumber the Collateral to defeat Depositor's position nor hinder Depositor's ability to collect upon the Collateral under this Agreement.
- II. The total of the market value of the Collateral securing such deposits will be in such an amount to comply with the applicable statutes of the State of Mississippi.
- III. Bank has heretofore, or will hereafter, deliver to Custodian Collateral of the kind and character permitted by said statutes of sufficient amount and market value to provide adequate Collateral for the funds of Depositor deposited with Bank as required by said statutes. Said Collateral, or substitute Collateral as hereinafter provided for, shall be kept and retained by Custodian in trust so long as the depository relationship between Depositor and Bank shall exist hereunder, and thereafter so long as deposits made by Depositor with Bank, or any portion thereof, shall have been properly paid out by Bank to Depositor or on its order. Custodian shall not release any such Collateral without the written permission of Depositor, except as authorized under this Agreement.
- IV. Bank shall cause Custodian to accept said Collateral and hold the same in trust for the purposes herein stated.
- V. Should Bank fail at any time to pay and satisfy, when due, any check, draft, warrant, or voucher lawfully drawn against any deposit of Depositor, or in case Bank becomes insolvent or in any manner breaches its contract with Depositor, Depositor may give written demand for cure or reparation of such failure, insolvency or breach to Bank, and Bank shall within five business days from receipt of such notice cure such failure, insolvency or breach. In the event Bank shall fail to cure such failure, insolvency or breach within five business days of receiving said written notice, it shall be the duty of Custodian, upon written demand of Depositor announcing the default of Bank under this Agreement, to surrender the above-described Collateral to the Depositor. Depositor may sell or cause to be sold all or part of such Collateral and out of the proceeds thereof pay Depositor all damages and losses sustained by it, together with all reasonable expenses of any and every kind incurred by it on account of such failure, insolvency or breach, or sale, accounting to Bank for the remainder, if any, of said proceeds or Collateral remaining unsold. Bank shall remain liable for any deficiency after sale and reasonable expenses.

Page 2 of 5

A CONTRACTOR OF THE PARTY OF TH

- VI. Any sale of such Collateral, or part thereof, made by Depositor hereunder may be made either at public or private sale; provided, however, it shall give Bank ten days written notice of the time and place where such sale shall take place, and such sale shall be to the highest bidder for cash. Depositor and Bank shall have the right to bid at such sale.
- VII. If at any time the aggregate market value of such Collateral so deposited with Custodian is less than the total sum required under said statutes, Bank shall within one business day deposit with Custodian such additional Collateral as may be necessary to cause the market value of such Collateral to equal the total amount of required Collateral. Bank shall make reasonable efforts to monitor the amount of deposits of Depositor, but it shall be the duty of Depositor to notify Bank of any significant increases in deposits. Bank shall monitor the market value of the Collateral at least monthly.
- VIII. If Bank shall desire to sell or otherwise dispose of any one or more of said securities (Collateral) so deposited with Custodian, Bank may substitute for any one or more of such securities other securities of the same market value and character authorized herein. Such right of substitution shall remain in full force and may be exercised by Bank at any time and as often as it may desire; provided, however, that the aggregate market value of all Collateral pledged at any time shall be at least equal to the amount of Collateral required hereunder. With the tender of substitute Collateral to Custodian, Bank hereby warrants that the substitute Collateral will be of the same or greater market value as the Collateral released and of the kind and character permitted under the statutes. With respect to Collateral released under this paragraph, the security interest in such Collateral shall terminate upon proper and sufficient substitution.
- IX. Bank shall be entitled to any and all income, interest, dividend or periodic payments of principal plus prepayments of principal on securities held by Custodian, and Custodian may dispose of such income as directed by Bank without approval of Depositor, provided that Depositor has not notified Custodian that Bank is in default under this Agreement.
- X. Bank shall, or Bank shall cause Custodian to, promptly forward to Depositor copies of safekeeping or trust receipts covering all such Collateral held by Custodian for the benefit of Depositor, including substitute Collateral as provided for herein, and such receipts, or copies thereof, shall be deemed part of this Agreement. However, when the State Treasurer is the Depositor, Custodian shall send such receipts directly to the Treasurer's office. Bank shall, or Bank shall cause Custodian to, remit statements of account of the Collateral to Depositor or its auditors at least semi-annually.
- XI. Securities (Collateral) delivered to Custodian in contemplation of or subsequent to execution of this Agreement, may be acceptable and effective as security for the purposes of this Agreement with or without specific mention by resolution of the

Page 3 of 5

.....

appropriate governing committee or board of Bank or the governing body of Depositor.

XII. If at any time the Collateral in the hands of Custodian shall have a market value in excess of that required by said statutes, Depositor shall within one business day upon demand by Bank, authorize Custodian to release a specified amount of such excess of Collateral, and Custodian shall deliver this specified amount of Collateral (or specified securities) to Bank, taking its receipt therefor, and Custodian shall have no further liability for Collateral so redelivered to Bank under this paragraph, and the security interest provided for hereunder shall terminate with respect to such released collateral.

XIII. Either Depositor or Bank shall have the right to terminate this Agreement by advance written notice to the other of its election to do so, and this Agreement shall be null and void from and after the expiration of sixty days after the receipt of such notice, or when, upon notice of termination, all deposits of Depositor have been paid out by Bank. Upon such proper termination of this Agreement, the security interest provided for herein shall terminate, and Depositor shall immediately give Custodian written notice of such termination, whereupon Custodian shall re-deliver the Collateral to Bank.

XIV. When the depository relationship of Depositor and Bank shall have ceased to exist, and when Bank shall have properly paid out all deposits of Depositor, it shall be the duty of Depositor to immediately give Custodian written notice to that effect; whereupon Custodian shall redeliver to Bank all Collateral then in its possession belonging to Bank, taking its receipt therefor. Upon such notice that all deposits have been properly paid out, the security interest provided for herein shall terminate. However, unless a notice of termination (as described in paragraph XIII, above) shall have been previously delivered, this Agreement shall be reinstated when a depository relationship shall be reinstated between Depositor and Bank.

XV. This Agreement shall be governed by the laws of the State of Mississippi. Any modifications to this Agreement, or change in Custodian, shall be agreed to and in writing signed by Depositor and Bank. This Agreement is continuing and binding upon Bank and its successors and assigns, and shall inure to the benefit of Depositor and its successors and assigns.

XVI. Bank shall not utilize a Custodian for the purpose of holding Collateral for the benefit of a public funds Depositor if such Bank and Custodian are owned by a single bank holding company.

XVII. This Agreement may be executed in one or more counterparts, each of which shall be deemed an original.

XVIII. A copy of the resolution of the appropriate governing committee or board of Bank authorizing execution of this Agreement is attached hereto.

Page 4 of 5

<u>م</u>

XIX. As used in this Agreement, the term "business day" shall mean a day in which the Federal Reserve Bank shall be open for the transaction of business.

EXECUTED ON THIS THE \_\_\_ DAY OF \_\_\_ , 19 \_\_\_ , by the undersigned duly authorized officer of Bank.

FOR BANK:

Title:

EXECUTED ON THIS THE \_\_\_ 11 DAY OF \_\_\_ August \_\_\_ , 19 \_\_ 94 \_\_ , by the undersigned duly authorized officer of Depositor.

FOR DEPOSITOR:

Title: Leflore County Chancery Clerk

The foregoing document, regardless of words, statements or phrases to the contrary has been executed pursuant to, limited to, and for the purpose of compliance with the Nashville Branch, Federal Reserve Bank of Atlanta, Nashville, Tennessee letter To: All Public Bodies Transacting Securities Business with the Sixth Federal Reserve District dated June 24, 1994 signed by Margaret Thomas, Assistant Vice President, Securities Product Manager.

Willis B. Brumfield
Leflore County Changery Clerk

Page 5 of 5

### **CUSTODIAL AGREEMENT**

# FOR HOLDING COLLATERAL SECURING MISSISSIPPI PUBLIC FUNDS

ı	HIS CUS	IODIAL	AGKEEN	VENI	is made	and	enterea	INTO	on	tnis	day	ρλ	and
betw	een the _	Leflo	re County	Chan	cery Cle	rk	, here	inaft	er ca	illed	"Dep	osit	or,"
and _	Federal	Reserve	Bank of	Atlan	ta, h	erein	after call	ed "C	Custo	odiar	ı."		

### RECITALS

Under the applicable statutes of the State of Mississippi, Depositor shall choose one or more depositories for its funds (hereinafter called "public funds"), and the depository (hereinafter called "Bank") shall secure and collateralize such public funds as outlined by said statutes. The securities placed with Custodian by Bank to secure public funds shall hereinafter be referred to as "Collateral." Custodian shall accept Collateral pledged by Bank to secure such public funds and shall not release any of such Collateral except as outlined in this Custodial Agreement. Depositor shall have entered into or shall in the future enter into a separate Collateral Security Agreement with each Bank, under which Bank shall grant a security interest in the Collateral to Depositor. Such Collateral Security Agreement shall govern the duties and rights between the Depositor and the Bank named therein, and is incorporated herein by reference. This Custodial Agreement shall govern the duties of Custodian to Depositor with respect to the Collateral delivered to Custodian by Bank for the benefit of Depositor under any Collateral Security Agreement to which Depositor is a party with a Bank, whether one or more, unless another agreement specifically overrides.

THEREFORE, FOR MUTUAL CONSIDERATIONS, Depositor and Custodian agree as follows:

- A) Depositor shall authorize Bank to deposit Collateral or substitute Collateral ("Collateral") with Custodian to be held for the benefit of Depositor.
- B) Custodian shall accept assets and securities pledged by Bank for the benefit of Depositor and shall not release such securities except as outlined herein.

Page 1 of 3

Share & total

- C) Custodian shall advise Depositor or Bank of the receipt of the Collateral or substitute Collateral and deliver any safekeeping or trust receipts representing the Collateral or substitute Collateral to Depositor or Bank. However, when the State Treasurer is the Depositor, Custodian shall send such receipts directly to the Treasurer's office.
- D) Custodian shall have no responsibility to determine whether or not the market value or amount of the Collateral is sufficient under said statutes, nor whether the Collateral is "eligible collateral" under said statutes.
  - E) Custodian shall permit Bank to substitute Collateral as often as it may wish.
- F) Except in the case of proper substitution, Custodian shall not permit Bank to withdraw Collateral without the written permission of Depositor.
- G) Bank is entitled to all income, interest, dividend or periodic payments of principal plus prepayments of principal created by the Collateral, and Custodian shall deliver same to Bank as Bank directs, provided that Depositor has not notified Custodian in writing that Bank is in default under the Collateral Security Agreement, in which case Custodian shall hold such income, interest, dividend or periodic payment of principal plus prepayments of principal subject to further notice of the beneficiary Depositor.
- H) Upon written notification by Depositor of default of Bank pursuant to the Collateral Security Agreement, Custodian shall deliver all Collateral (and income, interest, dividend or periodic payment of principal plus prepayments of principal on the Collateral not previously withdrawn by Bank) to Depositor, which shall relieve Custodian of any further responsibility for said Collateral or further responsibility to Bank. Custodian shall be entitled to rely on such notice of default and shall not have any duty to verify the accuracy of such notice of default.
- (or entries) bepositor or its auditors shall have the right to examine the Collateral (or entries) held by Custodian for its benefit at any time during regular business hours of Custodian.
- J) Custodian shall adequately safekeep the Collateral so as not to permit its destruction or loss, and shall not otherwise incumber the Collateral to the detriment of Depositor. Custodian shall segregate on the books of Custodian the Collateral held for Bank and shall hold the Collateral separate from Custodian's securities.
- K) Custodian shall not act as Custodian for Collateral pledged by a Bank for the benefit of a public funds Depositor if such Custodian and Bank are owned by a single bank holding company.
- L) Any modifications to this Custodial Agreement shall be agreed to and in writing signed by the Depositor and Custodian.

Page 2 of 3

Jak Barry

209

The foregoing document, regardless of words, statements or phrases to the contrary has been executed pursuant to, limited to, and for the purpose of compliance with the Nashville Branch, Federal Reserve Bank of Atlanta, Nashville, Tennessee letter To: All Public Bodies Transacting Securities Business with the Sixth Federal Reserve District dated June 24, 1994 signed by Margaret Thomas, Assistant Vice President, Securities Product Manager.

Willis B. Brumfield
Leflore County Chancery Clerk

ab religion

Page 3 of 3

Having further considered the matter, the Board found it advisable that the letter from Nashville Branch, Federal Reserve Bank of Atlanta, Nashville, Tennessee dated June 24, 1994 be made a part of both documents as an exhibit thereto. Having now read and approved the Collateral Security Agreement and the Custodial Agreement as amended and the attached exhibit letter heretofore referred to, on motion made and duly seconded and unanimously approved, it is hereby ordered that the Collateral Security Agreement and the amendment thereto and the Custodial Agreement and the amendment thereto, be, and they hereby are approved, and be it further ordered that Willis B. Brumfield, Chancery Clerk be, and he hereby is authorized to execute both documents on behalf of Leflore County, the depository.

So ordered this the 8th day of August 1994.

5805 ORDER APPROVING OFFICIAL BOND OF PATRICIA R. DIDLAKE, ASSISTANT RECEIVING CLERK

> THERE NEXT CAME ON FOR CONSIDERATION the matter of receiving the following official bond:

COMPANY

BOND NO.

Patricia R. Didlake

U.S.F. & G. 32-0170-13069-94-3

and it appearing that said bond is in the proper amount and form as required by law, it is hereby approved on this the 8th day of August, 1994.

UNITED STATES FIDELITY AND GUARANTY COMPANY BALTIMORE, MARYLAND

BOND NO. 32-0170-13069-94-3

KNOW ALL MEN BY THESE PRESENTS: That we, PATRICIA R. DIDLAKE, and UNITED STATES FIDELITY AND GUARANTY COMPANY, a corporation incorporated under the laws of the State of Maryland, as Surety, are held and firmly bound unto STATE OF MISSISSIPPI MISSISSIPPI

Obligee, in the sum of  $\frac{\$}{\$}$  10,000.00 for the payment of which we bind ourselves, our heirs, executors, administrators, successors and assigns, jointly and severally, firmly by these presents.

WHEREAS, the Principal was duly appointed Assistant Receiving Clerk, for an indefinite term beginning 7/15/94.

WHEREAS, the parties hereto mutually agree that regardless of the number of years this bond shall continue in force and the number of premiums which shall be payable or paid, the limit of the Surety's liability shall be the penal sum of the bond and shall not be cumulative from year to year or from period to period.

The condition of this obligation is such, that if the Principal, PATRICIA R. DIDLAKE shall well and faithfully perform the duties of his office, then this obligation shall be void, otherwise to remain in full force and effect.

The parties hereto mutually agree that the Surety may cancel this bond by giving thirty (30) days notice in writing to the Obligee. Such cancellation shall be effective only as to acts committed by the Principal after the expiration of said thirty (30) day period. The Surety shall, upon surrender of this bond and its release from all liability thereunder, refund the premium paid, less a pro rata part thereof for the time this bond shall have been in force.

SIGNED, SEALED AND DATED: July 26, 1994

PATRICIA R. DIDLAKE

(Principal)

COUNTERSIGNED BY:

Resident Mississippi Agent

UNITED STATES FIDELITY AND

GUARANTY COMPANY

Hawk BY: ONICO DE TANICE S. HAWKINS Attorney-in-Fact

865257

### UNITED STATES FIDELITY AND GUARANTY COMPANY

# POWER OF ATTORNEY NO. 108119



KNOW ALL MEN BY THESE PRESENTS: That UNITED STATES FIDELITY AND GUARANTY COMPANY, a corporation organized and under the laws of the State of Maryland and having its principal office at the City of Baltimore, in the State of Maryland, does hereby constitute and appoint Michael W. Vann, Diane M. Jackson, Janice S. Hawkins, Sherry D. Sutton, Ford Mosby, Melinda J. Williams, Terry Sensing and Andy Everett

of the City of Jackson, State of Mississippi. its true and lawful Attorney(s)-in-Fact, each in their separate capacity if more than one is named above, to sign its name as surety to, and to execute, seal and acknowledge any and all bonds, undertakings, contracts and other written instruments in the nature thereof on behalf of the Company in its business of guaranteeing the fidelity of persons; guaranteeing the performance of contracts; and executing or guaranteeing bonds and undertakings required or permitted in any actions or proceedings allowed by law.

In Witness Whereof, the said UNITED STATES FIDELITY AND GUARANTY COMPANY has caused this instrument to be sealed with its corporate sea duly attested by the signatures of its Senior Vice President and Assistant Secretary, this 23xd day of December , A.D. 19 93.

UNITED STATES FIDELITY AND GUARANTY COMPANY (Signed) By Pall Am

BALTIMORE CITY

 $Q_{f,\ell}$ On this 23rd day of December .A.D. 19 93, before me personally came Robert J. Lamendola

Senior Vice President of the UNITED STATES FIDELITY AND GUARANTY COMPANY and Paul D. Sims .Assistant

Secretary of said Company, with both of whom I am personally acquainted, who being by me severally duly swom, said, that they, the said Robert J.

Lamendola and Paul D. Sims were respectively the Senior Vice President and the Assistant Secretary
the said UNITED STATES FIDELITY AND GUARANTY COMPANY, the componation described in and which executed the foregoing Power of Attorney; that they
have the seal of said corporation; that the seal affixed to said Power of Attorney was such corporate seal, that it was so affixed by order of the Board of Director

Senior Vice President and Assistant Secretary, respectively, of the Company. Senior Vice President of the UNITED STATES FIDELITY AND QUARTILE.

Secretary of said Company, with both of whom I am personally acquainted, who Lamendola and Paul D. Sims the said UNITED STATES FIDELITY AND GUARANTY COMPANY, the corp each knew the seal of said corporation; that the seal affixed to said Power of Atto of said corporation, and that they signed their names thereto by like order as Seni My Commission expires the 11th day in March A.D. 19 95.



(Signed) angela P. Fabran NOTARY PUBLIC

This Power of Attorney is granted under and by authority of the following Resolutions adopted by the Board of Directors of the UNITED STATES FIDELITY AND GUARANTY COMPANY on September 24, 1992:

RESOLVED, that in connection with the fidelity and surery insurance business of the Company, all bonds, undertakings, contracts and other instruments relating to said business may be signed, executed, and acknowledged by persons or entities appointed as Attorney(s)-in-Fact pursuant to a Power of Attorney issued in accordance with these resolutions. Said Power(s) of Attorney for and on behalf of the Company may and shall be executed in the name and on behalf of the Company, either by the Chairman, or the President, or an Executive Vice President, or a Senior Vice President, or a Vice President or an Assistant Vice President, pointly with the Secretary or an Assistant Secretary, under their respective designations. The signature of such officers may be engraved, printed or lithographed. The signature of each of the foregoing officers and the seal of the Company may be affixed by facsimile to any Power of Attorney or to any certificate relating thereto appointing Attorney(s)-in-Fact for purposes only of executing and attesting bonds and undertakings and other writings obligatory in the nature thereof, and, unless subsequently revoked and subject to sup Similations set forth therein, any such Power of Attorney or certificate bearing such facsimile signature or facsimile seal shall be valid and binding upon the Company and any such power so executed and certified by such facsimile signature and facsimile seal shall be valid and binding upon the Company and any such power so executed and certified by such facsimile signature and facsimile seal shall be valid and binding upon the Company with respect to any bond or undertaking to which it is validly attached.

RESOLVED, that Attorney(s)-in-Fact shall have the power and authority, unless subsequently revoked and, in any case, subject to the terms and limitations of the Power of

Kare U. L

Assistant Secretary

FS 3 (10-92)

·新文件 (4)

100 中華國國

213

# 580L ORDER ALLOWING TRAVEL EXPENSE TO BE INCURRED BY BECKY KWONG, PURCHASE CLERK

Comes now Becky Kwong, Purchase Clerk, Leflore County, Mississippi, who represents to this Board of Supervisors that she should incur travel expenses in the performance of her job by traveling to: Jackson, MS, August 29, 1994 to attend Word Perfect 6.0 Basic Computer Class at Unitech, Inc. and further requests that this Board of Supervisors authorize said request for travel authority on county business and that Leflore County, Mississippi, pay the actual costs incurred, not exceeding the legal limitations approved by law and only for those official expenses authorized by law.

Having received the above request and having determined that it is in the best interest of Leflore County that Becky Kwong be allowed to incur travel related expenses in the performance of her duties, and to later be reimbursed for said expense upon filing a documented travel voucher.

Be it Resolved that Becky Kwong be and she hereby is authorized to incur travel related expense in the performance of her duties and present to the Clerk of this Board of Supervisors a documented travel voucher consisting of cash receipts, invoices and other supporting data verifying expenses for allowance by this Board.

So ordered on this the 8th day of August, 1994 .

ORDER RECEIVING NOTICE OF INTENTION
OF THE BOARD OF SUPERVISORS OF LEFLORE
COUNTY TO RECEIVE BIDS FOR THE RENOVATION
AND REPAIR OF INTERIOR OFFICE SPACE IN THE
LEFLORE COUNTY COURTHOUSE

NOTICE OF INTENTION OF THE LEFLORE COUNTY BOARD OF SUPERVISORS TO

The Leflore County Board of Supervisors, Greenwood, Mississippi, requests your firm bid for the Renovation and Repair of Interior Office space located in the Leflore County Courthouse in Greenwood, Mississippi.

Sealed bids will be received by the Leflore County Board of Supervisors in the Board Room of the Leflore County Courthouse located in Greenwood, Mississippi until 4:00 P.M., Monday, September 19, 1994; at which time they will be publicly opened and read. The Owner reserves the right to waive any information and to accept or reject any of all bids.

Bids will be on a lump sum basis and include all general work and site work. Bids shall be based on the material brands and performance standards specified.

Bid documents will be available at the office of Bowman and Bowman, Ltd. - 608 Tallahatchie Street - Greenwood, Mississippi 38930. A deposit of \$25.00 will be required, made payable to the Architect. This deposit shall be refunded upon the return of each complete set in good condition within 10 days after the bids have been opened.

Bidder shall carefully examine the site to determine the actual conditions of the work to be performed. Submission of a bid shall constitute acceptance by the bidder of existing site conditions as a part of the requirements for this work.

"The Standard Form of Agreement Between Owner and Contractor where the Basis of Payment is a Stipulated Sum," AIA Document A101, latest edition, will be the form used a s a contract for this work.

Given by order of the Board of Supervisors on the 8th day of August, 1994.

(SEAL)

BECKY M. KWONG, PURCHASING AGENT LEFLORE COUNTY, GREENWOOD, MS AUGUST 15 & 22, 1994

ORDER RECEIVING NOTICE OF INTENTION
OF THE BOARD OF SUPERVISORS OF LEFLORE
COUNTY TO RECEIVE BIDS FOR THE PURCHASE
OR LEASE/PURCHASE OF ONE OR MORE COMPRESSED
AIR FOAM SYSTEMS FOR THE LEFLORE COUNTY
VOLUNTEER FIRE DEPARTMENT

NOTICE OF INTENTION OF THE LEFLORE COUNTY BOARD OF SUPERVISORS TO RECEIVE BIDS

The Leflore County Board of Supervisors, Greenwood, Mississippi, requests your firm bid for the purchase or lease purchase of one (1) or more Compressed Air Foam Systems for the Leflore County Volunteer Fire Department. Bids should specify delivery date.

Bids will be received until 4:00 P.M., Tuesday, September 6, 1994 and opened immediately thereafter.

Specifications can be obtained from the Purchasing Department located in the Leflore County Courthouse, P.O. Box 8165, Greenwood, Mississippi 38935-8165 or by calling (601) 453-1549.

Sealed bids should be plainly marked "BID". Bids should be filed with the Chancery Clerk's office in the Leflore County Courthouse, P.O. Box 1468, Greenwood, Mississippi 38935-1468.

Each bidder proposing a lease purchase of said Compressed Air Foam System shall state the purchase price in cash separately and the funding for said lease purchase for a term of sixty (60) months.

The Board of Supervisors may seek written competitive bids for the funding of the lease purchase from third parties other than the vendor after the bids are opened. Any such lease purchase agreement or funding contract shall include a cancellation clause based on the unavailability of funds, as required by 31-7-13(e) of the Mississippi Code.

Given by the order of the Leflore County Board of Supervisors on the 8th day of August, 1994.

(SEAL)

Becky M. Kwong, Purchasing Agent Leflore County, Greenwood, MS August 11 & 18, 1994

5809 ORDER RECEIVING YAZOO MISSISSIPPI DELTA JOINT WATER MANAGEMENT DISTRICT REPORT FOR THE MONTH OF JULY 1994



Dean A. Pennington, PhD Executive Director

Route 1, Box 294 Medicald MS 38759

Phone: (601) 748-2723 FAX: (601) 748-2411

Yazoo Mississippi Delta Joint Water Management District

### THE MONTHLY MEETING

OF THE

### YMD JOINT WATER MANAGEMENT DISTRICT BOARD OF COMMISSIONERS

WILL BE HELD

WEDNESDAY, AUGUST 17, 1994

9:00 a.m.

THE UNION, ROOM 302-A

**DELTA STATE UNIVERSITY** 

### MINUTES OF THE REGULAR MONTHLY MEETING OF YMD JOINT WATER MANAGEMENT DISTRICT BOARD OF COMMISSIONERS JULY 13, 1994 THE UNION, DELTA STATE UNIVERSITY CLEVELAND, MS

The Board of Commissioners of the YMD Joint Water Management District held their monthly meeting on Wednesday, July 13, 1994, with all Commissioners present except Tom Reed of Humphreys County, Howard Evans of Leflore County, Rex Morgan of Sunflower County, Sykes Sturdivant of Tallahatchie County, Dick Flowers of Tunica County, and Marcus Hooker of Washington County.

The June minutes were reviewed. There being no additions or corrections, Commissioner George Berry moved to approve the minutes as submitted. The motion was duly seconded and all Commissioners present voted "Aye".

Ms. McGaugh presented the financial report. The District received \$13,281.60 from the counties during the month of June. At the end of June, the District had \$341,978.62 in checking accounts and \$50,631.94 in certificates of deposits. The total cash in the checking accounts included loan proceeds. The following expenses were submitted for approval: Greg Belford; \$314.60, Dillard Melton; \$126.90, Mike Hendricks; \$424.08, Lena Wilson; \$28.91, Judith McGaugh; \$13.08, Beau Neill; \$245.21, Christy Lewis; \$35.63, Mark Stiles; \$16.80, Mark Yarborough; \$4.67, Dean Pennington; \$129.01, Griffith and Griffith; \$640.25, Petty Cash reimbursement; \$2,212.37, and Accounts Payable; \$20,092.01. Commissioner Frank Gwin moved to approve the expenses as presented. Commissioner Johnny Laney seconded and all Commissioners present voted "Aye".

Requested purchases were submitted and discussed. Commissioner George Berry moved to authorize the Executive Director and the Purchasing Agent to proceed with taking the necessary action to purchase the following:

YMD Signs for District Trucks

\$250.00

with such authorization to comply with all applicable public purchasing laws, including advertising for competitive bids to the extent required by law. Commissioner Laurance Carter seconded and all Commissioners present voted "Aye".

The Commissioners were informed of the Mississippi Water Resources Association meeting to be held August 3-5 in Biloxi. Commissioner Will Long moved to authorize all Commissioners and 3 staff members to attend that conference and to pay booth fee, registration and expenses commensurate with attending the conference. Commissioner Herbert Huddleston seconded and all Commissioners present voted "aye".

Dr. Pennington told the Board that the Model Farm Field Day held July 7 at Charlie Heinsz's farm east of Shelby was a big success. Approximately 80 people attended with the largest representation from ASCS. The fish caught at the bass tournament demonstrated that fisheries could exist and thrive immediately adjacent to a farm. The news coverage of the event was sensational. The field day was paid for by energy escrow money. The Board discussed moving the model farm to a different area of the Delta next year.

Dr. Pennington explained a proposed committee structure composed of 6 general committees. The committees and their basic responsibilities would be: <u>Planning</u>-review and recommend district objectives, <u>Projects</u>-review and recommend specific projects and activities, <u>Permitting</u>-review permitting objectives and make recommendations for any changes, <u>Personnel</u>-review and recommend staff needs to complete projects, <u>Equipment</u>-review and recommend equipment needed to complete projects, <u>Budget & Finance</u>-review monthly financial statements and make detailed review and recommendation of proposed annual budgets. The Board discussed how to shift emphasis and responsibility to committees. The Commissioners suggested writing an overall mission statement and setting annual goals based on it.

Dr. Pennington reported that the Action Committee for the SCS Water Supply Study had met. The committee includes Paul Rodrigue, Karrie Pennington, James Johnson, and Wayne Ellis for SCS and Dean Pennington for YMD. When organized, the objective of committee was to have a small group of SCS staff who had reviewed the activities that had been recommended. In this way, when the recommendations arrive in Jackson to be approved, it would be easier for decisions to be made to become involved in that activity. Lena Wilson, of YMD, will be keeping minutes of the meetings and thereby creating a record of proposed activities. At the last Action Committee meetings and thereby creating a record of proposed activities. At the last Action Committee meeting, it was confirmed that SCS will do outside contracting for the project. Some possible outside contracting needed include groundwater modeling, flow augmentation and water quality Work. The Committee members expressed the need for public meetings. The Action Committee scheduled a meeting with Homer Wilkes, State Conservationist, on August 15 to inform him of details about the study. The Action Committee will explain to Wilkes what the study is and why SCS feels it is needed. A group from YMD should plan to meet with Mr. Wilkes to explain why the local sponsor feels the study is important.

The Commissioners asked if YMD had received any rent from SCS on the space being used in Merigold. Judith McGaugh reported that she had contacted SCS and was told to write a letter requesting the rent.

Dr. Pennington told the Commissioners that James Johnson had visited the weir at Lake Bolivar. He reminded the Board of the project YMD had discussed involving raising the weir. Pennington reported that Johnson thought SCS may be interested in modifying that weir if there is local interest in doing so. Johnson suggested that YMD send Homer Wilkes a letter describing the situation along with all documentation showing support from others.

Dr. Pennington reported that he had not been able to meet with Jimmy Palmer during the past month. The Commissioners encouraged him to keep trying.

Two meetings have been held on the MSEA (Management Systems Evaluation Area) project. Dr. Pennington attended the meetings and reported on the progress of the project. The 3 sites should be selected by the end of this month. The choices are all near the Leflore, Sunflower, and Humphreys County lines. The project involves monitoring how farming practices effect water quality. A meeting has been planned with landowners around the chosen lakes to get their cooperation on the project. The funding of the project come from the ARS, Mississippi State University and the USGS. YMD has contributed time only. Pennington announced an Advisory Committee meeting in Stoneville on August 16 which will describe the project in more detail. The Commissioners were encouraged to attend.

Greg Belford announced that the new YMD office building was progressing as expected. The outside of the building was almost complete. The Commissioners agreed that Mr. Belford should handle any small change orders as needed for the building. The Board then discussed the

moving process. Commissioner Frank Gwin made a motion to hire movers for the contents of the office building. Commissioner Greene Blythe seconded and all Commissioners present voted "aye". It was noted that hiring a moving company would cost approximately \$1500. The Board also suggested verifying that all equipment would be covered by insurance during the move.

Dr. Pennington reported that he and Commissioner Greene Blythe met with Desoto County supervisors during the past month. Judith McGaugh and Commissioner Rex Morgan met with Sunflower County supervisors. Both meetings concerned YMD's budget request and went well.

The Commissioners were given a copy of a well abandonment publication composed by YMD. DEQ approved the publication and it was reviewed by other concerned agencies. These publications will be distributed through the ASCS.

The Board was informed that the District's newsletters were ready and would be mailed this week.

A written summary of the permit applications processed by YMD during the past month was given to the Commissioners. Permitting Administrator Greg Belford reported that 27 applications were received during the month. All applications presented to the State Permit \_ Board by YMD were approved.

There being no further business to discuss, the meeting was adjourned.

Respectfully Submitted,

Judish McGaugh, Secretary Treasurer

YMD Joint Water Management District

f.10

- Order that warrant issue to Leflore Credit Bureau & Collection Agency, Inc. in the amount of \$766.42 representing payment for fees for collection Justice Court fines and payable from General Account (Justice Court)
- Order that warrant issue to LMG Properties and Sunburst Bank in the amount of \$5585.28 representing overbid on tax sales collected May 1994 in the amount of \$3384.43 and tax sales collected June 1994 in the amount of \$2200.85 and payable from General Account (General County)
- Order that warrant issue to First Continental Leasing Corporation in the amount of \$4009.07 representing lease payment no. 2 on Schedule No. 18 and payable from General Account (Sheriff's Department)
- Order that warrant issue to R & T Company in the amount of \$27,321.70 representing pay request No. 2 on Juvenile Housing Center Project and payable from General Account (GO Public Improvement Bonds, S 1993)

5814

ORDER RECEIVING TABULATION OF BIDS FOR INVESTMENT OF \$1,235,621.08 GO PUBLIC IMPROVEMENT BONDS, SERIES 1993 FUNDS

		-		AU Augusta and an augusta an an an an an an an an an an an an an	GUST 10, 1994		**************************************
FUND			AMOUNT	DAYS	DUE DATE	DATE OI	FINVESTME
GO PL	IB IMP BOSA	s 1993	\$1,235,621.08	30	SEPTEMBER 9	AUGUST	10, 1994
NAME	OF BANK		CONTACT PERSON	AMOUNT	RATE YEAR		NTEREST
DEPO:	JRST BANK-( Sit Guaran) Ey Bank	TY	W. B. GURLEY MARTHA PARKER ANNETTE CORLEY	1235621.03 1235621.08	0.03520 365 0.03510 365 0.00000 365	30 30 30	3574.34 3564.68 0.30
	TMARK NATNI OF COMMERI		PEGGY HOWARD TERRY GREEN	1235621.03	0.03325 365 0.0360 365		3376.30 3656.38
succi	SSFUL EID:	DER(S):					
BANK	OF COMME	RC E.		1235621.08	0.03600		3655.08
$\dashv$			and the second of the second o	经共享的 "阿克斯·加克斯·加克斯	Anti-Anti-Anti-Anti-Anti-Anti-Anti-Anti-	To Carl	<u>```` ().\$ (*\$\$}3.463%</u>
_							
1							
							:
	<b>.</b>						:
	5815	Series	that warrant issue ,621.08 representing 1993 funds in certi e from General Accoun	investment of (	O Public Improvem	ent Bonds	•
Fe-11	5815	Series	orred representing	investment of (	O Public Improvem	ent Bonds	•
	5815	Series	1993 funds in certi	investment of (	O Public Improvem	ent Bonds	•
Ge et i	5815	Series	1993 funds in certi	investment of (	O Public Improvem	ent Bonds	•
	5815	Series	1993 funds in certi	investment of (	O Public Improvem	ent Bonds	•
	5815 5816	Series payable	1993 funds in certice from General Account	investment of (ficate of deposit (GO Public Impi	O Public Improvement until September (september September  ent Bonds 9, 1994 and ries 1993)	•	
		Order the representation of the August Airport	1993 funds in certi: e from General Accoun	investment of (ficate of deposit (GO Public Imposit )  State Treasurer lections and pay	O Public Improvement until September 9 covement Bonds, Segretary of the amount of the yable from General Countries on General Countries	\$6717.44  Account  MS in the	•

IT IS ORDERED THAT THE BOARD DO NOW RECESS UNTIL MONDAY, AUGUST 15, 1994.

MONDAY, AUGUST 15, 1994, AT 4:00 P.M., BOARD MET PURSUANT TO RECESS. ALL MEMBERS PRESENT. THE AGENDA FOR SAID MEETING TO-WIT:

GREENWOOD, MS

ROBERT E. MOORE, Dist. 2 GREENWOOD, MS

WILLIAM J. STEWART, Dist. 3, President

ALIX H SANDERS, Dat. 4

JAMES M. HOOPER, JR., Dist. 5, Vice-Presiden

**BOARD OF SUPERVISORS** 

LEFLORE COUNTY

POST OFFICE BOX 1468
GREENWOOD, MISSISSIPPI 38935-1468

TELEPHONE (601) 455-3904 FAX (601) 455-7965 WILLIS B. BRUMFIELD, Clerk GREENWOOD, MS

JAMES W. BURGOON, JR., Attorney GREENWOOD, MS

FREDRICK B. CLARK, Special Coursel
GREENWOOD, MS

REGULAR MEETINGS EACH MONDAY AT 4:00 P.M.

LEFLORE COUNTY BOARD OF SUPERVISORS

AGENDA

AUGUST 15, 1994

4:00 P.M.

Deadline to file objections to the assessment of 1994 Real and Personal Property Tax Roll.

Wayne Whitley, Director of Human Resources, MEA Medical Systems - County Drug Testing Program.

REMINDERS:

Auction Saturday, August 20, 1994 10:00 AM, behind the Leflore County Convention Center at the intersection of Highway 82 & 7 North. The City of Greenwood and the Leflore County Unit System have commissioned Yokley & Lundy to sell at absolute auction their surplus equipment.

VERY IMPORTANT— We Need as many as possible to attend the Special Legislative Session this week to show our support for the Delta Correctional Facility.

ORDER RECEIVING RECOMMENDATION OF ARCHITECT IN RE: BIDS RECEIVED FOR RENOVATION OF VOCATIONAL REHABILITATION BUILDING AND CONTINUING SAME UNDER ADVISEMENT

BE IT REMEMBERED that this Board has, heretofore, on August 8, 1994, received bids for the renovation of the Vocational Rehabilitation Office and taken said bids under advisement for tabulation and recommendation by Bowman & Bowman, LTD., Architects.

7.840)

Comes now the recommendation of Charles M. Bowman, Jr., of Bowman & Bowman, LTD., Architects together with the tabulation of bids and the bid and bid bond of the lowest and best bidder as recommended by said Mr. Bowman, to-wit:

### **BOWMAN & BOWMAN, LTD.**

Charles M. Bowman, Jr., A.I.A.

August 9, 1994

Dr. William Stewart Leflore County Board of Supervisors % Mr. Willis Brumfield Leflore County Chancery Clerk Leflore County Court House

### RE: Vocational Rehabilitation Renovation

Based on bids received August 8, 1994 for the above project, we recommend a contract for construction be awarded to Hunt Management and Construction, Inc of Grenada, Mississippi in the amount of \$208,900.00. This recommendation is based on this being the lowest bid received.

Please advise if you would like our office to prepare contract documents based on this recommendation.

Sincerely,

Charles M. Bowmen, Jr. AIA

end: Certified Bid Tabulation

608 Tallahatchie Street Greenwood, Mississippi 38930

Mr. Ltd. Architect

Certified by:

224

BID TABULATION

# VOCATIONAL REHABILITATION RENOVATION HIGHWAY 82 BYPASS , GREENWOOD, MISSISSIPPI

Bids received: Monday August 8, 1994
4:00 P.M.
Leflore County Board of Supervisors
Greenwood, Mississippi

32,000	233,700	Cumberland Surety Insurance Company, Inc.	02658	Roy Collins Construction Company
28,800	254,000	United States Fidelity and Guaranty Company	02879	Ralph McKnight & Son Constr., Inc.
31,250	232,800	United States Fidelity and Guaranty Company	04262	R & T Company
23,259	231,077	United States Fidelity and Guaranty Company 231,07	5104	Jackson Construction of Grenada, Inc. 5104
23,425	208,900	Nobel Insurance Company	08116	Hunt Management & Construction
18,000	210,887	Contractors Bonding and Insurance Company	04277	Cal/Mar Construction Company
DED. ALT. 1	BASE BID	BID BOND	C/R Number	BIDDER

**ಎಎ** 5

SECTION 00310

BID FORM

в.

TO: Leflore County Board of Supervisors Leflore County Courthouse Greenwood, Mississippi 38930

 Pursuant to and in compliance with the Advertisement To Bid and the proposed Contract Documents relating to construction of:

And Comment

VOCATIONAL REHABILITATION RENOVATION HIGHWAY 82 BYPASS GREENWOOD, MISSISSIPPI

including Addenda Some

the undersigned, having become thoroughly familiar with the terms and conditions of the proposed Contract Documents and with local conditions affecting the performance and costs of the Work at the place where the work is to completed, and having fully inspected the site in all particulars, hereby proposes and agrees to fully perform the work within the time stated and in strict accordance with the proposed Contract Documents, including furnishing any and all labor and materials, and do to all of the work required to construct and complete said work in accordance with the Contract Documents, for the following sum of money:

A. Base Bid: All labor, materials, services, and equipment necessary for completion of the work shown on the Drawings and in the Specifications:

S 208,900 ED Deductive Alternate No. 1
Delete the concrete parking as shown on Sheet S-2.
Deduct the following amount from the Base Bid.

With The Thrown form to Thorn fix for the Same Section of the Same S

Note: The Owner has the right to accept or reject any or all bid proposals.

VR 00310 - 1

- I understand that the Owner reserves the right to reject this bid, but that this bid shall remain open and not be withdrawn for a period of thirty days from the date prescribed for its opening.
- 3. If written notice of the acceptance of this bid is mailed or delivered to the undersigned within thirty (30) days after the date set for the opening of this bid, or at any other time thereafter before it is withdrawn, the undersigned will execute and deliver the Contract Documents to the Owner in accordance with this bid as accepted, and will also furnish applicable bonds and proof of insurance coverage, all within 5 days after notification of acceptance of this bid.
- 4. Notice of acceptance, or request of additional information, may be addressed to the undersigned at the address set forth below.
- 5. The names of all persons interested in the foregoing bid as principals are:

(IMPORTANT NOTICE. If bidder is a corporation, give legal name of corporation, state where incorporated, and names of president and secretary; if a partnership, give name of firm and names of all individual co-partners composing the firm; if bidder is an individual, give first and last name in full.)

Hunt Management and Construction.	Inc Mississippi
William B. Hunt, Jr President	
Margaret H. Ingram - Secretary	
Certificate of Responsibility No	_08116
Signature of Bidder William	$\underline{\underline{\underline{\underline{\underline{u}}}}}$
Business Address 980 McCormick Rd	Grenada Ms 38901
	;
Telephone Number(601) 227-104	7
Date of Proposal 8/8/94	. <u>.                                   </u>
· · · · · · · · · · · · · · · · · · ·	

END OF SECTION

VR 00310 - 2



NOBEL INSURANCE COMPANY
6923 NORTH TRENHOLM ROAD
COLUMBIA, SC 29260-6108

P.O. BOX 6108

独特似第一

Control (1905) (All Control Co	BOND NUMBER: 355219
BID BOND	BID DATE: 8-8-94
KNOW ALL MEN BY THESE PRESENTS, Tha	nt we, Hunt Management and Construction, Inc.
980 McCormick Rd., Grenada, Ms 389	001 *************(hereinafter called the Principal), as Principal,
and NOBEL INSURANCE COMPANY, a corp	poration, organized and existing under the laws of the State of South
Carolina and authorized to transact a general su	rety business in the State of Mississippi
(hereinafter called the Surety), as Surety, are hel	d and firmly bound untoVocational Rehabilitation
	****************
(hereinafter called the Obligee) in the penal sum	of <u>Five</u> percent ( <u>5%</u> %) not to exceed
Fifteen Thousand and No/100 *****	Dollars (\$ 15,000.00 )
for the payment of which the Principal and Sure	y bind themselves, their heirs, executors, administrators, successors and
assigns, jointly and severally, firmly by these pr	resents.
THE CONDITION OF THIS OBLIGATIO	N is such, that whereas the Principal has submitted or is about to submit
a proposal to the Obligee on a contract forF	Renovation and Office Construction,
GREENWOOD, MS **********	**************
with the Obligee, and provide a performance ar the work under such contract and for the paym event of the failure of the Principal to enter into the Obligee the difference not to exceed the pe amount for which the Obligee may in good faith this obligation shall be null and void, otherwise	compare the bid of the Principal and the Principal shall enter into a contract of payment bond with good and sufficient surety for the performance of ent of labor and materials furnished in the prosecution thereof, or in the such contract and give such bond or bonds, if the Principal shall pay to nalty hereof between the amount specified in said bid and such larger contract with another party to perform the work covered by said bid, then to remain in full force and effect.  Bond is conditioned upon the awarding of the contract by the Obligee
within sixty (60) days from the bid opening, or	such lesser time as is specifically designated in the bid documents.
Signed and Sealed this8thday of	August , 19 94 , in the presence of:
	Hunt Management and Construction, Inc.
	Principal
Maryk Hant	BY: (Seal)
	Title Podrago
	NOBEL INSURANCE COMPANY
mile Are	BY: May a - Seelen (Seal)
No programma comme	Attorney-In-Fact for Surety Mary A. Golden

(1986年) 2013

### **NOBEL INSURANCE COMPANY** Columbia, South Carolina

355219

TE HERON

2

### **POWER OF ATTORNEY**

KNOW ALL MEN BY THESE PRESENTS: That NOBEL INSURANCE COMPANY, a Corporation in the State of South Carolina, having its principal office in Columbia, State of South Carolina, does hereby make, constitute and appoint:

### MARY A. GOLDEN or DORIS G. EVANS

its true and lawful Attorney(s)-in-Fact, with full power and authority hereby conferred in its name, place and stead, to sign, execute, acknowledge and deliver in its behalf, and as its act and deed, as follows:

Specifically and only on bonds executed having Guarantee indemnification of the SMALL BUSINESS ADMINISTRATION in an amount not exceeding \$250,000.00 , as to any one project, for or on behalf of this Company, in its business and in accordance with its charter, and to bind NOBEL INSURANCE COMPANY thereby, and all of the acts of said Attorney(s)-in-Fact, pursuant to these presents, are hereby ratified and confirmed. This appointment is made pursuant to the resolution adopted by the Board of Directors of Nobel Insurance Company on November 15, 1990 as follows:

RESOLVED, the President or any Vice-President shall have authority severally to make, execute and deliver a power of attorney constituting as Attorney(s)-in-Fact such persons, firms or corporations as such officers may select from time to time.

BE IT FURTHER RESOLVED, the following said appointments will be attested by the Secretary or an Assistant Secretary of this Corporation under its Seal. The signature of the Secretary or any Assistant Secretary to certify copies of such powers of attorney may be original or facsimile, and when the Corporate Seal is affixed thereto, any third party may rely on said certified copies of powers of attorney as the act and deed of this Corporation. The President or Vice-President may revoke any appointment made pursuant hereto and revoke any and all authority conferred by such appointment.

IN WITNESS WHEREOF, the NOBEL INSURANCE COMPANY has caused these presents to be signed by its President and/or Vice-President, and its Corporate Seal to be affixed.



NOBEL INSURANCE COMPANY

Mark Walsh

### STATE OF SOUTH CAROLINA COUNTY OF RICHLAND

January 19 93 , before me, a Notary Public of the State of South Carolina, in on this to day or satisfactly, 19 so, before me, a notary Public of the State of South Carolina, the and for the County of Richland, came R. Mark Walsh of NOBEL INSURANCE COMPANY, to me personally known to be the individual and officer described herein, and who executed the preceding instrument, and acknowledged the execution of the same, and being by me duly sworn, deposed and said, that he is the officer of the said Company aforesaid, and that the Seal affixed to the preceding instrument is the Corporate Seal of said Company, and the said Corporate Seal and signature as an officer were duly fixed and subscribed to the said instrument by the authority and direction of the said Corporation, and that the resolution of said Company, referred to in the preceding instrument is now in force. referred to in the preceding instrument, is now in force.

INTESTIMONY WHEREOF, I have hereunto set my hand, and affixed my official Seal at Columbia, South Carolina, the day and year



Nancy M. Ward ()
NOTARY PUBLIC, State of South Carolina

My Commission Expires September 19, 2000

CERTIFICATE

I, the undersigned, Secretary/Assistant Secretary of NOBEL INSURANCE COMPANY, a stock corporation of the State of South Carolina, DO HEREBY CERTIFY that the foregoing POWER OF ATTORNEY AND CERTIFICATE OF AUTHORITY remains in full and has not been revoked; and furthermore, that the Resolutions of the Board of Directors, as set forth in the CERTIFICATE OF AUTHORITY, are now in force.

Signed and Sealed at the said Company, at Columbia, South Carolina, dated this 19\_\_\_\_\_.

8th

August

4

RPOR

This Power void unless items 1, 2 and 3 below are completed. This Power

void if the bond penalty amount exceeds \$250,000.00. 355219 0470 00544 009 50

BOND & SBG NO. BOND EXECUTION DATE August 8, 1994

Douglas W. Caudill, Assistant Secretary

BOND PRINCIPAL Hunt Management and Construction,

ACFB4001 1/93

過去過級者

229

Having considered the foregoing, it is hereby ordered that the recommendation of Bowman & Bowman,LTD. be continued under advisement until such a time as a contract can be executed between Leflore County and the Mississippi Department of Vocational Rehabilitation for lease of said building to be renovated, so that rental reimbursement from the State of Mississippi shall defray the cost incurred by the county to renovate said building. So ordered on this the 15th day of August, 1994.

# 5819 ORDER APPROVING PRIORITY WORK ON CDBG PROJECTS

THERE NEXT CAME ON FOR CONSIDERATION the matter of a request by Supervisor Sanders to Road Manager Eugene Walker, that completion of CDBG Projects as Twin Lakes and Rising Sun be placed at the top of the priority list so that drainage objectives can be accomplished before winter.

Having discussed the matter and found a consensus among all five members of the Board, it is hereby ordered that the Road Manager be, and he hereby is, authorized to place CDBG Projects in Twin Lakes and Rising Sun at the top of his priority and it is further ordered that the Road Manager be, and he hereby is, authorized to direct county employees to work overtime, including weekends if necessary, to complete said projects as quickly as possible. So ordered on this 15th day of August, 1994.

ORDER RECEIVING EXECUTED CONTRACT FOR LEGAL SERVICES BETWEEN LEFLORE COUNTY AND JAMES W. BURGOON, JR. IN RE: CDBG PROJECT NO. 2-1139-037-ED-IF93

CONTRACT

BETWEEN

LEFLORE COUNTY

AND

JAMES W. BURGOON, JR.

### <u>Legal Service</u>

this agreement made and entered into on this the 15th ...

day of AUGUST A. D., 1994, by and between the LEFLORE COUNTY, MISSISSIPPI, hereinafter referred to as "COUNTY" and JAMES W. BURGOON, JR. of the law firm Burgoon and Oakes, hereinafter referred to as "BURGOON".

### WITNESSETH:

WHEREAS, "COUNTY" is in need of legal services to be rendered to it concerning the Leflore County CDBG (Economic Development - Access Road (2-1139-037-ED-IF93); and

WHEREAS, "BURGOON" is an attorney duly authorized and licensed to practice law in the State of Mississippi and has agreed to perform legal services for "COUNTY" for said project under the terms and conditions to be hereinafter set forth.

IT IS, THEREFORE, AGREED by and between the LEFLORE COUNTY, MISSISSIPPI, and JAMES W. BURGOON, JR. of the law firm Burgoon and Oakes, as follows:

- 1. "BURGOON" does hereby contract and agree to provide legal services for the "COUNTY" in connection with the Leflore County's Community Development Block Grant (Economic Development Access Road) as described below:
  - (a) Review of contracts and resolutions of the board;
  - (b) Title and lien searches to ascertain the legal ownership of

the real property involved, if necessary;

(c) Advise the County regarding legal problems that may arise during the program management phase of the project.

Compensation for these services will be at the rate of Sixty Dollars (\$60.00) per hour with the total cost of said services not to exceed One Thousand Dollars (\$1,000.00) to be paid from the approved CDBG project for construction of an access road. The above compensation shall be inclusive of this project; however, should any party go to trial, additional compensation shall be required at the rate paid to the County's attorney for similar services.

- The method of pay shall be one payment. The full contract amount is due and payable after completion of 1 (a-c).
- 3. "BURGOON" agrees to accept HUD Form 621B as part of this contract entitled "Terms and Conditions", which is attached hereto marked "Exhibit A" and incorporated herein by reference.
- 1. The effective date of this contract is November 1, 1993 \_\_\_\_.

hereinafter first written.

LEFLORE COUNTY, MISSISSIPPI

PRESIDENT //
BOARD OF SUPERVISORS

**ል**ጥጥጽናጥ •

CHANCERY CLERK

TAMES W. PURCOON

STANCE S

233

U. S. DEPARTMENT OF HOUSING AND URBAN DEVELOPMENT RENEWAL ASSISTANCE ADMINISTRATION

1109-9218

CONTRACT FOR PROFESSIONAL OR TECHNICAL SERVICES

### Part II - Terms and Conditions

1. Termination of Contract for Cause. If, through any cause, the Contractor shall fail to fulfill in timely and proper manner his obligations under this Contract, or if the Contractor shall violate any of the covenants, agreements, or stipulations of this Contract, the Local Public Agency shall thereupon have the right to terminate this Contract by giving written notice to the Contractor of such termination and specifying the effective date thereof, at least five days before the effective date of such termination. In such event, all finished or unfinished documents, data, studies, and reports prepared by the Contractor under this Contract shall, at the option of the Local Public Agency, become its property and the Contractor shall be entitled to receive just and equitable compensation for any satisfactory work completed on such documents.

Notwithstanding the above, the Contractor shall not be relieved of liability to the Local Public Agency for damages sustained by the Local Public Agency by virtue of any breach of the Contract by the Contractor, and the Local Public Agency may withhold any payments to the Contractor for the purpose of setoff until such time as the exact amount of damages due the Local Public Agency from the Contractor is determined.

- 2. Termination for Convenience of Local Public Agency. The Local Public Agency may terminate this Contract any time by a notice in writing from the Local Public Agency to the Contractor. If the Contract is terminated by the Local Public Agency as provided herein, the Contractor will be paid an amount which bears the same ratio to the total compensation as the services actually performed bear to the total services of the Contractor covered by this Contract, less payments of compensation previously made: Provided, however, that if less than sixty per cent of the services covered by this Contract have been performed upon the effective date of such termination, the Contractor shall be reimbursed (in addition to the above payment) for that portion of the actual out-of-pocket expenses (not otherwise reimbursed under this Contract) incurred by the Contractor during the Contract period which are directly attributable to the uncompleted portion of the services covered by this Contract. If this Contract is terminated due to the fault of the Contractor, Section 1 hereof relative to termination shall apply.
- 3. Changes. The Local Public Agency may, from time to time, request changes in the scope of the services of the Contractor to be performed hereunder. Such changes, including any increase or decrease in the amount of the Contractor's compensation, which are mutually agreed upon by and between the Local Public Agency and the Contractor, shall be incorporated in written amendments to this Contract.

EXHIBIT "A"

HUD-621 G

- 4. Personnel. a. The Contractor represents that he has, or will secure at his own expense, all personnel required in performing the services under this Contract. Such personnel shall not be employees of or have any contractual relationship with the Local Public Agency.
- b. All the services required hereunder will be performed by the Contractor or under his supervision and all personnel engaged in the work shall be fully qualified and shall be authorized or permitted under State and local law to perform such services.
- c. No person who is serving sentence in a penal or correctional institution shall be employed on work under this Contract.
- 5. Anti-Kickback Rules. Salaries of architects, draftsmen, technical engineers, and technicians performing work under this Contract shall be paid unconditionally and not less often than once a month without deduction or rebate on any account except only such payroll deductions as are mandatory by law or permitted by the applicable regulations issued by the Secretary of Labor pursuant to the "Anti-Kickback Act" of June 13, 1934 (48 Stat. 948; 62 Stat. 740; 63 Stat. 108; title 18 U.S.C., section 874; and title 40 U.S.C., section 276c). The Contractor shall comply with all applicable "Anti-Kickback" regulations and shall insert appropriate provisions in all subcontracts covering work under this Contract to insure compliance by subcontractors with such regulations, and shall be responsible for the submission of affidavits required of subcontractors thereunder except as the Secretary of Labor may specifically provide for variations of or exemptions from the requirements thereof.
- 6. Withholding of Salaries. If, in the performance of this Contract, there is any underpayment of salaries by the Contractor or by any subcontractor thereunder, the Local Public Agency shall withhold from the Contractor out of payments due to him an amount sufficient to pay to employees underpaid the difference between the salaries required hereby to be paid and the salaries actually paid such employees for the total number of hours worked. The amounts withheld shall be disbursed by the Local Public Agency for and on account of the Contractor or subcontractor to the respective employees to whom they are due.
- 7. Claims and Disputes Pertaining to Salary Rates. Claims and disputes pertaining to salary rates or to classifications of architects, draftsmen, technical engineers, and technicians performing work under this Contract shall be promptly reported in writing by the Contractor to the Local Public Agency for the latter's decision which shall be final with respect thereto.
- 8. Equal Employment Opportunity. During the performance of this Contract, the Contractor agrees as follows:
  - a. The Contractor will not discriminate against any employee or applicant for employment because of race, color, religion, sex, or national origin. The Contractor will take affirmative action to ensure that applicants are employed, and that employees are treated during employment, vitnout regard to their race, color, religion, sex, or national origin. Such action shall include, but not be limited to, the following: employment, upgrading, demotion, or transfer; recruitment or recruitment advertising; layoff or termination; rates of pay or other forms of compensation; and

11\$2-GU11 (2-61)

selection for training, including apprenticeship. The Contractor agrees to post in conspicuous places, available to employees and applicants for employment, notices to be provided by the Local Public Agency setting forth the provisions of this nondiscrimination clause.

- b. The Contractor will, in all solicitations or advertisements for employees placed by or on behalf of the Contractor, state that all qualified applicants will receive consideration for employment without regard to race, color, religion, sex, or national origin.
- c. The Contractor will cause the foregoing provisions to be inserted in all subcontracts for any work covered by this Contract so that such provisions will be binding upon each subcontractor, provided that the foregoing provisions shall not apply to contracts or subcontracts for standard commercial supplies or raw materials.
- 9. Discrimination Because of Certain Labor Matters. No person employed on the work covered by this Contract shall be discharged or in any way discriminated against because he has filed any complaint or instituted or caused to be instituted any proceeding or has testified or is about to testify in any proceeding under or relating to the labor standards applicable hercunder to his employer.
- 10. Compliance With Local Lave. The Contractor shall comply with all applicable lave, ordinances, and codes of the State and local governments, and shall commit no treepass on any public or private property in performing any of the work embraced by this Contract.
- 11. Subcontracting. None of the services covered by this Contract shall be subcontracted vithout the prior written consent of the Local Public Agency. The Contractor shall be as fully responsible to the Local Public Agency for the acts and omissions of his subcontractors, and of persons either directly or indirectly employed by them, as he is for the acts and omissions of persons directly employed by him. The Contractor shall insert in each subcontract appropriate provisions requiring compliance with the labor standards provisions of this Contract.
- 12. Assignability. The Contractor shall not assign any interest in this Contract, and shall not transfer any interest in the same (whether by assignment or novation) without the prior written approval of the Local Public Agency: Provided, however, that claims for money due or to become due the Contractor from the Local Public Agency under this Contract may be assigned to a bank, trust company, or other financial institution, or to a Trustee in Bankruptcy, without such approval. Notice of any such assignment or transfer shall be furnished promptly to the Local Public Agency.
- 13. Interest of Members of Local Public Agency. No member of the governing body of the Local Public Agency, and no other officer, employee, or agent of the Local Public Agency who exercises any functions or responsibilities in connection with the carrying out of the Project to which this Contract pertains, shall have any personal interest, direct or indirect, in this Contract.
- 14. Interest of Cther Local Public Officials. No member of the governing body of the locality in which the Project Area is situated, and no other public official of such locality, who exercises any functions or responsibilities in the review or approval of the carrying out of the Project to which this Contract pertains, shall have any personal interest, direct or indirect, in this Contract.

1100-6210

. 4 - -

- 15. Interest of Certain Federal Officials. No member of or Delegate to the Congress of the United States, and no Resident Commissioner, shall be admitted to any share or part of this Contract or to any benefit to arise herefrom.
- 16. Interest of Contractor. The Contractor covenants that he presently has no interest and shall not acquire any interest, direct or indirect, in the above-described Project Area or any parcels therein or any other interest which would conflict in any manner or degree with the performance of his services hereunder. The Contractor further covenants that in the performance of this Contract no person having any such interest shall be employed.
- 17. Findings Confidential. All of the reports, information, data, etc., prepared or assembled by the Contractor under this Contract are confidential and the Contractor agrees that they shall not be made available to any individual or organization without the prior written approval of the Local Public Agency.
- 18.A.Retention of Records. For a period of three (3) years after final payment under this Contract, the Contractorshall make all workpapers, records, and other evidence of audit available to the Mississippi Department of Community Development, U. S. Department of Housing and Urban Development and to the Comptroller General of the United States or other authorized parties. All authorized parties who are entitled to accession to these records shall also be entitled to reproduce any or all of such documents at their expense for which provision shall be made at the time the need for reproduction arises.
- B. Right to Audit. As a Participating Party, the contractor shall keep and maintain books, records, and other documents relating directly to the receipts and disbursement of grant funds; and duly authorized representative of the Division of Community Development, Department of Economic and Community Development, the U. S. Department of Housing and Urban Development (HUD) and/or the Comptroller General of the United States shall, at all reasonable times, have access to and the right to inspect, copy, audit and examine all such books, records and other documents of such Participating Party until the completion of all close-out procedures respecting this grant and the final settlement and conclusion of all issues arising out of this grant.

GPO 099.30

5821 ORDER RECEIVING AMERICAN RED CROSS REPORT FOR THE MONTH OF JULY 1994



Leflore County Chapter 500 Howard Street Greenwood, Mississippi 38930

10 August 1994

RECONCILED BALANCE 6/30/94

2484.33

7/8/94 - Deposit

833.33

3537.97

# Expenditures July

#116	First Aid Kits	209.82
117	FA&CPR Textbooks	188.50
118	HIV/AIDS supplies	121.01
119	Disaster Shelter suppl.	93.69
120	Maniken parts & supplies	246.98
121	Disaster supplies	121.69

2335.97

g.'^

- Order that warrant issue to James W. Burgoon, Jr. in the amount of \$8,825.00 representing payment for legal services rendered in connection with \$1,500,000 General Obligation Road and Bridge Bonds, Series 1994, and payable from General Account (Road and Bridge Bond Fund, Series 1994)
- Order that warrant issue to Commonwealth Publishing Company in the amount of \$593.53 representing payment for legal advertising costs in connection with the issuance of \$1,500,000 General Obligation Road and Bridge Bonds, Series 1994 and payable from General Account (Road and Bridge Bond Fund, Series 1994)
- Order that warrant issue to First Security Bank in the amount of \$1134.00 representing payment for acceptance fee and initial registration fee in connection with issuance of \$1,500,000 General Obligation Road and Bridge Bonds, Series 1994 and payable from General Account (Road and Bridge Bond Fund, Series 1994)
- Order that warrant issue to Webb Franklin, State's Bond Attorney in the amount of \$500.00 representing payment for services rendered in connection with validation of \$1,500,000 General Obligation Road and Bridge Bonds, Series 1994 and payable from General Account (Road and bridge Bond Fund, Series 1994)
- Order that warrant issue to Watkins, Ludlam and Stennis in the amount of \$13,295.86 representing payment for services rendered and expenses incurred in connection with the issuance of General Obligation Road and Bridge Bonds, Series 1994 in the amount of \$9,127.36 and payment for services rendered and expenses incurred in connection with the Official Statement pertaining to the issuance and sale of said bonds in the amount of \$4,168.50 and payable from General Account (Road and Bridge Bond Fund, Series 1994)
- Order that warrant issue to Leflore County General Account-Road Fund in the amount of \$147,326.78 representing funds paid from road fund for engineering fees and repair costs to bridges on county road 528 and road 526 until proceeds of bond issue were received and payable from General Account (Road and Bridge Bond Fund, Series 1994)
- Order that warrant issue to Willis B. Brumfield in the amount of \$526.50 representing payment for costs in connection with \$1,500,000 General Obligation Road and Bridge Bonds, Series 1994 and payable from General Account (Road and Bridge Bond Fund, Series 1994)
- Order that warrant issue to Jackson Construction of Grenada, Inc. in the amount of \$19,126.80 representing payment for request No. 6 for additions and renovations to Allied Enterprises and payable from General Account (Vocational Rehabilitation)
- Order that warrant issue to Administrative Office of Courts in the amount of \$3623.09 representing net pay for court reporters as mandated by House Bill 548, Effective August 1, 1993, and payable from General Account (General County)
- Order that warrant issue to Administrative Office of Courts in the amount of \$6241.28 representing gross pay together with fringe benefits for court administrators as mandated by Senate Bill 3096, Effective July 1, 1994, and payable from General Account (General County)

IT IS ORDERED THAT THE BOARD DO NOW RECESS UNTIL MONDAY, AUGUST 22, 1994.

PRESIDENT

MONDAY, AUGUST 22, 1994, 4:00 P.M., BOARD MET PURSUANT TO RECESSALL MEMBERS PRESENT. THE AGENDA FOR SAID MEETING TO-WIT:

AND THE PROPERTY OF THE PROPER

·阿尔克克.

PHILLIP B. WOLFE, Dat. 1 GREENWOOD, MS

**BOARD OF SUPERVISORS** 

LEFLORE COUNTY

POST OFFICE BOX 1468

GREENWOOD, MISSISSIPPI 38935-1468

TELEPHONE (601) 455-3904 FAX (601) 455-7965

LEFLORE COUNTY BOARD OF SUPERVISORS

AGENDA

AUGUST 22, 1994

4:00 P.M.

Bid opening for fuel

4:15 P.M.

Sara Kenwright, Leflore County Tax Assessor/Collector -

Adjustment in assessment.

4:20 P.M.

Consideration of Drug Testing.

REMINDER \*\*\*\*\*

The meeting with DEQ concerning the Landfill Permit will be Tuesday, August 23, 1994 at 9:00 AM. We will depart from the courthouse at 6:45 A.M. for Jackson.

# 5832 ORDER RECEIVING BIDS AND AWARDING CONTRACT FOR THE PURCHASE OF FUEL

BE IT REMEMBERED that this Board of Supervisors has heretofore published its Notice of Intention to receive bids on this the 22nd day of August, 1994 for the purchase of fuel, said publication having been made in the <u>Greenwood Commonwealth</u>, a local newspaper with general circulation in the area, said publication having been made in the manner and form as required by law and as evidenced by the Proof of Publication made a part of this order.

There being the bids of Gresham-McPherson, Sayle Oil Company, and Scott Petroleum as evidenced in the following tabulation:

والمراجع المراجع	
PROOF OF PUBLICATION	STATE OF MISSISSIPPI. CITY OF GREENWOOD,
INOTICE OF INTENTION OF	LEFLORE COUNTY
NOTICE OF INTENTION OF	LEF LORE COUNTY
BOARD OF SUPERVISORS	
	Before me, tam Dauning, a Notary Public,
TO RECEIVE BIDS	Before me,, a Notary Public,
The Leflore County Board of	V . W . I
Supervisors, Greenwood, Mis-	Les and County remarkly arroad Colors Helder
sissippi, requests your firm bid	of said County, personally appeared Clerk of the Greenwood Commonwealth, a newspaper published in
for any or all of the following	Leflore County, who, on oath, stated that the notice attached hereto was
items: DIESEL FUEL, REGU-	Lettore County, who, on oath, stated that the notice attached herew was
LAR UNLEADED, PREMIUM	
UNLEADED, and LP	published in said newspaper for times, beginning
GASOLINE	
Bids will be received until	1 August 1991, and ending 8 August
4:00 P.M., Monday, August 22,	1991, and ending
1994, and opened immediately	
thereafter:	19.54, in the following issues, to-wit:
Specifications can be	
obtained from the Purchasing	Vol. 98 No. 181 Dated   Dugust 1999
Department located in the Lef-	
lore County Courthouse, P.O.	Vol. 98 No. 187 Dated 8 Wart 1991
Box 8165, Greenwood, Missis- sippi 38930 or by calling (601)	Vol. SO No. 101 Dated C 1900 St 19.51
453-1549.	
Only firm bids for a period of	VolNo19
time commencing Tuesday,	1
August 23, 1994 and running	VolNo Dated19
until Monday, November 21,	1
1994, will be considered. Any	VolNo Dated19
bid which is not a firm bid will	
be rejected.	Vol. No. Dated 19
A contract for the purchase of	
fuel shall be based upon the	
lowest firm price submitted, and	<b>†</b>
if the bids received are unsatis-	Printer's Fee Clerk's Fee
factory, the Board reserves the	1) 1
right to reject any and all said bids.	Clerk
Sealed bids should be plainly	30'1116- 17.00
marked "BID". Bids should be	The control of the co
filed with the Chancery Clerk's	Sworn to and subscribed before me, this day of
office in the Leflore County	
Courthouse, P.O. Box 1468,	Wayet 1
Greenwood, Mississippi 38930.	
Given by order of the Leflore	The Will be mill
County Board of Supervisors on	Hanesal . A. Calla
the 25th day of July, 1994.	Notary Russic
/s/Becky M. Kwong	My Commission Expires Sept. 24, 1995
BECKY M. KWONG,	
PURCHASING AGENT	sequinos.

BID: DIESEL, REG. UNLEADED, PREMIUM UNLEADED, & LP GASOLINE

,			•	
HIGH				
HOT	*	Ħ,	Pr1	
	August 22, 1994	BID TABULATION FOR BIDS RECEIVED	ces Good Thru November 21, 1994	
<b>!</b>				

	DIESEL	SULPHUR DIESEL		REGULAR UNLEADED	OPREMIUM UNLEADED		HWY. USE LP GAS	HEATING USE LP GAS
GRESHAM_MCPHERSON	.5917	.7172	•	.7632	.8387		E76325	.4925
SAYLE OIL COMPANY	.5755	.6935	į	.7500	-8350		no bid	no bid
SCOTT PETROLEUM	.5375	.658	•	.7322	.8172		.6665	.4825
		,						
		-						
	-		į		·			
Scott Petroleum was the low bidder on High Sulphur Diesel, Low Sulphur Diesel, Regular Unleaded, Pr and Heating Use LP Gas. Gresham-McPherson was the low bidder on Hwy. Use LP Gas.	low bidder o e LP Gas. he low bidder	on High Sulph	ur Diesel, L LP Gas.	ow Sulphur D	iesel, Regula	r Unleaded,	Premium Unleaded,	aded,

Finding that the bid of Gresham-McPherson was the lowest bid for Hwy Use LP Gas, and the bid of Scott Petroleum was the lowest bid for High Sulphur Diesel, Low Sulphur Diesel, Regular Unleaded, Premium Unleaded, and Heating Use LP Gas, Supervisor Sanders introduced a motion that the Board accept said bids. Supervisor Wolfe seconded the motion which, when voted upon, was approved unanimously. So ordered on this the 22nd day of August, 1994.

FORM 71-0 (Revised 10/			PLEASE SUI	BMIT IN DUPLICATE		FILL IN ALL BLANKS
	583	3爻 PETITION F	OR REDU	UCTION OF ASSE	SSMENT	
Proper	ty of_	FEDERAL COMPRES	s s	School Dist. CITY	Road	Dist2
STATE	OF MISS	GISSIPPI			÷	
COUNTY	OF	LEFLORE				
Now co	mes <u>S</u>	ARA KENWRIGHT (Tax Assessor-Alffant-Taxpayer)	aı	nd applies for a red	luction in the as	sessments
agains	t the p		PERSONAL (Real or Person	Assessment F	Roll for the year	19_93
PER AT	TACHED	FORM 71-026A	TOTALS:			
			AFFIDAV	IT FOR CHANGE		
STATE	OF MIS	SISSIPPI				
COUNTY	LEFI	ORE				
Page	Line	Parcel	Figure	Improvements	Total Value	Change
55	7	89154-00	1298	24496	25794	12099
						* - 1
Q.:::0::	EEDE	ERAL COMPRESS # 2		Reason for change	27-35-143-2	
-		ation is hereby made				
reduct	ion of are to	assessment, and the	parties s	igned below swear t	o and certify th	at all facts
AFFIAN		· · ·		TAXPAYER		•
		ignature this the	16 day of	<u></u>	19 94 .	
	SESSOR	Xu . 5	day or	17	·	
	-				······································	
		OF	DER OF BOA	ARD OF SUPERVISORS	•	
STATE	OF MIS	SISSIPPI				
COUNTY	<u>Le</u>	Hore	<del>_</del>			
	•			ORDER		
offere		earing to the Board upport of said appli				
	IT IS,	THEREFORE, ORDERED	by the Boa	rd of Supervisors of	· Leffore	
County	, Miss	issippi, that a tota	l reductio	n of the assessment	on said roll of	\$12099
		nges being for the y				
		FURTHER ORDERED, tha		k of this Board cer	tify two copies o	of this order
approv	ed by	Tax Commission, for the State Tax Commi	ssion, the	e Clerk of this Boa	ard is hereby au	thorized and
County	is her	change the Original A ceby authorized and d	irected to	change the copy in h	is possession to	conform with
		ns of this order, a strict taxes, and Ho				lit therefor,
	ORDERE	D AND ADJUDGED this	the 22 ho	L day of Aug	1st	, <u>19</u> 94.
					11 \$000	
				(President	of Board of Super	(visors)
			CLERK'S	CERTIFICATE		٠
	1. W	illis B. Brunfiel			e Board of Super	visors of
1		re County, S				
a true		orrect transcript of				_ 1
of	Auei			same appears on Page		
of sai		d, now on file in the				
		nwood			· ,	VI
		s my hand and offici			eotember	, 1994

ORDER APPROVING PAYMENT OF CERTAIN ISSUANCE COSTS IN RELATION TO \$1,500,000.00 GENERAL OBLIGATION ROAD AND BRIDGE BONDS, SERIES 1994, LEFLORE COUNTY, MISSISSIPPI 5834

> It is hereby ordered that the following fees and expenses incurred in the course of issuing \$1,500,000.00 General Obligation Road and Bridge Bonds, Series 1994, be and they are hereby allowed for payment, to-wit:

> > LAW OFFICES OF

# Burgoon & Oakes

101-103 FULTON STREET P. O. DRAWER 1640 GREENWOOD, MISSISSIPPI 38930-1640 TELEPHONE (601) 153-7373. TELEFAX (601) 453-7378

RICHARD A. OAKES

JAMES W. BURGOON, IR.

August 11, 1994

BOARD OF SUPERVISORFS LEFLORE COUNTY COURTHOUSE GREENWOOD, MS

> \$1,500,000.00 GENERAL OBLIGATION ROAD AND BRIDGE BONDS, SERIES 1994, LEFLORE COUNTY, MISSISSIPPI IN RE:

FOR LEGAL SERVICES RENDERED. . . . . \$8,750.00

**EXPENSES** 

Mileage - Jackson, MS 200 miles @ .25 = \$50.00

Photocopying

TOTAL EXPENSES. . 75.00

> TOTAL DUE. . . \$8,825.00

# LEGAL ADVERTISING INVOICE

THE COMMONWEALTH PUBLISHING COMPANY, INC.
229 HWY. 87 WEST - P.O. BOX 8050
GREENWOOD, MISSISSIPPI

In Account With #201

7-11-09

·Xeflore County •P.O. Box 1968 •Granuard, MS 38935-1968

DATE RUN	TYPE OF LEGAL	WORDS	TIMES RUN	AMOUNT
7-11-94	Notico TO	135		08.01
er-sign	TEXPORES -	ř	H E	:
5 1	In RE!	·		į
The second	Validation of	1	1334	
`	41.500.000	Willers Bores (BV	HTMLH HELL	tii con
	No. G94-097	-		Dail
	troots (5)		5,00	5.∞
			AMOUNT DUE	15.80

# LEGAL ADVERTISING INVOICE

A PORT OF THE PROPERTY OF THE

THE COMMONWEALTH PUBLISHING COMPANY, INC.

279+HWY. 87 WEST - P.O. BOX 8030
GREENWOOD. MISSISSIPPI

int with #201

7-7-99

· Xeflere County • AHn: Accounts Revolde • P.O. Box 1968 • Granwood, MS 38035-1968

DATERUN	TYPE OF LEGAL	WORDS	TIMESRUN	AMOUNT
6-30:09	Notice of	2320	Z	30z.11
7-7-99	Bond Salo	i di		
ins indepe	#1,500,000			
	General	, ,	L I.1 199	¢.
	Odiastion	1 (1156)	930	O FRE
	Road and Bridge	Q		Drill.
	Bouls Sines	3		
	POEU			
7	Proofs		5	5,00
			AMOUNT DUE	307.77

A Section of the sect

A CONTRACTOR OF THE STATE OF TH

1.440

1 / ST 2 2 1

246

# LEGAL ADVERTISING INVOICE

Publishers: The Greenwood Commonwealth

# THE COMMONWEALTH PUBLISHING COMPANY, INC. 379 HWY. 87 WEST - P.O. BOX 8050 GREENWOOD, MISSISSIPPI

In Account With 201

6-2499

\*Ath: Accounts Payable P.O. Box 1968

· Greenwood, HS 38930

			· · · · · · · · · · · · · · · · · · ·	<del></del>
DATERUN	TYPE OF LEGAL	WORDS	TIMESRUN	AMOUNT
6-3-04	Intertion of	1152	4	210A.96
6-10-09	Board of			
6-17-94	Superisons to			
6-24-09	issue General	·	92	0
	Obligation		•	
	bando to	100	-100-58	
	Country			
	\$1,50000			
	Pasts		5	260.96
			AMOUNT DUE	5

**FIRST SECURITY** BANK

Γ

L

FIRST SECURITY BANK 201 Highway 6 Batesville, MS 38606

> August 12 \_\_. 19 <u>94</u>

Office of the Chancery Clerk Leflore County, Mississippi P. O. Box 1468 Greenwood, MS 38930

RE: \$1,500,000 G.O. Road & Bonds, Series 1994 Bridge Acceptance Fee \$1000.00 Initial Registration Fee 134.00 Total \$1134.00 Issue No: 285

247

### STATE OF HISSISSIPPI STATE'S BOND ATTORNEY 202 WEST HARKET STREET POST OFFICE BOX 1176 GREENWOOD, HISSISSIPPI 38930

WEDS FRANKLIN' STATE'S BOND ATTORNEY

July 5, 1994

12LEPHONE (601) 433-6576 PACSINILE (601) 453-2771

\*\* \*\* \*\* \*\*\*\*

Board of Supervisors Leflore County, Mississippi

INVOICE NO. 94-108

RE: Validation of \$1,500,000 General Obligation Road and Bridge Bonds Series 1994, Leflore County, Mississippi, Dated August 1, 1994

Bond Attorney Opinion July 4, 1994

\$500.00

R.

Please refer to Invoice Number on remittance.

Tax I.D. #64-0757994

Watkins Ludlam & Stennis Attorneys at Law

633 North State Street Post Office Box 427 Jackson, Mississippi 39205-0427 (601) 949-4900

> \$1,500,000 General Obligation Road and Bridge Bonds, Series 1994, Leflore County, Mississippi

STATEMENT RENDERED

August 12, 1994

PROFESSIONAL SERVICES

For services rendered and expenses incurred in connection with the issuance of General Obligation Road and Bridge Bonds, Series 1994, of Leflore County, Mississippi, dated August 1, 1994, in the principal amount of One Million Five Hundred Thousand Dollars (\$1,500,000)

FEE:

\$7,650.00

# EXPENSES:

Photocopies	\$120.60
Postage	14.66
Telephone	58.72
Telecopier	7.50
Word Processing	147.38
Telecommunications	15.60
Federal Express	153.50
Travel Expense	75.40
Printing	884.00

\$1,477.36

TOTAL AMOUNT DUE THIS ISSUE:

\$9,127.36

Watkins Ludlam & Stennis

Attorneys at Law

633 North State Street Post Office Box 427 Jackson, Mississippi 39205-0427 (601) 949-4900

> \$1,500,000 General Obligation Road and Bridge Bonds, Series 1994, Leflore County, Mississippi

STATEMENT RENDERED

August 12, 1994

PROFESSIONAL SERVICES

For services rendered and expenses incurred in connection with the Official Statement pertaining to the issuance and sale of the \$1,500,000 General Obligation Road and Bridge Bonds, Series 1994, of Leflore County, Mississippi

FEE:

\$2,235.50

# EXPENSES:

Photocopies	Ş	237.60
Postage		138.97
Telephone		10.44
Telecopier		5.00
Messenger Delivery		4.00
Word Processing		119.72
Federal Express		50.00
Printing of POS		
and OS	1	.367.27

TOTAL AMOUNT DUE THIS ISSUE:

\$1,933.00 \$4,168.50



# LEFLORE COUNTY GREENWOOD, MISSISSIPPI 38930

# WILLIS B. BRUMFIELD

Clerk of the Chancery Court
Clerk of the Board of Supervisors
County Auditor
County Treasurer
County Administrator

# August 17, 1994

In re: Validation of \$1,500,000 General Obligation Road and Bridge Bonds, Series 1994, of Leflore County, Mississippi, Dated August 1, 1994

Following is an itemized cost bill for fees of the clerk for filing, copying, and certifying the above referenced matter:

Court Cost for filing in Chancery Court	\$75.00
Copies of Court Record and Certificates thereto: (79 copies at ¢.50 each\$39.50) (2 certificates at \$1.00 each\$2.00)	\$41.50
Copies of Transcript and related documents: (415 copies at c.50 each\$207.50) (7 certificates\$7.00)	\$214.50
Copies of related documents: (391 copies at c.50 each\$195.50)	\$195.50
Total Clerk's Fees:	\$526.50

P.O. BOX 1468 • GREENWOOD, MS 38930 • PHONE: 601-453-6203 • FAX: 601-455-7965

SO ORDERED ON THIS 22nd DAY OF Quyest, 1994.

# 5835 ORDER ADOPTING THE LEFLORE COUNTY POLICY FOR AN ALCOHOL AND DRUG FREE WORKPLACE, AND PROVIDING FOR ITS IMPLEMENTATION

There next came on for consideration the matter of alcohol and drug testing for county employees, and it appearing unto the Board that by Order heretofore entered by the Board on November 8, 1993, the attorney for the Board was authorized and directed to conduct a study into the feasibility of an alcohol and drug testing policy for Leflore County employees and officials. It appearing further that the attorney reported to the Board from time to time concerning the details of such a program, and submitted various drafts of a proposed program to the Board for consideration. Having studied drafts of the proposed drug testing policy heretofore provided, the Board now finds, determines, and orders as follows, to-wit:

- A. Due to the nature of the responsibilities of all employees of Leflore County, Mississippi, including the operation of motor vehicles, trucks, heavy equipment, as well as being in safety sensitive situations, and having access to information regarding taxpayers' property, the Board finds that it is in the best interests of the citizens of Leflore County, Mississippi, that the County adopt a program for testing of all county employees for alcohol and drug usage, including an initial test, random testing thereafter on a neutral selection basis, and testing on reasonable suspicion of alcohol or drug use.
- B. That MEA Medical Clinics, P. O. Box 13849, Jackson, Mississippi 34236-3849, be and it is hereby designated as the county's agent to conduct alcohol and drug tests on all county employees in accordance with the alcohol and drug testing policy of the county, as amended from time to time and report the results of same as specified in the Policy;
- C. That the Leflore County Policy for an Alcohol and Drug Free Workplace set forth in the Minutes of this Board immediately following this Order be and the same is hereby adopted by this Board of Supervisors as the Alcohol and Drug Testing Policy of Leflore County, Mississippi;

- D. That the County Administrator and Personnel Director be and he is hereby directed to notify all elected officials of Leflore County, Mississippi, and all appointed officials, of the Alcohol and Drug Testing Policy and invite their participation, along with all employees acting under their direction or control;
- E. That the Clerk of the Board be and he is hereby directed to make copies of the Leflore County Policy for an Alcohol and Drug Free Workplace for distribution to all persons subject to the testing provisions thereof and obtain their acknowledgment of receipt of a copy of same;
- F. That the alcohol and drug testing provisions of the attached policy be implemented beginning October 1, 1994.

The above and foregoing order having ben introduced by Supervisor Phil Wolfe, the same was duly seconded by Supervisor James M. Hooper, Jr., and thereafter unanimously adopted by the affirmative vote of all five supervisors on this 22nd day of August, 1994.

SO ORDERED ON THIS 22ND DAY OF AUGUST, 1994.

# LEFLORE COUNTY POLICY FOR AN ALCOHOL AND DRUG FREE WORKPLACE

# LEFLORE COUNTY POLICY FOR AN ALCOHOL AND DRUG FREE WORKPLACE

1.00	AUTHORITY
2.00	DEFINITIONS
3.00	SCOPE
4.00	OBJECTIVES
5.00	POLICY STATEMENT
6.00	APPLICATION OF POLICY
7.00	CONFIDENTIALITY
8.00	ENFORCEMENT
8.01	SEARCHES AND INSPECTION
8.02	FITNESS FOR DUTY EVALUATIONS AND TESTING
8.03	URINE DRUG SCREENING, BLOOD AND/OR PLASMA TESTING OR SALIVA TESTING
9.00	TESTING REQUIREMENTS
10.00	POSITIVE TEST RESULTS
11.00	DISCIPLINARY ACTION
12.00	EMPLOYEE REMEDIES
12.01	CIVIL ACTIONS FOR DAMAGES AND INJUNCTIVE RELIEF AND AWARD OF ATTORNEY FEES
12.02	LIMITATION PERIOD FOR CIVIL ACTIONS FOR VIOLATION; RELIEF AVAILABLE; EFFECT OF COMPLIANCE WITH CHAPTER BY COUNTY; PRESUMPTION AS TO VALIDITY OF TEST RESULTS; ACTION FOR DEFAMATION, ETC.
13.00	ACKNOWLEDGMENTS
14.00	ACKNOWLEDGMENT/CONSENT FORM
15.00	EFFECTIVE DATE OF POLICY

# EXHIBITS:

ACKNOWLEDGMENT DRUG/ALCOHOL POLICY OF LEFLORE COUNTY

ACKNOWLEDGMENT PRE-EMPLOYMENT DRUG SCREENING CONSENT

EMPLOYEE CONSENT FOR DRUG ANALYSIS

# LEFLORE COUNTY POLICY FOR AN ALCOHOL AND DRUG FREE WORKPLACE

## 1.00 AUTHORITY

The Board of Supervisors of Leflore County, Mississippi, adopted this Policy for an Alcohol and Drug Free Workplace, pursuant to the authority granted Leflore County in Mississippi Code Sections 71-7-1 et seq. [1994 Supp.].

#### 2.00 DEFINITIONS

As used in this policy, the following terms shall have the meaning ascribed to them herein unless the context requires otherwise:

- 1) EMPLOYER shall mean Leflore County, Mississippi.
- 2) EMPLOYEE shall mean any person who supplies a service for remuneration or pursuant to any contract for hire to a private or public employer in this state.
- 3) EMPLOYEE ASSISTANCE PROGRAM shall mean a program provided by an employer offering assessment, short-term counseling and referral services to employees, including drug, alcohol and mental health programs.
- 4) DRUG means an illegal drug, or a prescription or nonprescription medication or any chemical substance, including alcohol, that either produces physical, mental or emotional change in the user, or one that is capable of altering the mood, perception, pain level or judgment of the individual consuming it.
- 5) ALCOHOL AND INTOXICATING BEVERAGE "Alcohol" means ethyl alcohol and "Intoxicating Beverage" means any liquid that may be legally sold and consumed and that has an alcohol content in excess of one-half of one-percent by volume.
- 6) DRUG AND ALCOHOL TEST means a chemical test administered for the purpose of determining the presence or absence of a drug or metabolites in a person's body fluids.
- 7) PRESCRIPTION OR NONPRESCRIPTION MEDICATION means a drug prescribed for use by a duly licensed physician, dentist or other medical practitioner licensed to issue prescriptions or a drug that is authorized pursuant to federal or state law for general distribution and use without a prescription in the treatment of human diseases, ailments or injuries.

像。 (1) 為。

- 8) ILLEGAL DRUG means any substance, other than alcohol, having psychological or physiological effects on a human being and that is not a prescription or nonprescription medication, including controlled dangerous substances and controlled substance analogs or volatile substances which produce psychological or physiological effects of a controlled dangerous substance through deliberate inhalation.
- 9) LEGAL DRUG means any prescribed drug or over the counter drug or medication which has been legally obtained and is being used for the purpose of which it was prescribed or manufactured.
- 10) PRESCRIBED DRUG A prescribed drug means any substance for which a prescription has been written by a licensed medical practitioner for consumption by the individual for whom it is written or ordered.
- 11) LOOK-ALIKE DRUGS A look-alike drug is a tablet, capsule, powder or liquid containing controlled over-the counter ingredients whose physical appearance resembles various prescription drug products which contain popular substances of abuse and are regulated under the provsions of the Controlled Substance Act of 1970, as amended.
- 12) ACT-ALIKE DRUGS Act-alike drugs are those chemicals not manufactured to closely resemble controlled substances, but which are promoted in the same way and which contain the same ingredients as look-alike drugs.
- DESIGNER (SYNTHETIC) DRUGS Designer (synthetic) drugs are those chemical substances that are made in clandestine laboratories where the molecular structure of both legal and DRUG/ALCOHOL POLICY illegal drugs are altered to create a drug that is not explicitly banned by the federal law.
- 14) PROHIBITED DRUG A prohibited drug is any drug which the use, possession, transfer, transportation, sale or storage thereof is illegal, or any other drug, including but not limited to, a prescription drug(s) used for any reason other than a legitimate medical purpose as prescribed by a licensed medical practitioner.
- DRUG ABUSE Drug abuse is the use of a drug or chemical substance for other than medical purposes which results in the impaired physical, mental or emotional well-being of the user.
- 16) DRUG MISUSE Drug misuse is the unintentional or inappropriate use of prescription or over-the-counter drugs or chemical substance which results in impaired

physical, mental or emotional well-being of the user.

To the state of

- 17) CONTROLLED DRUG Controlled drugs are those drugs or chemical substances placed on a schedule or in special categories to prevent, curtail or limit their distribution and manufacture as defined by the Controlled Substance Act, as amended, set forth in Mississippi Code, §§41-29-101 et. seq.
- 18) INITIAL TEST means an initial drug test to determine the presence or absence of drugs or their metabolites in specimens.
- 19) NEUTRAL SELECTION BASIS means a mechanism for selecting employee for drug tests that: (i) results in an equal probability that any employee from a group of employees subject to the selection mechanism will be selected, and (ii) does not give an employer discretion to waive the selection of any employee selected under the mechanism.
- REASONABLE SUSPICION DRUG AND ALCOHOL TESTING means drug and alcohol testing based on a belief that an employee is using or has used drugs in violation of the employer's policy drawn from specific objective and articulable facts and reasonable inferences drawn from those facts in light of experience, and may be based upon, among other things:
  - Observable phenomena, such as direct observation of drug use or the physical symptoms or manifestations of being under the influence of a drug;
  - ii. Abnormal conduct or erratic behavior while at work, absenteeism, tardiness or deterioration in work performance;
  - iii. A report of drug use provided by reliable and credible sources and which has been independently corroborated;
  - iv. Evidence that an individual has tampered with a drug and alcohol test during his employment with the current employer;
  - v. Information that an employee has caused or contributed to an accident while at work;
  - vi. Evidence that an employee is involved in the use, possession, sale, solicitation or transfer of drugs while working or while on the employer's premises or operating the employer's vehicle, machinery or equipment.

- 21) SPECIMEN means a tissue or product of the human body chemically capable of revealing the presence of drugs in the human body.
- 22) UNDER THE INFLUENCE For the purposes of this policy, "under the influence" means that an employee is affected by a drug, chemical substance or alcohol in any detectable manner. The symptoms or influence are not confined to those consistent with misbehavior, nor the obvious impairment of physical or mental ability, such as slurred speech or difficulty in maintaining balance. A determination of influence can be established by a professional opinion, a scientifically valid test and, as in case of alcohol, by a lay person's opinion.
- 23) DRUG-RELATED PARAPHERNALIA Drug-related paraphernalia as used in this policy means any material, equipment or items used or designed for use in testing, packaging, storing, injecting, ingesting, inhaling or otherwise introducing into the human body an illegal, unauthorized controlled or dangerous substance.

NOTE: The term "drug" is used interchangeably with the terms "chemical" or "chemical substance", or "alcohol" for the purposes of this policy.

## 3.00 **SCOPE**

All employees of Leflore County (full time, part time, or temporary) are subject to the provisions of this policy.

All such employees of Leflore County who unlawfully use, distribute or possess drugs, controlled substances, or drug related paraphernalia, while on County time or on County property, will be discharged. Illegal substances will be confiscated and turned over to the appropriate law enforcement agency.

Employees found to be unlawfully involved with drugs or controlled substances on their own time will be subject to disciplinary action, including discharge.

Employees with personal drug problems are encouraged to request assistance from the Leflore County Employee Assistance Program through the Personnel Department. Voluntary participation in the Employee Assistance Program will be treated on a confidential basis. While voluntary participation in the Employee Assistance Program usually will not involve disciplinary action by the County, such participation will not prevent the County from taking disciplinary action where warranted.

Employees undergoing prescribed medical treatment with a drug or controlled substance, which may alter their physical or mental

259

ability, must have their physician report this fact to the Personnel Director. It may be necessary to change an employee's job assignment while the employee is undergoing treatment.

May por a house product and the contract

#### **OBJECTIVES** 4.00

TO PROVIDE A SAFE AND HEALTHFUL WORK ENVIRONMENT FOR ALL 1.

J. Mark 19

- TO PROTECT THE WELL-BEING OF ALL VISITORS AND GUESTS. TO PROTECT THE WELL-BEING OF THE GENERAL PUBLIC. TO PROTECT ALL PROPERTY, COUNTY AND PERSONNEL, FR INJURY, DAMAGE OR LOSS.
  TO COMPLY WITH APPLICABLE LAWS, STATUTES AND REGULATIONS.

#### POLICY STATEMENT 5.00

- 1. The illegal use, sale, or possession of narcotics, drugs, controlled substances, or drug related paraphernalia, while on the job or on County property, will result in the employee's immediate termination. Any illegal substances will be turned over to the appropriate law enforcement agency and may result in criminal prosecution.
- 2. Employees who are under the influence of alcohol, or who possess, or consume alcohol on the job, have the potential for interfering with their own well being as well as their co-workers' and will be immediately subject to disciplinary action, including discharge.
- 3. Off-the-job illegal drug use will be proper cause for immediate termination of employment.
- Employees undergoing prescribed medical treatment with a controlled substance should immediately report this treatment to the County Personnel Director. The use of controlled substances as part of a prescribed medical treatment program is naturally not grounds for disciplinary action. It is important for the County to know such use is occurring, and failure to report such use may result in disciplinary action, including termination.
- '5. Employees using prescription drugs which are considered controlled substances, shall:
  - Inform the County Personnel Director prior to using prescribed drugs or medication on the job.
  - (b) Medication shall be in its original vial and shall be in the employee's name and shall have the doctor's name and the prescription number on the label, as well as the date of issuance.

- (c) Each prescription shall not be older than one (1) year of the date issued.
- (d) Employees shall only possess a reasonable amount of medication for a normal work shift.
- (e) The Employee whose name appears on the label of the vial shall not allow any other person/persons to consume the prescribed drug or medication. The employee shall not consume the prescribed drug or medication more often than as prescribed by the employee's physician and as set out on the label of the vial.
- 6. The County reserves the right to have its Administrator, Personnel Director, or the County's designated drug testing agency determine if use of the prescription drug or medication by an employee produces effects, which may increase the risk of injury to the employee, other employees, or the general public. If such a finding is made, the County reserves the right to restrict the work activity of the employee until such time as the County Personnel Director or the County's designated drug testing agency advises that the employee's ability to perform his or her job is no longer adversely affected by the consumption of said drug or medication.

# 6.00 APPLICATION OF POLICY

This policy pertains to illegal, controlled, and unauthorized drugs, alcohol, chemical substances, and employee assistance programs. For the purposes of the policy, the term "County Premises" includes all property, offices, facilities, land, buildings, structures, fixtures, installations, automobiles, trucks and all other vehicles and equipment, whether owned, leased, rented or used. Also, this policy includes all public properties, any other work locations or mode of transportation to and from those locations while in the course and scope of County employment or pay status.

### 7.00 CONFIDENTIALITY

- (1) All information, interviews, reports, statements, memoranda and test results, written or otherwise, received by the employer through its drug and alcohol testing program are confidential communications and may not be used or received in evidence, obtained in discovery, or disclosed in any public or private proceedings, except in accordance with this chapter.
- (2) Any information obtained by an employer pursuant to this chapter shall be the property of the employer.
- (3) An employer shall not release to any person other than the employee or job applicant, or employer medical, supervisory or other personnel, as designated by the employer on a need to know basis, information related to drug and alcohol test results unless:

The employee or job applicant has expressly, in writing, granted permission for the employer to release such information;

grand the state

- It is necessary to introduce a positive confirmed test result into an arbitration proceeding pursuant test result into an arbitration proceeding pursuant to a collective bargaining agreement, an administrative hearing under applicable state or local law, or a judicial proceeding, provided that information is relevant to the hearing or proceeding, or the information must be disclosed to a federal or state agency or other unit of the state or United States government as required under law, regulation or order, or in accordance with compliance requirements of a state or federal government contract, or disclosed to a drug abuse rehabilitation program for the purpose of evaluation or treatment of an employee; or
- There is a risk to pubic health or safety that can be minimized or prevented by the release of such information; provided, however, that unless such risk is immediate, a court order permitting the release shall be obtained prior to the release of the information the information.
- (4) The confidentiality provisions provided for in this section shall not apply to other parts of an employee's or job applicant's personnel or medical files.
- (5) If an employee refuses to sign a written consent form for release of information to persons as permitted in this chapter, the employer shall not be barred from discharging or disciplining the

#### 8.00 ENFORCEMENT

## SEARCHES AND INSPECTIONS

Leflore County reserves the right to conduct announced or unannounced on-the-spot managerial, supervisory, security searches and inspections of employees, persons and their effects (such as, but not limited to, lockers, baggage, briefcases, lunch boxes, food/beverage containers, desks, tool boxes, clothing and vehicles) for the purpose of determining if such employees are in possession, use, sale, transportation or concealment of any of the prohibited items and substances covered by this policy. All searches shall be conducted by or in the presence of the employee's Superintendent, Department Head, or member of a law enforcement agency.

Entry onto County property, job sites, or work locations as

بالإشالية

described in Policy constitutes the recognition of the right of County to search, inspect or test its employees for drugs or alcohol as well as search their personal effects, vehicles, tool boxes, desks, food/beverage containers, clothing and any other property of its employees while entering on or departing the premises of County as described in this policy.

FITNESS FOR DUTY EVALUATIONS AND TESTING

County reserves the right to require employees to submit to medical, physical or psychological evaluations or examinations at any time as a condition of initial or continued employment. Such examinations or evaluations may include, but are not limited to, urine drug screens, blood and/or plasma tests, saliva tests or other examinations or tests as deemed appropriate to determine the use of any illegal or unauthorized drug, alcohol or chemical substance to establish the employee's fitness for duty.

# URINE DRUG SCREENING, BLOOD AND/OR PLASMA TESTING OR SALIVA TESTING 8.03

Urine drug screening, blood and/or plasma testing or saliva testing may be used in any of the following situations:

- Initial employment physical examinations and evaluations.
- b. Fitness for duty examinations and evaluations.
- Return-to-service medical examinations when an employee returns to work from an extended absence, or illness in excess of thirty (30) days.
- When an employee's Superintendent or Department Head has a reasonable suspicion that an employee shows signs of d. of drugs or alcohol, or other articulable facts that would lead a prudent Superintendent or Department Head to be concerned about the employee's safety or the safety of others due to an employee's physical or emotional condition while at work.
- If an employee suffers an on-the-job injury, or following a serious or potentially serious accident or incident in which safety precautions were violated, unsafe instructions or orders were given, equipment or property was damaged, usually careless acts were performed or where the cause was due to the employee's failure to wear prescribed personal protective equipment while working on County property, or public property, or the violation of an established work rule.
- When an employee or person is found in possession of

suspected illicit or unauthorized drugs and/or alcohol, or when any of these items are found in an area controlled or used exclusively by designated employees.

. 1 M.

- g. Part of an overall search, inspection, or screening of an employee's work area, department or location of employment, to determine the use or detectable amounts of any illegal or unauthorized drugs, alcohol or chemical substances covered by this policy.
- h. From time to time on a neutral selection basis.

# 9.00 TESTING REQUIREMENTS

- a. Substances to be tested for include alcohol, amphetamines, cocaine, marijuana, opiates, morphine, codeine, and phencyclidine, as well as any substance listed in the Controlled Substances Act (Miss. Code, \$\$41-29-101 et. seq.
- b. Testing shall be performed by the designated County agency which is MEA MEDICAL CLINICS. Leflore County retains the right to designate from time to time qualified persons, firms, or agencies to conduct drug and alcohol testing under the provisions of this policy.
- c. All positive test results must be confirmed by a laboratory certified to conduct confirmation drug and alcohol tests.
- d. All employees who have a positive test, shall be furnished a copy of the test results by Employer, as herein provided.

# 10.00 POSITIVE TEST RESULTS

- a. Within five (5) working days after receipt of a positive confirmed test result report from the testing laboratory, the County shall notify Employee in writing, of this positive test result, the consequences of the positive test results, and the options available to the Employee.
- b. The employee may request and receive a copy of the test result report.
- c. Within ten (10) working days after receiving notice of a positive confirmed test result, the employee may submit information to the employer explaining the test results and why the results do not constitute a violation of this policy.

State in

100

2. 建新加工 1984 (1) 1.

d. If the employee's written explanation is unsatisfactory, the employer shall make a written report as to why the explanation is unsatisfactory. This report, along with the positive test report, shall be made a part of employee's medical and personnel records.

## 11.00 DISCIPLINARY ACTION

ALL EMPLOYEES OF COUNTY ARE SUBJECT TO THE FOLLOWING ACTIONS:

Refusal to participate in search; provide a urine, blood or saliva sample

Termination

Assessment & Evaluation Refusal

Termination

Positive test results

Termination.

NOTE: A positive on-site initial test may result in the employee being temporarily suspended or transferred. However, an employee may not be discharged, disciplined, refused to hire, discriminated against, or requested or required rehabilitation on the basis of an initial positive test result until it has been verified by a confirmation test.

# 12.00 EMPLOYEE REMEDIES

# 12.01 CIVIL ACTIONS FOR DAMAGES AND INJUNCTIVE RELIEF AND AWARD OF ATTORNEY FEE

- 1) A person alleging a violation of §§71-7-1 of Mississippi Code, which is the basis for this policy, (hereafter "this chapter") may bring an action for injunction relief or damages, or both in a Court of competent jurisdiction.
- 2) For the purpose of this chapter, damages shall be limited to the recovery of compensatory damages directly resulting from injury or loss caused by each violation of this chapter.
- 3) If a violation of this chapter is found and damages are awarded, reasonable attorney fees may be awarded to the person if the Court or arbitrator finds that the County has knowingly or recklessly violated this chapter.

4-14-34

- 12.02 LIMITATION PERIOD FOR CIVIL ACTIONS FOR VIOLATION; RELIEF AVAILABLE; EFFECT OF COMPLIANCE WITH CHAPTER BY COUNTY; PRESUMPTION AS TO VALIDITY OF TEST RESULTS; ACTION FOR DEFAMATION
  - 1) Upon an alleged violation of the provisions of this policy or the applicable law, the employee must institute a civil action in a court of competent jurisdiction within one (1) year of the alleged violation, or be barred from obtaining the relief provided for in subsection (2) of this section.
  - 2) Relief for violations of this chapter shall be limited to:
    - a) An injunction to restrain the continued violation of this chapter;
    - b) The reinstatement of the person to the stameposition held before the unlawful drug and alcohol testing, disciplinary action or discharge, or to an equivalent position;
    - c) The reinstatement of full employee benefits and seniority rights;
    - d) Compensation for lost wages, benefits and other remuneration to which the person would have been entitled but for a violation of this chapter;
    - e) Payment by the employer of reasonable costs.
  - 3) If the County complies with the provisions of this chapter, it shall be without liability from all civil actions arising from any drug and alcohol testing programs or procedures performed in compliance with chapter.
  - 4) Pursuant to any claim alleging a violation of this chapter, including a claim under this chapter in which it is alleged that the County's action with respect to a person was based on an incorrect test result, there shall be a rebuttable presumption that the test result was valid if the County complied with the provisions of this chapter.
  - No cause of action for defamation of character, libel, slander or damage to reputation arises in favor of any person against the County for having established a program of drug and alcohol testing in accordance with the chapter, unless:

Tender State

The English of States

علما

- a) Information regarded as confidential is released not in accordance with an information release form signed by the person or otherwise not in accordance with this chapter;
- b) The information disclosed was based on an incorrect test result;
- c) The incorrect test result was disclosed with malice; and
- d) All other elements of an action for defamation of character, libel, slander or damage to reputation as established by statute or common law, are satisfied.

## 13.00 ACKNOWLEDGMENTS

- a. Nothing in this policy shall be construed to guarantee or promise to any employee employment or continued employment with County.
- b. Nothing in this policy shall be interpreted as constituting any waiver of or limitation on County responsibility to maintain a safe and healthful workplace, or invoke disciplinary measures as herein provided.
- c. An employee with a confirmed positive drug or alcohol test will not be considered "handicapped" by virtue of that test result and anyone discharged because of a positive test result will be considered to have been discharged for willful misconduct.
- d. To the extent possible, confidentiality shall be maintained in all applications of this policy.
- e. This policy may be amended as necessary to meet the requirements of applicable laws, statutes or regulations as deemed appropriate by County.

## 14.00 ACKNOWLEDGMENT/CONSENT FORMS

- Acknowledgment Drug/Alcohol Policy Exhibit 1
- b. Acknowledgment Pre-Employment Drug Screening Consent Exhibit 2
- c. Employee Consent for Drug Analysis Exhibit 3

#### 15.00 EFFECTIVE DATE OF POLICY

The Leflore County Policy for an Alcohol and Drug Free Workplace, adopted the 22nd day of August, 1994, shall become effective and in full force and effect thirty (30) days from and after its adoption.

LEFLORE COUNTY, MISSISSIPPI, by and through its BOARD OF SUPERVISORS

WILLIAM J. STEWART / PRESIDENT

# ACKNOWLEDGMENT ALCOHOL AND DRUG TESTING POLICY OF LEFLORE COUNTY

By my signature, I (please print) \_\_\_\_\_\_, hereby acknowledge that I have read and understand the Drug and Alcohol Policy of Leflore County, which outlines the County's policy regarding the use or possession of drugs, alcohol, and controlled substance. I understand that the County requires employees to submit urine specimens to be analyzed for the presence of drugs. I realize that the presence of a detectable trace of any unauthorized substance is grounds for termination of my employment. I further realize that my cooperation is voluntary and that refusal to submit a specimen for testing is grounds for my termination.

I further understand, that a confirmed positive drug test or alcohol test will not be considered a "handicap" by virtue of that test result and that the discharge by employer because of a positive test result will be considered to have been done because of my willful misconduct.

I agree to cooperate and abide by this policy an understand that any failure to do so on my part is grounds for termination

EMPLOYEE	SIGNATURE	<del></del>	DATE	
•		•		
	•			
WITNESS			DATE	

**EXHIBIT 1** 

# PRE-EMPLOYMENT ALCOHOL AND DRUG SCREENING CONSENT

I, (please print) \_\_\_\_\_, hereby voluntarily consent to the taking of a urine and/or blood sample to be used for drug screening. I also authorize and give full written permission to the doctor, clinic, hospital or its agents and associates to send this specimen to laboratory for screening tests. I authorize these results to be given to County or its authorized agent.

I have been informed and understand that I retain the express right to terminate the taking of the urine and/or blood samples at any time I so desire and to leave the room without further delay.

I have been informed and understand that the test results will be released to County solely for the purpose of consideration of employment. I may revoke this authorization at any time (except to the extent that action has been taken in reliance thereon).

EMPLOYEE	SIGNATURE	DATE
		<del>-</del>
		•
WITNESS		DATE

**EXHIBIT 2** 

WITNESS

# 

**EXHIBIT 3** 

DATE

271

ORDER RECEIVING PROOF OF PUBLICATION OF LEFLORE COUNTY DELINQUENT TAX SALE

PROOF OF PUBLICATION	STATE OF MISSISSIPPI. CITY OF GREENWOOD.
(See ATTACHED)	Before me. Pam Doubling, a Notary Public,  of said County, personally appeared Beth Henderson Clerk of the Greenwood Commonwealth, a newspaper published in Leflore County, who, on oath, stated that the notice attached hereto was published in said newspaper for times, beginning  8-12 1944, and ending 8-12  1944, in the following issues, to-wit:  Vol. 98 No. 91 Dated 8-12 1944  Vol. No. Dated 19
	Printer's Fee \$ Clerk's Fee  Park Okalia Clerk  Sworn to and subscribed before me, this day of  August
	My Commission Expires Sept. 24, 1995

ລາລຸ

Greenwood, Miss., Friday, August 12, 1994 Page 12-Commony

Carlisle's Warehouse

August 13th starting at 10:00 a.m. sale is next door to Carlisle & Son Furniture, 306 East Johnson Street, Greenwood, MS. Lot of household items, furniture, tools, truck load of new bike parts. Antiques including very old wardrobe, trunks, dining room set and others. Cool tooler truck tool boxes to keep drinks cold while traveling. Big selection of vases, wearing apparel, ice merchandisers, one into not railer. Wide varity of items so don't miss it with a later on trailer. Wide varity of items so don't miss it with a later of the later

## 44 Automobiles

LINCOLN CONTINENTAL 1982. Good condition, \$1200 Call 453-9471. LINCOLN TOWN CAR, 199

MERCURY GRAND S MARQUIS LS, 1998 89. Loaded, power steer akes, electric windows/6 locks, tit, cruise, 92,000 ms excellent condition. \$600 Call 453-4093, after 5.00 g

CADILLAC FLEETWOO Deville, 1986, Fully loader owner, \$4000, Call 453-45 CADILLAC ELDORADO C vertible, 1971, 73k milest, white paint and top expel white over navy blue into runs and drives great, all tions. \$6500, Call 453-22 Greenwood, MS.

## 44 Automobile

CROWN VICTORIA

1989, automatic, ei \$50**00. Call 453-4** 

THUN E

# Public Notice

4

STATE OF THE PARTY OF THE	12. 心接触 化基础模型 经经验 自由。	Carrier Brown Stay	. CHANG SER OFFICE	minutesiale interest	S STATES	A SECTION AND ADDRESS OF THE PARTY OF THE PA
LEFLORE (said the undersigned Tax Collect	COUNTY DELINQUENT	TAY SALE	7 074200	20900200		⊸ाला € अध्यक्ष
THE PARTY OF THE P	Advisable Time to harden doch	and a server of the second	PAILEY	FLOVE A TOTAL COLUMN	FOR FOR ABOURTON	TO MALEY MEST.
L the undersioned Tax Collect	tor of Leflore County, Mis	ssissippi, in compliance	with Sec.	a. a. 7	1 206 MONTHER	ANTHONY
tion 27-41-65, 25-7-21 and 27-4	41-59 of the Mississippi	Code of 1972 as ame	nded, will	and the second second		
beginning on Monday, the 29th			continuing 094200	0401000	LOTS LOT 1	FLOCK 2 HALEY
from day to day for as long as			inty Court	90401000 FLOVD ET.IDL VX	1. 202 DOLGO	TION THE STATE OF
House in the City of Greenwood			SOUL OF THE PROPERTY.	L. W.	103 SHUELD	TLEY CARE
highest bidder for cash, all of the				Party of the Property Services	to the state of	
1993 taxes have not been paid	I, or so much as cue to	nereon .	004190	20100700	CY IN CASE	
PARCEL ID/UNER MANE	LEGAL DESCRIPTION	TUTAL A	MT DUE WE BAILEY	FLOYD T ET UN	RIM DELIGIT PA	TO CE LOT TO COT LOT
10114011200600	the said of the sa	161	and a figure of the same	Children with the Child	S GUEERI ELEO	LIEGE ELEGISTIES
ABSEY JOHN TYLER - DE PLY	ADDITION CLOSE	Z MILLIAMS	150,31			
See in a same one Williams El	- 100' K 100'S	the state of the s	DAILEY	1500300 February		87 BATA 18 10 10 2
	309 6 309 REAR BONIE	LANE	S CONTRACT	JANES & ESTATE	TOOM OF THE	SEM STEEL
10114020400400	20 PT OFF BOUTH END	LOT &	162.22. 773	The state of the s	一	PHONE TO SERVE
VUET CHAU BER	200 AVE M 22 AVE	1	40	- 44 - F- 14 - 14 - 14 - 14 - 14 - 14 -		
THE STATE OF THE STATE AND ASSESSED.	BLOCK S PERRES ADDIT	acrama v	096700	1500400		83 2 89 ELDCK/4.70
BURCH ALBERT & DELORES	PART 1 212 VALLEY BRIVES	T GUED		JAMES K ESTATE	OF ITTA BOOK	
A STANSON AND SECURE AND SECURE OF THE	212 VALLEY DRIVE	The Part of the Pa		THE PARTY OF THE PARTY OF	408 CLEVET	
08510020400400 75	LOT 4 BLOCK TO BOULEY		112 18		- E	TOTAL
ZAMORA DANILO ET UNITE	ARR W TOR 1 Million William	A SUM AND VALUE OF THE SAME		LLIAN C ET LO	PLOT 1 LAND 1	HANE ADDIALOGE ASSET
<b>建建设</b>	115 EAST CLEVELAND		2		301 MESTAN	ALRIN ME
ADDEV JOHN TYLER ET INC.	ADDITION 50'X180'		. 144.73 GARAGE	TO ANY	A SOC AMERICA	<b>A</b> 30 mm
With the cold bearing to	A STATE OF THE STA		A CONTRACTOR OF THE CONTRACTOR	A STATE OF THE STA	100	179
1000010000100010001	LOTS 4 & 5 BLOCK 5 S	The state of the s		ILLIAN C ET UN	28 OFE	SITE LOT I PLOCE S
ABERNATHY JEANNIE & BOY CIT		Series Est		1 1 1 1 1 1 1 1 1 1 1 1 1 1 1 1 1 1 1	303 HEST 361	ALRIN
04731031200400 211	LOT 11 BLOCK 11 LANE		286.47		C X X	7.2
ADREM OT IS ET ALX PROPERTY OF THE	Artifician was and		ALC: N	*************************************		1 23
10632010200800	LOT PRISING SUN ADD	ITION NO 1 . C. South	217.43 BAKER	EDMARD ET LE	AND IN THE	PORTE MYON STORY
ADDISON JAMES JR ET LE	TIOS CHAMPAGNE STREET	19/1.1		A CONTRACTOR OF THE PARTY OF TH		
4	マード かいまかんかい			040100500	LOT 48 ANIA	LAIE EAST SEE PART
10114021000400	LOTS E 4 3 LESS 40 F		30.00	EMMA	60 × 1 20	EDY DRIVE
ALDRIDGE SHERMAN	FT NRS DESC IN DB 16 BLOCK 7 LESS PART DE		Creative Control of the Control of t	000000000	400	7.70
Belling in the Belling Harris	PAGE 490 PERBLEB ADD	LTION	BAKER	JOHN MAYNER THE	ALL RUSSELLES	TO DE LEGIS DE SHI
The following March Commercial	DOES NOT INCLUDE LOT	<b>ez</b>	With the state of		HIGHAN	THE M 1/2 OF THE
10015040500500 18	LOTS P & 10 BLOCK 9	MOTONITTING	To subtlative		54 T/8	TENESTICO
ALLEN BARBARA	ADDITION	EAST-	200	000000500 7574		LAND STRUMENTE
08510043700500 -879	BO OFF THE HEST PAR		MOONE	YHAM MILLIAM A ET U	IN DO THE	12 OF NW 1 PRINCE
APPOS JACK EARL (TRUSTED TO)	BLOCK 24 DESC AS TRA	CT NOT THE SECOND	1		LESS POR	384 636 T39 R2M
III LANGUES	DB228 PG 679 DOUGLAS	APPLICATION OF THE PROPERTY OF	A STATE OF THE STATE OF	COLUMN TO SERVICE STATE OF THE PARTY OF THE		
AND MAKE THE PROPERTY OF	311 GEORGE	THE PARTY OF	TATE TO THE PARTY	MATTER STOROGOOD	DD 74 PG	DOD IN SHIP LOT THE
OGE 10043700400 TRIBLES	PART OF LOTE V a 10				The John Po	LESS / AT A SECOND
AMOS JACK CARL TRUSTER	DOUGLAS ADDITION	No. of the last of		A PORT OF	LESS FOA	
DO A AND THE REST OF THE PARTY OF THE PARTY.	7.21/. × 50: ×4.		Con Contract and Marie	Season Language March	CONTRACTOR OF THE STATE OF THE	A DESCRIPTION OF STREET
10114010400400	LOT 2 BLOCK 4 MILLIA	MS TO THE RESERVE OF THE PERSON OF THE PERSO		OZ1200300 MA	SO FT OFF	EST END COT IS BLOCK
ANGLEY JAMES E	ADDITION THEOR PROS	a-man	AMPRICATE THE MET	47 T. S.	Mark Walter	

			Victorial Control	
JAN.	To the same			The second secon
			property and the second	The state of the s
les	44 Automobiles	44 Automobiles	44 Automobiles	45 Auto Parts 12 14 CS 44 2
	CROWN VICTORIALX, 1989.	NOVA, 1976. Runs good.	DODGE DIPLOMAT, 1988.	CAR STEREO. Amps, woof-
	Excellent condition, 62,000 miles. \$7400, 453-1463 (work)	Body in good shape, \$800, Call ( 455-2034, deditions shape) (1997)	Only 30,000 miles. Wife's car. Extra clean. Air. tilt. cruise.	ers. Installation. Boss-JBL-
CAR, 1991)	or 455-9322 (home)	OLDS '98 BROUGHAM,	\$4500. Call 455-3616.	Urban—JVC. Greenwood Electronics Center, 601 Main.
grey leather, Priced to:	CAMARO, 1993. Black/ smoke, 6 cylinder, 160 HP.	1983. Electric sun roof, 80,000 miles, clean, good condition.	NISSAN STANZA XE, 1987. Automatic, A/C, new tires.	FOUR 15 Inch Toyota plu tire rims, \$50, Call 453-3588 or
night 1	T-tops, auto, A/C, CD, electric door & windows, driving lights,	\$3000. 455-5478, after 5 p.m. OLDS DELTA 88 ROYALE,	power steering/brakes. \$3100, Call 455-6128, after 5:00 p.m.	453-9208.
RAND	touring tires & sports rims, tilt	1989. Loaded, \$5000. Call 455-3991.	BUICK RIVIERA, 1992. Excel	FOUR BRIDGESTONE Radial tires. Size P225. 75 or 15. \$50.
LS,	wheel, leather trim pkg., door moldings, rear defrost, 22K ml.	A mineral distribution of the	lent condition, 40,000 miles,	Call 455-1453, after 6:00 p.m.*
ver steering	\$14,300. 455-331\$ 684-0.11. CAPRICE CLASSIC, 1975.	OLDS DYNAMIC 88, 1964, 4 door, 1 owner, straight rust free	leather Interior, \$16,500, Call 455-1913.	46 Farm Equipment
2,000 miles 3 on. \$6000	AM/FM casselle w/ampt	Texas car, 75332 documented original miles, new paint, very	BUICK LeSABRE, 1990; Gray, loaded, Serviced every	& Supplies 14 14
er 5:00 pure	alarm original 400 engine. dual exhaust ox running	good original interior, 394 cui	3000 miles: Ex. condition	JOHN DEERE model A tractor, with cultivators and 3 pt. hitch
ly loaded, d	cond. \$1695 Mmt. 455-3559	tic, power steering/brakes; cold A/C, AM radio, owners	\$6600, 453-4441 or 453-7522.	attachment. \$1200. 453-3324.
II 453-4558.	luxe, 1941, 2 door, town sedan,	manual, protect-o-plate:	lais, 1987, 4 door, fuel injected,	MOLDED FOAM Rubber, Tractor seat, 721
k miles, new	vested. Reduced to \$6000.	\$3500. 601-453-2882, Green wood, MS. 4-40-6-28-2-28-2-28-2-28-2-28-2-28-2-28-2-2		Carrollton was to the state of
proesinterior,	CHEVROLET BERETTA.	OLDSMOBILE CUTLESS, 1983, 95,000 miles, very clean.	\$4000, 455-1993, after 5 p.m.	MOVING?
453-2882		good condition \$2500 or host	owner."air. \$2900. Call	it with a classified ad. 453-SOLD. (453-7653)
	THAT STATE	Thombo me age and until	453-4556	the state of the s
	Carlo Markon	The your beat and the second		Charles of the second
-1-01	- wester the second second	The second of the second	The state of the s	[[] [18] [18] [18] [18] [18] [18] [18] [
LOTS & W	BLOCK IS HALEY MEET BUILD	91.23 06209011901200 (kg)	N 1/2 LOT 8 BLOCK I NE	
END ADDITIO	Marie and the state of the stat	BOYKIN GLENDA D	ADDITION	ST ADAMS 220.96
LOTS LO	Me BLOCK 2 MALEY SALES	08510043101400		
202 DOUGLAS 103 SHANGLE	ALEV 112 MERINGLE WALLEY	BRADY ETHEL LEE	THERE OF BLOCK 1 JOHN	500e
1	The second secon	and an extremely designation of the		The state of the s
RIM DEING P 2 GREER) B C	E-CORNER OF SIP TIP TO PART OF LOT T OF LONG TO DOLLEGE SUBD UESS D TO TIP RIN	09417000002000 BRASEL JONESY R & S		DB 230 PG
M F Bord	27. R2 & 02 M 000 ( 0 0 1 1 1	195 "A HIVING WEND SALE	134 3 304 6	TO THE PERSON OF
69 K 100 E	A SEMA COMPANY COMPANY	BRAZIL HILLIAM M	JONES ADD	HADISON 151.547
	Sec. : ex ELOCK   TOWN   1	09619020200900	IN DE 217 PG 656 AND	H TO DESC. 30 THE TO SALE TO SALE
OF LITA SE		An er mingensker Min	817 T19 R1W	The second secon
LOT	AL PER SIGNATURE	The state of the last of the state of the st	TALL OF THE OFF LEGT CAN I	or in market and the contract of the contract
SLOCK BURG	CLAUGIN	Land to the second second to the second	60 MADISON JONES ADDI	TION of Street of the Property of the Party
20 × 1005	CHANGIN COLORS AND COL	45.59	LOT II BLOCK & MALEY	THE BLOOK OF THE PROPERTY OF T
DO MEST OF	BAIR IN	10114021200400	BO' OFF HEST END LOT	BLOCK &G
S		BROWN ESTELLA	505 AVE L	AV III DE LA TATALLA DE LA TAT
AND 12 PR	MOST COLUMN TO THE PROPERTY OF	08411032100500	THAT PART OF LOTS BS 4	Se DESC BY 1 357.09
LOT 45 TO	UN A E EAST BUR PART THE STATE OF THE STATE	201.98 BROWN ROY L ET UX	DESC IN DB 122 PG B7 E HADISON JONES ADDITION	LOCK (#1)
1 ACRE 9 H	THE ME CONNER OF THE !	न्य किन्द्राक्षण अस्ति । 78.14 स्थापित स्थापित ।	CALLETT THE LAND LES	
HIGHMAY TO	BE IN DO 194 PRINTED	10015020500600 BROWN ROY L ET LDX	50' OFF HEST SIDE LO DB 138 PG 334 SLOCK I	1 5 DESC 18 11 17 7 265.02
S4 T19 82	AND IN SM 1/4 DESC 1	251.69	412 COLLEGE STREET	SET DOD VICE OF THE SET OF THE SE
N 1/2 02-	54 535 119 RZM	08510040300500	PART OF BLOCKS 10 8	13 AND LAND
PARCEL CV	AND IN SM 1/4 DESC ATT	122.64	YAZOO RIVER IN SECTION OF BLOCK 13 - BETWEEN	DIAL LOT S.
207 PG 33	BE ING A 2085 M ATOMINED	ev legell		
A RESE ROA		0830804000606	A LOT 100 PT X 150 F	TIN BITZ DATE TO THE TOTAL TO THE TOTAL TO THE TOTAL TO THE TOTAL TO THE TOTAL
S Jeo MADISC	DO ES ADDITION AND VOIN	+31	GOOM THE PROPOSES BROWNIN	O CUBO SO

<u> </u>		Same and Same and All Control	Solve State Company	38.1 A	Wall 1997 Miles 199	व्याप्तिकार्वा वर्षः अस्तिकार्वाः
. 0	(0015010800400 / \$477	100 × 100 × 100 × 2	THE PARTY OF THE P	BALL NARGARES	Will be Ventral	1/1 AF MI/1/4 SH
	ARNULD JAMES & J. LOS	127 LONGING			TER	11
€ <b>;</b>	10015040700300	COT 7 BLOCK 20 MIT	TINGTON	09411030701900	TY STATE	Lica Marschaod 1
	ARNOLD JAMES R	ADDITION SZS MCGEE	was taken in the same of	BANKS ANTHONY H		W-4-5154
	7	The state of the s	Participation of the second of	06308040101400		BROW SUBSTITUTE
	ARNOLD JAMES R	LOT O DESCRIBED IN	TO MADISON THE TAX A SECURITION OF	Y BANKS HENRY E		IN COMMENT
	77	JONES ADDITION	05 & 707 AVE	10016010901000		S. TO LESS TO FT &
	de la faire de la faire de la faire de la faire de la faire de la faire de la faire de la faire de la faire de	NATH 180		BANG HERMAN	AN AN AN AN PROCK 22	SOURCE A MEIGHT (6), (
	10015012500000 TAN	33 FT OFF SOUTH END		10016010200800	A PAGE 1	Lors 9 1 1/2
	- 4.71. / DAVE	Cathallian Son M Borbert and the		The second strategies,		DC. MAUSTIN & HRIGHT
	ARNOLD JAMES R ET LOS	LOTS 11 8 12 LESS 3	AME ARREST COME COME PARTY TO A CONTRACT OF THE PARTY OF		pod syrio	NG PARTY OF THE PA
3		323 & 321 M SCOTT		07620040301600	de la companya de la	END LOTATE
	10015012400000 - 32 72			BARLON JOSEPHIA	MAPPLE AND THE LAKE	AND I TOM
	ARNOLD JAMES R ET UN!	MCSHAME ADDITION		10114022300000		
1	10114022000900	BOPT OFF EAST END L		The Control of the	1/42 8/4077 (S) \$35 880	0
	ARNOLD JAHES R ET UN	MADISON JONES ADDIT	100	BARNETT ALBERTA	UF 20 E	EASTLANN ADDITION
	81 Y 18	TO 4 TO ST. CHARL		10016013300600		DO NO SHANEL
10.0	08504040800000041 3079 X ASSMORTH JIMMY 0 RT 10	ADDITION 65' K 200	FORD-HARRIS 174.38	BARR CHARLIE	Amp (110x	<b>一般を持ちなっています。</b>
4 2	9941904090400	ADDITION 468 'N END 209 TENTH STREET'S 209 TENTH STREET'S END ADDITION 2014 END ADDITION 2014 207 NITCHELLAND 2014 END SO'N 128			<b>外翻译的 有形式社会社会</b>	
Sec. 15.	ASKEN DORIS & TOTAL	END ADDITION		10014030801300	TARRESON - ANTONO 1 1 1 1 1 1 1 1 1 1 1 1 1 1 1 1 1 1	
C St	Brasica de la	30 × 128		0841107070740		
	07619020100010 AM	PART OF LOT V LESS	PG107 OF THE ENGLASTIC MINE	BARRENT INE JAME		
		LOT 2 SUBD GREER CO		00126000000000 BASSIE CARROL	DE TANTE SEA TEO	
	09619010401800 William K	Sie Tip Rim 22 x 67		09619020201116	THE STAIP	
	ASSOC FINANCIAL SERVIC	405 BIRCH STREET		BEAL KENNETH C	TANTONE TO 3 ACRE T	RATAND HEST OF THE
3 374 3	09318000000110	ALE OF THE M 1/2 LY			LOT 3 GA	CONTROL FOR CUMPILLETON
13.6		818 TIP R2M	The Contract of the Contract o	09620031001600	F-F-State Control	HALEY NEST END
	AUSTIN FAY E ET UX LES	SE WRIGHT ADDITION	24 AUSTIN 4 - 18 14 1904/4 405.26	BEAL KENNETH C	JE ADDITION	100
100	4.7	POZ YAZOO AVE	THE STATE OF THE S	09619020201200 BEAL KENNETH ET	46 ACRE	SIP TIP RIM
	10016011100400	LOTS 1 8 2 BLOCK 24 SE, MRIGHT ADDITION AGE POLICE POI LEFLORE NOT YELL	AUSTIN & 165.46	Approximate the same	OCH TERMENT TOTAL	16 A 17 BLOCK
		ر ده اداده این معالیداده و دارد دارد میشانده <mark>این و میشم.</mark>	and a contract of the contract of the contract of the contract of the contract of	BEAL KENNETH ET	LOX GREER AD	
	09618000000220	A 5.0 ACRE PARCEL O PART OF TRACTS I & DB 279 PG 273 LESS	II DESC IN A LANGE	09620021000600	LOTS 1	14 BLOCK 1 GREER
	72.27	PLOTTED INTO AUSTIN	SUSSO SAME TO SEE STATE SAME	BEAL KENNETH ET	300 GAMM	
1000	0961800010010 <b>0</b>	LOT I AUSTIN SUBDIV	3. 大多数型的 1921年6年7月 17 17 17 17 17 17 17 17 17 17 17 17 17	09620031001700	ET LOT 32 ADDITION	
	AUSTIN LEE	225 X 135		West 20 1 1 29	40° × 1.	
4.5	09418000100200	PIPE AND A COMMON AND AND AND AND AND AND AND AND AND AN	ISION PART 1 57.60	13336000001014 BECKHORTH LEE	ON ET ADE	MUFORWER RIB SCHLATEL
1. 100%	AUSTIN LEE	75' X 100'	"我们的"的一个人,我们就没有一个一个	2011	30 St 118	11083 × 125
	09618000100300	LOT 3 AUSTIN SUBDIV	ISION FART 1 67.64	09620020601000 BELL LELIA M	A PARTEL	LAND DESC IN DB
	07618000100400	75' M 100'	ISION PART 1 27 1 57.6	Marker bass die 200	101 AL	1
	AUSTIN LEE	LOT B AUSTIN SUBDIV			THAT P	OF A HORTH OF STATE
	AUSTIN LEE	75. X 100	is aut in the	muzio Historia	ADD AVE	
	09618000100600	LOT & AUSTIN SUBDIV	ISION PART 1 4 ST.	10124040100500	LOT et l	REVIEW ADDITION WO 3
	09618000100900	LOT 9 AUSTIN SUBDIV		DUNU DANNET	819 OUA	RAIC TRINES
	AUSTIN LEE	70 X 120 F	VISION PART & ST. 6	08510022700200 6 BOND BARRY KEI	LOT 6 II	160 X 149 X IRREGI
.,,	09618000101100	TO N 125	7.00	district the second	302 HES	PRESIDENT
	09619000101200	LOT 12 AUSTIN SUBDI	VISION PART 1 67.6	08509042500600 BOND JANE T	95' OFF	EAST END LOTS 5 & 6.
1. 1	09618000101300 275	LOT 13 AUSTIN SUBDI	VISION PART 1 57.6		BLOCK	COMPROVED ADDITION
14. 4	AUSTIN LEE	76' N 125" CON	A Committee of the Comm		ACC MES	SHINGTON
	AUSTIN LEE	75 X 125	/ Trains	BOONE HILLIAM	LOCATED	PTUT ME LANGE IN
17	09618030100310	A TRIANGULAR SHAPEI	TRACT OF	1.17	633 PM 3 830 T20	The second second
	A CHARLES	SH 1/4 BEING A PART	OF TRACT II	08401010600110	A LOT S	A 115" STIUATED THE
	13000	SIB T19 RIM (60'S )	( 80 S X IRRE)	BONIE MARK L ET	LOC 31 7 DESC	N D8 254 PG 128
	AUSTIN LEE	CORNER OF THE NE 1	THE NA 14.9		i ilimoli e iev	The sales
		PLATTED IN AUSTIN S	ABD PART 1 1 1 PROPERTY AND	08509010806800 BOHLIN JAMES E	ET UX	MITYCE & 10-MEON STEED
	09619020100110	A TRACT OF LAND IN	THE NE CORNER 10.2	1	813 TA	OR DRIVE
		TRACT II DESC DB 27	79 PG 273	10114041302800	A STATE OF THE ADDITION	BLOCK 16 MAGNER SOUTHE
the Asia		370'8 X 228'8 X IRF	E8		* * * * * * * * * * * * * * * * * * *	
1 a N a 1 a 2	and the state of the state of		NO CONTRACTOR OF THE PARTY OF T			
Y	TO THE REAL		THE RESERVE OF THE PERSON OF T			
78546 1370.00		The State of the S	TO THE STATE OF TH		A Property A	Link
	The second second	62.74	VISION PART I 57.6  VISION PART I 57.6  VISION PART I 57.6  OTRACT OF SERVICE OF THE TOTAL OF TH	1		
<i>Y</i>	•		and the same of th		Manager Agent and a	
		The second secon	·		The second second	E A STATE OF THE S

<b>K</b> et e i		· 如此的 1000 1100 1100 1100 1100 1100 1100 11		THE WASHINGTON	S. Santia Santa	775
C CE IN L	EAST OF DUTYER	TST & FITTE	BURDEN ROSAL M	THE NEW TOWNS AND AND AND AND AND AND AND AND AND AND	and bonness bon	a/ə
	A The tare and a second second second	An among contents are	10114021001300	LOT LESS PART SOLD	ERIO DESC	
	per food to	11 (1 di 100 di	BURFORD RAISON ALLAN	IN DEED BOOK OF PAGE	ERIO DESA SATE POR A S	442.2 At .
LOT DROS	des stedivision	200.0	10015011901700 BURIOEAD RICKY	LOTS 19 & 20 BLOCK 4	E 1/200 V. BH. C. 40.4	
10.21 (131.3	Acres Sales in the	etca and arrest	in drings is an and	ADDITION	Carried States of the Carried States of the	<b>m</b> /2
MIN CO SOU	# END LOTS 7 & 0 -	12 - 13 13 14 15 15 TOTAL TOTA	10114041001300 VE	LOT 2 BLOCK TO MAGNER ADDITION 50' X 100		•
Cor s alor	LOTE 9 6 E 1/2	WO 162.43	10114041001400		SOUTHEASTY NEW 27 67 67 67	Alan San San San San San San San San San S
BOOK AND THE	K. an	A CONTRACTOR OF	BURNHEAD RICKY	SO' H 100	A TO SECURITY OF THE PARTY.	arej.
100 OF			10529000000700 BURSE ROBERT	A LOT CONTAINING S 1 IN H 1/2 OF H 1/2	ACRES A TOTAL STATE OF THE STAT	
NIVE LOT	ADDITION		10016041001900 30	LOT 69 TERRACE GARDEN	ADDITION 184.	told actions and
GONES ADDI	LOCK 75 MADISON		BUTLEN CARL T GESSEL	LOT 3 MESTGATE SUBGIV	ACCE AND TO THE PROPERTY OF THE PROPERTY OF THE PROPERTY OF THE PROPERTY OF THE PROPERTY OF THE PROPERTY OF THE PROPERTY OF THE PROPERTY OF THE PROPERTY OF THE PROPERTY OF THE PROPERTY OF THE PROPERTY OF THE PROPERTY OF T	
LUT 20 EL C	EASTLANN ANDITIO	m _ 0 p 29.90	BYRD MARY L	122 KENNEDY ORIVE		
ADDITION	NG SHANE	72.61	BYRD HADE ET LIN	LOT 6 8 5 FT OFF MEST LOT 6 BLOCK 6 JOHNSON 304 8 304 YOUNG	SURVEY ADD	1 1 1 1 1 1 1 1 1 1 1 1 1 1 1 1 1 1 1
\$1.00			10114041000300	LOT 12 BLOCK TO MAGNET	SOUTHEAST PARTY AND AND AND AND AND AND AND AND AND AND	
TAREST TO THIN SATES TARESTE BRADE		466.56	10114041000400	ADDITION ADDITION TO MAGNET	SOUTHEAST A COLOR	
100 - 22 - 67 20 - 10 B. C	AVIA DITT OF		CO C INVESTMENTS L	Y 100 1 100	7737-11-1201	**************************************
TRACT OF I			101 4041000500 WILLIAM	COT TO BLOCK TO MADE	some street and the	
I I THE PARTY OF T	A STATE OF THE STA	2.0	10114041000600	CARGO IN FOL A BROCK ID MYCHEN	EQUINEAST POPULATION 30.3	
PARTER PROME	MO EAST OF THE MEAN AND MEST OF THE PART OF TY BEING A PART OF COLLEGE SUEDIVISION	Remarks a common of the	10114041000700	ADDITION CONTROL OF THE CONTROL OF T	SOUTHEAST 30.3	
	(A) 10 (A) 10 (A)	THE STATE OF THE S	C J C INVESTMENTS L.P	DO' N 100		
1. 1. 1. 1. 1. 1. 1. 1. 1. 1. 1. 1. 1. 1	TA HALEY HEST END		C J C INVESTMENTS L P	LOT 7 BLOCK 10 MAGNER ADDITION	SOUTHEAST 30.3	
FEG. 1	BIS TIR RIM	77.32	10114041000900	LOT & BLOCK TO MAGNER	SOUTHEAST 30.3	9 1 480
GREEN AND TO	ON	الأحداد الما الما الما المسائلة والمؤلفة والمؤلفة المؤلفة الم	G J C INVESTMENTS L.P	80. X 100		e vid late. Tarakan
	14 ELOCK 1 GREEN	380.77	C J C INVESTMENTS L	ADDTION AND	SOUTHEAST 15 CO 1915 30.3	Property of the second
300 GAPTIA	HALEY HEST END	140.52	10114041001100 C J C INVESTMENTS L.P.	ADDITION	SOUTHEAST 30.3	9
900 H 14	it iskinin one compet	made infants	10114041001200	20, X 100,	SOUTHEAST 77 - 30.3	3 1 1 1 1 1 1 1 1 1 1 1 1 1 1 1 1 1 1 1
S S S	TRACT OF LAND LYIM FORMER R B SCHLATER ERTY IN THE SE 1/4	離りがすい おもみほど	C J C INVESTMENTS L.F	ADDITION SO X 100		
PARTEL	LAND DESC IN DB C SELTTLERS NAP	194.07	C J C INVESTMENTS L F	LOT 28 BLOCK 10 MAGNI SOUTHEAST ADDITION 50 X 100		
10) 41	is	District District	0 1 0 10000000	LOT 27 BLOCK 10 HAGNE	C SOUTHEAST	2.9
MIGHMA / EQ	OT 6 NORTH OF STATI		STATE OF THE PARTY	60. N 100		
AUC ST	VIEW ADDITION NO 3	2 target 469,69	C J C INVESTMENTS L	ADDITION SO'N 100'		
115	X IRREG		· · C I C THURSTMENTS (* 1	LOT 25 BLOCK 10 MAGNE	R SOUTHEAST	
302 MES PRE	ERIDENTA O. H. 149. H. INSERT P. HOMELY HIGH AND		10114041001900	LOT 24 BLOCK 10 MAGNE	R SOUTHEAST 1 30.	<b>b</b> 12
85' OFF EAST	F END LOTS 5 & 6 D BOOK 183 PAGE 308	358.16	C J C INVESTMENTS L	ADDITION	R SOUTHEAST AND THANKS SO.	
BLOCK INTER	T END LOTE B & 60 BOOK 183 PAGE 308 BROUGH, ADDITION SHINGTON FRACT OF LAND TO THE LEVER IN THE NE 1/4 R 14/28 R 14/28		10114041002000 C J C INVESTMENTS L	ADDITION 50 K 100	SHALL STATES	
AN O. C.	E TRACT OF LAND	E117	10114041002100	LOT 22 BLOCK 10 MAGNE	R SOUTHEAST HOLE GALL SO.	n
630 T.0 12E	N IRRED		10114041002200	LOT 21 BLOCK 10 MAGNE	R SOUTHEAST 20.	
A LOT	115 ST TUATED 18-U	172.30	C J C INVESTMENTS L	DOLLION	The state of the s	
FREDEFICK S	BDIVISION	dikrisita era 💮 🗀 😙	10114041002300 C J C INVESTMENTS L	ADDITION ADDITION BO' X 100	R SOUTHEAST SO.	
LOT 37 ML	CE E JOHNSON BURDA	Perenante 196.14	10114041002400 C J C INVESTMENTS L	LOT 19 BLOCK 10 MAGNE	R SOUTHEAST 90.	
eletty TATOR	PRIVE DVANCTORES	panang wild i	10114041002500	LOT 18 BLOCK 10 MAGNE	R BOUTHEAST SO.	ig.
ADDITION A	The second secon	Medical and a second and a second	C J C INVESTMENTS L	ADDITION / SON A SON		
			mulini yazara		THE RESERVE OF THE	
		And the second s	10114041002200 C J.C INVESTMENTS L 10114041002300 C J.C INVESTMENTS L 10114041002400 C J.C INVESTMENTS L 10114041002400 C J.C INVESTMENTS L 10114041002500 C J.C INVESTMENTS L	The state of the s	R SOUTHERST AND ROLL SO.  A THE PROPERTY SO.  R SOUTHERST SO.  R SOUTHERST SO.  R SOUTHERST SO.  R SOUTHERST SO.  R SOUTHERST SO.  R SOUTHERST SO.  R SOUTHERST SO.  R SOUTHERST SO.  R SOUTHERST SO.  R SOUTHERST SO.	Paris
						de comperto de
<b>*</b>	18 mg - 18 mg - 3.	Singa - Lisantin Line & S	2000 (1000) 2000 (2000) 2000 (2000)			
	and the second second		The state of the s		HATTAGE SHAKES	

Public Notice    Julician continue   Company		The State of the S	in the second	Apple t	AND THE PROPERTY OF
DISCOLLEGICADO C J C INCESTRUTTS L. P DO Y K 100 C J C INCESTRUTTS L. P DO	NA TANK TO A THE REAL PROPERTY.		1.4	fi Service de la comp	N. W.
DISCOLLEGICADO C J C INCESTRUTTS L. P DO Y K 100 C J C INCESTRUTTS L. P DO					
DISCOLLEGICADO C J C INCESTRUTTS L. P DO Y K 100 C J C INCESTRUTTS L. P DO					
DISCOLLEGICADO C J C INCESTRUTTS L. P DO Y K 100 C J C INCESTRUTTS L. P DO			A STATE OF THE STA		
LOT IT RICKS IN MARKET SUPPLIES.  C) C INVESTMENTS L.P.  C) C INVEST	Public No	otice	The state of the s		
COURSEMENTS L.P. COT IS ACCUSED NUMBERS SOUTHEAST  1014001100000 C.J. C. INCESTREMENTS L.P. COT IS ACCUSED NUMBERS SOUTHEAST  1014001100000 C.J. C. INCESTREMENTS L.P. COT IS ACCUSED NUMBERS SOUTHEAST  1014001100000 C.J. C. INCESTREMENTS L.P. COT IS ACCUSED NUMBERS SOUTHEAST  1014001100000 C.J. C. INCESTREMENTS L.P. COT IS ACCUSED NUMBERS SOUTHEAST  1014001100000 C.J. C. INCESTREMENTS L.P. COT IS ACCUSED NUMBERS SOUTHEAST  1014001100000 C.J. C. INCESTREMENTS L.P. COT IS ACCUSED NUMBERS SOUTHEAST  10140011000000 C.J. C. INCESTREMENTS L.P. COT IS ACCUSED NUMBERS SOUTHEAST  10140011000000 C.J. C. INCESTREMENTS L.P. COT IS ACCUSED NUMBERS SOUTHEAST  10140011000000 C.J. C. INCESTREMENTS L.P. COT IS ACCUSED NUMBERS SOUTHEAST  10140011000000 C.J. C. INCESTREMENTS L.P. COT IS ACCUSED NUMBERS SOUTHEAST  10140011000000 C.J. C. INCESTREMENTS L.P. COT IS ACCUSED NUMBERS SOUTHEAST  10140011000000 C.J. C. INCESTREMENTS L.P. COT IS ACCUSED NUMBERS SOUTHEAST  1014001100000 C.J. C. INCESTREMENTS L.P. COT IS ACCUSED NUMBERS SOUTHEAST  1014001100000 C.J. C. INCESTREMENTS L.P. COT IS ACCUSED NUMBERS SOUTHEAST  1014001100000 C.J. C. INCESTREMENTS L.P. COT IS ACCUSED NUMBERS SOUTHEAST  1014001100000 C.J. C. INCESTREMENTS L.P. COT IS ACCUSED NUMBERS SOUTHEAST  1014001100000 C.J. C. INCESTREMENTS L.P. COT IS ACCUSED NUMBERS SOUTHEAST  1014001100000 C.J. C. INCESTREMENTS L.P. COT IS ACCUSED NUMBERS SOUTHEAST  1014001100000 C.J. C. INCESTREMENTS L.P. COT IS ACCUSED NUMBERS SOUTHEAST  1014001100000 C.J. C. INCESTREMENTS L.P. COT IS ACCUSED NUMBERS SOUTHEAST  1014001100000 C.J. C. INCESTREMENTS L.P. COT IS ACCUSED NUMBERS SOUTHEAST  1014001100000 C.J. C. INCESTREMENTS L.P. COT IS ACCUSED NUMBERS SOUTHEAST  1014001100000 C.J. C. INCESTREMENTS L.P. COT IS ACCUSED NUMBERS SOUTHEAST  1014001100000 C.J. C. INCESTREMENTS L.P. COT IS ACCUSED NUMBERS SOUTHEAST  1014001100000 C.J. C. INCESTREMENTS L.P. COT IS ACCUSED NUMBERS SOUTHEAST  1014001100000 C.J. C. INCESTREMENTS L.P. COT IS ACCUSED NUMBERS SOUTHEAST  1014001100000 C.J. C. INCESTREMENTS L.P		ADDITION		10114022401200 CLARK FRANCLIN	PART OF LOTS 11 & 12 BESC IN DO 200 PARE SP BLOCK 67 MADISON
TO 1 HOUSE TRANSPORT L. P. OF THE MARKET STUTMENT TO THE PROPERTY OF THE PROPE	fOLI4041002700 C J C INVESTMENTS L P	LOT 14 BLOCK 10 MAGNER SOUTHEAST	30.33		49. X 100 01 186E
SO IN 100** C J C INCERTINATE L. P. C J C INCERTINATE	10114041100200	LOT 13 BLOCK 12 HARMER SOUTHWART !-	A SHOW MALE	ALL STATE OF THE S	80. N 80. 1 INNER
1014041100000	10114041100300	EOT 12 BLOCK 12 HAMER BOUTHEAST	in the second	CLARK PREDERICK S ET UK	LOT 23 & ELIZ LOT 24
C J C INVESTMENTS L P  OF STORY SERVICE MARKET SOUTHEAST  OF STORY SERVICE MARKET SOUT	Barn	80. X 100.	and the same of	10114020200300	45 PEST OF LAST DO LOT 24
Constitution   Cons	C J C INVESTMENTS L P	BO. X 100.0	A ANTOCOL	10220010202300	45. X 40. 48
10114041101000   C - J C   INVESTMENTS L P   500 X 1000   1000	C.J.C. INVESTMENTS L.P.	ADDITION S			ADDITION CON X 179-11-121 SYCAMORESTREET
C   C   C   C   C   C   C   C   C   C	C J C INVESTMENTS L P. T. L.	LOY 9 BLOCK 12 MAGNER SOUTHEAST ADDITION 1/14 GO X 100 1/14		CLASE JOINT FT AND THE STATE OF	ADDITION CONTROL NILLIAMS
C   C   MASTREPTE   P   SOUTH AND TITOR   SOUT	C J C INVESTMENTS L P	ADDITION AND ADDITION OF THE PARTY OF THE PA	TELEVISION AND THE STATE OF	14304000000000	A ACRES THE REAL PROPERTY AND ADDRESS.
CLAPK MILLIAM E ST UK	10114041100800	ADDITION	30.33	08411041500810	AND WITH SECTION OF THE PARTY AND THE PARTY
10114041101000   C.J. C. INVESTMENTS L. P.   ADDITION   C.J. C. C. INVESTMENTS L. P.   ADDITION   C.J. C.	10114041100900 C J C 1MVESTMENTS L P	LOT 4 BLOCK 12 MAGNER SOUTHEAST	,	CLARK HILLIAM & ET LIK	SE 1/4 LYSS NORTH OF CARROLLY
IO114041101100		LOT 5 BLOCK 12 MAGNER SOUTHEAST ADDITION	30.33	10114020305310 CLARKE JOHN F	A TRACT OF STAND ( VIND IN THE M.
10114041101200		LOT 4 BLOCK 12 HABBER SOUTHEAST	30.33	O AN IANEE IO DE IN	H 1/2 OF LEY B LESS 25 FT OFF H END THERETSBLOCK 29 HENRY
OBSOPO-41803200   CAT   OFF CAT   OBSOPO-41803200   CAT   OFF CAT   OBSOPO-41803200   CAT   OFF CAT   OBSOPO-41803200   CAT   OBSOPO-41803200   CAT   OBSOPO-41803200   CAT   OBSOPO-41803200   CAT   OBSOPO-41803200   CAT   OBSOPO-41803200   CAT   OBSOPO-41803200   CAT   OBSOPO-41803200   CAT   OBSOPO-41803200   CAT   OBSOPO-41803200   CAT   OBSOPO-41803200   CAT   OBSOPO-41803200   CAT   OBSOPO-41803200   CAT   OBSOPO-41803200   CAT   OBSOPO-4180320   CAT   OBSOPO-41803200   CAT   OBSOPO-4180320   CAT   OBSOPO-4180320   CAT   OBSOPO-4180320   CAT   OBSOPO-4180320   CAT   OBSOPO-4180320   OBSOP	10114041101200	LOT 3 BLOCK 12 MARNER SOUTHEAST	30.33	ा विकास करते । स्रोतिक क्षेत्र करते । स्रोतिक क्षेत्र क्षेत्र करते ।	220 HCLAURON
OBSIGO21300400 CARDITIERS DN JOHN ANDREM  MEST 1/3 OF LOT 3 & ALSO A 12 FT  LOT 3 & 23 1/2 FT OFF EAST SIDE  LOT 4 BLOCK 22 SOLLEVAND AND  AT 180 X INNES  10114021001910 CARPENTER MENRY  LOT 1 LESS 47 OFF MORTH END OF EAST 220  CARPENTER MENRY  10114021001910 CARPENTER MENRY  10114021001910 CARPENTER MENRY  10114021001910 CARPENTER MENRY  10114021001910 CARPENTER MENRY  10114021001910 CARPENTER MENRY  10114021001910 CARPENTER MENRY  10114021001910 CARPENTER MENRY  10114021001910 CARPENTER MENRY  10114021001910 CARPENTER MENRY  10114021001910 CARPENTER MENRY  10114021001910 CARPENTER MENRY  10114021001910 CARPENTER MENRY  1011402100100 CARPENTER MENRY  10015012000100 COURTELL MALTER ENDIVERSE  10015012000100 CARPENTER MENRY  10015012000100 CARPENTER MENRY  10015012000100 COURTEL MENRY  10015012000100 COURTEL MENRY  10015012000100 COURTEL MENRY  10015012000100 COURTEL MENRY  10015012000100 COURTEL MENRY  10015012000100 COURTEL MENRY  10015012000100 COURTEL MALTER ENDIVERSE  10015012000100 COURTEL MALTER  10015012000100 COURTEL		LOT 1 GREENFIELD VILLAGE SURD	505.27		80' X 125'
STRIP OFF NORTH END OF EAST 278   LOT 3 & 33 1/2 FT OFF EAST 8198   LOT 4 BLOCK 22 BOLLEWARD ADD		207 BRIARMOOD CIRCLE	444.69		PLANTATION SEDITION 100' K 190'
10114021001910 CARPENTER MEMBY LESS 27' OFF SOUTH DED BLOCK 7  10114021001910 CARPENTER MEMBY LESS 27' OFF SOUTH DED BLOCK 7  10114021001900 CARPENTER MEMBY LESS 47' OFF SOUTH DED BLOCK 8  10114021001900 CARPENTER MEMBY THEREOF AND LESS TATE PART DEB LOT 12 LESS 87 1/2" OFF EAST DEB HADISON JONES ADDITION AND JONES ADDITION AND JONES ADDITION AND JONES ADDITION AND JONES ADDITION AND JONES ADDITION AND JONES ADDITION AND JONES ADDITION AND JONES ADDITION AND JONES ADDITION AND JONES ADDITION CARPENTER MEMBY ET DE LOT 12 LESS 47' 1/2" OFF EAST DEB LOT 12 LESS 47' 1/2" OFF EAST D		STRIP OFF NORTH END OF EAST 2/3 LOT 3 & 33 1/2 FT OFF EAST BISE LOT 4 BLOCK 22 BOLLEVARD ADD			TO PT OFF ENT SIDE LOTE & & 2
CAPPENTER MEMBY   LOT 12 LESS 57 1/2' OFF EAST 688	10114021001910	LOT 1 LESS 47' OFF NORTH END &	26.27		
10114021501300 CARPENTER NEMBY THEREOF AND LEES THAT PART DESC THEREOF AND LEES THAT PART DESC THEREOF AND LEES THAT PART DESC THEREOF AND LEES THAT PART DESC THEREOF AND LEES THAT PART DESC THEREOF AND LEES THAT PART DESC THEREOF AND LEES THAT PART DESC THEREOF AND LEES THAT PART DESC THEREOF AND LEES THAT PART DESC THEREOF AND LEES THAT PART DESC THEREOF AND LEES THAT PART DESC THEREOF AND LEES THAT PART DESC TOPIC THAT PAR		PEEBLES ADDITION	TO A STATE OF THE	09619040400600	LOT 4 BLOCKS KINGROUGH MEST E
10015012000100		THEREOF AND LESS THAT PART DESC. IN DB 241 PG 444 BLOCK 51	44.14	08412020400100	109 JEFFER
10015012000100 A LOT 80' X 72' SITUATED IN 97.01 COBBINS CLARENCE FREEDRICK ENDIVISION AS DESC. TO AVE E DE 244 PG MEST 46' OFF LOTS 2 8 2 BLOCK 69 HEMRY ADDITION COLEMAN KELVIN A BLOCK 69 HEMRY ADDITION COLEMAN KELVIN A BLOCK 69 HEMRY ADDITION COLEMAN KELVIN A BLOCK 69 HEMRY ADDITION COLEMAN KELVIN A BLOCK 69 HEMRY ADDITION COLEMAN KELVIN A 1001501601600 PC 149 BLOCK 1		413-413 1/2-415-417 & 418 ST. CHARLES	ित्र एक्कीपूर्व है। इ.स. १५४४ वर्षीय १९४० वर्षा १५		
10015022000100 CARPENTER HEMRY ET IN EST 46' OFF LOTS 2 8 LOT 3 166.73 10015011601400 CARPENTER HEMRY ET IN ELOCK 5P MERRY ADDITION 46' X 100' 61' KENNY STREET  10114022200P00 CARPENTER HEMRY ET IN 10114022200P00 CARPENTER HEMRY ET IN 107 SOUTH 108 SOUTH 108 SOUTH 108 SOUTH 108 SOUTH 108 SOUTH 109 SOUTH 109 SOUTH 109 SOUTH 109 SOUTH 109 SOUTH 109 SOUTH 109 SOUTH 109 SOUTH 109 SOUTH 109 SOUTH 109 SOUTH 109 SOUTH 109 SOUTH 109 SOUTH 109 SOUTH 101240302300000 CARPENTER HARVIN R ET IN 101240302300000 CARPENTER HARVIN R ET IN 101240302300000 CARPENTER HARVIN R ET IN 101240302300000 CARPENTER HARVIN R ET IN 101240302300000 CARPENTER HARVIN R ET IN 101240302300000 CARPENTER HARVIN R ET IN 101240302300000 CARPENTER HARVIN R ET IN 101240302300000 CARPENTER HARVIN R ET IN 101240302300000 CARPENTER HARVIN R ET IN 101240302300000 CARPENTER HARVIN R ET IN 101240302300000 CARPENTER HARVIN R ET IN 101240302300000 CARPENTER HARVIN R ET IN 101240302300000 CARPENTER HARVIN R ET IN 101240302300000 CARPENTER HARVIN R ET IN 101240302300000 CARPENTER HARVIN R ET IN 101240302300000 CARPENTER HARVIN R ET IN 101240302300000 CARPENTER HARVIN R ET IN 101240302300000 CARPENTER HARVIN R ET IN 101240302300000 CARPENTER HARVIN R ET IN 1012403023000000  CARPENTER HARVIN R ET IN 1012403023000000 CARPENTER HARVIN R ET IN 10124030230000000 CARPENTER HARVIN R ET IN 10124030230000000 CARPENTER HARVIN R ET IN 1012403023000000 CARPENTER HARVIN R ET IN 107 CARPENTER HARVIN R ET IN 107 CARPENTER HARVIN R ET IN 107 CARPENTER HARVIN R ET IN 109 CARPENTER HARVIN R ET IN 109 CARPENTER HARVIN R ET IN 10		A LOT BO' X 72' SITUATED IN	97.01	08401010600100 CO981NS CLARENCE	A LOT BITUITED IN LOT I OF THE FREDERICK BUBDIVISION AS DESC. DB 244 PG 402 LESS PART OF THE PROPERTY OF THE P
CAPPENTER HENRY EY UN BLOCK 69 HENRY ADDITION 101801101400 COLLEMAN KELVIN A 109 SCOTT 10114022200900 OIL HENRY STREET CAPPENTER HENRY EY UN CAPPENTER HENRY EY UN CAPPENTER HENRY EY UN CAPPENTER HENRY EY UN CAPPENTER HENRY EY UN CAPPENTER HARIE CAPPENTER		TOO AVE E			FREDERICK EMDIVISION
101140222009100 CARPENTER MEMBY ET UN ADJOINT JONES ADDITION COLEMAN MICHAEL MALLACE COLEMAN PROMET ET UN ADJOINT JONES ADDITION CARPENTER MEMBY ET UN ADJOINT JONES ADDITION CARPENTER MARYIN R ET UN LOT 233 CARPENTER MARYIN R ET UN LAMEREND ESTATER SUBD CARPENTER MARYIN R ET UN LAMEREND ESTATER SUBD CARPENTER MARYIN R ET UN LAMEREND ESTATER SUBD CARTER ALAM M ET UN TO BLOINT SUBCLUS ADDITION CARTER ALAM M ET UN TO BLOINT SUBCLUS ADDITION CARTER ALAM M ET UN TO BLOINT SUBCLUS ADDITION TO WAS TABLE OF THE MALEY MEST END COLEMAN ZAMERA R ET AL  OP619040300000 COLEMAN ZAMERA R ET AL  OP619040300000 COLEMAN ZAMERA R ET AL  OP619040300000 COLEMAN ZAMERA R ET AL  OP619040300000 COLEMAN ZAMERA R ET AL  OP619040300000 COLEMAN ZAMERA R ET AL  OP619040300000 COLEMAN ZAMERA R ET AL  OP6190403000000  COLEMAN ZAMERA R ET AL  OP61904030000000 COLEMAN ZAMERA R ET AL  OP619040300000000 COLEMAN ZAMERA R ET AL  OP619040300000000 COLEMAN ZAMERA R ET AL  OP6190403000000000 COLEMAN ZAMERA R ET AL  OP61904030000000000 COLEMAN ZAMERA R ET AL  OP6190403000000000000 COLEMAN ZAMERA R ET AL  OP619040300000000000 COLEMAN ZAMERA R ET AL  OP61904030000000000000000000000000000000000	CARPENTER HENRY EY UK	511 HENRY STREET	Production of the second	COLEMAN KELVIN A	PC 149 BLOOM MCSHAME ADDITIC
ORAZOO31301500 CARPENTER MARIE  LOT 7 BLOCK 10 MALEY MEST END 23,90 10028010102800 CARPENTER MARIE  10124030300000 CARPENTER MARVIN R ET LX LAMERDED ESTATES SUBD  ORGIO0204004000 CARTER ALAM H ET LX 10 BOULEVARD ADDITION 75 FT OFF EAST SIDE LOT 1 BLOCK 446.25  ORGIO0204004000 110 EAST MARDING  ORGIO0204004000 110 EAST MARDING  ORGIO0204004000 110 EAST MARDING  ORGIO0204004000 110 EAST MARDING  ORGIO0204004000 110 LOT 23 DOULEVARD ADDITION 10 BOULEVARD ADDITION 10 SOULEVARD ADDITION 10 SOULEVARD ADDITION 110 EAST MARDING  COLEMAN ZAMDRA R ET AL 10 SOUR LAME 110 COLEMAN ADDITION 10 SOUR LAME 110 COLEMAN ADDITION 10 SOUR LAME 110 COLEMAN ADDITION 10 SOUR LAME 110 COLEMAN ADDITION 10 SOUR LAME 110 COLEMAN ADDITION 10 SOUR LAME 110 COLEMAN ADDITION 10 SOUR LAME 110 COLEMAN ADDITION 10 SOUR LAME 110 COLEMAN ADDITION 10 SOUR LAME 110 COLEMAN ADDITION 10 SOUR LAME 110 COLEMAN ADDITION 10 SOUR LAME 110 COLEMAN ADDITION 10 SOUR LAME 110 COLEMAN ADDITION 10 SOUR LAME 110 COLEMAN ADDITION 10 SOUR LAME 110 COLEMAN ADDITION 10 SOUR LAME 110 COLEMAN ADDITION 10 SOUR LAME 110 COLEMAN ADDITION 10 SOUR LAME 110 COLEMAN ADDITION 10 SOUR LAME 110 COLEMAN ADDITION 10 SOUR LAME 110 COLEMAN ADDITION 10 SOUR LAME 110 SOUR LAME 110 COLEMAN ADDITION 10  SOUR LAME 110 SOUR		MADISON JONES ADDITION		COLEMAN MICHAEL MALLACE	A PARCEL CHALAND CONTAINING 57 ACRES DESC. IN DEED BOOK 164 PAGE 500 BIR TO RIE
CAPENTER MARYIN R ET LIX  LAMEROUS ESTATES SUBS  CONSIDOZO4004000  CARTER ALAM H ET LIX  OP420031101700  COLEMAN ROXANNA A  ADDITION  10 BOOLEVAND ADDITION  10 BOOLEVAND ADDITION  OP419040300000  OP419040300000  CARTER CARRIE C  LOT 12 BLOCK 1 MALEY NEST END  ADDITION  10114011901700  N 1/2 LOT 1 BLOCK 4 LAMAR ADD  OP419040300000  OP419040300000  CARTER CARRIE C  LOT 5 BLOCK 5 KINSROUSH NEST 1  END ADDITION  COLEMAN ZAMBRA R ET AL  END ADDITION  COLEMAN ZAMBRA R ET AL  OP4190403000000  A STRIP OF LANG CONTAINING 4	CARPENTER MARIE			10528010102500	09-14-01 0218-0: 01-21-74 0193 0: LOT 20 LOWINGER ESTATES
ORSIO020400400 75 FT OFF EAST SIDE LOT I BLOCK 444.25 50 X 140 10	10124030300800 CARPENTER MARVIN R ET LIX	2707 BLAIR CIRCLE	Anna Carlotte Albanda Anna	COLEMAN ROXANNA A	ADDITION LESS MALEY MEST END
OP619040300000 03-02-77 0197-0272 99.89 10514011901800 N 1/2 LOT S BLOCK 4 LIMB ADI COLEMA ZAMBA R ET M. END ADDITION DADITION COLEMA ZAMBA R ET M. 207 JEPRIES ST. 20100000000000 A STRIP O' LAN CONTAINING 4	08510020400400 CARTER ALAN H ET UN	10 BOULEVARD ADDITION		10114011901700	N 1/2 LOT 1 BLOCK 4 LAMAR AD
209 JEFFRIES ST A STRIP OF Life CONTAINING 4		LOT 5 BLOCK 6 KIMBROUGH MEST (**.**)	97.09	10114011901000	N 1/2 LOT BLOCK 4 LAMAR ADI
OSSOSOLOGOGO LOT 20 COLLINS CATHERINE WORKER OF \$1/4  CASCID JOSEPH T HATTIMATON ME ADDN MO 4 TO 200	0880301030040 <b>ò</b>	209 JEFFRIES ST	-	COLLINS CATHERINE	A STRIP OF LAW CONTAINING 4 ACRES IN THE CONTAINING 4 SE 1/4
OSSO3010300400 LOT 20 CASCIO DISERNEY HINTTINSTON ME ADDN NO 4 THE CONTROL OF LAW SITUATED IN LOT 11 CASCIO SHIRLEY H  LAW SITUATED IN LOT 11 SA TIP RIC CITY OF GEODMOOD CALINS IVORY L JR  249.75 OSA20031700500 CULTINS IVORY L JR	08504040900500	THAT CERTAIN TRACT OR PARCEL OF	249.75	09420031700500	

King :		in the second	are asatistic	distribution	The state of the s
		And a			
			nmonwealth, Greenwoo	d, Miss., Friday, August 12,	1994—Page 13
		-	to I make the state of the stat	Section and the section of the secti	and the state of t
	E 199 BLOCK AT MADITOR	47 A 16 TO 242.62	DI14011401100 DRIGHALL SHIFLEY MC (LE)	LOT 15 BLOCK 7 LAMAR ADDITION	274.64
	DD (TION CO LE TRRES LOCE TI MADISON JONES	Ser Established	0114011401300 0RMANLE EMIRLEY NC (LE) 0114012801500	LOT 11 BLOCK 7 LAHAR ADDITION TO 412 & 414 BONIS LAME.	A Day
9 424 B	A TRREA		ORIGINALL ENTRLEY MC (LE)	LOTS 10-12 BLOCK 2 PERSON	1.140.04
LOT 23	OZIO-OOSO E SIZ LOT ZO TES SUBDIVISIONS XTES AVENUE		0114020400100	315-317-319 & 319 1/2 OAK STREET.	
		1 ACT - C	ORMALL SHIRLEY MC CLED	LOTE 2 & 3 & N 1/2 LOT 1 BLOCK 3 PERBLES ADDITION 311-313-316 & 317 ELM STREET 314-316-318-320-322 & 324 OAK	A COLOR OF THE
LOT 24 DB 205	OF ANY END LOT EN INC. IN ADDITION OF THE PART HO FAIRFIELD ANGEL IT 179"	123.12 Entrate 94.42 PM7	DI 14020900500	STREET LOT 4 SLOCK 6 PERSES ADDITION	A JAMES NO THE TOWN AND THE
Lors 2	MODERNEET WELLIAMS	*****	OI14021901000 ORMAL SHIRLEY MC CLED JA	LOTE IN A 11 TO NOW THE MARKET !!!	The Control of the co
2 244 09 203	AND STRUCK 14 MILLIAND N 1300 X150 CRESTN NET/4 OF NA 1/6 PAGE 557 S32 T19 R1E Z/		OTI-4022700100 OTI-4022700100 OTI-4022700100	JONES ADDITION : 50 1/2 STOAD SOLUTION : 501.505.607.509 & 509 1/2 STOAD : 419 AWS 18 FT OFF NORTH SIDE LOT 4 BLOCK 54 MADISON JONES	249.4
BOOK 4	IN MU72 DESC IN DEED PARE SO & DEED BOOK		6810041800800	LOT 4 BLOCK 54 MADISON JONES AND TION 48 M 150 M	199.73
50' X	25-FLOT IN 8 1/2 OF LYME NORTH OF CARROLL TO SOUTH OF RAILSOAD	D. 01-	ORNALL SHIRLEY NOVAIN P619020200710 OTTON HAROLD C ET UN	A LOT IN M 1/2 OF LOT 3 & 4 GREER COLLEGE SUSD	113.78
A TRAC	N RES LEROCATION AVE 2754 F OFFICIANO LYING IN THE 186 CC 29, 06245 PG419 BARRED	139.45	9620031602570 OTTON SUSIE E	A 75 FT X 125 FT TRACT OF LAMB LOCATED IN SECTIONAL LOT 11 AND SEING EAST OF MC GEOV DRIVE SEO T19 RIM (75' X 125')	# 100 min 273.29
TINE 6	HCCLIN ADDITION	Section Tier	0015021500400 OULTER WILLIE WILLIAMS	E 1/2 OF E 1/2 OF LOT 9 BLOCK 5 MENRY ADDITION 212 & 214 MENRY STREET	146.42
220 MC	ALPRE CONTROL	Transfer of the second	0114022400400 CURSE EDWARD ET UR	34 PT OFF MEST END LOTE 1 & 4 AS DESC IN DEED BOOK 124 PAGE 316 BLOCK 45 MADISON JONES	97.98
60' X	TERRIDE GARDENS ADDITION 125 50	Tree was	0018011400300	ADDITION 802 BROAD LOT 6 BLOCK 1 MCSHARE ADDN	67.60
	HOCES LITTLE BEND FIONISDITION 100' H 190' BERTIFIEE		OX MARY ALBERTA & IRA OCCIO40800200 RAIG M L	O165-0371	468.89
	PERTY SIZE  OFF EAST SIDE LOTS 1 & 2  LO PILOFORD-HARRIS  OF OFF EAST SIDE LOTS 1 & 2   TO STEPPING TO	TO STATE OF THE ST	6521000000300	INDUSTRIAL PARK 521 TIP RIE A TRACT OF LAND IN MI CORNER LOT	2012 2018
			RAIGSIDE INC	1 BEING MEST OF RAILROAD & NORTH OF GRAVEL ROAD 821 TOON RIE A TRACT OF LAND IN SECTIONAL LOT	20.20
LOT & ADDITI	BLOOG KINEROUGH MEST ED ON THE	Dielouis 197.32	RAIGHIDE INC	1 LYING MEET OF RAILROAD LESS 0.7825 ACRES IN SE CORNER THERE OF DESC DB 264 PGS 01 AND 04 521 TEO RIE (LESS ROAD)	
COPPER 2320 6	A A DIP OF LAND OFF ME LOTSHEROADLANN ADD RENAME BLVD 110 HAIRREG	4.34	M6521000000420 RAIGSIDE INC	4.3 ACRES IN S 1/2 SECTIONAL LOT 1 LYING EAST OF RAILROAD AND MEST OF COUNTY PAYED BOAD	22.65
			4014000006200 RENSHAM TOWNY LERBER	B21 T20 R1E	250.27
FREDER 73' H	PO 422 LESS PART OFF DI DESIGNA DI 204 PO 128  TEX MEDITISTON 100 INTERES  FLORES DESC IN DE 209  FLORES DESC IN DE 200  FLORES DESCRIPTION DE 200  FLORES DE 20	2 (1 a 20)	0015023200200 RIGLER LILA	SUBDIVISION  26 PT OFF MONTH CIDE OF M 1/2 LOT 6 BLOCK 13 MEMPY ADDITION  11 PLITON  LOTS 11 & 12 LETS PART DESC IN  D8 206 P8 199 BLOCK 67 MADISON  JOHER ADDITION  609 STATE STREET  THAT PART OF ACT 1 AS DESC.	49.76
PC 149	BLOCK 1 HOSHAME ADDITION	113.16	O114022401100 RIGLER MILLIE ET AL	LOTS 11 & 12 LESS PART DESC IN DB 208 PB 199 BLOCK 67 MADISON JONES ADDITION	69.65
57 ACF	EL CHILAND CONTAINING ES DEEC IN DEED BOOK 1689 OO BIS TOO RIE  OO CONTAINING OO CONTA	70.48	10114023300400 CRIGLER MILLIE ET AL		
01-21- LOT 20	74 PAR CESTATES	283.47   283	OP420031Z0Z400 CROSS SHIRLEY N	JONES ADDITION TOO STATE LOT 17 BLOCK 4 HALEY HEST END	106.42
ADDITI 230 GS 50' X	ON 100	200.43	08510031500600	M 144 OF THAT CENTAIN TRACT	
N 1/2 706 1/	ELOG S MALEY MEST END ON 185 ANT 5-5 140 195 LOT 15 BLOCK 4 LAMAR ADD 2 BORDE LAME	119.06	CRLAP H L NRS ET AL	N 174 OF THAT CHITAIN TRACT DESC AS 1019 25 FT SOUTH OF CLAIBORNE ST IN SN CORNER OF LEGAL BUBBIYISION LOT 139- DESCRIBED IN DEED BOOK 63- PAGE 345 AS DEVISED IN MILL BOOK 6	A STATE OF THE STA
M 1/2	LOT 3 BLOCK 4 LAMAR ADD 2 BOOK LAME LOT A BLOCK 4 LAMAR ADD P OF DUD CONTAINING AT 11 THE CORDER OF SE 1/4 C	41.13	TANGE E	TRACTE MORTH OF YAZOO RIVER	
ACRES 58 1/4 58 722	RZM RZM	The state of the s	[17] · · · · · · · · · · · · · · · · · · ·	7 (2 to 2 t	A STATE OF THE ACTOR AS TO SEE A STATE OF THE ACTOR AS TO SEE
LOT IE	I GM MOITIGGAME	9 ( ) ( ) ( ) ( ) ( ) ( ) ( ) ( ) ( ) (	00409010100900 CONTONER JAMES F	LOT 9 BLOCK 9 FRAISER	William Ellister

<u></u>	8			
1		TANK TOWN	CONTROL MALMIT STREET WAS LIKE TO SERVED TO MAKARING MAKERING CONTROL OF A CONTROL OF THE PROPERTY OF THE PROP	Me A Tride
.5		10015011801200 CATION FRANK R ET LIN		EST STOR LOT & AND ;
,	in.	04014000001100	LOT 13 BRALEY CAMP BITE 301.03	AGE IN THE PERSON NAMED IN COLUMN TWO IS NOT THE PERSON NAMED IN COLUM
i	oeganis Albir	CAULDER HILLARD L ET EX	10T 1 TI 00V 20 HENRY ANALYSMY	COCHO RETATES SURD
	4.	CENTURY FUNERAL HOME INC	BOI MALTHALL	AVE
		CHAPTON JAPES H JR	G MILBON & HARRIS ADDITION	Medialism
•		10114041401500	LOT 7 BLOCK 11 MAGNER SOUTHEAST . 418.34 CONFED HOUS ASS LESSEE THEN GATES	INSPIATSION
		CHANGLER BRENDA ET AL	ADDITION 10016031001200 LOT 14 CONFED HOUS ASS LESSEE THIN GATES	TIBBIN TION
	Section 1	CHAMDLER DAVID	1 ACRE SITUATED IN E 1/2 OF 344.90 08509010905100 LDT 4 BLDC: NH 1/4 LYING SOUTH OF HMY CONNER CLAUDE 8 ET LX 400 CHERCKEI	2 CHEROKEE ROAD AD
		01834000000400	E 1/2 OF MM 1/4 LESS 1 ACRE DESC : 844.43 08509041400300 LOT 3 SLOCK	<b>339</b>
	ir ple	CHANDLER DAVID	DB258 PG 02 834 T22 R2M	of the second
	3.	06521000000000 CHAU CHARLES & R 6UY,	ZIA PAGE COT SZI TZO RIE	THE BORTH END OF
١	· · ·	06504041400600	107.85 FT OFF NORTH SIDE LOT 8	T OF SHE 1/4 MEST OF
		CHESTEEN CARLA MINE	BLOCK 10 PITCHFORD MARRIS	LE STACRES
ī		10015021301000	8 1/2 LOT 12 LESS 50' OFF MEST	O FT TRACT OF LAND
		CHILDRESS SANED. D ET UN	DO S. LOT 13 LESS DO OFF MEST 1 195 LESS DO STANDARD OF STANDARD O	
		08510030700500 CLARK 8088Y & ET LEE	LOT & BLOCK 1 HOMELL ADDITION	DITE TO THE PARTY OF THE PARTY
	4	08504040603600	LOT 7 BLOCK 3 PITCHFORD HARRIS 208.74 CORNELL S H FLAT FOR MIZZ OF LOT	
3		CLARK CARL P	1306 MRIGHT STREET	
		OBSOPO11401000 CLARK CARL F	LOTS 7 & 8 LESS 78 FT OFF NEST 1,008.79 (0015040800109 ALL BLOCK 20 SIDE LOT 7 BLOCK 17 BOLLEVARS CORNEALL S M MITTINGTON	ADD TO THE STATE OF THE STATE O
	C Ma	06510040400100	405 MAGNULIA & 200: 202 M.HONNOE	S SOTH STREET
		CLARK CARL F	LOTS 1 2 3 4 8 N END LOTS 8 9 10 485.48 CORMALL SHIRLEY HC CLE) 2 7 BLOCK 6	NEST AN PART LOTE 6 DOUGLAS ADDITION
3			SUBDIVISION AND PELLICIA ALSO LAM ETHERS SLDVISION & VAZOO  SOCIO-306 1/2-306-310 & 312  CORNMALL SHIRLEY MC (LE) TOO CARROLLT  CORNMALL SHIRLEY MC (LE) TOO CARROLLT	20 HENRY ADDITION
		09510040900100	E-DI FRONT STREET,	20 ENRY ADDITION
.7	ler 1915 Vill	CLARK CARL F	5 BLOCK 7 DOUGLAS ADD 202 LAMAR-306 EAST MARGET 10015010701000 25' N S S X	75 A M 78 LOT 11
		08510043100200 CLARK CARL F	SURVEY ADDITION 28 HENRY ADD	B 10 PS 362 BLOCK
1		00510043701000	312-314-316 & 316 MCMETILL 325 AVE 7  PART OF LOTE 9 & 9 BLOCK 24 & 269.26 CORNMALL SHIRLEY MC (LE) 123 LONGING	CK F HENRY ADDITIO
		CLARK CARL F	DOUGLAS ADDITION 10015012601000 LOTS 7 & 8 8	LOC LIS HC SHAME
		08010044000200	STREET ADJANNA LOT 13 BLOCK	3.
, "		1.3 see	619 CARROLLTON  CORNMALL SHIRLEY MC (LE)  ADDITION	CK PE SHAME
7		10015010701700 CLARK CARL F	LOT 4 BLOCK 28 HENRY ADDITION 125.62	
	11	10015012300500 CLARK CARL F	PART OF LOTS 23 & 24 AS DEBC IN 145,09 CORMALL SHIRLEY NC. CLEY MITTINGTON. 124-126-128	ADDITION
		10015016201200	MCSHAME ADDITION 1007 8 1011	ROOM YELY SC EM D8 105 PG 458
î		CLARK CARL F	HENRY ADDITION BLOCK 30 MHI	TTENTON ADDITION
1		10015015300200 CLARK CARL F	24 21 OCT COUNTY FOR A COT A A A	OCHONARD ST X 65' EAST BOUNDRY LINE SOUTH OF NORTH
			BLOCK 2 MEMRY ADDITION BOUNDARY LIN 607 NALTHALL 719 NOMARD S	SULTH OF NORTH E G. LOT 23 BLOCK 9 ON SEE
	1.84 2.8	10114022600300 CLARK CARL F		
		Same and Same and Same and Same and Same and Same and Same and Same and Same and Same and Same and Same and Sa Same and Same  5 & BLOCK 67 NADISON JONES ADDITION 600-602-606 & 606 BROAD 703 & 705 AVE K (UB 249 PG 13 DB 248 PG 9 DB 248 PG 5 DB 248 PG 13 HOMARD STREE	P. C. P. HENRY	
1			PG 5 DB 248 PG 1)	100
	199 .	10533030800400 CLARK CARL F	203 RUCKER CIRCLE STIRLEY NC (LE) ADDITION LES	30, OFF S/SIDE:
10.00	1100 1100	08401010600800 CLARK CHARLES LEE ET UN	A TRUCT OF LAND SELVE THE 205.14 10015022200100 LOTS 2 & 3 E ADDITION FREDERICK SUBDIVISION DE ADDITION ADDITIO	3 31, OFF SESSION
1			101' X 142' X IRREB 407 14 100 1244 40 117-217 123	701.216.216 1/2.
4		08401010701500 CLARK CHARLES LEE ET UN	LOT 15 FREDERICK SUBSIVISION 777.71 228 MEST 6181 103' X 224' X 1RREG 100150402201000 LOTS 15 & 1.6 LOT 20 SECTION CAMPANA CORNALL STREET NC CLES 1 MEST 1194701	5
1		08401020201800 CLARK CHARLES LEE ET UK	LOT 20 SECOND CHAPMAN 574,97 CORNALL SHIRLEY NC CLED : MITTINGTON : 1101-1103 & 1	BOCK 11 DUTTION 105 ROOSEVELT
1	1	06401020201700 CLARK CHARLES LEE ET UK	LOT 16 RECORD CHARMAN	
The second	<b>S</b> ignificant	08510041000600 CLARK CHARLES LEE ET LOC	ADDITION RIE 1991 221 &	BIREET
	146.00	1. 1. 1. 1. 1. 1. 1. 1. 1. 1. 1. 1. 1. 1	LOT 9 & 10' OFF S/SIDE LOT 9 238.64 10018040F01000 18' X 28' IN 407 HASHINSTON-200 HOLDSONE CONSUME CONSUME SHIPLEY NO CLESS DEED IN DE 72	ME CORNER OF LOT 1
¥		09917011000300	All Phayshards Milestones and Control of the Contro	
	<b>.</b>	CLARK FRANKLIN	SIGNATURE STATE OF THE STATE OF	PARENTS.

<mark>GK</mark> ini topi <del>v</del> a saan a			
PRESTRICTO PALE ABIJION	Product Address	STATE WILLIAM CIPE BET	EDI O SITUATED IN SEC. IV.
HERTPIELD PLACE AND THOU POOR PREEDON !	90.35	09619041300920	BIT TIP RIE  0 23 ACRE TRACT OF LAND IN 89 741.77  CORRER OF SEL/4 BOUNDED ON MORTH A MEST OF RAILWOOD S NORTH ST PRINCIP ROOT SEL/4 BOUNDED ON SOUTH SEL/4 BOUND SEL/4 BOUNDED ON SOUTH SEL/4 BOUNDED ON SOUTH SEL/4 BOUNDED ON
PT OFF EAST SIDE OF S MOCK	The Leanning of the Late of the	CURTIS JOSEPH OR ET AL	S MEST BY RAILROAD & CM SOUTH BY TOTAL A TOTAL
			PUBLIC ROAD 519 T19 RIN 196 H 127 H IRRES
LOT 218 LANESCO STATES SUSD	443.64	10015024600700 CURTIS JOSEPH M ET UR	60 PT OFF EAST SIDE LOT 4 BLOCK 136.41
LOT 49	63.20	WWW.	ADD BOO BORDON
THIN GATES SUBDIVISION		6401040400500	
THIN GATES SUBDIVISION		DALLAS MENDELL Y ET AL (1)	SITUATED IN S 1/2 ( STATE OF THE STATE OF TH
COT 10	63.29	08510011101110	
LOT 4 BLOCK 2 DEROKEE ROAD ADD	71.04	DAVES CHARLES R	STRIP OFF EAST SIDE! AND ALL OF LOT & LESS A 18.64 FT STRIP OFF MEST SIDE LOT 4 BLOCK "D"
400 CHEROKEE	*******	And the Residence of th	IDEING TRACT NO 2) JARRAN PART
LOT 3 BLOCK 1 MAGNER ADDITION	416.70	(44)	GERENAL ON THIS LOTS
S 40. MIDE OFF THE BOSTH END OF		10016011700400	LOT 29 BLOCK 9 MITTINGTON 437.22
S 90' MIDE OFF THE BOTH END OF  THE SM 1/4 Sta 19 RIE  ALL THAT PART OF BY 1/4 MEST OF  IC MCINTYRE LAVE LES S ACRES  FURLIE ROAD LEFEROLD	- Section	DAVES HALLIE EARL JR LES	GOT MINOSA
ALL THAT PART OF ME 1/4 MEST OF	1 14 5 C. II	10114020802200 DAVIS ALICE ET AL	8 1/2 LOT 34 DESC IN DO 209 PAGE 143 BLOCK 2 NICHOLS ADDITION
PUBLIC ROAD LECTION	219.08	· "一个"	THE RESERVE OF THE PROPERTY OF
A SO FT X 150 FT TRACT OF LAND	219.55	04931031800400 DAVIS BEN ET LSC	LOTE 1 S E BLOCK IS LAME
54 836 T18 RZM	To the design of	04931031400100	ADDITION OF 1904
LOT & LYING MESTER HIGHMAY		DAVIB BEN ET LE	BO M 190 Aller and Charles and
	C. C. C. C. C. C. C. C. C. C. C. C. C. C	08308040001740 DAVIS DARLENE	THE REAL PROPERTY OF THE AMERICAN AND AND ADDRESS OF THE AMERICAN ADDRESS OF THE AMERICAN ADDRESS OF THE AMERICAN ADDRESS OF THE AMERICAN ADDRESS OF THE AMERICAN ADDRESS OF THE AMERICAN ADDRESS OF T
MIZE OF LOT 10 COCK, T HENRY LOCK TO COTTON	64.04	ntroduction of the control of the co	" 我感 "生命" 何之意:"帝母" 其:其中中" 其:其中中国,在《中国》(1985年)(1985年
ADDITION POTON	The second second	10114021001450 DAVIS EARTHLEAN ET AL	A 22 OF N 40 FT TRACT OF LAND 124 2 A 424 1 A 42 OF TRACT OF LAND 124 2 A 444 1 A 444
ALL BLOCK 26 SET STATE OF THE S	THE P. LANS.	THE STATE OF THE STATE OF THE STATE OF	the state of the s
Promise and the second	904.66	10114012701800 DAVIS EULA ET AL	M 1/2 LOT 13 SEVIER ADDITION STATE LAST STATE AND SEVIER ADDITION STATE ADDITION STATE ADDIT
A PARCEL IN MESTERN PART LOTE &	904.69	A Contract of the State of the	( )
(1) 1 m - 1 m - 1 m	suman.	DAVIS ELLA ET AL	E 1/2 LOT 13 SEVIER ADDITION 23*H120*HIRREGULAR 1216 1/2 CAST STONE
TOO CARROLLTON	231.47	00311000000400	NE 1/4 OF BH 1/41 H 1/2 OF 1:269.30
LOT 11 BLOCK 20 ENRY ADDITION	318.40	DAVIS HIRAM E JR	NE 1/41 NM 1/4 OF SE 1/41 S 1/2 OF NM 1/4 & NM 1/4 OF SM 1/4
TO HE BOX 75 TE M IN LOT 11	47.27	00311000001000	LESS ROAD 811 T22N R2M NE 1/4 OF SE 1/4 106.61
25 N & 5 X 75 R & M IN LOT 11 AS DESC IN DB 100 PG 362 BLOCK 28 MENRY ADDITION 325 AVE F		DAVIS HIRAM E JR	S11 TEEN REM LEES ROAD
	231.62	00312000000400 DAVIS HIRAN E JR	M 1/2 OF SE 1/4 SE 1/4 OF SM 1/4 610.95 5 1/2 OF ME 1/4 OF SM 1/4
LOTS 6-8 BLOCK THENRY ANDITION		, stoke "	LESS ROAD 1 & ACRES 812 TZZN RZM
LOTE 7 & 8 SLOOT IS NC SHANE	190.48	00210000000000	ME 1/4 OF SM 1/4 181.04
LOTS 1-4 BLOCK E MC SHAME		DAVIS HIRAM JR CC21CCCCCC1CCCC	N 1/2 OF SE 1/4
ADDITION SELECT SCOTT &	325.01	DAVIS HIRAM JR	BIO TZZN RZM (wag. 42)
604 & 606 AVE CELEN		DAVIS HIRAM JR	SZ 1/4 OF SM 1/4 B11 TZZM RZM
LOTS 15-16 BLOCK 4	344.43	10015013000600	PART OF LOTS 6 & 7 DESC IN DEED 200.58
124 124-126-120 & 130 MEST STORE	and the second of the second	DAVIS JAMES	NC BHANE ADDITION
ALL BLOCK DESC IN DO 105 PG 458	40.02	10015020600700	PART OF LOTS 5 & 8 DEEC IN 08 229.02
30' FRONTING ON HOMARD ST X 68'	114.19	DAVIS JAMES	192 PAGE 184 BLOCK G3 HENRY ADDITION
LOCATED SO: SOUTH OF NORTH	. 4	10015022100100	M 1/2 LOTS 2 3 & 6 LESS 21' MIDS 243.76
BOUNDARY LINE OF LOT 23 BLOCK P HENRY ADDITION STATES 719 HOMARD STATES		DAVIS JOHNNY L ET LIK	OFF ENTIRE S/BIDE OF W 1/2 LOT 6 BLOCK 44 HENRY ADDITION
77 to an and to an and the ant man	219.96		611 NEST HENRY
IN Nº CORNER DICK V MENRY ADDITION T21-721 1/2-721/2725 8 725 1/2 HOMAND STREET MAJE N 1/2 LOT 19 INJUST 7 MENRY		DAVIS PAUL O ET UN	LOT 19 BLOCK 4 FEEL ADDITION 69-37 400 MEST FRESIDENT 50' K 190'
721-721 1/2-723-728 6 720 1/2 HOMARD STREET BANK		02907000001200	CAT A CORP THE PRINT OF THE PRI
M 1/2 LOT 18 BLOCK 7 HENRY	392.45	DAVIS PAIL & SR	SUBD DESC 08191 PG 797 LESS PART DESC IN DB 294 PG 306
ADDITION LESS 28, OFF B/SIDE 311-311 1/2-313-313 1/2-315- 315 1/2-317 4 \$17 1/2 MEST HENRY		/	57 T21 RIM (106'S X 207' X IRRED)
LOTS Z & 3 BLOCK 13 HENRY	774.62	10015030500200 DAVIS RAFUS ET UN	LOT 7 & 10 AMD 981 DEF THE STRIPP! STATE AR 42
ADDITION 64. 607 & 809 FULTQN:215:215 1/2: 217:217 1/2:224:823:223 1/2 &		/	168 124 & 347 BLOCK 63 CONGRESS
220 MEST GIBSS			110' X 130'
MHITTINGTON ADDITION .	190.89	10015030500700 DAVIS RAFUS ET UK	LOTS 8.9. A 10' OFF 8 SIDE 344.78 5 AS DESC IN DEED BOOD 62 PAGES 169-124 8 367 BLOCK 69
1101-1109 & 1195 ROOSEVELT			CONGRESS HEIGHTS TO THE HEIGHT
LOT 12 & LOT 18 LERS 18 OFF SOUTH END BLOCK 21 MMITTINGTON ADDITION	130.74	07620020800300	10-21-75 01930 312 44.44
221 & 221 MCGER STREET	tun' y '	DAVIS ROBERT E ET AL	LOT 4 BLOCK 10 GREER ZND ADD 209 1/2 AL THOMAS
COT 12 & LOT 12 LESS 16 OFF LOT 12 BOOK 23 BOOK 23 BOOK 25 BOO	0.64	10114040402700 DAVIS MANDO H.O.	LOT 15 AND 16 BLOCK 5 MAGNER 72.32
LOT 13 BLOCK SLAMAD ADDITION	214.44	ranky service rate (	1001 & 1003 PAYTON APTS.
LOT 13 BLOCK S LAMAR ADDITION TO 318 SENICA # Z STANAR ADDITION TO 318 JULY SENICA STANAR SENICA STANAR SENICA STANAR SENICA STANAR SENICA STANAR SENICA STANAR SENICA STANAR SENICA STANAR SENICA STANAR SENICA STANAR SENICA STANAR SENICA STANAR SENICA STANAR SENICA STANAR SENICA STANAR SENICA STANAR SENICA STANAR SENICA STANAR SEN		09420031402500	LOT 16 AND 16 BLOCK 5 MADREE 52.52 SOUTHEAST ADDITION APTS: 100' R 131' A TRACT OF LAND IN SECTIONAL 207.44
	reconstruction of	क्षा कि स्वीति कि कि । -	Market Construction of the Market Construction of the Construction
The service of the se		en en en en en en en en en en en en en e	

1

10114021401800 GARDNER PERCY HINGFIELD

10015021700310 BARDNER RUTH LANG 08411020200120 GASTON CARTER III

Page 14—Commonwealth, Greenwood, Miss., Friday, August 12, 1994 Public Notice DAY LEE HENRY ET UN LOT 11 M 1/2 OF EN 1/4 EAST APPROPRIES LOTS 0 & 9 BLOCK 35 MCSMARE PLANNING SOLUTION ADDITION SOLUTION SO LOTE 0 & 9 BLOCK 35 MCDAME 04-92

DENNIS MILLIAM PERCY ET ADDITION

10018013800000 17714 MCSHAME ADDITION

10018013801000 17714 MCSHAME ADDITION

10018013801000 17714 MCSHAME ADDITION

10018013801000 17714 MCSHAME ADDITION

07020041800100 17714 LOTE 11 & 12 BLOCK 40 57 MCSHAME ADDITION

07020041800100 17714 LOTE 11 & 12 LEES N 1/2 BLOCK 40 57 MCSHAME ADDITION

070140000000200 17714 LOTE 11 & 12 LEES N 1/2 BLOCK 40 57 MCSHAME ADDITION

070140000000000 17714 LOTE 11 & 12 LEES N 1/2 BLOCK 40 57 MCSHAME ADDITION

0701400000000000 17714 LOTE 11 & 12 LEES N 1/2 BLOCK 40 57 MCSHAME ADDITION

0701400000000000 17714 LOTE 11 & 12 LEES N 1/2 BLOCK 40 57 MCSHAME ADDITION

070140000000000 17714 LOTE 11 & 12 LEES N 1/2 BLOCK 40 57 MCSHAME ADDITION

070140000000000 17714 LOTE 11 & 12 LEES N 1/2 BLOCK 40 57 MCSHAME ADDITION

13338001200100 17714 LOTE 12 LEES N 1/2 BLOCK 40 57 MCSHAME ADDITION

100140018000000 17714 LOTE 12 LEES N 1/2 BLOCK 40 MCSHAME ADDITION

040220000000140 17714 LOTE 12 LEES N 1/2 BLOCK 40 MCSHAME ADDITION

040220000000140 17714 LOTE 12 LOTE 10010013501000 DENNIS HILLIAN PERCY ET PART DELIFIED SECON 12

PART DELIFIED SECON 12

BOLLEVAN ADDITION

ET UN SETTIELS PLACE ADDITION

322 HITCHELL

PART DELIFIED PLACE ADDITION

322 HITCHELL

PART SELS PLACE SERVICES

LOT 15 FROMHING SUBDIVISION

PART SELS PLACE SERVICES

AND 110 SELS PLACE SERVICES

LOT 15 FROM SIRET

LOT 15 FROM SUBDIVISION

ET UN 33 1/3 P M & S M 150 FT E &

1 N LOT 15 FROM SUBDIVISION

ADDITION

LOT 15 FROM SUBDIMO 2

913 HOSSON STREET

LOT 5 PLACE SUBDIVISION

LOT 10 PLACE SUBDIVISION

LOT 10 PLACE SUBDIVISION

LOT 10 PLACE SUBDIVISION

LOT 10 PLACE SUBDIVISION

LOT 10 PLACE SUBDIVISION

LOT 10 PLACE SUBDIVISION

LOT 10 PLACE SUBDIVISION

LOT 10 PLACE SUBDIVISION

LOT 10 PLACE SUBDIVISION

LOT 10 PLACE SUBDIVISION

LOT 10 PLACE SUBDIVISION

LOT 10 PLACE SUBDIVISION

LOT 10 PLACE SUBDIVISION

LOT 10 PLACE SUBDIVISION

LOT 10 PLACE SUBDIVISION

LOT 10 PLACE SUBDIVISION

LOT 10 PLACE SUBDIVISION

LOT 10 PLACE SUBDIVISION

LOT 10 PLACE SUBDIVISION

LOT 10 PLACE SUBDIVISION

LOT 10 PLACE SUBDIVISION

LOT 10 PLACE SUBDIVISION

LOT 10 PLACE SUBDIVISION

LOT 10 PLACE SUBDIVISION

LOT 10 PLACE SUBDIVISION

LOT 10 PLACE SUBDIVISION

LOT 10 PLACE SUBDIVISION

LOT 10 PLACE SUBDIVISION

LOT 10 PLACE SUBDIVISION

LOT 10 PLACE SUBDIVISION

LOT 10 PLACE SUBDIVISION

LOT 10 PLACE SUBDIVISION

LOT 10 PLACE SUBDIVISION

LOT 10 PLACE SUBDIVISION

LOT 10 PLACE SUBDIVISION

LOT 10 PLACE SUBDIVISION

LOT 10 PLACE SUBDIVISION

LOT 10 PLACE SUBDIVISION

LOT 10 PLACE SUBDIVISION

LOT 10 PLACE SUBDIVISION

LOT 10 PLACE SUBDIVISION

LOT 10 PLACE SUBDIVISION

LOT 10 PLACE SUBDIVISION

LOT 10 PLACE SUBDIVISION

LOT 10 PLACE SUBDIVISION

LOT 10 PLACE SUBDIVISION

LOT 10 PLACE SUBDIVISION

LOT 10 PLACE SUBDIVISIO LOT 9 BLOCK C VILLAGE OF 17.09 MORGAN SCRIPT CONTROL C 13336042700700 DRAME GEORGE 08401010800500 AMBERT PHILLIP H ET LK 25 FT OFF BOUTH END LOTS 19 & 20 SLOCK 4 NC SHAME ADDITION A16 ROOSEVELT FRANKIE IS MARRID TO EARL 120.75 08411031300600 GALBREATH JAMES JR A TRACT OF LAND 100' X 200' LOCATED IN THE ME CORNER OF THE SM 1/4 LYING EAST OF MEMBERSON STREET 816 T19N RIE हार का क्षेत्रकृतिक विश्वतार होते. १९९७मा क्षेत्रकृतिक विश्वतार होते. 09619010500700 GAMBLE CLAUZEL ET UN STREET \$15 YINN RIE

LOT 4 NLOCK 29 NC SHAME
42.53
ADDITION
25 X 1001 14 CANADA
25 X 1001 14 CANADA
26 X 1001 14 CANADA
27 MEST YAPT YCT 14 CL

LOTE 4 & 7 LESS 25 X 40 FT IN NE CL

CORNER OF LOT 6 SL 40 MERRY ADD 10015013200300 DUNLAP HILLIE 10018014101400 GARDNER PERCY A 10018014101500 GARDNER PERCY A 10015014603000 DUNN CHARLES N LOTE 6 8 7 LESS 25 N 66 FT IN NE CORNER OF LOT 6 BL 40 HENRY ADD 011 HAIN STREET CO. 6 4417 10015011100900 GARDNER PERCY HINGFIELD 10018011500300 See a Brief LOTS 1 & 2 BLOCK A MORRIS
RAINEY ADDITION
102 RODSEVELT - , 500
500 X 224'8 Settle 500 and the Astronomy 10015012800500 GARDNER PERCY HINGFIELD COT 12 M COX 20 MC DAME
ADDITIONS
101 EAST PAPT
102 EAST PAPT
103 EAST PAPT
103 EAST PAPT
104 EAST PAPT
105 EAST PAPT
105 EAST PAPT
106 EAST PAPT
107 EAST PAPT
107 EAST PAPT
107 EAST PAPT
107 EAST PAPT
107 EAST PAPT
107 EAST PAPT
107 EAST PAPT
107 EAST PAPT
107 EAST PAPT
107 EAST PAPT
107 EAST PAPT
107 EAST PAPT
107 EAST PAPT
107 EAST PAPT
107 EAST PAPT
107 EAST PAPT
107 EAST PAPT
107 EAST PAPT
107 EAST PAPT
107 EAST PAPT
107 EAST PAPT
107 EAST PAPT
107 EAST PAPT
107 EAST PAPT
107 EAST PAPT
107 EAST PAPT
107 EAST PAPT
107 EAST PAPT
107 EAST PAPT
107 EAST PAPT
107 EAST PAPT
107 EAST PAPT
107 EAST PAPT
107 EAST PAPT
107 EAST PAPT
107 EAST PAPT
107 EAST PAPT
107 EAST PAPT
107 EAST PAPT
107 EAST PAPT
107 EAST PAPT
107 EAST PAPT
107 EAST PAPT
107 EAST PAPT
107 EAST PAPT
107 EAST PAPT
107 EAST PAPT
107 EAST PAPT
107 EAST PAPT
107 EAST PAPT
107 EAST PAPT
107 EAST PAPT
107 EAST PAPT
107 EAST PAPT
107 EAST PAPT
107 EAST PAPT
107 EAST PAPT
107 EAST PAPT
107 EAST PAPT
107 EAST PAPT
107 EAST PAPT
107 EAST PAPT
107 EAST PAPT
107 EAST PAPT
107 EAST PAPT
107 EAST PAPT
107 EAST PAPT
107 EAST PAPT
107 EAST PAPT
107 EAST PAPT
107 EAST PAPT
107 EAST PAPT
107 EAST PAPT
107 EAST PAPT
107 EAST PAPT
107 EAST PAPT
107 EAST PAPT
107 EAST PAPT
107 EAST PAPT
107 EAST PAPT
107 EAST PAPT
107 EAST PAPT
107 EAST PAPT
107 EAST PAPT
107 EAST PAPT
107 EAST PAPT
107 EAST PAPT
107 EAST PAPT
107 EAST PAPT
107 EAST PAPT
107 EAST PAPT
107 EAST PAPT
107 EAST PAPT
107 EAST PAPT
107 EAST PAPT
107 EAST PAPT
107 EAST PAPT
107 EAST PAPT
107 EAST PAPT
107 EAST PAPT
107 EAST PAPT
107 EAST PAPT
107 EAST PAPT
107 EAST PAPT
107 EAST PAPT
107 EAST PAPT
107 EAST PAPT
107 EAST PAPT
107 EAST PAPT
107 EAST PAPT
107 EAST PAPT
107 EAST PAPT
107 EAST PAPT
107 EAST PAPT
107 EAST PAPT
107 EAST PAPT
107 EAST PAPT
107 EAST PAPT
107 EAST PAPT
107 EAST PAPT
107 EAST PAPT
107 EAST PAPT
107 EAST PAPT
107 EAST PAPT
107 EAST PAPT
107 EAST PAPT
107 EAST PAPT
107 EAST PAPT
107 EAST PAPT
107 EAST PAPT
107 EAST PAPT
107 EAST PAPT
107 EAST PAPT
107 EAST PAPT
107 EAST PAPT
107 EAST P A TRACT OF LAND CONTAINING 6 16 956-71 ACRES DESC IN DEED BY 166 PARE 464 8 STRATTE IN LOTE 1 & 0 SZZ T19 RIE 3 ACRES DESC IN DEED 16 ACRES DESC IN DEED 16 ACRES DESC IN DEED 16 ACRES DESC IN DEED 16 ACRES DESC IN DEED BOOK 167 PAGE 147 AND A PARCEL 16 ACRES DESC IN DEED BOOK 161 PAGE 216 232 719 RIE PAGE 216 719 RIE PAGE 10015012800700 GARDNER PERCY MINSFIELD PAGE 318 S32 T17 R1E

LOT 1 BLOCK 18 TONN OF SIDON 122 338.85

LOT 3 BLOCK 7 NHITTINGTON 147.76

SOUTHSIDE ADDITION 166.8

60' X 130' A 72'X1.6. Aprel Ko. 12321030700700 EAKIN MARY P ESTATE 10015021701000 GARDNER PERCY MINGFIELD 10018021701100 GARDNER PERCY HINSPIELD LOTS 26 & 27 LEES A STRIP OF 94.02 5' MIDE OFF THE MEST SIDE OF LOT 26 BLOCK & MC SHAME ADDITION 45' X 100' 10015012001700 ELAN LEGN ET AL and the same 10114021601300 GARDNER PERCY WINGFIELD 10015020900700 ELAM HILLIE EARL ET AL 10114021601400 GARDNER PERCY MINOFIELD

A LOT SITUATED IN LOT 4 MAYFIELD
PLACE RES TISS REST

A 2.77 ACRE TRACT OF LAND IN THE 1.000,07 TO 1.000,07 TO 1.000,07 TO 1.000 THE SM 174 OF THE SM 174

_						197
	10018023400100 ELLIS FRANK EDIAND ET AL	LOT I AND PART LOT E DEED INC. DEED BOOK 148 PARE 124 BLOCK		98411040501700 ASTON PATRICIA J ET	LET 14Z	STREET ACRES SUBDIVISION STREET
(3.4	10114012201000	DEED BOOK 148 PAGE 126 BLOCK 9974 AS 1 MANY ADDITION 901 DENEY BY OF BOUTH SIDE OF	O Nacion	7419010401000		
de de	EPPS LARRY DONNELL ET LIX	PO 290 # 8. OLL WOLLH BIDE FOL 8		MATCH TOWN LEE ET U	200 187	Anna / C
:		DLOCK IS MILLIAMS ADDITION	No wet market	MATLIN ELLA M	10.10	THE LAKES EAST SUB +
	10533030201300	LOT 42 RISING FIN ADDITION 44 W.		06509011901400 MATLIN JASON	37 MEST 1/2	LOT 10 BLOCK 1
· ·	EPPS ROBERT L JR ET AL	45'8 X 125' X IRRES	The state of the s	0018010300200	(50 X I	EST FT OFF HORTH EN
	EPPS ROBERT L JR ET AL	60'8 X 125'	6100	ME JENNIE HAE ET M.	BLOCK 2	
		ADD	****	10015011700900 SEE JENNIE MAE ET AL	120 MES	HOLAURIN
	ENING V FAVETTE CLAV AND A	LOT 19 8 3 PT OFF EAST SIDE LOT	100 a com	DIOSOCOCCOCOCCO SEE MARY FLEMING ET V	TO OF SE L	S SITUATED IN THE SE
ري ده د ري د	08411031400900	404 CROCKETT	A2475-5070-50-50	0101900000900	514 W 400	PIE AND AND AND AND AND AND AND AND AND AND
		JONES EAST GREENHOOD BLOCK LA	ALL THE	SEE HARY FLENING ET V	IN 17.54 DESC IN	BURN DESS BOADS
		LOT 49 BROWNING SUBDIVISION PHASE 1 4327 KING CIRCLE	78 22 4 54 64	DEE HARY FLEHING MY W	IN LESS RO	A # 619 TZZ RIE(273)
	00412030000200 FANCHER DONALD B ET UX	LOT 75 GREEN ACRES SUSDIVISION	141.20	9903021400300 31850N JOHN F ET USE	A STATE OF THE PARTY OF THE PAR	ON ADDITION
. "	08411041000800	LOT 12 BLOCK 2 HADISON PLACE	243.31	09419010801400 11850M MANUEL JR 67 U		AND SUED OF ROBERT E LE
	10113020300100	LOT 3 & THE TRACT LYING IN LOT &	1.562.44	AIBSON NAMED, JR ST U		CLASSIAN CONTRACTOR
1414 1441	FANCHER DONALD & ET UN 12 3 3 1 1 1	AS DESC IN DO 231 PG 173 & DO 1747		BILBERT ROSE BROWN	AVERTO	CA ESTATO
	10113020300210	IN 1/4 OF S13 TIPM RIE  EAST GATE MALL ADDITION THAT PART OF LOT 2 DEEC IN DE247 PGTI EAST GATE MALL S13 TIP RIE	40 84	DESTINATION DIALINIA		
di.	PANCHER DONALD & ET LO	POTI EAST GATE MALL SID TIP RIE		073320000010 <b>6</b>		COL BEEL 32 FAINU EV
• ` •	FANCHER DONALD E ET UN	LOT 29 COUNTRY CLUB ADDITION 129 COUNTRY CLUB DRIVE	CARPER LANGE	BILLILAND E L JR	21.43	RZM LEES ROAD -/
	10114010601400 FANCHER DONALD E ET UN	LOT 4 BLOCK 6 MILLIAMS ADDITION 204 & 204 1/2 SECOND AVE NORTH	218.27	074330000000600 BILLILAND E L JR	· 种种的 一种	
	10114012500100 FANCHER DONALD E ET UX	FOL 1 BLOCK 10 MITTING	174.41	07433000000000 BILLILAND & L JR	20 1/4 - (10/3) 19/40	F ME 1/4 833 720 RZM
		500 THERD AVE NORTH	1	07433000000900 BILLILAND E L JR	1212 100 100	120 120 RZM
	10114012401000 FANCHER J M JR ET UX	A LOT 46 PT X 136 PT IN THE SE 1/4 OF THE NE 1/4 LYING EAST OF THIRD AVE SI4 TIP RIE	137.25	09620010401600 BILLILAND E L JR ET L	DE LAND DE	AND 11 AND A STRIP OF EC IN DO 140 PAGE 93 HALEY ADDITION
	08509011605000		9 41 007.4.		401	The Company Are
	PARMER EARL DALE ET UN	336 HEST ADAMS LOT 9 BLOCK 14 HALEY HEST END	400.05	arvens chances & you	TARRETT PHONE 1	the South day and Act
	FEDERICK MATTIE LUE	204 COLLEGE 40' X 118'S		GIVENS DOROTHY		CINCLE CANADIVISION
	10114040300100 FERGUSON READY MIX CONCR	LOTS 5. 4 & 7 LESS THAT PART SOLD STATE HIGHWAY AS DESC IN				
	4.47.14	DB 135 PAGE 340 BLOCK 1 MAGNER SOUTHEAST ADDITION	the frage and seed	্ৰেম্বাট্ট	. 1702 LE	LORE AVE
	FINCHER CARLTON S ET LIK	E 1/2 OF M 1/2 LOT 9 8 M 1/2 LOT 7 8 M 1/2 OF M 1/2 LOT 5 BLOCK D MILSON MARRIS ADDITION	Vita the name	08411020201100 GLASS JESSIE JR ET UR	811 719	RIE SCHOOL SHEET
٠.	08509010400600	LOT @ BLOCK 5 BOLLEVARD ADD	331.49	08411020200200 BLASS LARRY EARL ET U	TANK TARCE	. 90 X 128 DESC IN DB
	OS510031601100 98 88	LOT 6 BLOCK 5 BOLLEVARD ADD 100' X 190' 17 PART OF LOTS 2 3 6 4 BLOCK 4			DESC IN	DO EDA P 109 E11 TIS
	PINCHER HALLACE TODD	DOUGLAS ADDITION 60 X 138 111 EAST MARKET		GLASS ROBERT E GLESSE	ADDITIO	LOCK S AUSTIN & MRIGHT
	10124010202400	LOT 19 LAKEVIEW ADDITION NO 2	1.111.31	10220010201700 6000N1GHT TOWNY L &	LOT 18	SYCAPORE ST GREENOOD
	FIORANELLI EUGENE M ET U	524 TIP RIE 208 QUAIL TRAIL	•	00712000001200 GOSS CHARLES K	A PARCE	OF LAND CONTAINING
	PISK CECIL D ET UK	0.11 ACRE TRACT IN THE N 1/2 OF SE 1/4 OF SE 1/4 813 TIP RIE SO' N 100'	222.21		H 1/2.0	PERSON SUBDIVISION IN F ME 1/4 SIZ TIPM RIP
	10114022201900 FITZPATRICK ROXIE EY AL	LOT 13 LESS 20 FT OFF MEST END THEREOF BLOCK 76 MADISON JONES	121.44	08412831000500 80SS CLIFTON	LOT 9 L FAIRHAV	VING MEET OF HIGHAY EN ADDITION
		ADDITION 919 & 921 BROAD STREET 30' X 180'		10113040100310	A TRACT	OF LAND IN THE ME 1/-
	10114022202000 FITZPATRICK ROXIE ET AL	1.OT 14 BLOCK TA MADISON JONES	55.69	12261	7-11A 813 T19	DESC IN DB ZGT PG 12
	10114011700400 PLAGS CHARLENE D	ADDITION LOT 7 BLOCK 6 LAMAR ADDITION GO X 96 X IRRES	61.12	10015014402900 8089 TRAVIS	BO FT N	S X 40 FT ESM IN LOT
		1200 JORDAN		10019014402900		
	FLANAGAM THOMAS M JR ETLIK	LOT 4 BLOCK 39 BOLLEVARD ADDITION 113 EAST JEFF DAVIB	21 2.1 special control (2.1 cm)	GOSS TRAVIS	BLOCK 4	O HENRY ADDITION TO
, .	0102000000000 FLEMING CAROLINE	MITES HOMES STRDIALSION	109.70	06510021000300	A PART OF THE PART	A CONTROL MAN
	01018000001000 FLEMING EDWARD S ET AL	A TRACT OF LAND IN SE CORNER OF SM 1/4 LYING SOUTH OF RAILROAD	23.66	ORAGEON KEITH A ET US	1	the state of the s
, ,	00509010000100	LOT 14 MAIN ACT II JOHNSON	- C C C C C C C C		DE LOCK 2	PAGE 478 CHANGON & CL
	PLEMING HAVE E	SUBDIVISION NO S26 TAYLOR DRIVE	SERVICE CHARGE	09420041200200 139	Parte IVe	or a shoot, Took or
Ŋ.	A market	are or missing the best of the control of the contr	· Beatrain comercial	and the state of t		

288 The second of the second o	A CHARLES AND SOLUTION	
1 100	GRANT JOHN M	17TA BENA
	13336000001017 BREEN JOE B	A 0.29 ACRE TRACT OF LAND BEING THE STORY STORY STORY STORY STORY OF THE FORMER R B SCHLATER THE STORY PROPERTY IN SE 1/4
DEED BOOK 140 PAGE 153 -18 FT	77.4345552 F3	836 T18 R2M (100' X 125') A PARCEL OF LAND SOUTH OF LOT 64
1 10 10 10 10 10 10 10 10 10 10 10 10 10	BREENVILLE LBR CO 10124040104400	LAKEVIEN SUBDIVISION NO 3
	BREENAITTE CONSEN CO WASHING	
M 1/2 LOTS 11 & 12 & A STRIP OF	08509010300600 BREENHOOD LEFLORE REALTY 8 08411032300100	47 FY OFF MEST SIDE LOT 27 & 127.60
2 400 PARSONS NO PROPERTY AND ADMINISTRATION OF THE PARSON	GREEDHOOD LIMBER CO. A. A.	
PLOT 44 SMLEY CAPSITE 93.12	S COD TO STATE OF THE STATE OF	· · · · · · · · · · · · · · · · · · ·
A TRACE OF LAND LOCATED IN LOTE 433.40 23 a 2 MEET OF PUBLIC GRAVEL	SREENHOOD LUNBER CO	PART OF LOTS 25:22 A 27 SEES IN DB 89 FG 10 BLOCK 97 CA MADISON JONES ADDITION 13' X 20' X INRES A 14 TOSPICE A 12' A 15' A 1015 CARROLLTON AND
LOT : BOOK : ONEAL		
ADDITION DESCRIPTION OF THE PROPERTY OF THE PR		IN DB 85 PG 101 BLOCK AND THE THE THE THE THE THE THE THE THE THE
201 MEST CLEVELAND	08411032300400 BREENHOOD LUMBER CO	30 PT X 150 PT IN HIDDLE LOT ( PT) 28-80 28 DESC IN DEED BOOK 142 PAGE 310 BLOCK 9 MADISON JONES ADD
BOLLEVARD ADDITION LOT 17 BLOCK 3 246.62	08411032400300 GREENHOOD LUMBER CO	50 X 100.  55 FT OFF EAST SIDE LOTS 1 & 4  52.28  BLOCK 1 HABISON JONES ADDITION
NESTFIELD PLACE ADDITION 332 HITCHELL LOT 16 PROMING SUBDIVISION 313.12	GREENHOOD LUNGER CO (C) (C) (C) (C) (C) (C) (C) (C) (C) (C)	55' X 205' N INRE   LOT 27 BLOCK 6 MAGNER SOUTHEAST   451-50
78 54'K'Z18 19'X IRR	BRIFFIN THOMAS ET AL	ADDITION 1025 RUSSELL
LOT 25 PRODRICK SUBSIVISON 365.56	08411030400700 GUERRA CLARA	LOT 23 BLOCK 34 GREER 4.34 SUBDIVISION TO MADISON JONES ADDITION
IN LOT 16 DESC IN DEED BOOK 95 PAGE 197 BLOCK 4 HADISON JONES	09619040701700 GUICE CLARENCE ET UX	LOT 23 BLOCK 2 225.34 SETFIELD PLACE ADDITION 239 HITCHELL STORES
ADDITIONS LOT 14 PAIN SUBD NO 2 225.81 2 913 HOSBON STREET	08510043001200 GULLEDGE LUCINDA	SOUTH 20 FT OF A 50 FT STRIP 39.01 OF LAND IN LOTS 6 8 6 BLOCK 2 DESC IN DEED BOOK 161 PAGE 45
LOT 5 BLOCK 3 MHITTINGTON ADD 14-33	The state of the s	JOHNSON EURVEY ADDITION 316 STEPHENS
LOTS 3 6.4 SLOCK 3 MHITTINGTON 229.70 ADDITIONS 117 MERT STORE	06522000000600 GUNBO HUNTING CLUB INC:- 25	DB 247 PG 124
SO FT OFF SOUTH END LOT 7 SLOCK (4-20-3-2) 200.07	08411030800800 HADDON NDRA B	LOT 10 BLOCK 2 BIRCHHOOD
222 A 224 MEST HOLAURIN  TO THE OFF MEST SIDE OF NORTH AND SIDE OF MORTH	10114041401400 (070 751	TOT ELIZABETH LOT 11 BLOCK 15 HAGNER
344 BLOCK & NC SHAME ADDITION 200 EAST-INCLAURIN	MAINES TERRY N 06317000001100	SOUTHEAST ADDITION A TRACT OF LAND IN THE ME CORNER 105.74 OF THE SE 1/4 LYING EAST OF
LOT 12 BLOCK 20 NC SHANE 65.34 ADDITIONS: 101 EARLY AFT	MALEY CHARLES N ET UN	GRAVEL ROAD 817 T20 R2E  2 5 ACRESSIT IN E 1/2 OF SN 1/4 72.40
LOT 13 BLOCK 20 NC SHAME 74.06 ADDITIONS		
ADDITIONS 103 EASTLYAFT  AND LOTS 9 EIG BLOCK 20 MC SHAME 168.42  ADDITIONS	14915000000400 MALL O D ET UR	HIN LESS ROAD  A TRACT OF LAND LOCATED IN LOT 2  MEST OF PUBLIC GRAVEL ROAD  SIG TIT ROM  LOT 5 RIVERSIDE HEIGHTS  61: X 91: X IRRE®  NO 2 ALTA VISTA  BO FT OFF MEST SIDE LOT 12  BLOCK 5 VILLAGE OF NORGAM  43-34  BLOCK 5 VILLAGE OF NORGAM
ADDITION 3 100 EAST TART 25 OF MEST END OF A LOT 19.93 57 N N S X 100 E S N IN LOT 22 10 COL MEMORY ADDITION	08504030400700	LOT 5 RIVERSIDE HEIGHTS 503.21
BLOCK S MENRY ADDITION 25' N STAIL 50' OFF MEST END LOT 22 DESC IN 181.05	13336041200900	NO 2 ALTA VISTA  50 FT OFF KEST SIDE LOT 12  64.36  BLOCK 6 VILLAGE OF MORGAN  LOT 6 BLOCK 14 BOLLEVAND ADD  242.66
ADOVI I GOLES	OBSIGOZOBOCZOO HAUMONS ROBERT ALLAN ETUK	LOT 6 BLOCK 14 BOLLEVARD ADD 262.88
BO' X ST! LOT 4 LES 25' OFF MEST END 354.64 BLOCK BO MADISON JONES ADDITION	TOUTIONS NODENT ACCOUNT COM	100 EST 17-19 BLOCK
BLOCK US MADITION JONES ADDITION 25' OFF WEST END LOT 4 BLOCK 63 78.24 MADISON JONES ADDITION	HAMPILTON DAISY B	MHITTINGTON ADDITION 434 MEST STONE 3744 97 X 100 AMERICAN
616 TEAR AVE 1	10114012701000 HAMPTON DOROTHY ET ALTERIA	12-15-72 0181 0179 203-11 LOT 13 BLOCK I EASTLANN ANDITION
ADDITION 6 419-612-61 A-D B-C AVE I	10124011001200 HANRICK LEE F III ET UN	LOT 154 LANCYIDA ADDITION 64 437.78
END BLOCK'S MENEY ADDITION 723 F.FL.TON	04016000002500 HANSON JAHES CLIFTON ETUX	LOT 26 BRALEY CAPETIE SUBDIVISION B16 TZIN RIE
A PARGEL OF LAND 120' N 90' 41.06 SITUMED IN M1/2 OF MM 1/4 SIL 719 RIG	06510040100200 HARDY MILLIAM E	LOTS 17-19 BLOCK Y  MINITIMOTON ADDITION 434 MEST STORE 57' X 100' 12-16-72 O181 0179 203-11 12-16-72 O181 0179 203-11 12-16-72 O181 0179 203-11 12-16-72 O181 0179 203-11 12-16-72 O181 0179 203-11 12-17-17-17-17-17-17-17-17-17-17-17-17-17-

<b>b</b>	The second second with	(B) (A)	7.27	
DOWNERS OF THE PARTY OF THE PAR		The same of the same of the	PROSE AND SUPERAL LOT & BLOCK P FRAISER COMMERCIAL ADDITION 400 TALLLAMATCHIE LOT 18 GREENMOD HOMES ADDITION 234 MEET ADMS	283
LOT 42 GREEN ACRES BUE	512.02 B12.02	08408010100800	LOT . BLOCK P FRAISER	962.41
	224.90	HARPER LEASING SERV INC.	400 TALLAMATCHIE	TO COMPANY OF THE COM
BIP TIP RIME WELF AND	Professional Residence	OSBOPOLIAGEICO HARRELL DANNY L ET UN	LOT 18 GREENHOOD HOMES ADDITION	296.07
LOT 109 THE LAKES BAS	والمراجع والمراز والمستناء المستناء المستناء	al was to the interest of the	20. N 110. Carl Land Company of the	State of the State
HO 3		08510041700300 HARRELL MARGUITA	LOT 2 BLOCK 3 HC NEILL ADDITION	112.93
MEST 1/2 LOT 10 BLOCK	161.71		LOT 2 BLOCK 3 HC NEILL ADDITION 40' X 120' 403 & 406 PELICAN	Marie Control of the
MEET ADAMS ADDITION	ADAMS		LAT & LIPSE BO FT OFF MORTH FND . *	107.19×
S. LOT 1 LENG T PT OFF H	ORTH END 72.41		BLOCK 2 JOHNSON SURVEY ADDITION SO' N 100'	
BLOCK 21 HENRY ADDITION	The state of the s	00010042001400	BO' OFF NORTH END LOT 9 BLOCK 2	70.84
LOT 8 BLOCK 2 HC SHAN	E ADDITION 177.30	08510043001600 HARRELL MARGUITA	50' OFF NORTH END LOT 9 BLOCK 2 JOHNSON SURVEY ADDITION 50' X 50' 209 YOUNG REAR	San San San
125 HEST HOLAURIN	at the second of the second		209 YOUNG REAR	Control of the Contro
4.4 ACRES SITUATED IN	THE SE 1/4 44.90	09619040601300 HARRIES RICHARD ET LECHTON	LOT 7 BLOCK 2 KINSROUGH MEST END ADDITION (6	
			LOT 4 BLOCK & MALEY MEST END	187-40
9.7 ACRES (N 8 1/2 OF DESC IN 08 197 PG 740	SE 1/4	The second secon	CO. H 1401 We trouble of the Land	CT BY BOACH SHOT SHOW OF THE AND AND AND AND AND AND AND AND AND AND
SIO TZZ RIC. GES MA		10632010200100	A PARCEL OF LAND SITUATED IN LOT	P110 WALLES TO THE TOTAL TO
LESS ROAD POR	the state of the state of the state of	HARRIS ANNIE LEE	A PARCEL OF LAND SITUATED IN LOTS ON A SET OF LAND SITUATED IN LOTS ON A SET OF LOTS ON A S	relation in the second
LOT 3 BLOCK I LITTLE B	END 409.66	09619040100800 HARRIS CLEMIE &	AT MEN SERVICE	316.10
(1191 × 3301) 601 ROBE	RT E LEE	HARRIS CLEMIE 6	LOT 4 RUTH TOLLIVER SINS	Personal Property Control of the Con
LOT 21 PARK BURD NO B	306.00		LOS JEFFRIES ST	ALE STATE OF THE S
CALLE AND A STATE				
W B/2 OF B B/2 LOT 12	00 00 00 00 00 00 00 00 00 00 00 00 00	10114020303100	LOTE 29 & 31 BLOCK 1 MICHOLS	17 107 66 7 7
EM TO LESS 55 PT OFF	NORTH END	HARRIE HENRY D	SO ELM STREET OF THE PARTY OF	A STATE OF THE PROPERTY AND A STATE OF
EOT 13 LESS 55 PT OFF		10114012901200	LOT 27 BLOCK I EASTLAND	
1/2 OF SEC 32	VING EAST L. 10.75 196.69	HARRIS ISRAEL ET LA	LOT 101 ADDITION OF E	Treat or one care to the
S32 T21 R2M LESS ROAD	and the same	10632040401700	LOT 101	101.30
E 1/2 OF HM 1/4 830 T	20 RZM 180.79.	10632040401700 HARRIS J C	RISING SLM ADDITION NO Z	And the said of the said of the said
10 11 14 15 15 15 15 15 15 15 15 15 15 15 15 15	720 92bi 06.74	08411030300100	LOT 45 LESS & EXCEPT 12 1/2 FT	238.70
Service Name of the San San San San San San San San San San	Marie Committee of the	MARRIS JERRY		All Charles and the Art of the second of the Art of the
59 1/4 533 TZO RZM	269.13		JONES ADDITION 110 MINCHESTER 50' X 143'	
The same of the same of the same of	STRIP OF 186.91	2 + We to.	LOT 44 LESS & EXCEPT 12 1/2 FT	134.22
LAND DEEC IN DO 148 P	AGE 93	08411030300200 MARRIS JERRY	OFF MEST END THEREOF AS DESCRIBED IN DEED BOOK 138 PAGE	Walland Co.
401 MEELER		541.5kg	225 BLOCK 34 GREER SUDDIVISION TO MADISON JONES ADDITION	
LOT 31 PROMISE SURDI	VISION 292.67	and the second s	50° X 143°	The state of the s
LOT 45 BROWNING BURDS	VISION 274.48	08230000000900 HARRIB JERRY M	A PARCEL OF LAND IN SH 1/4 OF NE 1/4 (100 X 225) 530 T20 R2E	412.64
PHASE 1 4348 KING CIRCLE	The story of the second second	08509011402700	LOT 24 ORSENHOOD HOMES ADDITION	170.33
LOT II BLOCK P AUSTIN	6 MIGHT 14 120.38	MARRIS JERRY M ET UR WILLE	363 MEST MONROE	A Name of the Control
EA FOR WOOLLOW	regiatif to retuitigig sameren.	09619041500100 P	LOT 31 MESTGATE SUBDIVISION	200.15
996 C 00 - \$ 1990	PM 1/4 - 174 - 290.37	. vest i tro	ITTA BENA MS	The state of the s
BIL TIP RIE	Participation of the second of	OP619010400100 HARRIS JOHNNY JR ET UN ANTENNE	407 BIRCH STREET	
A PARCEL TO N 125 DES	E IN DO 222 201.44	08411040401500		96.90
PASE 641 AND A PARCEL	90 H 125	HARRIS KENNETH N	1912 GRENADA BLVD	WHI Salvi I Yaka
	& MITCHIT 60.53	08411040401600	LOT 15 LESS 40 FT OFF EAST SIDE THEREOF BLOCK 1 DESC IN	6.60
		HARRIS KENNETH M	DEED BOOK 155 PAGE 137 ROSEHOOD ADDITION 1910 GRENADA BLVD	
	TIOM 820 TI . Z62.05		1910 GRENADA BLVD	A STATE OF THE STA
444		08308030101300 HARRIS LIZZIE CARPENTER	1 76 ACRES IN E1/2 OF SE 1/4 DESC IN DEED BOOK 94 PAGE 316	13.70
1- OF LOT IL & PART OF L	OTS 10 & 12		DESC IN DEED BOOK 94 PAGE 316 58 T19 RZE LOT 4 LESS 0.05 ACRE IN SM CORNER TO USA DEEC IN DB 276 PG 44 RISING SUN ADDITION NO 4A	and the second
M 1/2 OF HE 1/4 SIZ	TION RIM	10533030802400 HARRIS LOVETT	CORNER TO USA DESC IN DB 276	37.43
LOT & LYING MEST OF	139.00 ···	ALT OF	CONMER TO USA DESC IN DB 276 PG 44 RISING SUM ADDITION NO 4A BO N 102 N HONES LOT ZZ BLOCK B MESTFIELD PLACE ADDITION A24 HITCHCLL	
90' X 250' X IRRES	• Carrier and Artist a	09619040202900	LOT 22 BLOCK 3	222.30
THE SE 1/4 DESC AS TO	RE NE 1/4 OF 427.33	HARRIS MARY CLA	MESTFIELD PLACE ADDITION	Later production of the second
S V AND DESC IN DB Z	67 PG 129	10 P. C. 10	** I	The state of the s
SO FT NAS X 60 FT EM	1 IN LOT 45.31	00017011200300	LOT 4 BLOCK 2 ZOA ADDITION	189.92
11 BLOCK 40 HENRY ADI	Profession	HARVEY B J JR	LOT 1 & 2 SLOCK 9 MALEY MEST END  LOT 4 SLOCK 3 ZOA ADDITION  SO X 100  LOT 18 MINES SUBDIVISION  SO'S X 130  LOT 19  MILES HOMES SUBDIVISION  43 PT OFF MORTH END LOT 33  BLOCK & MC GHAME ADDITION  4 FT OFF MEST PLO LOT 5. ALL  LOT 4 & 16 PT OFF EAST SUBLISHED  LOT 5 & 16 PT OFF EAST SUBLISHED  LOT 4 & 16 PT OFF EAST SUBLISHED  LOT 5 & 16 PT OF	
LOT TO LESS 30' OFF	MEST END 623.02	O1020000002200 HAMKING BENJANIN F	NILES HONES SUBDIVISION	264.37
DESC IN DEED BOOK 18 BLOCK 40 HENRY ADDIT	O PAGE ESE		65'S X 130'	- New York Control of the Control of
BIS MAIN STREET		O1020000002600 HAMKINS NEHENIAM ET UK	HILES HOMES SUBDIVISION	
LOT 9 BLOCK 2 LORE A	DOIYION 77 77 443 264.45	10015012002100	43 PT OFF NORTH END LOT 33	本。17-32 (1) (1) (1) (1) (1) (1) (1) (1) (1) (1)
A PARCEL OF LAND IN	LOT 4 401.47	HANKING ROSE ALICE	BLOCK & MC SHARE ADDITION	The state of the s
DO LOCK 26 DOUGLAS ADD	HON & OLA)	HAYDEN MC KINLEY ET UN JAKE	LOT 4 & 14 PT OFF. EAST SIDE LOT	A STANKE OF THE
51 H 42 H IRRES	A STATE OF THE PARTY OF THE PAR	Canal Anna State of the Co	BLOCK 10 NC SHANE ADDITION	
# 1/2 Lot 2 #LOCK.1	171.30	13.00	THE PARTY OF THE P	and the same of
An Addition Library	The transfer of the contract o	TO IT WE ARE SUPPOSED AND AND STREET OF STREET OF STREET	LOT 19 MILES HOMES SUBDIVISION  43 PT OFF NORTH END LOT 33 BLOCK & NC SHAME ADDITION  A FT OFF MEST END LOT 6. ALL  LOT 4 & 14 FT OFF EAST SIDE LOT  7 DESC IN DEED BOOK 4 PAGE 240 BLOCK 10 NC SHAME ADDITION  302 & 304 BROADS HERS. (1874)	<b>文档等的</b> 1.5.1.1.1.1.1.1.1.1.1.1.1.1.1.1.1.1.1.1

7.4		and half the job. A pay		
	Public N	otice		
	09917011301000 HAYS ARCHIE TRUST ESTATE	LOTE 6 & 6 BLOCK 6 ZOA ADDITION 148.78	***************************************	015 EAST BARTON 04-19-745 0186-029
	08509030401300 HEINRICH JULIE J	LOT 13 BLOCK & MACNEW ADDITION 274.00	HONY JOHN CHARLES	MI/2 LOT 9 SLOCK 1 MEET AMANS ADDITION OF THE STATE OF TH
	10114020900400 HEMPHILL LOUIS	PEEMEE ADDITION GO' X 70'		PART OF UNETE 23 & 24 AND ALL THE SM 1/4 OF SE 1/4 MORTH OF
	10114021000200 (100011) HEMPHILL LOUIS	A PART OF LOTS 2 & 3 DESC IN 56 38.33 205 PAGE 492 BLOCK 7 PEEBLES	00104000001000	PART OF LIST 23 & PART OR SE 1/
	10114020101000	ADDITION 318 ALS & C. ASH STREET LOT 14 BARRENTINE & NCCAIN 84.28		LESS MONEY
	HEMMILL LOUIS ET AL	ADDITION 413 BARRENTINE	THE RESERVE THE PROPERTY OF THE PARTY OF THE	PER EST BEAT SLUCK & JUNESON
	10220040201000 HEMPHILL RICHARD ER EST	THE MORTH 6 ACRES IN THE N 1/2 OF M 1/2 OF E 1/2 OF M 1/2 OF E 1/2 OF M 1/2 OF E 1/4 SEO TIP REE		214 YOUNG STREET
	10220040201010 HEMPHILL RICHARD SR EST	THE SOUTH 2 ACRES IN THE N 1/2 21.95 OF N 1/2 OF E 1/2 OF N 1/2 OF NE 1/4 250 T19N R2E	HORTON ELDRED A STATE OF	A LOT OR PY X 83 PT SITUATED
	10114022800700 HENPHILL RONALD LEE	LOT 11 LESS 10' OFF EAST DID 165.63	10010014700900 7 3 F-74	PART LOT SUBLOCK 9 HENRY ADD
		OFF EAST END THEREOF BLOCK WITHAUSEN AND SON-JONES ADDITION 717 AVE 1 LOT 7 BLOCK 22 MAINTINGTON 18-69	10432000002100 TIME MORTON ELDRED ET LINES	1 43 ACT OF LEAR BESTVISTOR OF LOT 1 EXC IN DEED SOOK 97 PAGE 238 21 719 RES 100 OFF SOUTH SIDE LET 1 COX 13 WILLIAMS ADDITION
	10015041000700 HENDERSON TRENE	ADDITION A	HORTON ELDRED ET UN	FOLS & TO CE SOLLH
	10015014201100 HENDERSON IRENE ESTATE	LOT 10 AND 5 FEET OFF MEST 108.34 SIDE LOT 9 BLOCK 2 MHITTINGTON ADDITION	W. T. T. W. L. D. T. T. C.	ADDITION SET OFF EAST SIDE LOT
	10015014201300 MENDERSON IRENE ESTATE	LOT & BLOCK 2 MITTINGTON 66.03	A CONTROL OF THE PARTY OF THE P	61 H 140 H IRREA
1	02908000000500	207 EAST STONE 64 ACRE SITUATED IN UNIT 17 164-16	HOMARD HARY AUGUST AND THE STATE OF THE STATE OF THE STATE OF THE STATE OF THE STATE OF THE STATE OF THE STATE OF THE STATE OF THE STATE OF THE STATE OF THE STATE OF THE STATE OF THE STATE OF THE STATE OF THE STATE OF T	LNIT E EDEPATER MANOR PHASE ! LOT P BLOCK O HEST KINGROUMM ADDITION FOR
	HENDERSON JOHN MAYNE ET	59 T21 R1M 140' X 200' SM 1/4 OF NE 1/4 SEO T19N R2E 408.02	08412040800800 HOHARD VIRGINIA	LOT 79 THEW LAKES EAST SUBDIVISION PART 2 2910 CADILLAC COVE
	-ENDERSON KK 029080000000000	1 ACRE SITUATED IN NE 1/4 OF	04931031401000 HUDSON ROOSEVELT JR ET U	LOT 22 & CAST 20 FT OF LOT 21
	MENDERSON MAYNE	THE NM 1/4 DESC IN DEED BOOK 195 PAGE 169 59 T21 RIM	10015011602100 HEFFMAN DOROTHY M ET AL	SO-NISO S 1/2 LOT'S & ALL LOT 12. BLOCK 1 BY SHAME ADDITION
	HEADRIX CARRIE H	LOT 4 BLOCK 71 HENRY ADDITION 156.04	10533000001200 HUGHEZ JOHN E TET UX	TRACT IN BENEVA OF SE 1/4 DESC IN DB 10726 428 533 TIP RIE
1	HENDRIX JOHNNY 15829040400100	11-02-77 0200-0110 4 348.02 LOT 1 DEBC IN DEED BOOK 92 PAGE	10114022001300 HURT LILLIE THURHAN ESTAT	40 FT X 100 FT IN LOTE 9 & 12 DESC IN CREES BOOK 110 PAGE 85 BLOCK 43 EMBISON JONES ADDITION 717 BROAD 100
	HENRY LEE ROY ET UN	29) BLOCK 1 SMIFTONN & PART DEBC IN DB 234 PAG 266 B-29-19-2M	08412040601500	
2.9	08510042902100 HENRY HILLIE	PART LOTS 1 2 & 3 BLOCK 3 96.99 JOHNSON BLRYEV ADDITION 225 STEPHENS	HURT MAYNARD ET LOC	LOT 104 TEN LAKES EAST SLEED PART NO 32 229 VALLEY DRIVE 71' X 125 2 IRRES
i.	09411030200210 HENSON GEORGIA MARIE ETAL	A TRACT OF LAND IN N1/2 LOT 19 4.34 GRENADA BLVD ADD 82' N 84'	JACKSON CHARLES ARTHUR ET	TO HENRY RODITION
	04931030600200 HENSON MILLEAM R ET LIX	LOTS 3 & 4 BLOCK 7 LAME . 234.94 ADDITION 100 X 140	08510011200900 JACKSON DONALD ET LIK	LOT 24 BLOCK & MILSON-HARRIS ADDITION 000 X 150'3. 501 CROCK(27)
,	10124040104500 HERRING MARDELL ET LIK	A PARCEL OF LAND SOUTH OF LOT 48	10010010800100 JACKSON EDMARD R ET AL	LOT 1 BLOCK 22 HENRY ADDITION
	04931020001200	146 13' X 131 73' 40 PT N & S X 60 PT E & M SOUTH 119.16 OF RAILBOAD AND MORTH OF NC NUTT	09620021501800 JACKSON HENRY L ET LIX	LOTE 5 4 TE M 1/2 LOT 4 BLOCK GREER ADDITION ST 5 X POINTS X 188
2.	HEY DAVID L ET UR	LAKE DESC IN DB 114 PG 526 AND DB 117 PG 54 IRREG TRACTS TO	10018022300810 JACKSON KING N ET UX	SOUTH 1/2 LDT 8 AND NORTH 1/2 LOT 9 BLOOK 8 BARNES & PHILLIP
	09917011101400 HICKS MARY ANN ET AL	LOTS 4 & 7 BLOCK 4 ZDA ADDITION 67.84	0942003030300 JACKSON ROSTE B	SOUTH 1/2 DV 6 AND NORTH 1/2 LOT 9 SLOGE 8 BANKES 8 PHILLIP! TO THE HERY ADDITION 60 M.13 04-27-62 M.15 ALLOT 165 LESS 30 PT OF SOUTHWING THEREOF BLOCK A CONTROL OF STREET ADDITION 1/2/2/2
Ţ.,	10533030902200		Tan et a	OFF SOUTH REIDE THEREOF BLOCK A HORRIS RUDBEY ADDITION LOTS 67 AND 68 RISING SUN ADD
• .	MILL BOSBY ET AL 08510011302300	LOT 6 RISING SUN ADDITION NO 4A 90.44  THAT PART OF LOTE 2 & 2 0ESC 140.79 IN 0EED BOOK 144 PAGE 846	10533030405500 JEEMS, JOHNNY L ET AL 10533030405700	NO 2 10-02:123 X IRRED LOT 46 RITHIN SLN ADDITION #2
	HILL J B ET LIX	IN DEED BOOK 146 PAGE 846 RIVERSIDE ADDITION 76 N 126 X IRREG 723 CROCKETT	JEEKS JOHNNY L ET SKYNN	66' OFF EAST SIDE LOT 3 AND A FT N 200 ST STRIP LYING EAST O
• '	09917011100800 HILL BADIE	LOTS 15 & 16 LESS 50 FT OFF 1443-92 MEST END BLOCK 4 ZOA ADDITION 2100 MEST TAFT AVE 100 K 151 X INVES	JENCINE TOWN DVAID	THE EASTERN BOUNDARY LINE OF L
	09917011101100	LOT 1 LERS PART DESC IN DB 14Z 106.47	10016011500200	LOT 2 BLOCK & MITTINGTON
V. N	HILL SADIE HAE	400 COMMON	10015011301400 JENNINGS ELZIE	LOT 2 MUSIC S SHITTINGTON SOUTHERS ADDITION SOS PINE THEET LIFE ESTATE LIFE ESTATE AND ADDITION AT A RECTANGLAR SUMPS TRACT OF LAND IN TRESS 1/2 OF THE S 1/2
i or	09620031202500 HINES CLAUDETTE B	12-17-73 0184 0512 467.84 LOTS 20 8 21 BLOCK & HALEY	OP619020200810 JOHNSON ANNIE MILLIAM	A RECTANGE OF SHAPED TRACT OF
4, 0,	erasji i rijeta jeljeta	218 LINCOLN	JOHNSON ANNIE MILLIAM	LAND IN TEN 1/2 OF THE R 1/2 OF THE SHITE SIP TIP RIN

3401040400100		A PARCEL OF LAND DESC AS	LOT I CALL SECTION	390.42	THORITION THOSE IS	ET DX	SIZ HIDELL	मिक्ट
DEGOOD BORDON E	ET AL	IN DO 204 PG 345 SITUATE 8 1/2 SI TIPH RIE	"在这种"的"是是这	10	425000001400 9050N AUBREY (	ESTATE OF THE	B	LEIM A MA
8401040400200 88000 GORDON E	ET AL	A PARCEL OF LAND DESC AS ON MAP IN DS 204 PG 365 IN 8 1/8 81 T19N RIE	107 8 771 144451	494.42	***	ET AL	LOT & SLOCK 1	SITT INSTO
0124020301000 08G000 GORDON #		LOT TO GLENDALE SUBD PAR 67 X 168 X IRREG 1252 GLENDALE	T 100 1	10	015011701400 HOSON BRENDA (		CELDORA HAVE ES	ATE)
0124020302100 086000 GORDON E	inida in inggana ET AL	LOT 21 GLENDALE SUDDIVIS	ton es	288.74	509042701100 HRSON H PARKET	i <del>de</del>	E 1/2 LOT 12 BL 124 MODL 15 LOT E LESS 17 P THEREOF AND A B	FOFF MEST
0124030101000 086000 QOKDON B		LOT 123 GLENDALE GUBD PA 76' X 125' 2406 MURPHREE DRIVE	RT NO E	437.89	A STATE OF THE STA		DO 122 PAGE 424	arocx a
9510037400710 986000 60RDON E		M1/2 OF LOT 7 BLOCK 72 H 50 H 132 H IRREG	EHRY ADD	404.15 01	619010500300 Secon J T	•	107 KINBROUGH LOT 10 PARK SUS 908 HOSSON STRE	NO E
0124010404000 086000 GORDON E	1 - 1 - 1 - 1 - 1 - 1 - 1 - 1 - 1 - 1 -	TOP MEST HASHINGTON LOT 92 LAKEVIEN ADDITION 111 CANARY COVE	1 NO 9		0220020301600 00050N J Y		PART OF LOT 4 1	EED FOR HEL
0124020205800	1. 1. 1. 1. 1. 1. 1. 1. 1. 1. 1. 1. 1. 1	107' X 150'	т но 1 3 3 24 4		220020401200 DWSON J T		PART OF LOTE 4 MELL SITE J T SUBDIVISION PART OF LOTE 1 NC SHAME ADDIT	6 USED FO
08900D 60RDON E 0124020205900 08900D 60RDON E	7.52	LOT 64 GLENDALE SUBDIVE PART 1 (130' N 125' N IS		290.12 J	0015012400210 DHISON D C		PART OF LOTS :	2 BLOCK
0124020300600	ration in	1201 GLENDALE CIRCLE 107 8 GLENDALE SUBD PART 70' H 148' H IRRES	374	75.87	001501Z400100 HHSON D C ET		MC SHAME ADDIT	
0124020302300	370		ION PART	616.13	0114022400400 DHISON PEARLIE		AND & LESS THE	PART DESC AGE 254 BLI DDITION
09000D GORDON &		1226 GLENDALE CIRCLE	3312Hart	609.43	0016012000600		TOT AND	PLOCK &
096000 80RD0H &		1224 GLDDALE CIRCLE	Land	1.0	9420010700900	4	NCHAME ADDIT	
OBGOOD GORDON E	ET 14	SLENDALE SUBD PART NO 1 2408 MURPHREE DRIVE 76' N 125'	2-0-10 N		CHARLE	TEXAS	BOI SCHEY	INBROUGH I
0124030101100 09600D BORDON E	ET LIX	LOT 124 GLENDALE SUED P. 78' X 125' 2604 PLEPHREE DRIVE	URT NO 1	100.30	PAIPO40400400 ONES AUNDRA L		END ADDITION 107 JEFFERIES	A Carlot
0124030101200 0BG00D GORDON E	ET UK	LOT 126 BLENDALE SUBD P 76' X 125' 2402 PLEPPERE DRIVE	ARY NO S CONTINUES	440.57	0015011300900 ONES HENRY & N	ARY	LOTE 19 & 14 LYING IMMEDIA 94 HENRY ADD 120 LESS PARTS	DESC IN DR
0124030402900 08600D BORDON E	ET UX	LOT 13 BLENS ESTATES SU 301 ORCHARD		783.04	3336000100300		PAGE 740 HCD	ME ADD RIM
0533020400100 08000D GORDON &	ET LIX	LOT 34 RISING SUN ADDIT 229 CHAMPAGNE ETREET 68' X 131' X IRREG	ION #1		ONES JOHN	e de la companya de la companya de la companya de la companya de la companya de la companya de la companya de La companya de la co	A 80 PT X 150 DESC AS LOT 2 S36 T18 R2H GO' X 150'	IN THE NE
0633030500300 080000 60RDOW E	ET UN	LOT 65 RISING SUM ADDIT 201 RUCKER CIRCLE 67' X 127' X IRREG	ION #4	. 465.34 10 Symbologic Ji	0015013200700 DNES LILLIE T	ET AL	LOT 8 BLOCK S	HE BUNE
00010011600200 0000ES JACK R ER	EY LOX	LOS S AND M 1/Z LOT 9 B			5932000000400 ONES LUCY BROM	· Sally j	PAGE 69 -130	36- 832 TI
98510011400300	•	16 CROCKETT	RR18	187.81	0114040901300 ONES MARY & HE	<b>67</b>	ADDITION 50	LACHER SOUT
ODGES JACK R SA	ET LIN	S14 CROCKETY S0' X 150'			0533030404700 ONES PAUL JR E	r ux mint	RIBING SUN ADD	TTION NO 2
4924000000900 IOLEHAN DOUGLAS	<b>.</b>	1 24 ACRE BITUATED IN A OF SE 1/4 SZ4 T17 RZM LESS ROAD		J.	DO15013100500 DNES REBECCA H	1. 100 利用的。	LOT 1 DESC DE PAGE 267 BLOC ADDITION 401 MEST TAPTS	
08308040002200 IOLLIDAY ANDREM	JOE ET AL	A PARCEL OF LAND SITUAT M 1/2 OF SE 1/4 SOUTH C SO TIP RZE.	ED IN THE	102.07	015024000400 URNEY M K		LOT 4 BLOCK	OAK GROVE
04931030400100 #DLLIMAN DAVID #	١.,	A LOT ON FORMER RAILROY GROUNDS IN SH 1/4 (OLD STATION LOT) IRREGULAR TO SCHLATER \$31 TZI RIF	D DEPOT	49.90	1720000000410	1 1 1 1 1 1 1 1 1 1 1 1 1 1 1 1 1 1 1	A 3.0 ACRE TRA	T OF LAND
		TO SCHLATER 831 TZ1 RIN 80'S X 140'S K IRRES THAT PARCEL OF LAND LOC					N 1/2 SECT LOTT HOUSE BITE SECT RIGHT-OF-HAY	*** ***
HP31030400600 DLLIMAN DAVID M		ME CORNER OF THE LANDS APPEARING AS THE STATIO GROUNDS OF THE LANE ADD	•	KE	M11832500100 DLLUM OIL CO M617040600400	60 year 12	MRS BOBBIE H	Sevania.
		SCHLATER AS DESC IN DB IRREG TRACTS TO SCHLATE 60' X 110'	The state of the s	KE	LLY CARL & JR	•	ALL THAT PART BOOK 104 PAGETS E P MC CARLEY'S	DESC IN DE
3334040400400 IOLLIMAN T L		25' OFF BOUTH END OF HO LOTE 5 & 6 BLOCK 7 HART LOT 7 AND 15FT OFF NORT	IN ADD	ويترارك والمرابع المعاصمة والمتر	(4, 1 <u>3</u> 4, 14, 14)	100 (400)	BOOK 81 PAGE 11 DESC IN DB 91 P BEITZLERS MACE MRS BOBBIE H GE	AGE 73 BLO
8610042500300 IOLMAN SOLOMAN 0015010600800		12-04-73	ADDITION	81.40		The second secon	ALL THAT PART(E 104 PAGE 291 LE P MC CARLEY DES	ESC IN DEED ( SS PRT SOLI IC IN DEED (
OLHES LAHRENCE	EDMARD E	LOT 11 LESS SO PT OFF E BLOCK 27 HENRY ADDITION 321 AVE 6	100 mg	or and the second	<b>减少的赔偿</b>	(gabelle ti	PAGE 130 & LEES DEED BOOK 91 PA SEITZLERS MARGE MOTES ( SPLIT, F	THAT PART
10015010400P00 KOLMES LAMRENCE	EDMARD É	02-04-73 12-27-74 50 FT OFF EAST END LOT	M913-0283 M914-0229	55.68 O	P420010200200 ELLY CARL M JR	tropic operated as	LOT   BLOCK	4-24
00003030400100		27 HENRY ADDITION	ADDITION	21.93 K	ENDALL MAK 01/	POES	ADDITION (C)	
i de la compania de la compania de la compania de la compania de la compania de la compania de la compania de l Compania de la compania de la compa			1 1 1 1 1 1 1 1 1 1 1 1 1 1 1 1 1 1 1	the way and believed		San A Albania		
****	arian K	T. Dermino acces	7.	1. 1. 1. 1. 1. 1. 1. 1. 1. 1. 1. 1. 1. 1		El Tallacia A	340.43	

286		Commonwealth, Greenwoo	od, Miss., Friday, August 12, P994—Page 15
			Tended Vinitaria
	BLOCK 1 MEST ANAMS	10018014901100 KENNETH LAHRENCE &	BLOCK P HENRY ADDITION
DADT OF 1	TS 20 24 MM ALC 224.225  OF SE 1/4 MM ALC 224.225  B S6 722 R2M  OF T 20 A PART OF SE 1/4 174.30  MORTH OF GUIVER 1/4 1/4.30	KENNETH LAMBENCE A JR	APDITION  A PARCEL OF LAND IN THE SE COMER OF THE SE 1/4 OF THE SE 1/4 DESC DB 163 PB 462 AND DB 261 PB 613 AND LYMB SOUTH OF ROAD 813 T19, RIE
H 1/2 LOT	AS DESC IN DO ST 102.20 SEA DOOK S JONESON 102.20 SEA DOOK S JONESON 111.00 STATE TO STATE	10124010300100	44 92 ACRES IN SECTION BEING UNIT = 48 SHOWN IN HAP BOOK, 1 IMMED 1 IM
A LOT DE	X 95 FT SITUATES SIG. 45 ACCX 9 HENRY ADDITION SIGNATURE	10016020800700 KENT K K HENDERSON	LOTS TO B 11 BLOCK IS AUSTIN & SECURE FOR LIETTING MRIGHT ADDITION 100 X 150 X
ADDITION	IN LEGAL EMBIVISION CONTROL AND AND AND AND AND AND AND AND AND AND	1001E023800800 KING CORNELLUS ET AL OSSOLO40000000 KING JERRY L ET UN	SO A 100 A 1
BLOCK 3 H	DRY ADDITION  I TREE  ENATER MANOR PHASE   CALL   COM. 39  TO MEST KINSPAURM	OP619001203300 KING HC KINLEY ET IN	
LOT 79 THE SUBDIVISION 2910 CADIL LOT 22 S BLOCK 9 LI BO X	MILATES EAST 204.69 MIPART 2 ALC COVE DE LOT 21 168.54 MIPART 3 ALC COVE DE LOT 21 168.54 MIPART 3 ALC COVE DE LOT 21 168.54 MIPART 3 ALC COVE DE LOT 21 168.54 MIPART 3 ALC COVE DE LOT 21 168.54 MIPART 3 ALC COVE DE LOT 21	OP619041600100 KLINES BOBBIE J 10217020300200 KNOX PATRICK H ET LIN	LOT I K AND C SUBDIVISION 406.44 100 NELSON 406.44 PART OF LOTS S & C F HORGAN 163.19 KINDROUGH SUBDIVISION DESC IN DB 206 PARE 258 CONTAINING 747 ACRES IN HORI/4 SIT 719 RZE
8 1/2 LOT BLOCK 1	9 & ALL LOT 12 94.24  9 SHANE ADDITION  MILVA OF SE 1/4 DESC. 22.68  96 426 539 TIP RIE	10218030100110 KLYKENDALL H EVERETT ET U	A TRACT OF LAND IN THE NE CORNER 197.37 OF SMI/4 LYING SOUTH OF HAND AND NEST OF GRAVEL ROAD S18 T19 R2E 136' X 112 THAT PART OF THE NORTH PART LOT 114.27
FAT DESC IN DE BLOCK 43 II 717 BROADS	DOFT IN LOTE 9 & 12 44.64 BRISON JONES ADDITION CLAIRS EAST SUBD COLLIS 209.25	LACKEY GORDON  08408020100500	4 AND EAST ZO FT LOT 3 LYING INSIDE CITY OF SREEMOND CORP LIMITS EXISTING PRIOR TO 1988 CHILTS EXISTING PRIOR TO 1988 107' X 119' X 16RES
BO' X 139	694 CONGRESS HEIGHTS 185.20 DOITION CONTROL OF THE	LACKEY 60RDON	PART OF MORTH 100 FT OF EAST 28 11.71 FT LOT 3 LVING OUTSIDE THE CITY OF GREENMOOD CORP LINITS LINE EXISTING PRIOR 70 1998 ANNEXATION BLOCK 2 FORT PERBERTON ADDITION 19'S X 100' X IRRES
FOL CHOCKE	EX 22 HENRY ADDITION 124.70	OBBODOZIDOGOO LACKEY LYNAN A JR	LOT 38 BRALEY CAMPSITE 51.10 SUBDIVISION 516 TZ1M RIE 103" X 140"S X IRREB  12-16-61 MB18-0005 501.17 LOT 7 BLOCK 2 LITTLE BEND
87 5 X 96 SOUTH 1/2 LOT 9 8.00 TO THE HS 04-29-82 I ALL LOT	TO A NO NORTH 1/2 214.68 XE BARNES & PHILLIPS BY ADDITION 50' X 138' 10' ESS 30 FT 210 LESS 30 FT 20 LESS 30 LESS	08509042802500 LACKEY LYMAN A JR 10113040101100 LAMB GLADYS D (LE)	PLANTATION ADDITION 1414 CARPILLIA LOT 4 BLOCK 5 MEST KIMBROUGH 299-36 ADDITION 112 KIMBROURH 112 KIMBROURH 112 KIMBROURH 112 KIMBROURH 112 KIMBROURH 112 KIMBROURH 112 KIMBROURH 112 KIMBROURH 112 KIMBROURH 113 KIMBROURH 113 KIMBROURH 114 KIMBROURH 115 KIMBROURH 115 KIMBROURH 115 KIMBROURH 115 KIMBROURH 116 KIMBROURH 117 KIMBROURH 117 KIMBROURH 117 KIMBROURH 118 KI
NO 2 104	EIDE THERECE BLOCK A DETY ADDITION  0 de RISING FUR ADD 2 123 X IRRES 240.40	09420021400700 LAW-LEV BESSIE RUTM 09420021401400 LAW-LEV BESSIE RUTM	
66' OFF EA FT X 200 FF THE EAST ER 3 BLOCK 40 86' X 200 LOT 2 BLO	HT SIDE LOT 3 AND A 20 261.30 TT SIDE LYING EAST OF N BOLMDARY LINE OF LOT BOLLEVARD ADDITION CO. 1 TO THE LYING THE LYING THE L	09420031405800 LAMPLEY GEORGE M ET LO	ONE ACRE DESC IN DB 218 PAGE 42.16 SE2 S19 T19 R1M LEES ROAD A TRACT OF LAND LYING IN THET 29.89 NORTHWEST CORNER OF BLOCK 2 KIRBROUGH ADD MEST OF DSRR 76' X 43' X IRRES LOT 11 RIVERSIDE MEIGHTS ADD NO2 48.27
SOUTHSIDE 509 PINE LIFE ESTA LOT 5 BLO 410 AVE C	ADDITION INVESTMENT ADDITION 150.45 A HEARY ADDITION A HE	00504030501300 LAURENT JOSEPH V ET LIX 1001501051200 LANGENCE HENRY L	LOT 11 RIVERSIDE MEIOHTS ADD NO2 49.27 722 ALTA VISTA LOT 11 LESS 65 OFF SCST END 2 22.71 THEREOF BLOCK 25 MENEY ADD 200-EXT 200 2 21 EAR STREET 60 OFF SOUTH SIDE LOT 5 BLOCK 65 MENEY ADDITION 806 DENEY 100 100 100 100 100 100 100 100 100 10
LAND IN TO OF THE SM 130' X 120 LOT 7 BLOC	1/2 OF THE E LAB THE STATE OF T	100-1591-47-015-00	OF FOURTH SIDE LOT 6 BOOK OF BERNEY ADDITION BOO DEMEY 300 E BERNEY SO

**'287** 

· · · · · · · · · · · · · · · · · · ·	L,71	_			<b>.</b>
788.47		12-BLOCK	1. HENRY !!	n backing"	- 2019791.010
	PART OF LOT. ADDITION 300 EAST HEN 04-27-62 LOT 2 BLOCK 15	1			
	04-27-82	25.6	MB18-0210		551 . [4
44	LOT 3 BLOCK 18 119 EAST HONRO	BOLLEVAR	D ADD	Dec n vi	THE PARTY
	AM IRREGULAR TO	RACT OF L	AND ON		21.07.67
137	04-27-82 LOT 3 BLOCK 15 119 EASY MONROL AM IRREGULAR TO THE MEST SIDE LAKE IN THE BO SIG 721 RIE	UTH 1/2	网络	TI- BUT	
H valle	CARCANERS MAIL	989		4.1	Popular of the party
vAg	NM 1/4 LESS 2 LESS 1 496 ACR 194 PAGE 502 8	ACRES HIG	N DD	* ************************************	2.819.00
.71 3	-CEPCORE COUNT	A COOKING	CCG0-		turbent there are a
h 1 4 7 2 10 .	LOT 14 BLOCK 6	KINBROUG	H HEST !	G 3 23 1	214.30
Trans	IOS MITCHELL	A Trans	المراجع المراجع المراجع المراجع المراجع	M 10 3	Particles with a
	SE 1/4 & 8 1/	2 OF MS 1	14	Line.	1.009.77
55 6 0. 5	LEES ROAD O 5	ACRE IN C.		100	as weren
1111	TO LEFLORE COL	MTY 834-1	20-R2M	4	Section Services
ANTERY .	84 1/4 OF 84	/4 834 T	O RZM		55.00 P
40.50	LOT 14 BLOCK 6 END ADDITION 104 HITCHELL // SE 1/4 8 8 1/ 830 170 RZN LESS ROAD 0 5 11 11 11 11 11 11 11 11 11 11 11 11 11	3 ACRES	4.6	2.30	president No P
	LOT 2 & PART	33 ACRES DEED BOOK MAP BOOK	96 PAGE	A=35-4	
te flores	47 BRANSFORD !	REALTY CO	ED BOOK		A PARTY OF
ibija. Na	LESS RDAD 2 6	ACRES P			
Section 2	LOTE 33 & 34 1	LOCK 42	HALEY ADD		669.96
	LOT 2 & PART	U LOTE			950 47
51. y	KINBROUGH ADD	PG GLG B			100
	DEEC IN DB 39 KIMBROUGH ADD 805 MASHINGTOI 85' H 208' H LOT 24 PARK BI	IRREG A	1	1	0.73 × 7
4	LOT 24 PARK SI 100 BIMS CIRCI	UBD NO 2	rive in	E	320.95
	LOT 17	IMDIVISIO			234.10
	100.8 X 130.8	1000		77.24	
	A TRACT OF LA PG 406 LESS A PG 614 & LESS	NO DESC 1	N DR 143		490.96
•	68 PG 219 AND 207 PG 02 AND	PART DES	CINDB		
· · · · · ·	DESC IN DB 27 834 TIP R2M	9 PG 506		ore excession	
	LOT 11 BLOCK	2 HCNE ILL	ADDITION		71.82
<b>*</b> 30 0	418 PELCIAN	LOT 7 IN	BLOCK 1 A	1000	وفرمة ما كالواجي
×	THAT PART OF DESC IN DB 16 SURVEY	8 PG 217	JOHNSON	200	
etsphare,	PART OF LOT 1 PG 431 BLOCK	DESC IN	DB 137	THE PROPERTY	44.95
*	PG 431 BLOCK 118 DAK STREE	ZG HENRY	ADDITION		<b>y</b>

classified section. It is one of the most effective tools for successfully completing your project. You'll find the people, products, goods and services you need to help you lay a good foundation for your dream and then help you build it!

Commonwealth 4

Classified Ads (453-7653)

ter territoria. Na 1887 de la como la contrata de la como estado de la como de la

288.

MC CLEE DMIGHT A

10114010600900 MC CLEE DHIGHT A

Page 16—Commonwealth, Greenwood, Miss., Friday, August 12, 1994

Public Notice LOTS IS SO AS DESC IN DR 123

PART OF LOT 3 LESS 3-4 ACRE TRACT TO

UT 3 LESS 3-4 ACRE TRACT TO

UT 3 LESS 3-4 ACRE TRACT TO

UT 4 LESS 3-4 ACRE TRACT TO

UT 5 LESS 3-4 ACRE TRACT TO

UT 5 LESS 3-4 ACRE TRACT TO

UT 6 LOT 3 LESS 1-4 ACRE TRACT TO

UT 6 LOT 3 LESS 1-4 ACRE TRACT TO

UT 6 LOT 3 LESS 1-4 ACRE TRACT TO

UT 6 LOT 3 LESS 1-4 ACRE TRACT TO

UT 6 LOT 3 LESS 1-4 ACRE TRACT TO

UT 6 LOT 4 LESS 1-4 ACRE TRACT TO

UT 6 LOT 5 LESS 1-4 ACRE TRACT TO

UT 6 LOT 6 LOT 5 LOT 1 LESS 1-4 ACRE TRACT TO

UT 6 LOT 6 166300000000000 09401010001900 LOOM L J JR 10114022901400 LOFTON VIRGINIA NELL N LOTS I SECURITY TO SECURITY TO SECURITY 08510043300100 LOBAN HILLIAM J ET ML OREZOAGOSIOO
OREZOAGOSTOO
NC CALEB JIHWY L
OPSZOOGOSTOO
NC CALEB JIHWY L
OPSZOOGOSIGOO
NC CALEB JIHWY L 222 YOUNG.
LOT 2 LESS 20 PT OFF EAST SIDE.
THEREOF AS DESC IN DB 72 PAGES
2022 2504 AND 463 BLOCK 8 JOHNSON
SURVEY ADDITION
216 YOUNG STREET 08810043300300 LOBAN HILLIAN J ET AL -13334041000300 LONG SANDY SUZZETTE ET AL 33.24 . 13336041000400 LONG BANDY SUZZETTE ET AL. LOTE 7 & 9 S.CCK 10 1:065.78

LOTE 7 & 9 S.CCK 10 1:065.78 ONESOCITIONS CONTRACTOR OF CON 10014020800500 LCONEY JOHN 9 JR LESSEE 10114021001440 LORD CYRSTAL ET AL 09420041200900 HC CALER JIMMY L OP620041201200 HC CALES JIMMY L 28 FT X 40 FT TRACT OF LAMB OCATED IN LOTS 10 & 11 NOCK 7 PEEBLES ADDITION 28 X 40 10114021001690 LORD CYRSTAL ET AL A SHEW STATES 8 1/2 LOT ST BASSENTINE 8 24.72 NCCAIN ADDITION 4.5 PLOMERS 09620041201400 MC CALEB JINNY L 10114020200P00 LOU TIN 8 ET LBC NC CALED JIMY 08308040100800 LUPKIN CHARLES E ET UX B 139 9 239/2 BLOCK 1 TON 10
117A 209/2 BLOCK 1 TON 10
117A 209/2 BLOCK 1 TON 10
117A 209/2 BLOCK 1 TON 10
118 209/2 BLOCK 1 TON 10
118 209/2 BLOCK 1 TON 10
118 209/2 BLOCK 1 TON 10
128 209/2 BLOCK 1 BLOCK 1
128 209/2 BLOCK 1 BLOCK 1
129 209/2 BLOCK 2
140/2 BLOCK 10
140/2 BLOCK 10
140/2 BLOCK 10
140/2 BLOCK 10
140/2 BLOCK 10
140/2 BLOCK 10
140/2 BLOCK 10
140/2 BLOCK 10
140/2 BLOCK 10
140/2 BLOCK 10
140/2 BLOCK 10
140/2 BLOCK 10
140/2 BLOCK 10
140/2 BLOCK 10
140/2 BLOCK 10
140/2 BLOCK 10
140/2 BLOCK 10
140/2 BLOCK 10
140/2 BLOCK 10
140/2 BLOCK 10
140/2 BLOCK 10
140/2 BLOCK 10
140/2 BLOCK 10
140/2 BLOCK 10
140/2 BLOCK 10
140/2 BLOCK 10
140/2 BLOCK 10
140/2 BLOCK 10
140/2 BLOCK 10
140/2 BLOCK 10
140/2 BLOCK 10
140/2 BLOCK 10
140/2 BLOCK 10
140/2 BLOCK 10
140/2 BLOCK 10
140/2 BLOCK 10
140/2 BLOCK 10
140/2 BLOCK 10
140/2 BLOCK 10
140/2 BLOCK 10
140/2 BLOCK 10
140/2 BLOCK 10
140/2 BLOCK 10
140/2 BLOCK 10
140/2 BLOCK 10
140/2 BLOCK 10
140/2 BLOCK 10
140/2 BLOCK 10
140/2 BLOCK 10
140/2 BLOCK 10
140/2 BLOCK 10
140/2 BLOCK 10
140/2 BLOCK 10
140/2 BLOCK 10
140/2 BLOCK 10
140/2 BLOCK 10
140/2 BLOCK 10
140/2 BLOCK 10
140/2 BLOCK 10
140/2 BLOCK 10
140/2 BLOCK 10
140/2 BLOCK 10
140/2 BLOCK 10
140/2 BLOCK 10
140/2 BLOCK 10
140/2 BLOCK 10
140/2 BLOCK 10
140/2 BLOCK 10
140/2 BLOCK 10
140/2 BLOCK 10
140/2 BLOCK 10
140/2 BLOCK 10
140/2 BLOCK 10
140/2 BLOCK 10
140/2 BLOCK 10
140/2 BLOCK 10
140/2 BLOCK 10
140/2 BLOCK 10
140/2 BLOCK 10
140/2 BLOCK 10
140/2 BLOCK 10
140/2 BLOCK 10
140/2 BLOCK 10
140/2 BLOCK 10
140/2 BLOCK 10
140/2 BLOCK 10
140/2 BLOCK 10
140/2 BLOCK 10
140/2 BLOCK 10
140/2 BLOCK 10
140/2 BLOCK 10
140/2 BLOCK 10
140/2 BLOCK 10
140/2 BLOCK 10
140/2 BLOCK 10
140/2 BLOCK 10
140/2 BLOCK 10
140/2 BLOCK 10
140/2 BLOCK 10
140/2 BLOCK 10
140/2 BLOCK 10
140/2 BLOCK 10
140/2 BLOCK 10
140/2 BLOCK 10
140/2 BLOCK 10
140/2 BLOCK 10
140/2 BLOCK 10
140/2 BLOCK 10
140/2 BLOCK 10
140/2 BLOCK 10
140/2 BLOCK 10
140/2 BLOCK 10
140/2 BLOCK 10
140/2 BLOCK 10
140/2 BLOCK 10
140/2 BLOCK 10
140/2 BLOCK 10
140/2 BLOCK 10
140/2 BLOCK 10
140/2 BLO 12321000700200
MC CALL SUSTE
10015011801300 521
10015011801300 521
10015022400900
MC CLEE DMIGHT
10114021301300
MC CLEE DMIGHT
10015022409100
MC CLEE DMIGHT 10220010100100 LUSK FAY GREEN ET UK . 272.77 ANE CO NE LOT 1 BLOCK 4 PERBLES ADDITION 99.38.
422 DAK STREET

LOT 69 RISING SLN ADDITION NO 1 100-50 140.92. 10114020700300 LYNON LEGLA 10533030100100 MACKSON JOHN T ET UK ... PART LOT 6 DESC IN D8 161 P8 369 251.78
LOCK 3 KINDROLEN ADDITION
19 N 187 K 10066 201.78

114 MARY STREET

LOTS 7 & 8 SLOCK 2

LOTS 7 & 8 SLOCK 2

LOT STPHENS: 201 & 207 YOLNS

LOT 8 BLOCK 22 MAITTINGTON

377.06

77.06

LOT 9 BLOCK 22 INSTITINGTON 97.06

117 NORTH 10114010600900

118 NORTH 10117 1/2 FT NBS ON 141.432

CARROLLTON AVE IN N 1/2 OF NB 1/2

1/4 DEEC IN DEED BOOK 96 PASS

304 INSERLAN TRACTS EQUITY OF NB 1/2

VADOR RIVER 14-19-18 1 1/2

LOT 9 LEES 30 FT OFF NBST DIO 99.11

LOT 9 LEES 30 FT OFF NBST DIO 99.11

10114021001430

WC CLEE DRIVER A 1/2

10114021001430

AND AND BURNING 08411031001700 MAGGETT MELVIN

	120		- Space of		289
	OBBOROASEODEO	ADDITION AND AND AND AND AND AND AND AND AND AN	To are a		CONTROL IN LOT 10 M.OCK 7
	COSTOCITIOSCOO HANGLY TET	LOT 10 BLOCK D MILSON-HARRIS ADD 50° X 180° 50° EAST BELL		CLEE EDWIN ET UR	OT A BLOCK JOHNSON SLRVEY
	10010021100000 NALOU M.EX JR ET M.	76' OFF E/BIDE DEBC IN DB 142 PG	THE RESERVE OF THE PARTY OF THE		PARCEL OF LAND SIT IN LOTE 6 6 DESC IN DO 213 PAGE 678 BL JOHNSON BURYEY ADD
٠.,		149 BLOCK 71 MENRY ADDITION	000		ol McCath
	00510020700500 MALCUF JAM P	LOT 4 BLOCK 18 SQULEYARD ADS 100' H 200' 111 EAST HOMBOR		00040100000	ERVEY ADDITION
: ·	10010023000200 MARTIN CHARLES ET LIST	LOT 3 BLOCK 41 HENRY ADDITION	201.95		MARK 1 300 KING CIRCLE OF 17 MCGEOV ADDITION NO 1
	10015023400500 MARYIM GERALE ET UN	LOT & BLOCK 43 HENRY ADDITION	102.00	CLING ISABEL	101 X 143 X INNES
- <b>1</b>	DESIGNATION SANTON SANT	JOHNSON BURNEY ADD 332 STEPHENS	114.70	70010402100	OO PEER
	083000040100100 MATERIA TAMES & ET US	220 STEPHENS AND SUBDIVISION PHASE 1	294.48 000	DONALD ALBERT N ET UN	HEDIVISION PHASE
	09411031800700	PHASE 1 4325 KING CIRCLE GO: OFF MEST DID LOT 11 & 12	97.23	DOMALD DOUBLAS A ET UM	22 MEST ADAMSA DO 170 SECTION DEED
a North	10010011300000	BLOCK 21 MADISON JONES ADDITION	Was made world	15012100600 PLAT 5024	CONC. TO PAGE 670 BLOCK SO
V	MARTIN MARY LOUISE ET ANTE	DESC IN DR 130 PG ACR MC SHAWET TO A		DOMALD RESECCA	OCK TO PAGE STORM TO THE STORM
		109 & 111 HOLAURIN	A Part	16021300100	PRINTED TO THE HENRY ADDITION IN COMMITTION OF THE HENRY ADDITION OF THE HENRY ADDITION OF THE PRINTED OF THE P
	10016011800600	SIDE THEREOF & LOT & LESS 22'	MC .	DOMELL KIRK A DOK CLICK	2 BLOCK 19 ALETTIN & MISSONT
		42' H 100' 215 217 & 219 MEST		22000001200 ELROY BARY J	TEN BUE COME AND BUE
	10015011900700 MARTIN HARY LOUISE ET AL	LOT 9 & 16' OFF MEST SIDE LOT 8 **BLOCK 4 MCSHAME ADDITION 41' N 100' 221 MEST MCLAURIN		20040600800	LOT EL BLOCK 34 HALRY ADDITION
	10015040700100 MARYIN MARY LOUISE ET AL	LOTE 1-3 BLOCK 20 SHITTINGTON ADDITION 70' X 100'	60.67 076 HC	20040400000	LOT 22 BLOCK 34 MALEY ADDITION BY 32 20
		303 MCBEE-1202-1204 & 1204	099 HC		O' MEST END LOTS 15 & 14
	HARTIN MARY LOUISE ET AL.	LOTE 6 & 6 BLOCK 22 MMITTINGTON ADDITION 125 MCGEE	17.10 0%	20031400310	TRACT OF LAND 104.5 FT X 109 IT LYING SOUTH OF C & 6 RATLEDA REIND/IN SECTIONAL LOT 9. IN THE 1 1/2/OF THE SW 1/4-457
	MARTIN MARY LOUISE ET AL.	LOT 5 LESS 2 1/2" OFF EAST SIDE	90.65	2900000310 (276 d 276 d	1 1/2/OF THE SM 1/4 - AND THE SM 1/4 - A
ij.	4.00 grates and the Control of the C	H 1/2 LOT 4 BLOCK 6 JOHNSON		GEE ROBERT ET UR	CORTIN PART LOT 1 100 TO THE CONTROL RICE CO
	MARTIN HEARTHER ET UN	208 VOLINE		GEON GENEAIEAE	THAT FART OF A 39,00 ACRE TRACT IN 86-1/4 AS DESC DO 109 PG 455 BEING PART OF SHARE NO 2 LESS PARTS DESC DO 104 PG 264 DB 202
	HARTIN MCARTHUR ET LEL	11-21-79 0209-0029. TEMMET H CHANGLESS ESTATE TO FY OFF SOUTH END OF H 1/2 LOT 0 & 40 FY OFF HORTH END LOT 8	243.41		Q 203109 203 PG 712 DB 205 PG
		OF LOT 6	076 MC	GEON GENERIEME	MATIPART LOT 11 & 12 LYING MEE F CORE LINITS SOUTH OF CAG RR MO MORTH OF EVERY LAME APTS
	10010022100300 MARTIN MCARTHUR ET LIK	01-25-75 0190-0001 LOT 10 & 20 FT OFF MORTH SIDE LOT 11 BLOCK 44 MEMBY ADDITION	239.09	20031601100 0 1	HAT PART OF LOT, 11 LYING IN
	10015024400100	A PARCEL OF LAND IN LOT 1 BLOCK	144 00		MA 1/4 OF SM 1/4 MORTH OF PUBLI DAD & BOUTH OF TVORY LANE APTS SEO TAR RIM N 1/2 LESS LOTE 1 8 7 BLOCK 0
	MARYEN HEARTHUR BY LDE	BOT JACKSON	The second of th		N 1/2 LESS LOTS 1 8 7 BLOCK 8 DA ADDITION OTS COMES
	10124020202200 MATHENS JOHN H	LOT TO GLODOLE SUED PART TO 170 H 120 1243 KAYMHITE CIRCLE LOT 18 & PART LOT 17 COLLEGE METION'S SUEDIVOISION.	(4) 1 70.07 PC	GEOV GENEVIEVE K	DA ABOA STATEMENT OF STATEMENT
	OP418030201100 MATTHEMS PRED D ESTATE	LOT 18 & PART LOT 17 COLLEGE HEIGHTS SUBDIVIDISION	768.39 NC	29040101500 GLAIN RICHARD ET UR ANTENNES	OT & BLOCK 2 SHIFTON
	10010023900600		104.83 MC		ESC IN DB 40 PG 245 LESS PT TO
	MAYES ANDS ET UN 10018010801000	HENRY ADDITION P11 PARKHAY LOT 10 BLOCK 24 HENRY ADDITION	147.40	A Part of the Control	COUNTY DESC IN DO 190 PG 67 LES O AC DESC IN DO 199 PG 684 LES T SOUTH OF OLD R R R O W LES
	MANUFECT D. COMMITTEE STE AND		94.39	20000001100 INTOSH CHARLEE ET UN	O AC DESC. IN DB 199 PG USA LESS TO SOUTH OF OLD R R O M LESS DB 25 DC LARVING STORE SUBJECT OF OLD R R COMMISSION OF OLD R COMMISSION OLD R COMMISSION OF OLD R COMMISSION OLD R COMMISSION OLD R COMMISSION OLD R COMMISSION OLD R COMMISSION OLD R COMMISSION OLD R COMMISSION OLD R COMMISSION OLD R COMMISSION OLD R COMMISSION O
	MAYFIELD CHARLES ET UN	E 1/2 LOT 2 BLOCK 8 PEERLS ADDITION 420 ADD STREET 25' K 110'	101	24030500410 LELLAN ROBERT L ET UN	FESS 0 00 ACRES TO ST. HOW.
	10114021100000 MAYFIELD CHARLES ET US	M 1/2 LOT & BLOCK & PEEBLES	102.42	12000000700	PARCOE IN THE SIZE OF THE SH
	an ten objects for the grander. Moreover		A CONTRACTOR		
de Alba	A Committee of the Comm	VALUE OF THE PROPERTY OF THE P	44.94.24	called the act of the little	A STATE OF THE STA
			The state of the s		

	<del></del>		
290			Karaja Karaja
			,
418 ASM STREET		A STATE OF S	
25. × 110.	MC MULLEN M J ET 400	1/4 812 720 R2H (24) \$100 25 30 pet 2 comment (27)	
65' OFF MEST END LOT 11 BLOCK 24 5 SO' X 68"	77.47 HC NUTT SHERYL HALL	LOT 7 BLOCK 20 BOLLEVARD 142.68 ADDITION ADDITION ADDITION AT TRACT OF LAND TO COURS DAMAGE	
LOT 15 BLOCK & EASTLANN ADDITION	004040000000000 MILE PHERSON BETTY ANN B	A TRACT OF LAND IN SOUTH PART OF 48.28	
LOT 6 MOSE IN DO 197 PG A45	OP420031400100 MC QUEEN MATTIE B	A When or	
BLOCK 19 INITTINGTON ADDITION	68.40 Th	BECTIONAL LOTS 9: 10 11 & 12 IM THE BM 1/4 SEO TIP RIN 400 KIMBROUGH	
31 × 100° THE THE TAIL ROSE TO THE THE THE THE THE THE THE THE THE THE	MC MAINE LILLIE BROWN	LOT 6 BLOCK 36 NC SHARE ADDITION 25 N 100' 117 CAST PERCY MANE AT 18 OF STANFORM AND STANFORM AN	:
	10113030202900 P.79 MEADOMS SHARON J	117 EAST PERCY BASE	
AS DESCRIM DEED BOOK 103 PAGE		LOT 29 COLWINY CLUB ADDITION 133' X 220' N INSEE 129 COLWINY CLUB DRIVE	15 1881.
AS DESCRIP DEED BOOK 103 PAGE  42 426 BLOOK 39 MALEY ADDITION  511 47 X 140 X INNES	1140000000110	127 COUNTRY CLUB DRIVE A TRACT OF LAND BEING IN THE NORTHERN MOST PART OF NE 1/6   TO PE 1/6   AS DESC OF 200 PG 214   SO THE RIPE DEPTH AS DESCRIPTION OF THE PROPERTY OF THE	
S 1/2 BLOCK 18 & LOTE 241 & 242 1.31	1.42	AS DESC DO 200 PG 211 SO TIO RIM PART OF N 1/2 OF NO 1/4 DESC 200 (00-00-00)	ر نسارخو.
S 1/2 MOR 19 & LOTE 241 & 242 1 1:31 BLOCK 28 AND THAT PART VIVING BETHERM SLOCK 10 & 20 BLOCK 18 192-24 (594 BLOCK 28 AND THAT PART VIVING BETHERM SLOCK 10 & 20 BLOCK 18 192-24 (594 BLOCK 28 AS SHOWN IN MAP BK 2 MAPPEN ADDITION 31 X LIST 34 IMPRES 14 192-24 (192-24 1) ELOT 26 ECOK 34 MALEY ADDITION 25 X LIST 34 SHOWN IN MAP BK 2 MAPPEN ADDITION 25 X LIST 34 SHOWN IN MAP BK 2 MAPPEN ADDITION 25 X LIST 34 SHOWN 34 MALEY ADDITION 25 X LIST 34 SHOWN 34 MALEY ADDITION 25 X LIST 34 SHOWN 34 MALEY ADDITION 25 X LIST 34 SHOWN 34 MALEY ADDITION 26 X LOTE 7 18 BLOCK 44 MALEY ADD 310	MEEK E N JR	PART OF N 1/2 OF No. 1/4 DEEC. J. 1/4 LANS 170-22 PART OF N 1/2 OF NO. 22 PART OF N 1/2  A	
BLOCK ZEAS SHOWN IN MAP BK 2  PAGE & MALEY ADDITION  31 X 185 X 1865 A	10015014602600 HEER'S N JR ET AL	21 EAS X 63 PT EAM IN MM	48,4 Co
LOT 26 LOCK 34 HALEY ADDITION	-30	40 NEDRY ADDITIONAL	
LOTS 7 S S BLOCK 44 HALEY ADD 310	08510030400100	09-23-76 MB15 0377 367.90	Same Said
409 SCHOOL		OFF NORTH END LOT 4 BLOCK 3 GEORGE ADDITION 202 GRAND BLVD	
THEREOF BLOCK A MORRIS RAINEY	MEEKS ED LERSER	LOT 11 BRALEY CAMP SITE SUB- DIVISION 325.20	
E 1/2 LET & PLOCK 27 HALEY 153	00510031700900	THAT PART OF LOTS 4 & 0 DESC IN . 97.20	
LOT 20 BLOCK 34 HALEY ADDITION	.eo	HOMARD ADDITION. 18 X 67 107 HOMARD	
25' X 1200 4642 14 1/2 T X 50 FT OFF SOUTH SIDE LOTS 1 A 2 AS DEED 14 0000 21.		MI 1/4 OF SH 1/4 SIO TOO DOWN	
SIDE LOTE 1 & 2 AS DEES IN DEED BOOK 107 PAGE 12 BLOCK 34 HALEY (2. ADDITION SEO TIP RIM	01423000000000 MEREDITH AUBREY D ET LDE	M 1/2 OF SM 1/4 AS DESC IN OR	
15' X GOUN INNESS  TO PART OF LOTS 1 & 2 DESC IN DE 75  P 2 264 BLOCK 34 HALEY ADDITION  490.	01515000000400	SM 1/4 & S 1/2 OF tel 1/4 a M	
OS SCIENTS OF MALEY ADDITION  AND SCIENTS SHOW THE PROPERTY SOUTH  OF LOTY THE RECOK IS TONE OF  117A BODG AND FOR TO LANCESONE  ST A MENT OF TO TO LANCESONE	di.	IN DEED BOOK 174 OF SE 1/4 DESC IN DEED BOOK 176 PAGE 271 LESS 4 4 ACRES TO LETH ONE CONSTRUCT	
OF LOT 256 BLOCK IS TONE OF SATTA BENS EAST OF LAKESHORE	01617000000100	DESC IN US 168 P 514 S15-TZZ-RZM LESS ROAD 7 O ACRES	
50 B C SELTT FOR MAD	MEREDITH AUBREY D EY UN	NE 1/4 AS DESC IN DEED BOOK 425.28	
M 1/2 LOGS BLOCK 1 TOWN OF 1TTA 167. BENA (25) X 139. SCALES FROM STREET TOWN	39 MEREDITH AUBREY D ET LIK	SE 1/4 AS DESC IN DEED BOOK 2.192.42 - 40 PAGE 288 BIT 722 R2N - LESS ROAD 2 9 ACRES	
PART OF LOTS 7 & 8 DESC IN DB 549.		NE 1/4 OF NE 1/4 AS DESC IN DB 11/4 AS DESC IN DB 1	
46' X POLY IRRED		N 1/2 OF NN 1/4 AS DESC IN DEED 200.49 BOOK 181 PAGE 490 B26 T22 R2M 220.49 LESS ROAD 1.2 ACRES	
THAT PART OF LOTS 7 8 8 A ALL 809. 10 A 11 DESC IN DB 138 PG 372 A LOT 9 DESC IN DB 85 PG 117 A			
ITTA BENG!	METCALF NATHANIEL JR	LOT 15 BLOCK 10 LAMAR ADDITION 238.46 49'KIGO 221 MOLLOMAY	
107 4 7 2	10114012701300 MILLER ARLENE	LOT 16 BLOCK 1 EASTLAND ADDITION BOOK 11 DO STREET BOOK 1 171.99	
70' N 1850.  LOTS 8.51' 16 BLOCK 4 NC SHAME 26.6  212 NOR: 07	10632000002300	ADDITION SOO NILLER STREET 45': X 94'  A PARCEL OF LAND SITUATED IN Z45.41  LOT I DESC IN DB 168 P 122  522 T19 R1E  THAT PART OF LOT 4 BLOCK II SPENCER ADD 8 THAT PART OF BLOCK  B MILBORN 18 HARMIS ADD AS DESC IN DB 100 P6 213 BLOCK II SPENCER  ADDITION	
212 MOD: 104	MILLER EARNEST J ET UK	A PARCEL OF LAND SITUATED IN 245.41 LOT 1 DESC IN DB 106 P 121 S32 719 RIE	
28' OFF NORTH SIDE LOT 8 & 32' OFF SOUTH SIDE LOT 4 BLOCK F OAK GROWT TO HENRY ADDITION	06510010300400 MILNER LINLEY R	THAT PART OF LOT 6 BLOCK 11 SPENCER ADD 8 THAT PART OF M COMMISSION 207.89	• • •
BOS HIES, AVE		B MILBON & MARRIS ADD AS DEEC IN DB 100 PG 213 BLOCK 11 SPENCER ADDITION	
61 MADITON HOMES ADDITION	10124030100800	400 LIDDELL	
27 FT OFF SOUTH SIDE OF THE EAST	The second of th	2616 MURPHREE DRIVE	
508 & 508 172 AVE L  27 FT OFF SOUTH SIDE OF THE EAST  50 FT LOT 9 BLOCK 28  HENRY ADDITION 27' X 90'  218 REAR AVE 6  119' 9	08411030700200 MIMS JIMMY M ET IN	A LOT DESC IN D8 56 PAGE 300 8 A 284.70 LOT DESIC IN D8 51 PAGE 40 LESS A 284.70 LOT SO X 100 PT SULD LEFLORE CTY DESC IN D8 101 PAGE 302 BLOCK 32 ASISON JONES SURGEMENA ADDITION	
M 1/3 OF LOTS P & 12 BLOCK 6	1 1 1 1 1 1 1 1 1 1 1 1 1 1 1 1 1 1 1	LOT SO X 100 FT SOLD LEFLORE CTY DESC IN DB 101 PAGE 302 BLOCK 22 PADISON JONES BURBURBAN ADDITION	
2007 POSTIBODO 50' X 1000	08411030700300	1700 GRENADA BLVD	
THE SOUTH BO PT OF LOTS ? A . 109.20	HERE STREET IN STREET	PADISON JONES BURBURGAN ADDITION 120 FFT OFF MEST SIDE LOT D 250 FT OFF MES	13
122 AV	08509011902400	ADDISON JONES ADDITION OF 36 MEST END ADDITION	
M 1/3 OF LOTE 9 & 12 BLOCK 4 114.60 MILLIANS ADDITION 114.60 SOOT POSTHOOD SO N 180914 THE SOUTH DO FT OF LOTE 7 & 8 109.20 THE SOUTH DO FT OF LOTE 7 & 8 109.20 THE SOUTH DO FT OF LOTE 7 & 8 109.20 A 22 FT & 40 FT TRACT OF LAND LOCATED IN LOT 9 BLOCK 7 7 FEER-DE ADDITION 22: N 40'	MINS JIMW H ET UK	OT 35 MEST END ADDITION 162.06 10 X 116 10 X 116 10 MEST ADMS	
		THE PARTY OF THE P	

١	erit i j		20	_
١	LOCATED IN LOT TRACT OF LAND	October ones in days Will Ution Will	dens sale posterioring 112 in the control occupance of the control occupance occupance of the control occupance	1
	LOCATED IN LOT 10 BLOCK 7 PEERLES ADDITION ED "M 60" LOT C BLOCK & JOHNSON BLEVEY ADDITION BANKEY ADDITION BAN	70.74 00510021700400	COLUMN STANDS PROGRAM TO THE TAX OCCORDON STORES AND THE TAX OCCUPANT OCCUPANT OF TAX OCCUPANT OCCUPAN	
1	300 YOUNG	70.74 08510021900400 HIRS JIMMY HIRS	N 1/2 LOT 7 BLOCK 24 BOLLEVARD 102.63 ADDITION 213 1/2 EAST JEFFERSON 100 N 95	
	A PARCEL OF LAND SIT IN LOTS 8.6 DESC IN DS ZI3 PAGE 6/8 4 JOHNSON BURVEY ADD	BL 08509011901800 HINS JIMPY MIKE		
	PART LOT 4 SLOCK 4 JOHNSON SLRVEY ADDITION		ET AL ADDITION ADDITION ON A EXCEPT ADDITION ON A EXCEPT ADDITION ON A EXCEPT ADDITION ON A EXCEPT ADDITION ON A EXCEPT ADDITION ON A EXCEPT ADDITION OF A E	
		MINNIEFIELD HARY	B ET UN 2 & 3 DESC TH DE CO OF LOTS 966.01	
	LOT 3 BROWNING SUBDIVISION PHASE I 4304 KING CIRCLE		BLOCK 3 HALEV MEST END ADDITION	
l	LOT 17 HOSEOV ADDITION NO 1	201.07 MISS MOVING & ST	ORAGE CO HOUSTRIAL PARK S21 TIP RIE 655.10	
l	LOTS I & 2 BLOCK I GREEN	The transfer of the second sec	57 1/2 FT OFF HEST END LOTS 11	
	100	A STATE OF THE PARTY OF THE PAR	and countries the state of the	
	SUBDIVISION PRACE  LOT 14 PERDAGON HORSE ADDIT  SO NITTO AND THE RECORD TO THE RECORD	HITCHELL HENRY &	CLEO ALTO ALTO ALTO ALTO ALTO ALTO ALTO ALT	
l	60° N 178	MITCHEL VIRGINI	A ET VER DOS ZO DE 463 & PARY DESC IN DE 1 TOPO DE 404 & PARY DESC IN DE 1 TOPO DE 404 & PARY DESC IN DE 1 TOPO DE 404 & PARY DESC IN DE 1 TOPO DE 404 & PARY DESC IN DE 1 TOPO DE 404 & PARY DESCRIPTION DE 1 TOPO DE 404 & PARY DESCRIPTION DE 404 & PARY DE	
ı	BOOK TY PAGE 670 BLOCK 30	6.18  OPERATE OPERATE OPERATE MIXON DOROTHY	30 H 46' H 18950	٠.
	ADDITION BOLICAL	STA. 66 MIXON DOROTHY W		
	LOT 11 BLOCK PP COMBRESS 177. HEIGHTS TO THE HENRY ADDITION	78.24 10018014002110 MIXON EDDIE MILTO	THAT PART OF LOTS 3 & 4 DESC IN	
l	LOT 12 45' OFF NORTH END LOT	93.45 00510049400400 HIZE M & JR	ADDITION 20 8 40	
ľ	1401 LEFLORE THE LOCAL PROPERTY OF THE PERSON NAMED IN COLUMN TWO IS NOT THE PERSON NAMED IN COLUMN TO THE PERSON NAMED IN COL	All Market Control of the Control of	DOED IN DIS 64 PG 227 AND 30 FT AND	
ŀ	ME I/4 OF SE TANGLES AND SEZZ TZIN RIE EST	205.00	PO 754, 742 8 775 LESS PT DESC 1	
ı	216 MARTHERY BLOCK S4 MALEY ADDITION TO THE STATE OF THE	ON 20.07	A PARCEL OF LAND STRIATED BY	
	LOT 22 BLOCK 34 HALEY ADDITED	MONTGOMERY GERALD ON 20.07	JR 11 DESC IN DEED BOOK 199 PAGE 444 & DEED BOOK 290 PAGE 117 BB TL9 RIG	
ı	214 MERICAGE SA NALEY ADDITION OF SELECTION OF MEST END LOTS 10 8 14		LOT 19 PARK SUBD NO 2	
ı	A TRACT OF LAND 104.5 FT X 109	06309040103300	LOT 39 BROWNING SURDIVISION	
	PT LYING SOUTH OF C & G RAILING MAILTH BEING IN SECTIONAL LOT 9 IN TO M 1/2 OF THE BM 1/4	1.46	4364 KING CIRCLE	
ı	A GIAS ACRE TRACT OF LAND IN	PRODREVHAN CYMTHIA	CLARK 520 T19 RZE 100 N 178	
	A 0.49 ACRE TRACT OF LAND IN HORTH PART LOT 1 SEP 721 RIE COOP N 90 N IRRE		MH 1/4 LESS A PARCEL OF LAND	
ı	IN SE 1/4 AS DESC DE 109 PG 45 BEIMS PART OF SHARE NO 2 LESS	09002000000200	835 T199 R29	
ŀ	THAT PART OF A 39.08 ACRE TRACE IN SET 1/4 AS DESC DO 1079 PAGE BEING PART OF SHARE NO 2 LEESS PARTS DESC DO 184 PA 244 09 20 PAGE DO 109 PA 712 DO 200 PA BEING PART OF SHARE PAGE ACRE BEING	MODRE CLINTON C RE	8 TRUST 169-54	
	THAT PART LOT II & 12 LYING NO. OF CORP LIMITS. SOUTH OF CAS RI AND NORTH OF LYONY LAME APTS.	BT 20.45	82 T19 R2M	
		STATE OF THE STATE	SH 1/4 OF SE 1/4 S2 T19 R2M 190.14	
l	THAT PART OF LOT 11 LYING THE SM 1/4 OF SM 1/4 NORTH OF PUBL. ROAD A SOUTH OF IVORY LANE APTI SZO TIP RIM 24			
ľ	N 1/2 LESS LOTE 1 & 7 SLOCK & ZOA ADDITION	09419041101000 MOORE JOHN HENRY E	11-27-72 0180 0367 334.06 STATE (SARAN PARKER NOORE) N1/2 OF LOTS 7 & S BLOCK 3	
ŀ	ZOA ADDITION LOTE (2nd)	13.00	KIRINGUGN NEST END ADDITION	
ľ	N 1/2 LEBS LOTS 1 & 7 BLOCK 6 ZOA ADD LOTS LOS 29	48.11 07619040701200 MORRIS IREME	LOT 18 BLOCK 2  MESTPIELD PLACE ADDITION  323 HITCHELL	
ŀ	LOT 2 BLOCK 3 SHIFTON	418.68 00210000001100	323 NITCHELL 324 NITCH X IRREG SE. 1/4. OF ME 1/4 BIO TZZ RZM 519.02	
ı	LOT 6 LESS 0 66 AC CHEED BY STANDARD OIL CO & LESS 2 66 AC	401.12 OP420031101400	LESS ROAD 2 5 ACRES	
	COUNTY DESC IN DB 190 PG B7 LEE 20 AC DESC IN DB 190 PG B7 LEE 27 AC DESC IN DB 193 PG B64 LEB	MORRIS LINDA	Statistics ADDITION SO. X 140	
	M 1/2 LESS LOTE 1 & 7 BLOCK @ ZOA ZOLITON  M 1/2 LESS LOTE 1 & 7 BLOCK @ ZOA ADD  LOTE  LOTE  LOT & BLOCK 2 SMIFTON  LOT & BLOCK 2 SMIFTON  LOT & LESS 0 M AC OMED BY STANDARD OIL CO & LESS 2 44 AC  COL IN DO SO PE 255 LESS PY TO COL ME 10 BE 100 PE 87 LESS PY TO COL ME 10 BE 100 PE 87 LESS PY TO COL ME 10 BE 100 PE 87 LESS PY TO COL ME 10 BE 100 PE 87 LESS PY TO COL ME 10 BE 100 PE 87 LESS PY TO COL ME 100 PE 97 SOUTH OF OLD BE 97 SOUTH OF OLD BE 97 SOUTH OF OLD BE 100 PE 95 COL ME 1	9 HORRIS PHILLIP E ET	LDF FLATEVIEW ADDITION NO 2 481.43	
	A 244 IRREGIA AR		302 MEST ADAMS	
	A LOT TO.4' X 200' IN SM 1/4 LESS 0.00 ACRES TO ST. 164Y. DESC DB 266 PG 229 S24 T19 RIE	310.34 OBS10041401200 MOSES MAGRILEAM	LOTE 1 & 2 SOUTH OF GREENHOOD WALL STATE BOOK BZ.89	
ĺ	A PARCEL OF THE PARCE OF	145.30 08010032200300	170 PAGE 476 BLOCK I PICHETTI ADD	
	A PARENT IN THE SIZE OF THE SM		THE PAGE AT BLOCK I HONE ILL ADD	
1		and the state of	TO SHEET AND THE PROPERTY OF T	
ı		A STATE OF THE PARTY OF THE PAR	The Profession of Education of States and the States of the States of the States of States of States of the States of States o	

10			17. 17. 18. 18. 18. 18. 18. 18. 18. 18. 18. 18		
	Public N	<i><b>Votice</b></i>			
1111	HOLNGER HARGLERITE R	BLOCK 48 HENRY ADDITION	ેલને જાઈકરાનું <i>હે</i> ને	06509042000200	LOT 2 BLOCK TO PERL ADDIT
	HS DEL MINI STOR LESSEE	LOY 9 BLOCK 9 MITTINGTON SOUTHSIDE ADDITION	1,934.09	OSTOPO42100400	LOT 3 BLOCK PEEL ADDITE
	09620041300200 PUELLER FRED ET AL	404 11TH STREET H1/2 LOT 13 BLOCK 2 TOWN OF	0 Log 10 162	10114011801100	LOT 15 BLOCK & LAMAR ADDIT
	040140000000300 MALLINS DAVID Y EY ALGLE	ITTA BENA LOT 40 BRALEY CAMPBITE	199.30	OP4200303008100	LOT 4 2 OCE 9 HULEY MEET
V 44.00	13633000002400 PLRFF RICHARD A ET LOL	THAT PART OF UNIT 44 DEEC IN DEED BOOK 191 PAGE 277	23 - COLOR - 1 - 1 - 1 - 1 - 1 - 1 - 1 - 1 - 1 -	PERKING MARIE VOLUME 5	100 PT OF MEST BIDE LOTE
Part -	13633000002700	833 TIS RIM 2	The street of	10218010100800	A LOT 120 SC100 SITUATES
7.14	HURFF RICHARD A ET UK	CORNER UNIT 6 HURRICANE BEND PLTH DESC IN DEED BOOK 191 PAGE 277, 823 T18 RIM	90.09	00010041101000	PART OF LOTE 9 & P. BLOCK BOUBLAS ADDITION & PART OF
	OBSIO04Z000100	LOTE 1 & 4 BLOCK 11 DOUBLAS	632.91		ADDITION HERE
	10220010100800 MURPHREE RICK C	LOT 1 FAIRFIELD ADDITION NO 2 SZO TIP RZE	48.54	10114010701100110	611 CHROLE
	09619040700800 MLRRY LENGRA	LOT 14 BLOCK 2 TO	114.71	PHILLIPS DOROTHY 31	204 THIRD NORTH NE
	08412030402200	LOT 80 GREEN ACRES SUSDIVISION	- 100	PILLAL A I PERINGENANT	03-30-82 18-8 021 A 3231 ACRESTRACY DEED 10
	HISGROVE SHELTA C	420 MCCOOL	127.31	10113040100308 PILLA1 A T PERIMAL	A TRACT OF LAND IN ME 1/4 1/4 NORTH OF BLUELAKE S/D
	HYERS JAMES E ET UN	PART LOT 25 LYING EAST OF MALTHALL STREET & NORTH OF C & RR DESC IN DEED BOOK 127 PAGE	6 26,20	erios	PART DESC DE 267 PG 129 &
<b>)</b>		105 BLOCK 15 HENRY ADDITION 95'N92 7'NIRR		10123010300200	O PT ACRE DESC IN DR 200 F
} .	10018018800600 MYERS JAMES & LESSEE	PART OF LOT 25 DESC IN DB 214 P 10 BL 15 HENRY ADDITION 501 MALTHALL	9 364.69	PILLAT A Y PERIMAL	SZO TION RIE (SHOP BUILTE
	OSSOPO40600100 MYERS ROBBIE JIM ET UN	LOT 9 BLOCK 5 PEEL ADDITION 617 MEST PRESIDENT	294.13	PILLAI A T PERLMAL 10124011101800	BLENDALE BURDIV PART NO 1
	10124030101400 NATIONS LONERY DEAN	TOT 264 LAKEBEND ESTATES SUBD	112.30	10124011101900 TRANS	GLENDALE GIBDLY PART NO S
}	10124030101500 NATIONS LOWERY DEAN	TOT 256 LAKESEND ESTATES SUBD	112.90	10124011102000 334 +/07	GLENDALE SUBSTV PART NO 1
. :	10124030101600 NATIONS LOWERY DEAN	LOT 284 LAKEBEND ESTATES SUBD 75' X 125'	112.30	PILLAI A T PERUMAL 10124020208000	BLENDALE SUBDIV PART NO L
in the second	10124030101700 NATIONS LONERY DEAN	16. X 150.	112.30	10124020205100 HOR THE	LOT 48
	10124030101800 NATIONS LOHERY DEAN	LOT 252 LAKEREND ESTATES SUBD	112.30	PILLA1 A T PERLMAL 10124020205200	SCENDALE SUBDIV PART NO A
/ N	10124030101900 NATIONS LOWERY DEAN	- LOT 251 LAKEBEND ESTATES SUBD 76' X 125'	112.90	PILLAI A T PERLMAL	GLENDALE SUB PART NO 1
	10124030105000 NATIONS LONERY DEAM	LOT 107 LAKEBEND ESTATES SLEG 69' X 134'S X TRREG	112.30	PILLAI A T PERUMAL 10124030400100	CLENDALE SIGNLY PART NO 1
<b>y</b>	10124030108100 NATIONS LOWERY DEAN	LOT 188 LAKENEND ESTATES SURB 75' X 125' X IRREG	112.30	PILLAI A T PERIMAL 10124030401500	GLEWALE SHOLV PART NO 1
*	10124030105200 NATIONS LOWERY DEAM	LOT 187 LAKEBEND ESTATES SUBO	112.30	PILLAI A T PERUMAL	OF LOT 7. KESS 20 FT OFF E
	10124030105300 NATIONS LOWERY DEAN	LOT 184 LAKEBEND ESTATES SUBO 73' X 139' X IRREG	112.30	10124030700300	P L MCGINNES EUEDIVISION 120' X 157 R IRREG
	NATIONS LOWERY DEAN		112.30	PILLAI A T PERUMAL 12321030200100	THAT PART OF THE S 1/2 LVI INSIDE THE WHITERSECTION THE COUNTY ROADS FROM HIGH
(1) (3)	10124030200100 MATIONS LOMERY DEAN	LOT 216 LAKEBEND ESTATES SUBD	112.30	PILLAI A T PERUMAL	INSIDE THE TOINTERSECTION THE COUNTY ROADS FROM HIGH 49-E TO THE TOWN OF SIDOM MEST OF HIGHERY 49-E S21 T
\$ * i	NATIONS LOWERY DEAM	LOT 215 LAKEBEND ERTATER SUBD	W 1823-444 1 1 2 2 2 2 2		HELVIN'S QUE STOP
	10124030200300 NATIONS LOWERY DEAN	LOT 214 LAKEREND ESTATES SUBO 74' K 125'		PILLAI A T PERLMAL LESSEE	A PARCEL OF LAND DESC IN BOOK 112 PAGE 514 SLOCK 1 HHITTINGTONS SOUTHEIDE ADD
	10124030Z00400 NATIONS LOWERY DEAN	LOT 213 LAKEBEND ESTATES SUBD . 74' X 125'	112.30	08412020101400	100 × 201 ( X 1RRES
	10124030201200 NATIONS LOWERY DEAN	LOT 205 LAKEREND ESTATES SURD 75' X 125'	112.30	PILLAI DR A T	PREVIOUSLY DESC IN DE 94 P AND DE 107 PG:284 LESS PAR LESS .3231 ACRES DESC IN D
	NATIONS LOWERY DEAN	TO' X 125'		07:15000000500	PART OF A 28 ACRE TRACT OF PREVIOUSLY DEED IN DO 94 P AND 09 107 PG 204 LESS PAR LESS PAR LESS PAR LESS PAR LESS PAR LESS PAR PRO 606 512 T17, RIE SN 1/4 S10 T20 R2M SE 1/4 LESS 21.0 ACRE T
::	10124030201400 NATIONS LOWERY DEAN	LOT 203 LAKESEND ESTATES SUSD	100	PILLON THE N M TREST	SE 1/4 LESS A 21.0 ACRE TO
	10124030201500 NATIONS LOWERY DEAN 10124030201400	LOT 202 LAKEBEND ESTATES SUSD	112.30	PILLON THE M M TRUST	OF LAND IN THE IN 1/2 AND A ACRE TRACT THE THE E 1/2 OF SE 1/4 SIS BOD REM GLESS ROAD A ACRED  EZG.4 AC LEASED LACULTIVAT
	SOLZAGGOZOSAGO MATIONS LOMERY DEAN	TO X 125'.	112.00	14314800000120 PIN DAK BRAKE HENTIMB	GLESS ROAD ACRED
N.	NATIONS LOWERY DEAN	LOT 200 LAKEBEND ESTATES SUSD	oggraphic 112.30	PIN OAK BRANG MUNTING 10015023900400 PITCHFORD ROBIE LEE	LAND 816 TAN RZM

	CHO COME		1 - H. + Page 11 7 - 1	<b>a93</b>
NATIONS LONERY DEAM	LOT 217 LAKERING ENTATES	THE PARTY OF THE P	Manager (140 ) 75 1	200 200 200 200 200 200 200 200 200 200
10124030406200	LOT 130 LANGED BOTATES	GLGD *********** 90.44	PITTHAN ANTHONY THOMAS	THATTPARY O GENERAL ELSE II DB 182 PB 238 LYIND NEST OF NA STREET STORY OF NAV IRREGULAR TRACTS SOUTH OF TADOO RIVER
NATIONS LOWERY DEAN 08810020400100	10, X 111, X INMES  FOL 1 SPOCK 19 BOTTENSES	282.30	· And a second	101 JACOGEM STREET
MAISE CHARLES L. JR ET UK	ADDITION (100' X 200')		10015014600100 PITTHAN ANTHONY THOMAS	THAT PART OF O CO AC DESC IN I
10015010701400 MEAL LARRY	LOT 8 BLOCK 28 HENRY ADD 310 & 312 AVE 8 50' N 180' 18 AVE 8	1710M 251.70	06504030900700	RIGHT OF MAY INSEGULAR TRACTS SOUTH OF YAZOO RIVER SIG TIP I
10114040900100 NEAL NORMAN N	LOT 14 BLOCK & MAGNER S	OUTHERST 541.65	PETTHAN NOEL BRUCE ET UX	LOT 9 RIVERSIDE REIGHTS SUBDIVERSION 03 707 CENTENIAL
10114040800200 NEAL NORMAN M	60' N 100' N IRRES LOT 13 BLOCK S MAGNER SO ADDITION	UTHEAST 39.43	08509010200300 PITTS CASPER D SR	A PARCEL OF LAND TOCATED IN LO 9 DESC IN 08 248 29 421 BLOCK VARDAMAN ADDITIONS
11036000000700	A PARCEL OF LAND 140' X	200.75	08509010200600 PITTE CASPER DAVID SR	A COT 90" K 125" IR LOT 9 DESC IN DE 99 PG 28 a 89 106 PG 151
MEELY ROBERT E ET UX	DESC IN DS 172 PG 338 836 T19 R2M Z09' X	a table to the A. S.		BLOCK 2 VARDAMAN ADDITION 90 N 128 402 MEST HARDING 2 02-16-02 0221-03
METAL MILLIAM CALVIN	SE 1/4 BI TEO RIE LESS ROAD Z 4 ACRES	024.91	PITTS DAVID C ET UX	02-14-62 G 0221-03 LOT 6 MITTINGTON ADDITION 1200 HERMINGHAY 627
06112000000100 MEILE MILLIAM CALVIN	#1/2 OF NE 1/4 812 720 F	in configuraci	OSSICO22400000 PLEASANTS HAL C JR ET LOT	LOT & BLOCK 12 BULLEVARD ADD
06205000000600 NEILL HILLIAM CALVIN	RZE PARTLY IN SECTIONAL	4 TZC000 12 11 12 12 1 12 1 10 10 10 10 10 10 10 10 10 10 10 10 1	004060000000700	8 1/2 0F SM 1/4
08308040101100 NEMMAN NATTIE III	LOT 11 BROWNING SUBDIVE	810H 296.60	PLEASANTS HAL CALHDUN	86 T22 ASH
10114040701300	4920 KING CIRCLE AND A PARTY SOLUTION	INDEAST LAND TO ST. 44	PLEASANTS HAL CALMEN	N 1/2 OF NR 1/4 DIM 1/4 OF NE 1/4 OF SE 1/4 OF NN 1/4 ST T22H NIN LESS ROAD 1 8 ACR
NICHOLE JAMES & PERSONAL PROPERTY.	MEST 75' OF LOT 4 BECK A	To the state of th	CONTROLOGO PLEASANTS HAL CALHOLES	SM 1/4 OF SE 1/40 MEST PART O
NIX HICHAEL T ET UN	404 EAST JEFF DAVIS		0080900000000	EE 1/4 OF SE 1/4 S DESC IN DE 123 PG 130 C S S 1/4 S DESC IN DE 123 PG 124 S S S S S S S S S S S S S S S S S S S
NORMOOD BORBY A ET LO	A PARCEL OF LAND IN THE NM 1/4 EAST OF GRAVEL RO 834 TIPN RIE			
09620031700200 0 BANNER BALLIE H	LOT 12 HOSEOV ADDITION N	0 1 4 2 22.22	OIZIGOOCOCCOO PLEASANTE HAL CALHCEN	ALL THAT PART OF THE N \$/2 LYI
00412040802700 0 BRYANT CLYDE E SR	LOT 69 THIN LAKES EAST S PART 1 2906 HCKEDWEDY DRIVE		01317000000100 PLEASANTS HAL CALHOLM	E /2 OF ME 1/4 M 1/2 OF SM 1 OF ME 1/4 DESC DI DB 84 P8 447 BHARE NO 4 AS SEDIM IN MB 1
10015014100200 O BRYANT JAMES ET UN	LOT 6 BLOCK 41 MC SHANE 114 EAST PERCY 28' N 100'	ADDITION 1 PROTECTION 49.47	0131700000400	LO 45" DIL ISTUBBIO
10015041000100 D 88YANT JDYCE	LOT 11 LESS 68 PT OFF ME A LESS 60 PT DESC IN DEE	SY DID 54.74	PLEASANTS HAL CALHOLM	25 ACRES IN SM 1/4 DESC IN DEE BOOK 62 PAGE 38 817 T22 RIM LESS ROAD 0 6 ACRES
D BRYDRI JOYCE	10P PAGE 192 BLOCK 22 HHITTINGTON ADDITION		013180000000500 PLEASANTE HAL CALHGUN	ALL MI/2 LYING BUTH AND EAST ROBINSON BRAKE CO ACRES AND 13 ACRES IN SEL/4 DESC IN DB 44
OLA ANTHONY J ET LDI	LOT 25 INSTTYNETON NE AS 100' X 165' 717 SUPPER AVE	CH NO 4 200 244.71	01319000000100	PG 335 SIG T22 SIM H 1/2 OF MM 1/4 SF, NE 1/4 S NE 1/4 OF NE 1/1 S N 1/2 OF SE 1/4 OF NE 1/4 SIP T19N R1M
10113040100700 OVERLY ROBERT ET UN	A PARCEL OF LANG LOCATED SE 1/4 DESC DE 250 PG Z DB 250 PG 279 S13 T19N	#1 A G P No. 1	PLEASANTS HAL CALHOLM 01320000000200 PLEASANTS HAL CALHOLM	NH 1/4 OF NH 1/FAS DESC IN DE
09420021000300 PARKER ELMA REE	LOTE 20 & 21 BLOCK 1 GRE ADDITION 109 GREER & 232 BIRCH ST		01320000000300 PLEASANTS HAL CALHOLM	1
10124030300900 PARKER RONALD EURENE	LOT 229 LAKEREND ESTATES SUSO 1332 BLAIR CIRCLE	100.60	10016040700700 PORTERA JOSEPH C (LESSEE)	N 1/2 OF 50 1/507 MM 1/4 M 44 52 AC 07F EAT EMD OF MM 1/ DESC IN 08 42 FF 396 & 055C IN 08 129 F6 128 520 1224 R1M ALL OF LOT 4 AS SEEC IN 08 229 PG 368 BLCK 155M1TTINGTON BOUTHSIDE ADDITIONS
10015011400700 PARKER ROSA	60 FT OFF EAST END LOT 36 HEDRY ADDITION 415 1/2 REAR AVE 6	7 BLOCK 52.60	04014000005700	LOT 64 BRALEY CHURSITE
OSSOPO11000400 PARRISH ROBERT EVERETT	LOT 4 BLOCK 7 CHEROKEE #	CAS ASS (47) 311 98.43	POTTER TIN LESSEE 08412040100600 POTTS BORBY L ET LIX	LOT 46 THIN LAND EAST BURD PAR
OBB10043301500 PATTERSON ISAREE ET AL	M 1/2 LOT 11 BLOCK B JOH BURVEY ADDITION 215 MCCAIN	1650H 15 A A STORE 66.81	09620041400300	SOOT HCKENEDY BRIVE BY (C) LOTE 28 & 29 & B BRIP OF LAND HEST 1/2 LOT 27-BLOCK 3
09619040900700	ZO' X 180'	MEET 354.28	PONELL ALFORD L ET LIX	TORRE OF TAXA MONEYARY
PATTERSON JOE ST LOC 10015022001300	END ADD 301 LOVE 45 5 FT X 100 FT IN LOTE		08510022900200 PRATT CHARLOT SAUNDERS	THAT PART OF LOT 4 & 19 FT OFF
PAYHON DOROTHY JEAN	BLOCK BY MEMRY ADDITION- BOY HENRY ETREET	one a control of the desired of the		THAT PART OF LIFE & 19 FT OFF THAT PART OF LIFE & 19 FT OFF THAT PART OF LIFE & 19 FT OFF THAT THE PART OF LIFE THE PART OF L
PAYME JAMES A ET UN CLD	LOT 11 SLOCK 4 AUSTIN & ADDITION 1200 LEPLONE	A State of the Sta	09412040800900 PRAYER BOSSIE J	LOT SO THIN LAND EAST SUD'D
09420020701300 PAYNE JAMES JR	LOT 2 BLOCK 1 GREER ADD	ITION 11 44.79	07122000000400 PRESTIDGE RALPH L	H 1/2 OF SE 14 822 T20 R2H
PAYNES JESSIE JR ET UK	LOT 11 LESS 13 FT OFF ME MEST 1/2 OF LOT 12 BLOC KINSROUGH ADDITION MEST	STRICE A	O7122000000000 PRESTIDGE RALPH L	SE 1/4 OF SE 24 822 T20 R2H
08291000000300 PECAN FARM INC	H 1/2 OF SH 1/4 & E 1/2 1/4 LERS 19 ACRES HISHMA 831 TZ1 RZN	OF 814	OTIZZOCCOCCOCO PRESTIDGE RALPH L	NE 1/4 OF SE (A B22 T20 RCM
00204000000200 PECAN FARN INC	NN 1/4 B4 T20 RZM	742.84	07427000000100	N 1/2 OF HE 1/ 827 TEO REM
PEDEN JOHN F ET LIK	LOT S AND A TRACT OF LAM BITUATED IN LOT 4 AS DES	D 414.08	OTE26000000300 PRESTIDGE RALPH &	THAT PART OF WELFA OF NO 1/4 AS DESC IN DO 1/5 PO -056 SEA TOO NOT LESS ROAD O 7 STEE LES
The second secon	GLEESON ADDITION 199-0	The same of the sa	0942200000400	ALL THAT PART # 1/2 LYENG
10114012900900 PEEBLES PAIL ET UN	ADDITION	91 Ear Hig 615 85.14	11127000002200	OF COUNTY MONDARY TIP REM
	· · · · · · · · · · · · · · · · · · ·	<mark>DAPAG</mark> A SE OT FORD ON PARAMESE C	er og en en en en en en en en en en en en en	
			consisting a solid solid residence	

The fact of the second of the		
· · · · · · · · · · · · · · · · · · ·	The state of the s	
,65.4 好手 大 25.4 数,就是我就会到了金融的第三人称单数的行动。		,
the street of the Carlotte and	L Cole is CF 3	ċ
コール・・・・・・・・・・・・・・・・・・・・・・・・・・・・・・・・・・・・		۹
	Well and the Market of	i

***		The Appropriate Control of the Contr	
LOT 2 BLOCK 10 PEEL ADDITION SAFEKEET STATE	6.81 PRESTIDGE RALPH L	DESC IN DEED BOOK 81 PAGE 271 827-T19-R2M	guille than an Arraya and Arraya arraya Arraya arraya
LOT 3 BLOCK P PEEL ADDITION	4.81 07433000000300 PRESTIDGE RALPH L ET UN	NE 1/4 OF HE 1/4 LYING EAST OF ROAD AND SOUTH OF DRAINAGE CANAL	369.38
LOT 15 BLOCK & LAMAR ADDITION	45.33 3M. et s	CONTAINING Z.465 ACRES	and the second second second
LOT 4 BLOCK S HALEY MEST ENG.	142.44 07526000000700 PRESTIDGE RALPH L ET UN	A PARCEL OF LAND IN N 1/2 OF	299.52
100 FT OFF MEST SIDE LOTS 2 & 3 CAPTER	540.21 07525000000100 PRESTIDGE RALPH LENGO	SZ6 TZON RZM NE 1/4 & PART DESC IN DB 220 PG 243 S25 T20 RZM	1.050.60
• NE 1/4 - E18 T19N RZE	393.08	243 SZE TZO RZM LESS ROAD 4 2 ACRES	A CONTRACTOR
PART OF LOTE 8 9. BLOCK 10	170.47 PRIETT JIN & LINDA R	SUBDIVISION PHASE 1	4.0
ADDITION AND RESERVED TO THE PROPERTY OF THE P	PRINT JIN & LINDA R		94.09 14.07 1 1 1 1 1 1 1 1 1 1 1 1 1 1 1 1 1 1 1
LOT 5 BLOCK HILLIAMS ADDITION	47.27	SUBDIVISION PHASE I	94.09
204 THIRD AND NORTH	10220010403500 PRIETT JIN & LINDA R	LOT 20 EASTOVER HEIGHTS SUBDIVISION PHASE 1 LOT 31 EASTOVER HEIGHTS SUBDIVISION PHASE 1	7.00
03-30-82 E. 0222-0089 A 3231 ADM RACT DESC IN DB 213 PAGE SEALIN S12 T19 RIE	193.89 10220010403400 PRUETT JIN & LINDA R		10/4021
A TRACT OF LAND IN NE 1/4 OF SE	23.40 PRUETY JIH & LINDA R	LOT 52 EASTOVER HEIGHTS SUBDIVISION PHASE 1	74.09
SOUTH OF MIGHAY 82 EASY LESS PARY DESC BE 267 PG 129 B LESS PARY DESC BE 267 PG 129 PG	10220010403900 PRUETT JIH & LINDA R	SUBDIVISION PHASE 1	94.09
309 813 TIP RIE	10220010404000 PRUETT JIH & LINDA R	LOT 49 EASTOVER HEIGHTS SUBDIVISION PHASE 1	94.09
LOT 30	PRUETT JIM ET UX LESSEE	LOT 2 CYPRESS APARTMENTS ADD	269.54
BLENDALE BURDLY PART NO 1		63' OFF EAST SIDE LOT 12 BLOCK 27 HENRY ADDITION 320 & 322 AVE H	118.71
CLENDALE SASSIV PART NO 1	10114022000100 90.44 PURNELL CHARLIE LEE ET UX	THE EAST 27.5 FEET OF LOT 1	124,86
LOT 27	90.44 10114041302200 PURNELL FRANKIE NARSHALL	LOT 21 BLOCK 16 MAGNER	57.66
LOT 47 55	57.66 10114041302300 PURNELL FRANKIE MARSHALL	LOT 20 BLOCK 16 MAGNER SOUTHEAST ADDITION	57.66
LOT 48 (1997)	57.46 10114041302400 PURNELL FRANKIE MARSHALL	LOT 19 BLOCK 14 MACHED COURS.	57.66
GLENDALE SUBDIV PART NO 1	57.66 08411041600700	EAST ADDITION  LOT 9 LESS 28' OFF MEST SIDE & LESS 100' OFF NORTH END DESC IN	345.27
LOT 50 GLENDALE SUBDIV PART NO 1	67.66	DB 79 PG 470 BLOCK 26 HADISON JONES ADDITION 1711 CARROLLTON AVE	Company de la co
	112.30 10015020500300	PART LOT 3 DESC IN DB 55 PG 86 BLOCK 51 HENRY ADDITION	620.84
LOT 8 & 20 FT OFF THE EAST SIDE	709.24	406 COLLEGE STREET: 603:605:607	Marketonia en 1979.
P L MCGINNIS SUBDIVISION 120' X 167 K IRLE	the state of the s	13 FT OFF SOUTH SIDE LOT 1 AND 47 FT OFF NORTH SIDE LOT 4 LESS 37 1/2 FT OFF MEST END THEREOF BLOCK 63 MENRY ADDITION	355.35
LOT 90 BURNEY ESTATE	10015020601100	60' X 150' 37 1/2 FT OFF MEST END OF A	130.91
THAT PART OF THE S 1/2 LYING INSIDE THE VINTERSECTION OF THE COUNTY ROADS FROM HIGHMAY	109.49 PURNELL JERRY T	RECTANGULAR LOT DESC AS 13 FT OFF SOUTH SIDE LOT 1 & 47 FT OFF NORTH SIDE LOT 4 BLOCK 53 HENRY	
49-E TO THE TOWN OF SIDON JUST MEST OF HIGHBAY 49-E S21 TIS RIE 190 X 145 X ERRES	Maria Maria / Santa Santa Santa Santa Santa Santa Santa Santa Santa Santa Santa Santa Santa Santa Santa Santa S	ADDITION 506 REAR DEMEY 60' X 38'	
HELVIN'S CHESTOP	10015020701200 PURNELL JERRY T	SUBDIVIBION B LOT 1 LESS 26' OFF THE SOUTH BIDE BLOCK 62 HENRY ADDITION	304.23
MHITTINGTONS SOUTHEIDE ADDITION 100 X 201 X IRREG	10015020701400 PURNELL JERRY T	406 MILLIAMSON. SUBDIVISION C OF LOT 1 BLOCK 52 HENRY ADDITION	439.20
PREVIOUSLY DESC IN DR 94 PG 267 AND DB 107 PG 256 LESS PART AND	10015021100600	LOT 5 BLOCK 71 HENRY ADDITION	296.19
LESS .3231 ACRES DESC IN DB 213	10015021101300	A LOT DESC IN DE 70 PG 196 BLOCK	856.13
16.66     <b>18.86  </b>	ethics and the second	71 HENRY ADDITION 600 DEMEY	r propor projection in the contract of the con
SE 1/4 LESE'A 21.0 ACRE TRACT DF LAND IN THE N 1/2 AND A 35.0	429.97 10015021101400 PURNELL JERRY T	400 DENEY	30.22
OF LADD IN HE N 1/2 AND A 35.0 ACRE TRACT DIL THE E 1/2 OF THE INC. AMERICAN LESS ROAD BLA ACKET  SZG.4 AC LASED INCULTIVATABLE LADD SLA TAME TO	10015021300500 PURNELL JERRY T	LOT 7 BLOCK 67 HENRY ADDITION AND	294.58
749 (745-174)	920.86 10015021500600 PURNELL JERRY T		
LOT 11 \$ 20 PT OFF SOUTH SIDE LOT 10 BLOCK ST HENRY ADDITION 909 MISSISSIPM AVE-		HENRY ADDITION 610 HOMARD-A-B & C: 612 & 614 HOMARD A-F & B & OP	The state of the state of the

TALL STATE OF THE PARTY OF THE

and the second section of the second section in the second section is a second section of the second section in

Page 18—Commonwealth, Greenwood, Miss., Friday, August 12, 1994

# Public Notice

RICHTER ARTHUR H JR	JONES ADDITION - 700 & 702 AVE L:616:618 & 620	10016030901900	LOT 84 MO H 1/2 LOT 83
Signatur Bergin	BROAD	SCOTT ISAAC N LESSEE	THIN BATES BUBDIVISION 2005 BRADFORD
NICHTER DR A W	LOTE 8 & 9 BLOCK 26 MC SHAME 89.03	10114021102900	03-16-72 0177 017
3336000001070	A O TO ACCO TRACT OF LAWN IN THE	The state of the s	LOT 47.8 ZB FT OFF SOUTH END LO
INNER DIAME ET AL	R B SCHLATER SCHOOL TRACT	W 2074 Y W 4 4 92 WW.	
	834 T18 R2H 48' X 129' X TRRES	10114021102800 G 18 22 2 2 2 2 2 2 2 2 2 2 2 2 2 2 2 2 2	LOT THE LESS 40 FT OFF BOUTH
6401020201900 CARK HENDELL ET LIK	LOT 12 SECOND CHAPMAN 207.21 SUBDIVISION 229	SCOTT ISSAC ET UR	END MAD CTOD AT LI WED & THE SEL
8411030501100	LOT 3 SLOCK 34 GREER	ODIOROCCODICO ME SCOTT LLDVD ET AL 144 444	MICHELS ADDITION
OBERSON LEVENIA B	SLEDIVISION TO MADISON JONES	SCOTT LLOVE ET AL	SE OF ME 1/4 DESC IN 08 200
0124010402900 OBERTEON RICHARD L	LOT 114 LACTVIEW	D 09420031301100 C	SE 1/ OF NE 1/4 DESC IN OR 200 PG SE SE TEZ REN PF F F F F F F F F F F F F F F F F F F
	GOT REDSTREE	SELF EDUCTT ESTATE SATE	LI 1000 OFF NORTH END OF LOT
OBERTSON RICHARD LEE	ADDITION SO X 160		IN MESHAME ADDITION LYING TO
A (\$20 f) (\$4 f) (\$7 f)	ADDITION SO: X 100° 401 MORTH STORE		DB 160 BAGE 341 LESS ALLEY AS I
00411031700500 ROBERTSON RICHARD LEE	ADD	10015010401000	67. DEL NACIO POL 15 SPOCK EL
page 10 military and the second	204 NORTH STORE	SEMARD LUCILLE	HENRY ADDITION
08411030601200 HOBERTSON RICHARD LEE ETA	E 1/2 LOT 9 BLOCK 2 177-74 GREEN ADDITION CO. 1177-74 60' X 85'	08401020300700	HOME ADDITION 12 ADDITION 100 X 224 ST YA RIE
	111 NORTH EDMARDS REAR		SI THE RIE
08510031100600 ROBERTSON RICHARD LEE ETA	LOT 54 BLOCK & HOWELL ADDITION 422.8	08510043002000 SHACKLEFORD INEZ CRYER	DESCRIPT SOUTH END LOTS 1 & Z
08510031100700	LOT 61 BLOCK 6 HOMELL ADDITION 423-0	• *** *** *** *** *** *** *** *** *** *	BLOCK 2 JOHNSON SURVEY ADDITION
ROBERTSON RICHARD LEE ETA	50 X 139 109 VIRGINIA & 301:303 MARTIN	09619040501400	311 PELICAN LOT AT BLOCK & KINBROUGH MEST EM ADDITION
9620021502100	LOTS 1 2 3 6 E 1/2 LOT 4 BLOCK 3 267.1		END ADDITION 102 MITCHELL 50 2 125
ROBINSON ALBERT E	GREER ADDITION 64'NGT 6'	10114040800300 SHAM ROBERT	LAT IS IN ANY O MANUEL SOUTHEAST
P619041600400 ROBINSON CLINTON ET UK	LOT 4 K AND C SUBDIVISION 297.2	10533030202000	ADDITION, LOT 30 RISING SUN ADDITION NO. 76. 8.125 X IRREG
10015022600600	LOT 1 & 18' OFF NORTH SIDE 778.50 OF LOT 4 BLOCK F DAK GROVE TO	O SHAM ROBERT &	
ROBINSON JOHNNIE R ET LIK	HENRY ADDITION	10114021800700 SHAM ROBERT E ET UK	14' DEF MORTH SIDE OF N 100'
10015022700200	LOT 3 & A STRIP 28 FT OFF NORTH 233.2		H 100% LOT 3 BLOCK 65 MADISON
ROBINSON JOHNNIE R ET UK	SIDE LOT & BLOCK & HENRY ADDITION 803 & 805 MISS. AVE	10533030402800	LOT 31 RISING BUN ADDITION 62
1	78' X 138'	SHAM ROBERT E ET UK	201 STAR STREET
10016020500900 ROBINSON JOHNNIE R ET UK	LOT 12 BLOCK 10 AUSTIN & MRIGHT ( 291.8	1 10015011600600 SHAM ROBERT ET UK	BLOCKS: HC SHAME ADDITION
	THAT PART OF LOT 54 AS DESC 1977	2 10015012400500	TOZ MINTER ALLEY
10114020401200 ROBINSON JOHNNIE R ET UK	IN DEED BOOK 188 PAGE 234 BLOCK 2 NICHOLS ADDITION	SHAN ROBERT ET UX	ADDITION 215 MEST BOOTT
a in the second	421 & 423 OAK STREET	10833030406100	LOT 42 RISING SLN ADDITION #2
10114020401300	LOT 10 BLOCK 2 NICHOLS ADD . 559.0	SHAM ROBERT ET UK 7 08411040600800	LOT & GREEN ACRES SUBDIVISION
ROBINSON JOHNNIE R ET UK 10015040501500	LOTE 14 & 15 BLOCK 19 / 10/20 20-1	SHAN HALTER LEE EY UK	422 HOPE STREET
ROBINSON RUSSELL B	MOITTINGTON ADDITION		A TRACT OF LAND SITUATED IN SE 1/4 DESC IN DB 186 PAGE 518
10015025000800	426 NCGEE 50' X 100'	0 06510041500300	SILTIP RIE LOT & BLOCK 2 MC METLL ADDITION 40 'N 120"
ROBINSON STEPHEN	LOT 4 BLOCK SO CONGRESS HIGHTS 96.3 TO THE HENRY ADDITION 1102 DEMEY STREET	SHELTON JESSE	40 % 120.
10533030500700	LOT 59 RISING SUN ADDITION 64	7 00510032200400	LOTS 15 & 12 & E 1/3 LOT 14
ROGERS THELMA 10114022700500	209 RUCKER CIRCLE LOT 3 LESS 50 FT OFF EAST END 112.2	SHEPARD MILLIE A	607 8 607 REAR MEST MARKET
ROGERS TOMMIE LEE ET UN	LOT 3 BLOCK 56 MADISON JONES	10114021901800	A LOT FRONTING 43 FT ON STIME
		SHEPHERD HILLIE A	CHARLES AND SEING PART OF LOTS 1 AND 4 BLOCK 62 MADISON JONES
OP420020300800 ROSE ALFREDA	112 AL THOMAS ST	10124011101000	LOT 178 LAKEVIEW ADDITION NO
	1114 5544	SHERMAN SARA B EMECUIRIA	104 X 146 X IRREG
09419020201300 ROSE RICHARD ET UK	DESC IN OR 193 PAGE 170	CHEDWAN GADA G CYCCHTOTY	LOT TY LAKEYIEN ADDITION NO.
096Z0030601400	Od-11-82 COCK & MALEY MEST SHO ADDITION STREET. SHO ADDITION STREET. 7-FT OFF THE SAST SLDE OF LOT 13	10124040102600 SHERMAN BARA S EXECUTRIX	LOT TYS LAKEVIEW ADDITION NO
with the same	END ADDITION 810 PREEDOM STREET	10124040102700	LOT TE LAKEVIEN ADDITION NO
09620031800630 ROSS JOE N ET UN	7 PT OFF THE EAST SIDE OF LOT 13	SPERMAN SARA S EXECUTRIX	A 0.29 ACRE TRACT OF LAND LYIN
RUSS JUE W EI UR	ALL OF LOT 14 AND 5 FT OFF THE MEST SIDE OF LOT 19 BLOCK 4 KINDROUGH MEST OF DSRR	SHERROD JEROME ET AL	IN PART OF FORMER R B SCHLATES
08510040300120	A 0.897 ACRE TRACT OF LAND		51 T19 R24 (80' H 125')

5,791,993	Strate Strate		13.2	A STEEL PRINCE TO	297
PROCESSION OF THE SECOND	SOUTH OF OLD SPUR TRACE	777 ST	1011402T000300 SHERROD LOUISE	W 3/	FLOT I LESS 36 FT OFF EA
10217030200600 ROZIER RONALD ROY ET UK	LOT & CYPRESS LANE SUBDIVISION	362.51			RT COUNTRY
10220010405700	LOT 32 EASTOVER HEIGHTS	294.06	10114011401300 SHERROO LOUSIE NA	SON NRS 314	P BLOCK P LANAR ADDITION SENICA
RUSSELL MARY V	161. H 139.		08411040900700 SIMMONS DAVID MAY		E LOT 10 BLOCK 27 MADISO 8 ADDITION
10114012001700 BAFFOLD MADISON EST	LOT 14 LESS A LOT 30 FT E & M BY 48 FT H & S IN SM CORNER BLOCK 3 LAMAR ADDITION BOO BONIE LAME	160,39	08401010500200 SIMMONS RHONDA MI	1020	MCLEAR SERICH BAYOU DE: 10 P 104 B E 1/2 OF MM 1/- /4 OF MM 1/4 LESS 10 1 AC
10114012001400 SAFFOLD HADISON ESTATE	A LOT 30 FT E & M BY 48 FT N & 8 SITUATED IN SM CORNER LOT 14 BLOCK 3 LAMAR ADDITION -HOME-	190.21		404 324 4 42 L	MY LEES 20 AC DESC DS (13) ESS 27:4 AC PLTED FRED BUI . 39 LEES 20 50 AC DS 143 (
09419040400200 SAFFOLD ROSIE MAE	LOT 3 BLOCK 7 KINDROUGH MEST END ADDITION 103 JEFFERIES	102-24	08401020101800 S1MMONS RHONDA MI	D9 1	8400 MAP BK 4 PG 37 LESS / 47 PG 347 LESS PT 81 T19 / CO MAIS/4 8 SH1/4 OF MAIS/2 10 1 AC TO ST HMY LESS 2:
10015012700400 SAMPLE BEATRICE	LOYS 11 & 12 BLOCK 19 MCSHAME ADDITION 123 MEST SCOTT	163.77		ACRE 37 4	AC PLTD FRED SUB NB 4 PG
09419040800100 BAMPLE EMMA LOU	LOT & SLOCK 2 KINDROUGH MEST AND ADDITION 201 HITCHELL	117.13		7000	20 60 AC DB 143 PG 224 25 BK 4 PG 39 LESS PT DB 147 49 LESS 21 S1 T19 R1E 100 AC DB 147 R1E 100 AC DB 147 R1E 100 AC DB 147 R1E 100 AC DB 147 R1E 100 AC DB 147 R1E 100 AC DB 147 R1E 100 AC DB 143 PG 224 25 P1 10  PG 224 25 P1 144 PG 224 25 P1 144 PG 224 25 P1 144 PG 224 25 P1 144 PG 224 25 P1 144 PG 224 25 P1 144 PG 224 25 P1 144 PG 224 25 P1 144 PG 224 25 P1 144 PG 224 25 P1 144 PG 224 25 P1 144 PG 224 25 P1 144 PG 224 25 P1 144 PG 224 25 P1 144 PG 224 25 P1 144 PG 224 25 P1 144 PG 224 25 P1 144 PG 224 25 P1 144 PG 224 25 P1 144 PG
09420031000900	LOT 10 BLOCK 14 HALEY NEST END	95.25	09620020800900 SIMPS RUTH TOLLEY	ER LOTS	P- 10 11: 6 12 BLOCK 2
09619040800700	N1/2 LOT 12 BLOCK 2 KINDROLEH	63.46	09619040202000	TOTAL COT	23 BLOCK 3 St. Confidence of the Confidence of t
BAIPLE JAMES	MEST END ADDITION TO SOL MILL	2 in kond	SINON MILLIE L ET		HITOERIA ADDITION
09619040800800 BAIFLE JANES	LOT 12 LESS N1/2 SLOCK 2 KINGROUGH MEST END ADDITION	( izi.99	13731000001000   SINS (GLEO F	70	Z ACROE SITUATED IN UNIT 4 HE PHILIPSTON PLANTATION A
Bullet & Barrell & William Landing	210 CENTER STREET	war in the second			N IN MAP BK.1 PG 3Z 8 DESK B 143 FB: 416 LESS PART'TO DESC 116.DB 141 PG 505 8-1
SAMPLE SAMLEL JR ET UR	M 1/2 OF LOY 2 & ALL LOT 3 LESS SO OFF SOUTH ENDS THEREOF BLOCK 2 MILLIAMS ADDITION	190.46	7.75	ACRE A SEL	DESC 11 DE 141 PG GOD & 1 8 DESC (IN DO 211 PG 194 30 TID BIEL TO 194 4 BLOOF & KINSROUGH MEST
The state of the s	. 76° × 100° (4 7)24 (2012) 1 1 1 7 (6 7 7) 14	Taring Taring	07417041100300 7 SHITH BEN		A BLOCK & KINEROUGH MEET
10533030202100 SAMPSON BARREL	LOT 23 RISING SUN ADDITION NO 4	474.49		4-71	AD0171001
02032000000110	420 STAR STREET	163.92	OP619030101500 EMITH CLOVIS MAK		74 OF SM 174 KNOWN AS UNIT
SAIDERS JOHNNY ET UK	LOT 9 LYING EAST OF HMY 49 E 832 TZZ RIM	es contract	13527000000410	1	T NO 2 DESC IN DB 273 P6 7 T19 RING S ROADS STATE LOT 13 LOT 12 LESS PART N
SANDERS JOHNNY ET UK	SOUTHSIDE ADDITION 100' K 346' K IRRES	495.30	SHITH CLOVIS MAK	UISON N OF	G S & E OF EAST & HEST LAP
10016040500100 SANDERS JOHNNY ET UN	LOT Y BLOCK 15 MHITTEMSTON SOUTHSIDE ADDITION	542.73		CL961	T OFF M SIDE LOT 11 & 14. T OFF M SIDE OF S 1/2 LOT T 1-TRACT 1) S27 TID RIM
01ZZ1000000600 BANDERS JOHNNY V	2 ACRES DEBC IN DB 212 PAGE 208 821 YZZ RIM	716.28	12527000000420 SMITH CLOVIS MAK	TAILT	PART OF N 1/2 OF SECTIONA 5 AND THE SOUTH PART OF
02032010200600 SANDERS JOHANN V	E1/2 LOT 6 BLOCK 1 ALMARIE SUBDIVISION 532 722 RIM	63.63		BECT	IONAL LOT 4 LYING EAST OF IC ROAD AND MORTH AND MEST
02128010100200 SANDERS JOHNNY V	1 AC SITUATED IN 828 TREN RIN	400.37	09917011100300	TRAC	T D 827 T10 R10 226
02032000000600 SANDERS JOHNNY V ET UX	2 ACRES IN LOTS 9 & 10 AS DESC	. 2/3 400.61	SHITH FRANK	2	11 BLOOK 4 ZOA ADDITION X 190' FT OFF MEST END
0203200000700 SANDERS JOHNNY V ET UN	4 ACRES IN LOTS 9 & 10 DESC IN THE	580.10	OSTOPO42806300 SMITH GEORGE E ET	LOC. BLOC	X 7 NEST KINSROUGH ADDITIO
	PAGE 533 832 TZZ RIM		08510032101300 SRITH HALEY ET AL	11.	HE SLOCK 48 HENRY ADDITIO
OZOSZO10102300 SANDERS JOHONY V ET UK	A LOT 2 & 20' OFF NORTH END LOT & CO. S.	602.24	08509042701200 SHITH HARRY G EST	TATE TO THE PARTY OF THE PARTY	S PART OF EDIT 3 DESC IN DE
10114020300500 BANDERS RAYHOND ET AL	TRACT OF LAND IN N 1/2 E14 T190 F, RIE IRR TRACTS SOUTH OF VAZOO RY 1400 & 1500 CARROLLTON	402.77	.:	KIND	ROUGH ADDITION KINDROLESS
11709000003400	LOT 9 BLOCK 2 VILLAGE OF	48.06	OP620031604100 SMITH JAMES JR ET	LOTO	PARIZEDT BASFT OFF
SANFORD JAMES ALBERT	ALEXANDRIA LOT 1 BLOCK 5 MARTIN ADDITION	240.05	•		N 150 DERR
BANFORD JAMES M 10015012401400 BAVOR WOLLIE	35 FT OFF N ENDS LOTS 1 & 2 BLOCK 18 HC SHAME ADDITION	98.54	O1020000002500 SMITH JESSIE JR 6	T LDI HILE 100	S HOMES BURDIVISION (S) X 130( (S) (A 2 & 3 BLOCK 1 VILLAGE OF
10015011000300	BIO ROOSEVELY LOT & BLOCK 24 HENRY ADDITION	77. 77. 74.4	13336042600100 SMITH JOE M	Lôns 3 eu mone	1 2 8 3 BLOCK 1 VILLAGE OF
SCALES GREGORY ET AL	50' X 100'	Super Special Sec.	13336042600200 SMITH JOE N	LOTE	1 2 8 3 MADOK: 1 VILLAGE OF MA BLANCE TO FOR EAST THEREOF, BLOCK: 1 VILLAGE BROWN FOR THE TO THE TO THE COP MATERIAL ACRE DESC. IN PLACE THE TO THE TO THE PLACE THE TO THE THE TO THE PLACE THE TO THE THE TO THE PLACE THE TO THE THE THE THE THE THE PLACE THE THE THE THE THE THE THE THE THE TH
10015011000900 SCALES GREBORY ET AL	BO' K 100'		14003000000 <del>100</del>	WI/Z	OF 10174 OF SH1/4 & SH1/4
10015011001000 SCALES GREGORY ET AL	LOT 4 BLOCK 24 HENRY ADDITION 24' X 100' X IRRES	29.38 41.47 2.47		DB 1 ACRE 93.7	PI PAGE 192 & LESS 1 75 B. DESC IN DB 191 PAGE 384
10015021900200 SCIENTIFIC PROTECTION LTD	701 & 705 HERDERSON STREET	379.64	13628000000400 SHITH JOE M ET UN	A TR	ACT OF LAND STITUATED ON MEE
10015021900300 SCIENTIFIC PROTECTION LTD	PO. X 139.	64.83	14003000000400 1411H JOE H ET UN	The state of the s	THE RIM THE TON PLIN THE RIM THE TENTH THE TEN
00108000000P00 SCOTT ALEXAMDER JR	S ACRES SITUATED IN NE CORNER	Transfer of the same of the sa		0.6	ICHE TRACT OF LAND IN E 1/2
COZOFOCCOOPEO	140 PAGE 108 BH TZZ PCDI	Carrier of a		in the	INTELLIFICATION LAND IN E 1/2  1/4 LVINE HORTH OF ROAD  4 R2H  1 100  1
Autoritation of the state of th	SP TZZ RZM		135280000000510 SMITH JOE MALLACE 10016010200700 SMITH LELIA K C.E.	ET UK THE	LAST SIDE LOTS & & 11
ODIOGOOOGIGIG BOOTT ISAAC D ET LO	A S.O ACRE TRACT OF LAND LOCATED IN UNIT 28 LYING EAST OF ROAD BO TEZ REM	37.00	10014010200700 ERITH LELIA K (LE	SSERI NATIONAL AUGI	W F INS TOL S BFOCK 1

			ANTONIA Maria		
n.					· Fishir Neffee
<u>.</u> •	LOT 64 AND H 1/2 LOT 63 THIN GATES SUBDIVISION	495.88	* .		902 STRONS (1923) (1923) (1924
	2036 SRADFORD 1041 03-14-72 03-14-72 041 FT AND 6 INCH OFF NOR	177 0191 190.21	08510023200300 SHITH LENGRA F	- KARA14	LOT 22 & N 1/2 LOT 20 BLOCK H STATE 116.12
general de la companya de la company	LOT 47 8 29 FY OFF SOUTH 46 DESC IN DO 172 PAGE 1 26 PT OFF SOUTH END LOT	END LOT	00510031701300 SHITH LENGRA FRA	ISER	. 06-22-79 Td. MB16-0487 406.49
l.	3 NICHOLS ADD	and the same of th	09510032700600	r agaags	125 HOMAND STREET-120 MARKET
200	LOT MY LESS 40 FT OFF SO END AND LESS 41 PT AND 6 OFF MORTH END THEREOF BL	UTH 144.87	SHITH LENGRA FRA	ISER-	M 122 107 A BLOCK & HOLLING THE THE BUTTER OF THE STREET
	NICHOLS ADDITION 416 E 414 NICHOLS SE 1/4 OF ME 1/4 DESC IN		00034000000400	MAR ME TO	113 MARKET
14 M TTD	PG 3073 50 122 R2N	The Control of the Co	SHITH RALPH BUY		RIE DESC IN DS 201 PAGE 205
	LOTAL BLOCK TO HALEY M		10114021400300 SHITH RALPH GUY	Seriand A	LOTE 4 5 & LESS PART DESC IN DISCUSSION ALT 248(49)
cea)	14 MCSHARE ADDITION LYIN	a	Proposition of the second	Si wiita.	BLOCK 9 NC SHAME ADDITION.
65	34 HENRY ADDITION AS DESI DB 149 PAGE 341 LESS ALLE IN \$415 DEED MCSHAME ADDI	EV AS DE CALLVIOLDE USO	10114021500800 SMOTHERMAN LOUIS	E ET AL WOT	ADDITION TO THE STATE OF THE ST
24.5	67 DEF M/END LOT 12 BLOC HENRY ADDITION	TY AS DE CONTROL OF THE CONTROL OF T	08510021800700 SOUTHWORTH FISHE	n III	LOT 3 & 30 FT OFF EAST SIDE LOT PROAD. 290.49
T LEK	LOT IZ CHAPMAN SUBDIVISIO		08308040102200	E Tue	113 EAST JEFFERSON
1975) 1975	SI THE RIE		SPANE GLADYS 09420021400500	Find of S	LOT 22 BROWNING SUBDIVISION 1/1 3 3 de 292.67 PHASE 1
100 A	DESC IN DEED BOOK 84 PAGE BLOCK 2 JOHNSON SURVEY AD 311 PELICAN	2 2 2 2 2 2 2 2 2 2 2 2 2 2 2 2 2 2 2 2	SPEED INEZ EST	a remini	LOTS 19 & 20 BLOCK 3 GREER
1000 2000 2000 2000	LOT 17 SLOCK & KINSROUGH END ADDITION	HEST 147.77	09620020100700 SPEED INEZ ESTAT	E	O 31 ACRE DESC IN DEED BOOK 97 143.71 PAGE 409 SITUATED IN LOT 11 OF BRASE 409 ITTA BERN PLANTATION
2.14	102 HITCHELL 50' & 125'	A Property of the Control of the Con	:	1 1 2 2 2 2 2 2 2 2 2 2 2 2 2 2 2 2 2 2	204 SUNFLOMER ROAD
	LOT 12 BLOCK & MAGNER SOL ADDITION	-71	09620020100800 SPEED INEZ ESTATI	E Laston jaar.	A LOT SITUATED IN LOT 11 OF 141.62 BRANSFORD ITTA BENA PLANTATION DESC IN DEED BOOK 88 PAGE 434
	LOT 36 RISING SUM ADDITIO 75' X:125' X IRREG 411 STAR STREET	N NO 4 5 8 8 8 2 431.33		er e fferi.	200 SUNFLOMER ROAD
ŽĮ.	14' OFF NORTH SIDE OF N 1 LOT 6'8 8' OFF SOUTHSIDE N 100' LOT 3 BLOCK 55 MAD	00° 78.03 0° 78.03	12322000000310 SPELLS LEE JUNION	as masses	AN 0.8492 ACRE TRACT OF LAND 31.47 SITUATED IN THE S 1/2 OF THE SN 1/4 LYING SOUTH OF PAYED ROAD
	JONES ADDITION	SETTEMBER CONTRACTOR		ne static	\$22 TIS RIE 251' X 119' X IRRES
	LOT 31 RISING SUN ADDITIO		13336000001010 SPENCER WILLIAM E	ETAL SILE ELECT	A PARCEL OF LAND LOCATED IN THE 341.71 R B SCHLATER SCHOOL SITE AT HORGAN CITY DESC IN DB 247 PB 2
9.	LOT:16 LESS M 1/2 OF SAID BLOOM: HC SHAME ADDITIO 702 HUNTER ALLEY		05036040000810	nanger at	ROBATION CITY DESC IN DB 247 PG 2 S36 T18 R2N 100 X 136 THE S 1/3 OF 0 8 ACRE LOT IN 132,71
140	LOT 8 BLOCK 14 HC SHANE	70.62	SPRUILL EDMARD F	en en en en en en en en en en en en en e	90'XIZZ'
Clip :	215 MEST SCOTT	1995年1月1日 - 1995年1月1日 - 1995年1日 - 1	ST FRANCES FCU C	O NATNL	BLOCK 27 MADISON JONES ADDITION
	104 BOYD CIRCLE LOT & GREEN ACRES SUBDIV	ISION 114.41	STANCIL MILLIAM S	PETUX	LOTS 1 & Z LESS HIGHMAY AS 422.90 DESC IN DB 162 PG 206 BLOCK 19 HHITTINGTON ADDITION
85 143 68 7	A TRACT OF LAND SITUATED	IN SE 80.92	08510030700400 STANFORD MARVIN A		LOT 5 BLOCK 1 HOMELE ADDITION Z66.16
	1/4 DESC IN DB 186 PAGE 5 S11 T19 R1S		08510030900600 STANFORD MARVIN A	URNOLD 1971	11/2 LOT 15 BLOCK 3 HOMELL ADD 283.64
	40' N 120' 415 AVE A	DITION 66.46	08510030901100 STANFORD MARVIN A	URNOLD	EAST 1/2 LOT 19 & 8 FT OFF C.L. 248.02 NORTH SIDE OF E 1/2 LOT 20 ST. T. 248.02 DESC IN DEED BOOK 163 PAGE 169
2111	LOTS 11 & 12 & E 1/3 LOT : BLOCK 48 HENRY ADDITION		09620030401400	ดูได้เราที่อาสัง (กา	BLOCK 3 HONELL ADDITION
	A LOT FRONTING 43 FT ON ST	7 22.40	STANLEY MARY AUN	Langer Age	LOT 5 BLOCK 2 HALEY MEST END 144.19 ADDITION LOT HIGH MEST END 144.19
	CHARLES AND BEING PART OF 1 AND 4 BLOCK 62 MADISON ADDITION 43' X 100' X IRRI	LOTS	09619041203400 STANLEY SAMMY L	egynt general J	LOT 6 BLOCK 2 HALEY MEST END 144.19 ADDITION 102 MCKINELY 50 X 140'  LOT 1 BLOCK 1 MESTFIELD PLACE ADDITION 804 FREDOM
69g.	LOT 178 LAKEVIEW ADDITION		Marie Company		
	194.		10533030300100 STANSBERRY JOHNNY	EN PARTY	50' X 120' LOT 21 LN ADDITION NO 2 55.46 LOT 5 THIN LAKES SIND PART
IX	LOT 176 LAKEVIEN ADDITION	NO 4 166.96	08412040300700 STATEN RUBY BUTLE	R AND THE	RISING BUN ADDITION NO 2  LOT 5 THIN LAKES SUDD PART 1 265.46 90 N 130 2009 THIN LAKES SUDD PART 1 265.46 3 40 ACRES OFF SOUTH END LOT 7 22.37 DESC IN DEED BOOK 131 PAGE 468 82 TJP RIE 5
tx	LOT 177 LAKEVIEW ADDITION	NO 4 166.96	09402010000200 STATES JULIOUS	OP & Park	3 40 ACRES OFF SOUTH END LOT 7 4 4 4 4 2 3 7 4 2 3 7 4 4 2 3 7 4 4 2 3 7 4 4 2 3 7 4 4 2 3 7 4 4 2 3 7 4 4 2 3 7 4 4 2 3 7 4 4 2 3 7 4 4 2 3 7 4 4 2 3 7 4 4 2 3 7 4 4 2 3 7 4 4 4 2 3 7 4
	A 0.23 ACRE TRACT OF LAND IN PART OF FORMER R B SCH	LYING 289.67	08411031300200	No. of the	ALL THAT PART STREET BETWEEN CO. AND CO.
- 3.284.	CON THE PERSON NAME OF	LATER CONTROL OF THE STATE OF T	STATES JULIOUS	CAPT COL	ALL THAT PART STREET BETWEEN 249-12 SIDE LOTS 46 & 14 TH OFF MONTH SIDE LOTS 46 & 14 TH OCK 4

A TOP CONTROL TO CONTROL TO THE CONTROL TO THE CONTROL TO THE CONTROL TO THE CONTROL TO THE CONTROL TO THE CONT THE CONTROL TO THE CONTROL T

MIGHT ADDITION

				A	
					75
Public N	otice	7.7			
09420032100200 SUNSURST BANK	LOTS 147 148 & 149 LESS 10 FT OFF MEST BIDE LOT 149 BLOCK 14 TOMO OF 177A BEDMA	193.09	10015012701500 VALENTINE H C ET UK	LOT 9 BLA	19 HC BHANE
08412040800700	135' X 138'		09619030201210 VASSER CLIMF	116 NEST	TRACT OF LAND IN THE
SUTTON JANICE P	LOT 78 THIN LAKES EAST SUB'D PART 2 2907 CADILLAC COVE	276.42	09619030200800	AN TOOCAL	THE SH 1/4 DESC AS
SUTTON SAMPLE JR	BO' OFF SOUTH ENDS LOTS 7-9 BLOCK & AUSTIN & MRIGHT ADDITION	167.08	VASSER CLINTON	LAND IN THE	S 1/2 OF THE E 1/2 14 SIP TIP MIN'S
04629040101800 BUTTON SAMMY	A PARCEL OF LAND CONTAINING 0 69	110.35	MADE LEMIE LEE GRIDGE	A PARCEL O	E 1/4 OF NE 1/4
	ACRE BEING A RECTANGULAR PARCEL OF LAND OFF THE MESTERLY SIDE OF ILL CENTRAL RR DESC IN DEED BOOK 142 PAGE 4PP LESS PART DESC IN B	A About	11709000001800	CADDITION	100
10114040901200 SUTTON VIRGINIA	207 PAGE 404 S29 TZ1 RIN	T Sir 3	10114012105900	ME 1/4 DE9	
13334000001019 BHINNEY JOE ET UN	A 0.42 ACRE TRACT OF LAND LYING IN PART OF FORMER R B SCHLATER	717 210.12	MALKER BILLY GENE CT ALVACE	LOT 8 BLOC	OFF SOUTH SIDE OF 3 MILLIANS ADDITION ACCOUNTS PRACT 1/2 OF 8 1/2 OF 3
	804000, PROPERTY IN SE 1/4 836 TIS RZM 62: X 136: X IRRES		MALKER CHARLENA & CT M	0.5 ACRESH	
10533030406400 TAYLOR ISRIL ET AL	LET 09 RISING SIN ADDITION NO 2 100 BOYD CIRCLE	110.00	12813000000100 A A A A A A A A A A A A A A A	THAT PART OF LAND IN OF ME 1/4	TA 34.0 ACRES TRACT
13336041200510 TAYLOR JAMES ALLEN	7 1/2 OFF THE SOUTH SIDE OF LOT	60.70	08504040100100 - 17 18 18 18 18 18 18 18 18 18 18 18 18 18		HOME ACRES
1170900002900 TAYLOR LEMIE GRIGGS	A LOT IN MM 1/4 OF SE 1/4 LYING MEST OF HIGHMAY & EAST OF DRAINAGE DITCH AS DESC IN DB 167	24.83	08510021900400	1302 POPLA	MONTH END OF 1/2
10015012701700 TAYLOR LOLA	PARTS OF LOTS 5 & 6 DESC IN DB	52.73	MALKER CHARLES A JR	50 X 48	BOLLEVARD
TAYLOR COLA	209 PAGE 127 BLOCK 19 HCSHAME ADDITION 110 MEST TAFT 50' X 62' X IRREG		10218030100120 MALKER DOUG JR ET UK	A TRACT OF	CAND 108 FT X 134 FT OF HMY 82 AND ALEO
08509010809600 THARPE JOHN EARL ET LIX	LOT 9 HALLACE E JOHNSON SUBD	146.04	1 (1) (1) (1) (1) (1) (1) (1) (1) (1) (1	E 1/2 OF UN	THE E 1/2 OF THE 1/4
08412040800100	64' X 140' 516 TAYLOR DRIVE LOT 72 THIN LAKES EAST SURD	287.84	10114020801400 MALKER JAMES SR ET AL	M 1/2 LOT ADDITION 415 ASH ST	BLOCK 5 PEEBLES
THOMAS ALLENE CHILDS	PART 1 2900 MEXENNEDY DRIVE		08504040901900 MALKER MARGIE GLOVER	-1301 MAGNO	TA TRACT OR PARCEL OF
09419041500500 THOMAS FRANK JR 09419041400900	LOT 36 MESTGATE SUBD	100.65	ing of setting and set in the set	SUBDIVISION IN DB 133 ( YAZOO RIVE	ED IN LEGAL TO RIE
THOMAS JESSIE MAR 14821000001200	147- 209	562.42	12321030700400 MALKER PETE ET UIC	LOT 4 BLOCK	Se Town OF SIDDS
THOMAS JOHN ESTATE	-COZETTE T THURMAN- SE 1/4 OF SE 1/4 & £ 1/2 OF SM 1/4 OF SE 1/4 DESC IN DEED BOOK 123 PAGE 306 & DEED BOOK 14	er kan salah salah Baran	08509040900100 MALL ROY LEE 111 ET LIX	LOT 4 BLOCK 708 HEST CL 100' X 200	PEEL ADDITION IN
09420020300800	PAGE 203 LESS PART FOR HOME 821 T17 RZM SHIFTONN		10015012000600 MALTON JEFFERY L		CESS H 1/2 THEREOF
THORAS MARY	LOTS 8 & 9 SLOCK 5 GREER 2ND ADDITION 100 AL THOMAS	66.84	10533030400900	317 REAR NO 50' X 50'	THE ADDITION AS
09620020400300 THOMAS TOM	LOT 4 & M 1/2 LOT 3 BLOCK 6 REER 2ND ADDITION 202 AL THOMAS	135.93	MALTON MILLIAM ET UN 08509042700100 MANSING VICTOR B ET AL	PART OF LOT	TO DESC IN DB 174
09620030900900 THORPSON HUGH R	LOT 14 & 81/2 LOT 13 BLOCK 15 HALEY MEST END ADDITION 220 MORRIS		08308040108600	LOT 56 BRO	MING SHEDIAIRION
09619041300200 THOMPSON I D ET LOL	A PARCEL OF LAND CONTAINING . 1 003 ACRES SITUATED IN SE1/4	84.97	HARD DARLENE	PHASE 1 4313 KING C	DOLE TOUR
08510011500900	SIP TIP RIM	274.69	10015022900100 MARD LILLIE F 09620031605820 MARD SHARREN	20, X 138,	TENT LINES
THORSON CHARLA MOOD	THAT PART OF LOTS 3 & 9 AS DEED IN DEED BOOK 147 PAGE 389 75 FT X 130 FT BLOCK K MILSON - HARRIS ADDITION 612 CROCKETT 75 X 130'  LOT 37 GREEN ACRES BUBDIVISION 500 KINNEY STREET	274.49	MARD SHARREN	N 1/2 OF TH KIMBROUGH A	D HEST OF BLOCK Z
08411041301200	75 X 130	<b>63.70</b>	10015010201700 MARD MILLIE JAMES ET UN	OF S 1/2 D	Mar in to the bo fee
		111.48		120 AVE 6	BLOCK 59 HENRY
	HANSCOE ADDITION 90 X 150 707 MEST JEFFERSON		10015022000500 MARD MILLIE JAMES ET UN 10015023700900 MARD MILLIE JAMES ET UN	ADDITION (	EAST END LOTS 2 & 3
TIPPO DEVELOPMENT INC	BOOK 61 PAGE 591 BLOCK 5 MEST	361.00	HARD HILLIE JAMES ET UN	HENRY ADDI	107 PAGE 145 BLOCK 44
11709000001600 TOLEN ELMORA DAVIE	A LOT IN SH 1/4 OF NE 1/4 LYING HORTH OF PUBLIC ROAD & SOUTH OF HOSQUITO LAKE BEING HEST OF	47.69	10114023000000 MARD MILLIE JAMES ET LD	63' OFF NOR DB 100 PB 4' HADISON JON	DE END LOT 1 DESC IN BLOCK 69 STAND ADDITION
00510020300300	ADDITION SP TIGH RIM	211.76	10015022600200	410 STATE	SOUTH SIDE LOV
TOLLISON FRANCES BROWN	LOT 1 LESS PART DESC IN DEED BOOK 61 PAGE 581 ELOCK 5 WEST KINEROUGH ADDITION  A LOT IN SH 1/4 OF ME 1/4 LINE MONTH OF PHENIC ROAD 8 DOUTH OF MOSEULTO LAKE BEING MEST OF MISMAND ITOM SP TISM RIM  LOT 7 BLOCK 11 SCULEVARD  LOT 7 BLOCK 11 SCULEVARD  219 EAST CLEVELAND	Witness des	Entered to the	BLOCK F DAS 803 PARKHAY	SOVE TO HENRY AND

				<b>用的数据表示</b>	<i>//</i>	301
00300040104100	LOT 41 BROWNING SUBSTIVISION	79.31	MASSTRETON MILDRED G	was and the state of	96 01- A-R TH	w 1/2 m
TOTTEN BARBARA V	4363 KING CIRCLE		MASHINSTON PERCY L ET	UN NE I	3 & 4 AMD 4 F	***
10114040802700 TOMERS TOMELE C	LOT 14 BLOCK & MAGNER SOUTHEAST ADDITION	57.66	MASHINGTON PERCY L ET	TUR NORTH SI	DE LOT TA LESS	S THAT
14102000000000	A PARCEL OF LAND CONTAINING	62.42	100 mg	PART DES	C IN DEED! BOOK LOCK IS MILLEN	HS ADD
TOMSENO ALLIE BELLE	11 0 ACRES BITUATED IN SEC LOT	elle di Saler de Co	10114011300800		OCK 10 LAWAR AL	DOLTION
14003000000000	46 82 T16 R2H	154.09	MASHINGTON TERESA ET	<b>共</b> 工工 有数		٠٠٠ كېلوگا ت
TOWNSEND ROBERT LOVE	ES TIGN RZW LESS 0.9 ACRES ROAD		HATTS EVELYN & PARKE	ADDITION	TAFT SHA	145
16003000001000 TOWNSEND ROBERT LOVE	E 1/2 OF HH1/4 OF SH 1/4 LESS 11 & ACRES LYING NORTH OF	140.33	09419041600200	LOT Z K	AND C STEDIALS	ION
34.6	BECOMM BAYOU DESC IN DB 161 PG 46 BB T14N R2M	4	MEATHERS ANTHONY ET	DI 102 NELS 75 X 12		je in .
16003000001100 TOWNSEND ROBERT LOVE	SE 1/4 & SE 1/4 OF NH 1/4 & HE 1/4 OF SH 1/4 & 3 & ACRES IN	816.20	07619040800300 MEAVER ROBERT (LE)	LOT 4 SL	OCK 2 KINGBOUG	A NEST
	LESS 8 64 ACRES DESC IN DB 70		10015021300000	40 51 05	F EAST CHE LOT	8 11 6
	PG 223 S3 TIGH RZM			400 MEST	BY HENRY STREET	TION
TRUITT RICHARD F ET LE	BZ4 T19 RIE	144.22	10533030301400	Trans & Quinte Cen	4 A A A A	14.
04821000000910	THAT PARY OF LOT 7 LYING SOUTH	(X - 14)	MEDDINGTON ANDREW ET	114 STAN	SING SUM DOIT	To the
TUBBS BUFORD III	AND EAST OF PUBLIC ROAD 821 TZO RIE		104320101002001 NEDDINGTON ANDREW V		RISING SUL ADD	NO L
040Z1000000900 TURNER BILLYE JUNE B	MELY4 OF SKI/4 LESS A PARCEL AND SCHOOL OF LAND FOR HOWEVITE LESS PART	107.26	10015030400300 32 14 MELCH MILTON C RT 18	LOT 10	PAGNE STREETS	50
	DESC IN DE 201 PAGE 434		09619020101100	THAT PAR		
10113030400410	A PARCEL OF LAND LYING IN THE	的多品种类的 有环境系统	- 1234 1 1 1 1 1 1 1 1 1 1 1 1 1 1 1 1 1 1 1	DE LOT 2	COLLEGE PURDI	ISION AS
TURNER JAMES O JR ET UN	A PARCEL OF LAND LYING IN THE E 1/2 OF THE SE 1/4 OF THE LITTERS EN 1/4 NORTH OF ROAD		10015015400300	719. RIV	DB 180 P 1-16	1
08503030700800		44.88	10015015400300 44 65	PART OF	LOTS I REPORT	C, IN DB 6.
TURNER JAMES OLIVER ET U	GOI EAST BARTON	Figure 119		HENRY AC 322,324	219 BL 22 1	
OB308040100100 TURNER LOUIS ET UK	LOT & BROWNING SUBDIVISION PHASE 1 94'SK 145 4'SK IRR	8.40		99. X 80	326 & 3.5 JOHN	
08308040100200	LOT 2 BROWNING SUBSTITISTION	292.67	10015024000800 MEST TALMADGE ET UN	HEMRY AD 902 PARK	OCK H OA GROVE	
TURNER MINNIE	PHASE 1	176.01	10632000002800	4 84955	75 (A) (A)	CTIONAL
TYBON JOHNSTE MAE	LOT 11 BARRENTINE & MCCAIN ADDITION 401 & 403 BARRENTINE	170.01	MESTERN INC	11.111 4 532 719	ST OF HAT BEING	1 TRACT I
008001050100 BAN BIMMHOL MORYT	LOT 12 BANGENTINE & HCCAIN ADDITION	147.60	08303040104200	LOT 4Z	BROWNING SUBDIT	
	405 & 407 BARRENTINE		HHITE CURTIS ET UX	PHASE 1		S ADDITION
TYSON JOHNNIE MAE	LOT 13 BARRENTINE & MCCAIN ADDITION 409 & 411 BARRENTINE	196.08	MHITE EDISON ET UX 08510041101600	209 FIRS	B	. 1
10114020101100	LOT 15 BARRENTING & HCCAIN	154.08	MHITE JOANN ET AL	150 FT N PART OF DOUGLAS	LOTS 5 🏙 89 BLC	
TYBON JOHNNIE MAE	ADDITION 417 BARRENTINE	- 1. g. 15 - 14	09620031202800	507 CHUR	150	ी हैं। EST DO
10114020101200 TYBON JOHNNIE MAE	LOT 16 BARRENTINE & MCCAIN ADDITION	156.09	MHITEHEAD EDMARD	212 LING	OLN BUT	12.25
10114020101300	421 & 423 BARRENTINE	156.08	HHITEHEAD SHARON D		BROWNING SUBD	IVIBION >
TYSON JOHNNIE MAR	ADDITION 425 & 427 BARRENTINE	10.00 (1.00	08411040201310		ESS 107 (OFF N	1.00
10114021301400 TYSON JOHNNIE MAE	LOT 1 LESS 112' OFF MORTH END BLOCK 61 MADISON JONES ADDITION	170.33	HIER JAMES G ET UX	GREMADA 108 X 10		L.
H. //	804 8 506 1/2 AVE L	e ek	06003000000600	NE 1/4 (	FSEL/ESS T	20 RIE
TYSON JOHNSTE MAR	THAT PART OF LOT 4 DESC IN DEED BOOK 170 PARE 198 MAYFIELD	412.86	HIER ROBERT ET UX	L07 5 &		MILLIANS
10114021500900	LOT 10 BLOCK 61 MADISON	. 358.24	MIGGINS BERNARD DEMA	YME ADDITION	ROLLTON AVE	. 4 W
TYECH JOHNSE R	JONES ADD 101 REAR & G17 AVE J: 102 & 108 REAR AVE I		08412030800900 . NIGGINS GRANVILLE EA	PL 19 50' = 15	REEN ACRES CUIT	D1V1510H
13730000001000	THAT PART OF UNIT 8 PHILLIPSTON PLANTATION LYING SOUTH OF	23.04		LOT 15 E	LOCK 34 MADISO	N 10NES
U S A (FINA)	ALLIGATOR BAYOU AND MEST OF		MICCRITE MOSERY ET U	112 NOR9	IAN S	
19730000001020	PARCEL DESC DS 250 PG 307, S30 TIS RIE.	Section 1	09620031603600	N 1/2 OF	LOTS 1 PE AND	D 25 FOOT
U S A (FIGA)	PAYOL AND EAST OF PARCEL NESS	6,91	G0411030400300 MILLMITE MARRY ET LI  O9420031403600 MILLIAMS B088Y J & R  100180231200000 MILLIAMS CURTIS  10018023400200 MILLIAMS CURTIS & ET	BLOCK 7	KINSROUSH NEST	OF DSRR
	DB 250 PG 307 S30 Y10 RIE 100'S X 180'S X 18REG	494.61	10015021200800	50 FT C	FF EAST DED LO	TS 11 8 14
14Z04GGGGGGGGGGG USBERY COMALD ET UK	ONE ACRE DESC IN DB 214 PG 61 817 IN UNIT 37 PHILLIPSON PTH	494.61	WILLIAMS CLAVIS	508 MES1	HENRY	18
* *	84 TIT RIN		10015023400200	LOT 3 &	PART OF LOT 2	BLOCK 63
OBSORO40200100 LITROSKA NICHARL R	LOT 1 BLOCK 18 PRAISER COMMERCIAL ADDITION 100' X 200'	171.17	10015023400200 MILLIAMS CURTIS 6 ET 10015014600300 MILLIAMS EVELYN 09620021700800	905 DENE	PART OF LOT 2 1	
09420010900200		480.04	10015014600300			
THE TAT	LOTS 3 AND 4 BLOCK 99 HALEY ADDITION 319 NAMEDLER LOT 10 BLOCK 19 NC CHANG ADDITION 110 NEST YAPY CHECKELLY  A Server	07620021700800 MILLIAMS JAMIE ET UX	LOTE 23	AND 24 CCK 4	GREER	
VALENTINE N C ET UN	ADDITION	62.07	10010071201000	705 H085	ON STREET	15
and the same of the same of the same	COMPANIES OF THE PROPERTY OF THE PARTY OF TH	di tanan da da da da da da da da da da da da da	Commission of the second	A Property of		OF W 1/2
<del>georgia</del> i teologia T						400 <b>4</b> 20 100 <b>4</b> 200
				201	T. 1885	

100   Table   100   Table   100			Commonwealth, Greenwood	i, Miss., Friday, August 12, 1994—Po	3ge 19
A					
A 1-11 of Test or Labor in Test or Labor	ADDITI		がかればしなった 後としょう いかし 単位とがし、		
			HILLIAMS JESSIE L ET AL	8 1/2 LOT 9 BLOCK 5 JOHNSON SURVEY ADDITION 214 REAR YOUNG	58.70
## A PARCEL   Labor Don't del 7-0   7-0	AN IRR	COLUMN SHAPED TRACT OF 43.4 4 THE S 1/2 OF THE E 1/2: SN 8/4 S19 TIP RIM	06510043301110	SOUTH 69' LOT 6 BLOCK 6	114.10
## 7 LES OF SULTING AND STREET OF 1.178   17.786			MILLIANS JOHN HENRY ET LOS	LOT 6 BLOCK 11 VILLAGE OF THE WORKS	
Cor = A   18   Form STATE OF   1.1.	ADDITI	M \$100 X 100 B 1/4 OF	HILLIAMS LOUISE HARRIS	LOT 66 GREEN ACRES SUBDIVISION	110.24
THAT PART \$0. A. O. CHE TRACT   STATE   LOT 9	10 OFF SOUTH SIDE OF	HILLIAMS HARY LOUISE	A 0.23 ACRE TRACT OF LAND IN THE STATE OF SELVE SELVE BEING A PART OF FORMER CONTROL OF SELVE SE	41.28	
THAT PART IT B. S. C. ADMITTERS 1998 OF CONCENTION OF THE TAIL STATE OF THE TAIL STA	THAT P	RT PA 34.0 CARE TRACT	13336000001020 ( 742. X2.) 2410 2	A PARCEL OF LAND CONTAINING 0 24	
ADDITION   ADDITION	1		09420031101800 RE	The second secon	50.25
100 PRILATE   100 PRILATE		The state of the s	MILLIAMS MELVIN L ET LETANTE	ADDITION SALE TO A LOCAL CONTROL OF	26,26
201 1/2 FAR AFFERDOR   CONTROL OF FEB. 12 FF   CONTROL	47.17		MILLIAMS ROSIE H ET AL	LOT 15 BLOCK 2	NAME OF THE OWNER, OF THE OWNER, OF THE OWNER, OF THE OWNER, OWNER, OWNER, OWNER, OWNER, OWNER, OWNER, OWNER,
LOTTED SOUTH OF NAT 22 AND ALSO, CONTROL IN SPECIAL OF THE CONTROL OF THE CONTROL OF THE SELFA O	50 X 46 211 1/2	FAST JEFFERSON	09619040701800	LOT 24 BLOCK 2	
## # 1/2 LOT ## BOOL 0 PERBLER  ## 1/2 LOT ##	LOCATED	CUTH OF HAY 82 AND ALSO, IN SHE E 1/2 OF THE	08509011604500	LOT 24 GREENHOOD HOMES ADDITION	284.98
120   MARGES   120   MARGES   120   MARGES   120   MARGES   MARG	To a Marine		MILSON A J	THE SE 1/4 LYING HEST OF PINE	
SURDIVISION   12   15   15   15   15   15   15   15	Sela		08503032100800	ADDITION	240.35
LOT 4 BLOCK 28 TOM OF SIDOM 302.85 MILSON CLORA MARIE SAITH END ADDITION 13 HIVEFELL  LOT 4 BLOCK 7 SIDOM 12 TOM OF MILSON JAME!  LOT 4 BLOCK 7 SIDOM 12 TOM OF MILSON JAME!  LOT 8 SAISS N 1/2 THEREOFY 41 S.3.39 MODIFICATION JAME!  LOT 8 SAISS N 1/2 THEREOFY 41 S.3.39 MODIFICATION JAME!  LOT 9 SAISS N 1/2 THEREOFY 41 S.3.39 MODIFICATION JAME!  LOT 90 N SIDOM MILSON JAME!  LOT 90 N SO MILSON JAME!  LOT 90 N SIDOM JAME!  LOT 90 N SIDOM MILSON JAME!  LOT 90 N SIDOM JAME!  LOT 90	IN DB 1	SIGELOT II SA TIP RIE 33 FR 36° IRR TRACTS N OF	MILSON ANNE MAE	213 VARDAMAN	
100 ' X 200    LOTE 8 & PÉRSS N 1/2 THEREOF   83.39   10018022800500   LOTE 1 & 4 & 18 FT OFF NORTH   233.73   BLOCK 8 A PÉRS N 1/2 THEREOF   10   10   10   10   10   10   BD ' X 50 ' 48   10   10   10   10   10   BD ' X 50 ' 48   10   10   10   10   BD ' X 50 ' 48   10   10   10   10   BD ' X 50 ' 48   10   10   10   10   BD ' X 50 ' 48   10   10   10   10   BD ' X 50 ' 48   10   10   10   10   BD ' X 50 ' 48   10   10   10   10   BD ' X 50 ' 48   10   10   10   10   BD ' X 50 ' 48   10   10   10   10   BD ' X 50 ' 48   10   10   10   10   BD ' X 50 ' 48   10   10   10   10   BD ' X 50 ' 48   10   10   10   10   BD ' X 50 ' 48   10   10   10   10   BD ' X 50 ' 48   10   10   10   10   BD ' X 50 ' 48   10   10   10   10   BD ' X 50 ' 48   10   10   10   10   BD ' X 50 ' 48   10   10   10   BD ' X 50 ' 48   10   10   10   BD ' X 50 ' 48   10   10   10   BD ' X 50 ' 48   10   10   10   BD ' X 50 ' 48   10   10   10   BD ' X 50 ' 48   10   10   10   BD ' X 50 ' 48   10   10   10   BD ' X 50 ' 48   10   10   10   BD ' X 50 ' 48   10   10   10   BD ' X 50 ' 48   10   10   10   BD ' X 50 ' 48   10   10   10   BD ' X 50 ' 48   10   10   10   BD ' X 50 ' 48   10   10   10   BD ' X 50 ' 48   10   10   10   BD ' X 50 ' 48   10   10   10   BD ' X 50 ' 48   10   10   10   BD ' X 50 ' 48   10   10   10   10   BD ' X 50 ' 48   10   10   10   10   BD ' X 50 ' 50 ' 50   10   10   10   10   BD ' X 50 ' 50 ' 50   10   10   10   10   BD ' X 50 ' 50 ' 50   10   10   10   10   10   BD ' X 50 ' 50 ' 50   10   10   10   10   10   10   10	CAN WARREN	and the second s	MILSON CLORA MARIE SMITH	END ADDITION 113 HITCHELL	
### ST PEAR NO.   SO N SO   SO N SO   SO N SO N SO N SO	100 X	2000 N 1/2 THEREOF 1 15 4 5 83.3	HILSON JANET	LOTS 1 & 4 & 18 FT OFF NORTH	44.4
PART OF LOTS DECK IN DS 174   378.48   978.48   978.48   978.42   115.03   115.03   170	317 REA 50' X 5	A Control of Augustian Control of	the transfer of the state of th	HENRY ADDITION 800 & 800 REAR DEMEY STREET	4 · · · · · · · · · · · · · · · · · · ·
LOT 56 BROWING SUDDIVISION 796.48 1013040200800 LOT 12 MLELACK ADDITION NO Z 47.17  PHASE 1 1 1 1 1 1 1 1 1 1 1 1 1 1 1 1 1 1 1	7 114 RUC	CER CIRCLE	MILSON LINDA	ADDITION 50 X 94	
LOT 2 BLOCK 22 HENRY ADDITION 161.16 OPEZOO1200200 HILDON VINGIE G ESTATE SIDE LOT 6 BLOCK 26 HALEY SOLVEN THE STORE STREET SIDE LOT 6 BLOCK 26 HALEY SOLVEN THE STORE STREET SIDE LOT 6 BLOCK 26 HALEY SOLVEN THE SOLVE THE SOLVEN THE SOLVE THE SOLVE THE SOLVE THE SOLVE THE SOLVE THE SOLVE THE SOLVE THE SOLVE THE SOLVE THE SOLVE THE SOLVE THE SOLVE THE SOLVE THE SOLVE THE SOLVE THE SOLVE THE SOLVE THE SOLVE	Manage .		MILSON MINS B 11 8 10113040200800	LOT 12 BLUELAKE ADDITION NO 2	47.17
60 X 138 2 ADDITION A TRACT OF LAND LYIMD IN THE 122.07 122.07 72 X 108 72	LOT 2	BLOCK 62 HENRY ADDITION 161.14	6 09420011200200	LOTS 3 & 6 LESS 20 FT OFF SOUTH	361.05
2	80. X I	🏴 🎆 W		ADDITION 308 SCH.EY 72' X 168'	4.4
LOTS 12 & BLOCK 59 HENRY 207-49 10015014001000 LOTS 13 & 14 BLOCK 42 109-27 712 HENDERSDILSTREET NILSON MILLIE ET UN HENDERSDILSTREET SIED LOTS 2 & 3 212.00 10123010301300 CLOTS 13 & 125 BLOCK 44 109-27 NILSON MILLIE ET UN HENRY ADDITION 125 B 125 BLOCK 44 10123010301300 CLOTS 125 BLOCK 44 10123010301300 CLOTS 125 BLOCK 44 10123010301300 CLOTS 125 BLOCK 44 10123010301300 CLOTS 125 BLOCK 45 10123010301300 CLOTS 125 BLOCK 45 10123010301300 CLOTS 125 BLOCK 45 10123010301300 CLOTS 125 BLOCK 45 10123010301300 CLOTS 125 BLOCK 45 10123010301300 CLOTS 125 BLOCK 45 10123010301300 CLOTS 125 BLOCK 45 10123010301300 CLOTS 125 BLOCK 45 1012301301300 CLOTS 125 BLOCK 42 109-27 CLOTS 125 BLOCK 42 109-	77' X 1'	T P SLOCI. 20 HENRY 76.4		LESS THAT PART DESC IN DB 141	77244
A TRACT OFF EAST END LOTS 2 & 3 212.00  DESC IN DB 107 PAGE 145 BLOCK 66 10123010301300 LOT 5 SLRNY ACRES SUBDIVISION 296.30  HERRY ADDITION  409 PALACE 182  08401010600400 PART OF LOT 4 FREDERICK SUBD. 128.64		Daniel Commence	15年・子が実験は行うしている。	ADDITION 110 EAST TAPT	
08401010600600 PART OF LOT 4 PREDERICK SURD 129.64	ADDITION 712 HEN	ERSON STREET  OFF. EAST END LOTS 2 & 3	10015014001000 MILSON MILLIE ET UK	MC SHANE ADD TION 125 & 125 R AR MEST PERCY	109.27
DO TOP FILED LOT I DESC IN TT.II MINISTED VARRELL N  DO TOP FILED BLOCK SPLINE THE PROPERTY OF	SUP PAC		08401010600600	The second second second second	
40 2/9 FT GENOUTH SIDE LOT A 44.89 4 89 4 89 4 89 4 89 4 89 4 89 4 8	DB 100 I MADISON 410 STA	S ION BLOCK SO JOHN THE STATE OF THE STATE O	MINSTEAD VARNELL M	E Charles San Aller	Harton Commen
	40 2/3 1 3 & 18 1 BLOCK F BO3 PAR	T OF BOUTH SIDE LOT S T OF HORTH SIDE LOT 6 OANDEROVE TO HENRY ADD	illunitiskog kalita	1/16 INT IN MATER MELL DESC AS 1/16 INT IN MATER MELL DESC AS 55 1/16 INT IN MATER MELL DESC AS 56 1/16 INT IN MATER MELL DESC AS 57 1/16 INT	The state of the s

	A STATE OF THE STATE OF		THE END'S CYING HORTH OF PAVED	202
A ALE ACRE SUPPLYED IN M 1/2 OF 4	espensionerane and exist.	NOS DON TAYLOR	70. X 12617	$\infty$
NE 1/4 BZ TZON RIS	Carry or The State of	0510011400900	180 FT MS W 100 FT ELM IN LOT 10.00 CO. GS.	
NORTH SIDE LOT B & 4 PT OFF	130.89		105 K 150 K IRREG	
PART DESC IN DEED BOOK 139		3730000001010	AN IRREGULAR SHAPED PARCEL OF 11.24	
FLOTE 2: 3 & A MB 4 FT GFF. MORTH SIDE LOT 0 & A FT GFF. MORTH SIDE LOT 0 & LESS THAT PART GESC IN DEED BOOK 139 PO 199 SLOCK 11 MULLIAMS ABD 200 & 200 1/2 FIRST AVE MORTH	<b>翻译化《注:</b>	COORDON MENDELL	AN INFEGULAR SHAPED PARCEL OF 11.24 LAND IN SECONDER OF UNIT 5 LYING SOUTH OF DAYOU.	
LOT I BLOCK TO LAWAR ADDITION	87.42		PHILLIPSTON PLANTATION	
LOT 4 SLOCK 20 OF SIME	9694 (1969) graph (1969)	12721000000710	TRACT OF LAND IN N 1/2 LNIT 65 (1) 216.99	
ANDITION TARY			S31 TIEN RIE LESS ROAD O 2 ACRE	,
L'EST S K AND C STEDIAISION		10015013400500 400DS BERNIESTINE 8	04-03-79 0206-0429 . 62.24 LOT 7 BLOCK 27 NCSHANE ADUITION	
102 METZON 10			113 M TAFT ST GREENWOOD MS	
LOT 4 BLOCK 2 1:118BOUGH NEST	55.25	10015022400100	40' OFF NORTH END LOT 1 DEEC IN 18 82.52	
M 105 HITOELL		HOODS DAVID H ET UX	DO 160 PG 341 PLOCK D BAFFES & PHILLIPS TO THE HENRY ADDITION	
12 48 FT OFF EAST COD LOTS 11 &	<b>167.93</b> Canta (1837) - 1 (1847) (1877)	08411041801810	Tonger has a sum more on wants of the state of the	
25 48' X 90'	2755 100	mone a c . i with the latter to	LYING TAFT EAST OF PADISON AVE 5 FRONTING ON CLG RR RREGULARS (**) TRACT SOUTH OF VAZOO RIVER (**) SI1 TIP RIE GOXPPAIRREG	** 2.0
LOT B RISING SAM ADDITION 62	09.48 M		TRACT SOUTH OF VAZOO RIVER	
LOT B RISING SIM DDITTON ST ATTE	Marie Commence of the Salar State  وولها تامله فأفها فأخترها أسار بأنجال وألبال والمرادات			
LOT DEA RISING SIN ADD NO 1	105.37	HOODS J C	A STRIP OF MILE IN EX CONSENT DESCRIPTION DESCRIPTION DE LA CONSENTATION DE LA CONSENTATI	edition .
LOT 10 BLOCK BASCHEESS	159.05	THE RESERVE OF THE PARTY OF	RIVER	وعيسة أغرب
HEIGHTS TO THE HEIGHT ADDITION	The state of the s	08509040500500 MODOS SUE H ET AL	HOMELL MIGHLAND ADDITION	
THAT PART OF LOTE !	activities of the best	Company of the second s	76 W 160	e de la composition de la composition de la composition de la composition de la composition de la composition
DESC IN DB 180 PMS 143 B19-		10015011800800 MOODY GARY J	LOT 10 BLOCK 4 HC SHAME ADDITION 414.02	Econolis
PART OF LOTS 1 AT DESC IN DE CE	421.04		COT & GOO 1/2 AVE E, GOO & GOOT	
DE BE PO 219 BLOCK 1		10018012500100	COLD 1 B E SCOOL TO ME CHANGE MANAGEMENT TACKET	3,77
322,324,326 & 9.37 (O.0304)		Section States	ADO:17104 800 x 100' 800 x 100'	
LOT 10 BLOCK SANDERSS  LOT 10 BLOCK SANDERSS  MIDNES TO THE HOST ROSTICE  THAT PART OF LOTE \$ 8  10 OWER COLLEGE SERDIVISION OF LOT 2 OWER SEPTIVISION OF LOT 2 OWER SEPTIVISION AS DESC IN DO 100 PAGE 145 B19  TIPS RISH:  WART OF LOTE 1 BL DESC IN DO GE PO 119 LESS THAT LANT DESC IN COMMENT ADDITION SERVEY ADDITION SE	132.15	10015013500410	A 35 FT X 82 FT TRACT OF LAND172.08 OFF THE MORTHEAST SIDE OF LOTS	
HENRY ADDITION PARTY		HOODY GARY J	10 G 11 BLOCK 26 NCSHAME ADD	
A PARCEL OF LAND IN SECTIONAL LOT & EAST OF HE DEING TRACT I	1.759.34	10015013500800	35' X 82' LOTS 11 & 12 ELOCK 35 & 2 FT OFF 324.45	
LOT 6 EAST OF HE BEING TRACT 1 11-111 ATV DESC 20 DB 239 PG212 232 T19 R1E		MOODY GARY J	SOUTH END LOTS 11 & 12 BLOCK 26.	
LOT 42 BROWNINGBURDIVISION	292.57		909 AVE F. 101 & 103 EAST PERCY	
PHASE 1		10015014000100 '	LOTS 1 & 2 DESC IN DB 153 PG 338 199.31 BLOCK 42 MCSHAME ADDITION	,
LOT TO BLOCK & BLIAMS ANDITION	146.92	y - 100 × • • • • • • • • • • • • • • • • • •	20, K 100,	
160 FY NSS II TO FEEM BEING	92.59	10015014500200 MOODY GARY J	H 1/2 LOT 2 BLOCK 43 HENRY 113.76	
160 FT NSS N 50 FT EM BEING PART OF LOTS N 449 BLOCK 10 DOUGLAS ADDITION	*		ADDITION 25 X 150 121 & 121 REAR PALACE ETREET	
LOT 13 BLOCK & BLEV MEST END	167.77	10015014500300	E 1/2 LOT 2 BLOCK 43 NEWRY 2 112.72	
212 LINCOLN		MOODY BARY J	ADDITION 25' N 150' T	
PMASE 1	292.67	10015040201900	119 & 119 REAR PALACE STREET 5 1/2 LOTS 1-3 BLOCK 16 221.47	
107 70 1555 107 DEST MONTH FMD	358.00	MOODY GARY J	MHITTINGTON ADDITION	
GRENADA BLVD ADMITION			100-100 1/2:102 \$ 102 1/2 MCGENEE STREET	
100 × 100	43.23	10114022500900	LOTS 7 B TO SLOCK 44 MADISON ST. S4	
1/4 OF SE 1/4 65 TZO RIE		HOODY GARY JOE	JONES AUDITION LOO'N 1500 TOT AVE LAPT. ALCIDIE:P & G	
ADDITION	609.41	10015015200500	LOT 10 & 12 FT OFF EAST END LOT 135.21	
2002 CARROLLTON AVE	• • • •	HOODY MELVIS C ET LIN	7 BLOCK 3 HENRY ADDITION	
LOT 82 GREEN ACKS SUBDIVISION		MOODY MELVIS C ET LOS	LOT 11 BLOCK 3 HENRY ADDITION 620.90	
LOT 15 BLOCK SAMADISON JONES		10015024200300	LOT 12 & 10' OFF SOUTH SIDE LOT . 49.86	
112 MORNAN (12):		MRIGHT LEVON	9 BLOCK 1 OAK GROVE TO HENRY ADDITION	
N L/2 OF LOTS 1942 AND 25 FOOT	229.24	10425000000500	A PARCEL OF LAND DESC IN DB 222 155.47	
STRIP OFF THE EAST SIDE OF LOT 3 BLOCK T KINGROUSH MEST OF DERR 400 KINGROUGH TO		MRIGHT ROGER LOUIS ET UX	PAGE 795 825 Y19 RIE	
SO FT OFF EAST DO LOTS 13 & 14 BLOCK GO HENRY ADDITION SOO MEST HENRY SO' M 90'	208.33	10114023300300 MRIGHT VESTER ET LIX	LOT 4 LESS STATE HIGHAY BLOCK 59-49 72 MADISON JONES ADDITION 139-0203	
BLOCK 68 HENRY ADDITION		09420031101000	706 STATE 135-0209	
80. × 90.		09620031101000 VOUNG ANNIE 0	LOTS 11 & 12 BLOCK 19 HALEY 107.49 MEST END ADDITION	
HONRY ADDITION P	197.41		September 1996, The William Control of the Control	
BO HEST HENRY AS A STATE OF THE	55.69	We have made every effort to	double check this tax list. If your name appears in error,	
630 MALTHALL	2.5	we apologize and ask that you This the 12th day of August, 19	894. propagation /45	
LOTE 23 AND 24 LOCK 4 GREER	169.01		Sara Kenwright Tax Assessor and Collector	
ADDITION 705 NOBSON STREET	5 1 3 1 1 1 1 1 1 1 1 1 1 1 1 1 1 1 1 1		Tax Assessor and Collector Leftere County, Massissippi August 12 & 19, 1984	
A Court of the Cou	***************************************	Carlotte and the second of the second of the second of the second of the second of the second of the second of	August 12 & 19, 1984	
The state of the s	(March 1) 100	Assistance and a second second second second second second second second second second second second second se	the constitution of the same of the same of the	
	ingga	Ha Francis .	The state of the s	
		ا الراد الراد الراضانة السالم المتواطول بادا الرود الراد	and the second s	
and the second s	. 14,146.47	es es a regerça a relativa, para la se		

- Order that warrant issue to MS Delta Community College in the amount of \$7,170.27 representing maintenance advalorem collections and payable from General Account (MDCC Maintenance)
- 5838 Order that warrant issue to MS Delta Community College in the amount of \$3585.13 representing building advalorem collections and payable from General Account (MDCC Building)
- 5839 Order that warrant issue to MS State University in the amount of \$3,298.32 representing advalorem collections and payable from General Account (Agriculture Research)
- 5840 Order that warrant issue to MS Firefighters' Burn Center in the amount of \$896.29 representing advalorem collections and payable from General Account (Burn Center)
- Order that warrant issue to Public Employees' Retirement System of Mississippi in the amount of \$2.59 representing interest due for delinquent report and payable from General Account (General County Administration)
- Order that warrant issue to Leflore County Schools in the amount of \$270.00 representing amount required to be placed in the Minimum Program Funds for the year beginning July 1, 1994 from the severance tax refunds in accordance with provisions of MS Code Ann., Sections 37-19-37 and 37-19-39 and payable from General Account (General County)

5843 ORDER RECEIVING STATEMENT FROM SUNBURST BANK, GREENWOOD FOR THE MONTH OF JULY 1994

August 19, 1994

Leflore County Chancery Clerk P.O. Drawer 1468 Greenwood, MS 38930

We hand you herewith your July, 1994 bank statements of Leflore County, MS funds on deposit with our bank as follows:

AND ASSESSED AND ASSESSED ASSESSED.

ACCOUNT	BALANCE
Chancery Clerk Clearing Acct.	\$ 883.50
Leflore Co. Drainage Imp.	\$ 3,283.71
Chancery Court Assess.	\$ N/A
Leflore Co. State Aid Road Bond	\$ 1,073.75
Leflore Co. Cir. Clk. Jurors Act.	\$ 5,811.20
Leflore Co. Public Imp.	\$ 883.76
Leflore Co. Urgent Needs	\$ 00.00
Leflore Co. General OB Nursing Home	\$ 5,369.50
TOTAL	\$17.305.42

BY: Beth Thomas, Secretary

Received of Sunburst Bank, Greenwood detailed statements above for the month of July, 1994 and we hereby certify that we have examined said statements and found them to be true and correct.

This 3 day of August, 1994
WILLIS B. BRUMFIELD, Chancery Clerk
LEFLORE, COUNTY, MISSISSIPFI
Leflore County Board of Supervisors

.

30La

#### SPECIAL ORDERS

### AUGUST 24, 1994 CDBG GRANT PF-01

5844159 Order that warrant issue to Willis Engineering, Inc. and Grenada Bank at Grenada in accordance with CDBG Project # 2-1139-037-PF-01 conditions in the amount of \$ 8,363.25 and payable from Leflore County Drainage Improvements Account.

160 Order that warrant issue to ADS in accordance with CDBG Project # 2-1139-037-PF-01 conditions in the amount of \$ 14,956.70 and payable from Leflore County Drainage Improvements Account.

161 Order that warrant issue to Clark Fence company in accordance with CDBG Project # 2-1139-037-PF-01 conditions in the amount of \$2,983.05 and payable from Leflore County Drainage Improvements Account.

order that warrant issue to J.J. Ferguson in accordance with CDBG Project #2-1139-037-PF-01 conditions in the amount of \$ 500.45 and payable from Leflore County Drainage Improvements Account.

Order that warrant issue to North central Planning & Development District in accordance with CDBG Project # 2-1139-037-PF-01 conditions in the amount of \$1,954.82 and payable from Leflore County Drainage Improvements Account.

Order that warrant issue to Leflore County General Account-Road in accordance with CDBG Project #2-1139-037-)F-01 conditions in the amount of \$ 40,189.96 and payable from Leflore County Drainage Improvements Account.

Order that warrant issue to Leflore County General Account- Maint. in accordance with CDBG Project # 2-1139-037-PF-01 conditions in the amount of \$ 1,110.83 and payable from Leflore County Drainage Improvements Account.

خارية

307

- Order that warrant issue to Mort Jordan in the amount of \$675.79 representing overibd on tax sale redemptions for July 1994 and payable from General Account (General County)
- Order that warrant issue to Leflore County Drainage Improvements Account in the amount of \$25,797.27 representing county's 44% share of Request No. 14 on CDBG Project #2-1139-037-PF-01 and payable from General Account (Road Fund)
- Order that warrant issue to Leflore County Drainage Improvements Account in the amount of \$488.77 representing county's 44% share of Request No. 14 on CDBG Project #2-1139-037-PF-01 and payable from General Account (General County)
- Order that warrant issue to James M. Hooper, Jr. in the amount of \$794.10 representing reimbursement for expenses incurred while attending NACO Conference in Las Vegas, NV and payable from General Account (General County Administration)
- Order that warrant issue to L. C. Andrews in the amount of \$1460.00 representing payment for service of process for Justice Court for August 1994 and payable from General Account (Constable Clearing)
- Order that warrant issue to Horace Nash in the amount of \$1,350.00 representing payment for service of process for Justice Court for the month of August 1994 and payable from General Account (Constable Clearing)
- 5857 Order that warrant issue to Norman Smith in the amount of \$1550.00 representing payment for service of process for Justice Court for August 1994 and payable from General Account (Constable Clearing)

### PAYROLL MANUAL CHECKS

### August 1994

### DEPOSIT GUARANTY NATIONAL BANK

Warrant #2120 Order that warrant issue to Deposit Guaranty National Bank in the amount of \$57898.88 representing employee withholdings for Federal Tax Deposit at this August Term of the Board of Supervisors and payable from Payroll Clearing Account.

### BLUE CROSS GROUP INSURANCE

Warrant #2121 Order that warrant issue to Blue Cross Insurance in the amount of \$29225.78 representing amounts appropriated on and withheld from employees at this August Term of the Board of Supervisors and payable from Payroll Clearing Account.

### STATE TAX COMMISSION

Warrant #2122 Order that warrant issue to the State Tax Commission in the amount of \$3724.14 representing amount withheld from employees at this August Term of the Board of Supervisors and payable from Payroll Clearing Account:

### DEFERRED COMPENSATION PLAN c/o PERS

Warrant #2123 Order that warrant issue to the Government Employees' Deferred Compensation Plan of MS in the amount of \$1266.69 representing amount withheld from employees at this August Term of the Board of Supervisors and payable from Payroll Clearing Account.

### BANK OF COMMERCE

Warrant #2124 Order that warrant issue to the Bank of Commerce in the amount of \$72.98 representing amount withheld from an employee for a note payment re:
State Tax Commission at this August Term of the Board of Supervisors and payable from Payroll Clearing Account.

### THE VALLEY BANK

Warrant #2125 Order that warrant issue to The Valley Bank in the amount of \$1000.00 representing amount withheld from R. Moore for assignment of wages at this August Term of the Board of Supervisors and payable from Payroll Clearing Account.

### MS DHS FEDERAL CREDIT UNION

Warrant #2126 Order that warrant issue to MS DHS Federal Credit Union in the amount of \$86.18 representing amount withheld from employees at this August Term of the Board of Supervisors and payable from Payroll Clearing Account.

### TUNICA COUNTY DHS--CHILD SUPPORT

Warrant #2127 Order that warrant issue to Tunica County DHS-Child Support in the amount of \$160.00 representing amount withheld from employees at this August Term of the Board of Supervisors and payable from Payroll Clearing Account.

### LEFLORE COUNTY DHS--CHILD SUPPORT

Warrant #2128 Order that warrant issue to Leflore County DHS--Child Support in the amount of \$1991.00 representing amount withheld from employees at this August Term of the Board of Supervisors and payable from Payroll Clearing Account.

### MARION TAYLOR

Warrant #2129 Order that warrant issue to Marion Taylor in the amount of \$165.00 representing amount withheld from a county employee for child support at this August Term of the Board of Supervisors and payable from Payroll Clearing Account.

### JACKSON AREA FEDERAL CREDIT UNION

Warrant #2130 Order that warrant issue to Jackson Area Federal Credit Union in the amount of \$395.00 representing amount withheld from employees at this August Term of the Board of Supervisors and payable from Payroll Clearing Account.

### August 1994

and in a second substitution of the selection of

### Page 2

### UNIFORM IMAGE

5869 Warrant #2131 Order that warrant issue to Uniform Image in the amount of \$398.00 representing amount withheld from employees at this August Term of the Board of Supervisors and payable from Payroll Clearing Account.

### **EVLICO**

5870 Warrant #2132 Order that warrant issue to EVLICO in the amount of \$136.30 representing amount withheld from employees at this August Term of the Board of Supervisors and payable from Payroll Clearing Account.

### AMERICAN PUBLIC INSURANCE

587 | Warrant #2133 Order that warrant issue to American Public Insurance in the amount of \$141.45 representing amount withheld from employees at this August Term of the Board of Supervisors and payable from Payroll Clearing Account.

5872 Warrant #2134 Order that warrant issue to Security Life Insurance in the amount of \$25.43 representing amount withheld from employees at this August Term of the Board of Supervisors and payable from Payroll Clearing Account.

### LAMAR LIFE INSURANCE

5873 Warrant #2135 Order that warrant issue to Lamar Life Insurance in the amount of \$222.51 representing amount withheld from employees at this August Term of the Board of Supervisors and payable from Payroll Clearing Account.

### METROPOLITAN LIFE INSURANCE

5874 Warrant #2136 Order that warrant issue to Metropolitan Insurance in the amount of \$80.75 representing amount withheld from employees at this August Term of the Board of Supervisors and payable from Payroll Clearing Account.

### TREY EVANS, CIRCUIT CLERK

Warrant #2137 Order that warrant issue to Trey Evans, Circuit Clerk, in the amount of \$235.31 representing amount withheld from an employee for garnishment \$414.967 at this August Term of the Board of Supervisors and payable from Pay-5875 Warrant #2137 roll Clearing Account.

### COMMONWEALTH NATIONAL INSURANCE

Warrant #2138 Order that warrant issue to Commonwealth National Insurance in the amount of \$237.05 representing amount withheld from employees at this August 5876 Warrant #2138 Term of the Board of Supervisors and payable from Payroll Clearing Account.

### NEW YORK LIFE INSURANCE

5877 Warrant #2139 Order that warrant issue to New York Life Insurance in the amount of \$116.00 representing amount withheld from employees at this August Term of the Board of Supervisors and payable from Payroll Clearing Account.

### AMERICAN FAMILY INSURANCE

5878 Warrant #2140 Order that warrant issue to American Family Insurance in the amount of \$546.26 representing amount withheld from employees at this August Term of the Board of Supervisors and payable from Payroll Clearing Account.

# \*VOID\* CHECK # 2141 Check #2141 voided for use as specimen for re-order.

### PUBLIC EMPLOYEES' RETIREMENT SYSTEM OF MS

5879 Warrant #2142 Order that warrant issue to the Public Employees Retirement System of MS in the amount of \$43722.11 representing amounts withheld and appropriated on employees at this August Term of the Board of Supervisors and payable from Payroll Clearing Account.

August 1994

Page 3

### LIBERTY NATIONAL INSURANCE

Warrant #2143 Order that warrant issue to Liberty National Insurance in the amount of \$925.30 representing amount withheld from employees at this August Term of the Board of Supervisors and payable from Payroll Clearing Account.

### COLONIAL INSURANCE

Warrant #2144 Order that warrant issue to Colonial Life & Accident Insurance Company in the amount of \$3116.66 representing amount withheld from employees at this August Term of the Board of Supervisors and payable from Payroll Clearing Account.

IT IS ORDERED THAT THE BOARD DO NOW RECESS UNTIL MONDAY, AUGUST 29, 1994.

PRESIDENT

MONDAY, AUGUST 29, 1994, AT 4:00 P.M., BOARD MET PURSUANT TO RECESS-ALL MEMBERS PRESENT WITH THE EXCEPTION OF SUPERVISOR SANDERS. THE AGENDA FOR SAID MEETING TO-WIT:

PHILLIP B. WOLFE, Det. 1 GREENWOOD, MS

ROBERT E. MOORE, Dist. 2

WILLIAM J. STEWART, Dist. 3, President

ALIX H. SANDERS, Dist. 4 GREENWOOD, MS

AMES M. HOOPER, JR., Dist. 5, Vice-President SIDON MS **BOARD OF SUPERVISORS** 

LEFLORE COUNTY

POST OFFICE BOX 1468
GREENWOOD, MISSISSIPPI 38935-1468

TELEPHONE (601) 455-3904 FAX (601) 455-7965 LLIS B. BRUMFIELD, Clerk GREENWOOD, MS

JAMES W. BURGOON, JR., Attorney

FREDRICK B. CLARK, Special Coursel

REGULAR MEETINGS EACH MONDAY AT 4:00 P.M.

LEFLORE COUNTY BOARD OF SUPERVISORS

A G E N D A

AUGUST 29, 1994

4:00 P.M.

ORDER ADJUDICATING the final preparation of the Leflore County Budget subject to amendment and modification at the public hearing to be held September 6, 1994 at 4:00 P.M.

4:10 P.M.

AUTHORIZATION TO proceed with condemnation for right-of-way as necessary for Money Whaley Bridge Project # BR-00042 (9)(B).

4:20 P.M.

PROPOSAL TO install concrete culverts on County Road #

4:30 P.M.

OTHER NEW Business.

5882 ORDER APPROVING PREPARATION OF LEFLORE COUNTY BUDGET FOR FISCAL YEAR ENDING SEPTEMBER 30, 1995

THERE NOW BEING the requirement of a public hearing on the matter of the Budget of Leflore County, Receipts and Disbursements for Fiscal Year beginning October 1, 1994 and ending September 30, 1995 and public notice by publication being a part of said requirement, it is hereby ordered that the Budget of Receipts and Disbursements prepared by the clerk's office and considered and discussed by this Board be, and it hereby is, approved only for the purpose of presentation at said public hearing with final approval being withheld until comments are received on September 6, 1994 and final determination then being made. So ordered on this the 29th day of August, 1994.

	Government Fund, Types	ypes				Proprietary Fund	d Types	
	GENERAL	SPECIAL	CAPITAL	DEBT	ENTER- PRISE FUNDS	INTERNAL	NON- EXPENDABLE	TOTAL
REVENUES				OFFICE COL	1000	OLIVAIOL	17,00	10105
Amount Necessary to Be Raised by Tax Levy	3,698,443	2,486,471	0	1,279,090	0			7,464,004
l axes and Advalorem Other Than Tax Levy	85,300	0	0	0			•	85,300
Licenses, Commissions, and Other Revenue	194,100	271,000	•	•	•		0	465,100
Intercovermental Dayses	132,000	5,000	. 0	0	0			137,000
Federal Sources	\$ 220	7 440 760	• •	•	•		•	•
State Sources:	10,000	2,440,759	<b>.</b>	c	c	<b>.</b>		2,450,759
State Grants	952.521	179.016	0 (	194 500	<b>-</b>			1 326 037
State Shared Revenue	135,175	403,000	0	112,700	0	0	0	650 875
Local Sources	97,000	•	0	34,384	0	0	0	131,384
Charges for Services		210,000	0	0	0	0	0	210,000
Use of Money and Property	150,000	31,000	•	102,145	120,225		0	403,370
Miscellaneous Revenue	59,500	1,500	•	0				61,000
	-00,010	900,101	•	, 0,000		•	<b>-</b>	011,011
Total Revenues	5,723,849	6,420,853	0	1,797,819	120,225	•	0 0	14,062,746
Beginning Cash Balance	559,157	3,471,835	7,255	377,288	49,739	•	•	4,465,274
Total Revenues and Beginning Cash Balance	6,283,006	9,892,688	7,255	2,175,107	169,964	0	0	18,528,020
EXPENDITURES								,
General Government	2,394,967	470,536	0	•	0	0	0	2,865,503
Public Safety	1,553,706	1,208,601	0	0	0	0	0	2,762,307
Public Works	188,026	4,413,993	0	•			0	4,602,019
Health and Welfare	661,774	28,457			•	0		690,231
Culture and Recreation	454,787	26,338	. 0	. 0	. 0		. 0	481,125
Conservation of Natural Resources	10,000	349,3/0					• •	359,370
Economic Development and Assistance	56,960	463.545	٥ د	<b>-</b>			<b>.</b>	2,200,710
Captial Projects	0	0	7.255	0	0 (	0 (	0 (	7.255
Debt Service	•		0	1,774,442	120,225	0	0	1.894.667
Other Expenditures	0	•	0	0	0	•	0	0
Other Financing Uses	294,214	257,764	. 0	0	49,739	0	. 0	601,717
Total Expenditures	5,717,168	9,324,580	7,255	1,774,442	169,964		0	16,993,409
Ending Cash Balance	565,838	568,108	•	400,665	0	0	0	1,534,611
Total Expenditures and Ending Cash Balance	6,283,006	9,892,688	7,255	2,175,107	169,964	0	0	18,528,020

BEFORE THE BOARD OF SUPERVISORS OF LEFLORE COUNTY, MISSISSIPPI

ORDER AUTHORIZING THE CONDEMNATION
OF CERTAIN LANDS IN LEFLORE AND
CARROLL COUNTY, MISSISSIPPI, FOR ROAD
AND BRIDGE PURPOSES AND DIRECTING
JAMES W. BURGOON, JR., ATTORNEY FOR
THE BOARD OF SUPERVISORS OF LEFLORE
COUNTY, MISSISSIPPI, TO INSTITUTE
EMINENT DOMAIN PROCEEDINGS

WHEREAS, Leflore County, Mississippi, has undertaken a Road and Bridge Project known as Leflore County Project No. BR-0042(9B for the relocation of a county road number 542, known locally as the Money-Whaley Road, which extends from Leflore County, Mississippi, over the Yalobusha River into Carroll County, Mississippi; and

WHEREAS, it appears unto the Board that in order to complete the relocation of said road and the construction of a new bridge over the Yalobusha River, certain lands in Leflore County, Mississippi owned by Kathryne J. Neill et. al., described below, and certain lands in Carroll County, Mississippi, owned by the Co-Trustees under the Last Will and Testament of Annie Fay Dubard Lomax, Deceased, described below are needed for the relocation of said road and the construction of the bridge; and

WHEREAS, it appearing that Kathryne J. Neill, Eugene Henry Neill, Jr., Eva Lillian Neill Penn, and Leigh Neill Macy are the record owners in fee simple of the following described tracts of land in Leflore County, Mississippi, to-wit:

### TRACT A:

A part or parcel of land located in Sectional Lot 2 and Sectional Lot 3 in the North 1/2 of Section 5, Township 20 North, Range 2 East, Leflore County, Mississippi, and being more particularly described as follows:

Beginning at the Southwest corner of Sectional Lot 2 of Section 5, Township 20 North, Range 2 East, thence run North for 338.90 feet to the center of a county road known as the Money-Whaley Road, thence run South 53°24'43" West for 11.87 feet along the centerline of the road to Station 12+00 of Leflore County Project No. BR-0042(9)B and the Point of Beginning of the herein described parcel; thence run North 36°35'17" West for 50 feet to a point, thence run North 53°24'43" East for 124.71 feet to P. C. Station 13+24.71, thence run Easterly along a 6°30'00" curve to the right for 702.87 feet to P. T. Station 19+89.85, thence run North 06°38'47" East for 20 feet to a point, thence run South 83°21'13" East for 791.48 feet to a point in the center

of the Yalobusha River, thence run Southerly along the centerline of the river for 140.01 feet to a point, thence run North 83°21'13" West for 178.83 feet to a point, thence run South 06°38'47" West for 40 feet to a point, thence run North 83°21'13" West for 400 feet to a point, thence run North 06°38'47" East for 50 feet to a point, thence run North 83°21'13" West for 210.15 feet to P. T. Station 19+89.85, thence run North 06°38'47" East for 20 feet to a point, thence run Westerly along a P. T. Station 19+89.85, thence run North 06°38'47" East for 20 feet to a point, thence run Westerly along a 6°30'00" curve to the left for 634.96 feet to P. C. Station 13+24.71, thence run South 53°24'43" West for 124.71 feet to Station 12+00, thence run North 36°35'17" West for 40 feet to the Point of Beginning, less and except 0.61 acres, more or less of existing county road right-of-way and containing 3.75 acres, more or less.

A parcel of land located in Sectional Lot 2 in the North 1/2 of Section 5, Township 20 North, Range 2 East, Leflore County, Mississippi, and being more particularly described as follows:

Beginning at Station 12+00 on the centerline of Leflore County Project No. BR-0042(9)B, thence run South 36°35'17" East for 40 feet to a point on the right-of-way line of BR-0042(9)B and the Point of Beginning of the herein described parcel; thence run South 36°35'17" East for 10 feet to a point, thence run North 53°24'43" East for 124.71 feet to P. C. Station 13+24.71, thence run South 36°35'17" East for 10 feet to a point, thence run Easterly along a 6°30'00" curve to the right for 619.87 feet to P. T. Station 19+89.85, thence run South 06°38'47" West for 20 feet to a point, thence run South 83°21'13" East for 20 feet to station 22+00, thence run North 06°38'47" East for 20 feet to a point on the right-of-way line; thence run North 83°21'13" West along the right-of-way line for 210.15 feet to P. T. Station 19+89.85, thence run North 06°38'47" East for 20 feet to a point, thence run North 06°38'47" East for 20 feet to a point, thence run North 06°38'47" East for 20 feet to a point, thence run North 06°38'47" East for 20 feet to a point, thence run Westerly along a 6°30'00" curve to the left for 634.96 feet to P. C. Station 13+24.71, thence run South 53°24'43" West for 124.71 feet to the Point of Beginning, containing 0.41 acres, more or less.

### TRACT C:

A parcel of land located in Sectional Lot 2 in the North 1/2 of Section 5, Township 20 North, Range 2 East, Leflore County, Mississippi, and being more particularly described as follows:

Beginning at P.C. Station 13+24.71 on the centerline of Leflore County Project No.BR-0042(9)B, thence run North 36°35'17" West for 50 feet to a point on the right-of-way line of BR-0042(9)B and the Point of Beginning of the herein described parcel; thence run North 36°35'17" West for 20 feet to a point, thence run Northeasterly along a 6°30'00" curve to the right for 189.21 feet to Station 15+00, thence run North 25°11'38" West for 30 feet to a point, thence run Northeasterly along a 6°30'00" curve to the right for 233.82 feet to Station 17+10, thence run South 11°32'38" East for 50 feet to a point on the right-of-way line, thence run Southwesterly along a 6°30'00" curve to the left on the right-of-way line for 407.14 feet to the Point of Beginning, containing 0.35 acres, more or less.

### TRACT D:

A parcel of land located in Sectional Lot 2 in the North 1/2 of Section 5, Township 20 North, Range 2 East, Leflore County, Mississippi, and being more particularly

described as follows:

Beginning at Station 22+30 on the centerline of Leflore County Project No. BR-0042(9)B, thence run North 06°38'47" East for 70 feet to a point on the right-of-way line of BR-0042(9)B and the Point of Beginning of the herein described parcel; thence run North 06°38'47" East for 10 feet to a point, thence run South 83°21'13" East for 177 feet to Station 24+07, thence run South 06°38'47" West for 10 feet to a point on the right-of-way line, thence run North 83°21'13" West along the right-of-way line for 177 feet to the Point of Beginning, containing 0.04 acres, more or less.

WHEREAS, it appearing further that Robert C. Lomax, Annie Fay Lomax Newton, and L. A. Dubard, Jr., Co-Trustees under the Last Will and Testament of Annie Fay Dubard Lomax Deceased, recorded in Book 12, Page 421 of the Will Records of Leflore County, Mississippi, are the record owners in fee simple of the following described lands in the First Judicial District of Carroll County, Mississippi, to-wit:

### TRACT E:

A part or parcel of land located in Sectional Lot 1 of the North 1/2 of Section 5, Township 20 North, Range 2 East, Carroll County, Mississippi, and being more particularly described as follows:

Beginning at a point where the South boundary line of Sectional Lot 1 of Section 5, Township 20 North, Range 2 East intersects the West right-of-way line of Mississippi Highway No. 7, thence run West along the South boundary line of Lot 1 for 1504.82 feet to a point in the center of the Yalobusha River, thence run Northerly along the center of the Yalobusha River for 612.19 feet to a point, thence run South 83°21'13" East for 518.67 feet to a point, thence run South 06°38'47" West for 20 feet to a point, thence run South 83°21'13" East for 1064.82 feet to a point on the West right-of-way line of Mississippi Highway No. 7, thence run Southerly along a 1°00'00" curve on the right-of-way line for 465.19 feet to the point of beginning, containing 19.06 acres, more or less.

WHEREAS, it appears that said properties are needed for public use as a roadway and bridge, and that it is conducive to the general welfare of Leflore and Carroll Counties, Mississippi, and their citizens that Tracts A, B, C and D of the above property be acquired by Leflore County, Mississippi, in fee simple free and clear of all liens and encumbrances for such purposes and that a temporary construction easement be acquired over tracts B, C, and D of the above property free and clear of all liens and encumbrances for such purposes; and

WHEREAS, it further appears that said property must be condemned for the public use and that James W. Burgoon, Jr.,

attorney for the Board of Supervisors of Leflore County, Mississippi, should be authorized to proceed with the condemnation of said lands, including engaging real estate appraiser and other experts as needed.

IT IS, THEREFORE, ORDERED by the Board of Supervisors of Leflore County, Mississippi, as follows, to-wit:

1. That eminent domain proceedings be filed in the name of Leflore County, Mississippi, and that the above described tracts A and E be condemned for public use, that is, the relocation of public road number 542 and the construction of a new bridge over the Yalobusha River [Leflore County Project No. BR-0042(9)B] and that a temporary construction easement be acquired by condemnation over Tracts B, C, and D of said lands for the public use in relocating said road and the construction of said bridge, and that the owners and, if there be such, any and all mortgagees; and all other persons claiming or owning any interest in said properties shall be named as parties defendant in said suit on behalf of Leflore County, Mississippi.

IT IS FURTHER ordered that James W. Burgoon, Jr., of the law firm of Burgoon & Oakes be and he is hereby authorized and directed to institute condemnation proceedings in the County Court of Leflore County, Mississippi, to acquire said property and said temporary construction easements.

On motion of Supervisor Robert Moore, duly seconded by Supervisor William J. Stewart, and unanimously adopted by the affirmative vote of all five supervisors, it is so ordered on this the 29th day of August, 1994.

ORDER ACCEPTING PROPOSAL TO INSTALL CONCRETE CULVERT ON COUNTY ROAD NO. 164 788G

> BE IT REMEMBERED that this Board of Supervisors has heretofore advertised twice to receive bids for the installation of concrete culverts and each time there were no bids received, and;

BE IT FURTHER REMEMBERED that on August 1, 1994 the Board authorized the county engineer to solicit proposals for said installation so as to permit the installation to be completed prior to winter.

Comes now the proposal of Inspection Servies, Inc., to-wit:

# **Proposal**

## Inspection Services Inc.

P.O. Box 1044 Greenwood, MS 38930 453-0354

PROPOSAL SUBMITTED TO Leflore County Boar	d of Supervisors	 PHONE	August 29, 1994
STREET		 JOB NAME	<del></del>
Leflore County Coun	thouse		
CITY, STATE AND ZIP CODE		JOB LOCATION	
Greenwood, MS 3893		 Bridge replacement Co	ounty Road #164
ARCHITECT	DATE OF PLANS		JOB PHONE

We hereby submit specifications and estimates for:

I hereby agree to furnish all labor and equipment necessary to:

Transport 9 48"x12' class 5 concrete pipe from Browning Road to County Road #164 and remove existing bridge and install pipe to County Engineer specifications.

The following will be furnished by Leflore County (in quantities necessary to complete job):

- Bedding rock (if necessary)
   Fill material
- Clay gravel

Due to the nature of the work and work space available, it will be necessary to close County Road #164 at the construction site. This will be the obligation of Leflore County.

LUMP SUM ---- \$ 14,580.00

Wailes, President

1986

14/1:703 546

Having considered the same and having found and determined that it is in the best interest of Leflore County that said repairs be made soon and having found and determined that the foregoing proposal is reasonable, on motion made by Supervisor Hooper, duly seconded by Supervisor Wolfe, and unanimously approved by those members in attendance, it is hereby ordered that the foregoing proposal be and it hereby is accepted by this Board to provide for emergency installation of concrete culvert pipe replacing a dangerous wooden bridge on county road no. 164 near Fairfield Subdivision. So ordered on this the 29th day of August, 1994. It is noted that Supervisor Sanders was absent and not voting.

U							
Form 71-009 (Replaces 270: 3/81	58)			•			
			. 19_	94			
STATE O	F MISSISSIPPI	)		gust			
Let	flore	County,		or's Court	August		19 <u>94</u> Term
	5885		E THE BOA	DD AF CUI	EDVICADE		
•	٥٥٥	RE: REAL AND F	F THE BOA PERSONAL PR	OPERTY ASS	ESSMENT ROL	LS	
This da	y came on to be consi the matter of the as	dered by the Board of	Supervisors of		Leflore	for the year 199	County
affirmativel property for therein con meeting, he	y to this Board that Sur said years and filed tained, were examined for the purpose of the triangle of the purpose of the triangle of parties in interest	ara Kenwright the rolls with this Bell and equalized as requeled hearing objections to	oard of Supervis puired by law, an the said assessn	essor of said Cor ors, as required d that such equa- nent rolls, and the	unty, completed the by law; that said alization was comp he assessments the	assessment of both assessment rolls, a pleted more than to rein contained, and	th real and person and the assessmen an days prior to the I that this Board
to the right	s of parties in interest	to be heard on all ob	Croopyroad	them, and cause	d the following no		
	s in said county, and p Greenwood	sublished in			<u> </u>	, a n	ewspaper publishe
at			, Mississippi, to				
* .				NOTICE	EFLORE		
	COU	PUBLIC AND TO T. NTY, MISSISSIPPI:		S OF			<b></b> 12.
	inspection	are hereby notified that in the year 19 have and examination, and made in writing an	that any objection	ns to said rolls or	any assessment the	erein contained,	•
		n or before the <u>lst</u> aid county, and that a					
	house of s	aid county, and that a proved by said Board of	Il assessments to	which no objecti	on is then and the	re made, will be	
	which may Supervisor	y be corrected and pro rs, and that said rolls ar rs; and that,	perly determined	by this Board, v	vill be made final b	y this Board of	,
		his Board will be in	session, for the	purpose of hear	ing objections to	the said assess-	
	ments whi	ich may be filed, at the	courthouse in th	neC1	ty		
	of	Greenwood August		, said County an	d State, on the	lstday	
	of			,	19 and,		
		his Board of Supervisiled, shall have been di			ons made in the sa	id rolls.	
	"Witn	ness the signature and			ors this the2	day	
	of				- 022		
	"THE BO	ARD OF SUPERVIS				COUNTY	
	· ·	Ву _		illiam J. s B. Brumf			
				Clerk		<del></del>	
							· • / *
	nis Board now finds the this Board of Super						courthouse, in the
	City	of	Greenwood	, said C	ounty and State, o	on the lst	de
of	August	of	. , 19and				
it on the sa to fix the as taxpayers of this Board	his Board of Supervisoring books, records and id rolls at its sessment of property, rolls and that of Supervisors had addedetermined all objection he Tax Assessor of said deposets and hadronests, and hearing and hearing and hearing and hearing said said.	d papers with reference August real and personal, at its. all objections to said as ed to the said rolls all pros filed; that this Board County attended this m g objections to the said a	actual value so as ssessments rolls, a operty and person has changed and neeting of the Boa assessments, and the	t of property; the , 19 to establish equal and the assessmer is found to be omic corrected all error of of Supervisors, that he rendered a	at it has made such 94 meeting) that it ity and uniformity at therein contained the therefrom, and the form day to day, wall assistance which	changes in the asset t was satisfied shou of taxation according d, have been heard d has given notice to t, that all things required this knowledge and	issments (as fixed be ald be made in ord ig to value among the and disposed of; the such persons and hi ired by law have be- ing the assessments information enable
done; that t persons and him to give real and po	; and now being of the c ersonal property therein	n described.			•	therein government b	e und they are hard
done; that to persons and him to give real and persons are accepted, a	; and now being of the c rsonal property therein THEREFORE, ORDEI approved and made fin by it, within ten days aff	n described. RED AND ADJUDGE nal. and that the final.	ED, that the said a recapitulation of this meeting as p	ssessment rolls, a said assessment provided by Secti	nd the assessments rolls be certified to on 9799, Mississip	o the State Tax Cor pi Code of 1942, an	mmission, on blan d as required by la

ORDER ACKNOWLEDGING THAT DELTA CORRECTIONAL FACILITY AUTHORITY HAS THE RIGHT TO SELECT THE SITE FOR THE CONSTRUCTION OF THE PROPOSED FACILITY

State of the

On motion made by Supervisor Hooper, duly seconded by Supervisor Wolfe, and unanimously approved by those members in attendance, it is hereby ordered that the Delta Correctional Facility Authority be and it hereby is authorized to place the proposed new prison wherever they best determine it should be on county or city/county owned land.

So ordered on this the 29th day of August, 1994. It is noted that Supervisor Sanders was absent and not voting.

5887 ORDER ALLOWING TRAVEL EXPENSE TO BE INCURRED BY TREY EVANS, CIRCUIT CLERK

Comes now Trey Evans, Circuit Clerk, Leflore County, Mississippi, who represents to this Board of Supervisors that he should incur travel expenses in the performance of his job by traveling to: Jackson, MS, Wednesday, August 31, 1994, to attend Circuit Clerk's meeting and further requests that this Board of Supervisors authorize said request for travel authority on county business and that Leflore County, Mississippi, pay the actual costs incurred, not exceeding the legal limitations approved by law and only for those official expenses authorized by law.

Having received the above request and having determined that it is in the best interest of Leflore County that Trey Evans be allowed to incur travel related expenses in the performance of his duties, and to later be reimbursed for said expense upon filing a documented travel voucher.

Be it Resolved that Trey Evans be and he hereby is authorized to incur travel related expense in the performance of his duties and present to the Clerk of this Board of Supervisors a documented travel voucher consisting of cash receipts, invoices and other supporting data verifying expenses for allowance by this Board.

So ordered on this the 29th of August, 1994.

Burgara L

323

5888 ORDER APPROVING EMPLOYMENT OF WILLIE DIXON FOR THE LEFLORE COUNTY UNIT SYSTEM

THERE NEXT CAME ON FOR CONSIDERATION the matter of receiving a recommendation from Eugene Walker, Road Manager, that Willie Dixon be employed in the Leflore County Unit System as a truck driver for Satellite Two. Said recommendation to-wit:

AUGUST 29, 1994

TO: THE LEFLORE COUNTY BOARD OF SUPERVISORS

I WOULD LIKE TO RECOMMEND TO THE BOARD OF SUPERVISORS THE HIRING OF WILLIE DIXON, A FORMER EMPLOYEE OF THE SOLID WASTE DEPARTMENT, HE WILL BE A TRUCK DRIVER FOR DISTRICT TWO AND I RECOMMEND HIS STARTING SALARY TO BE \$1056.00 PER MONTH.

EUGENE WALKER, ROAD MANAGER

Having considered the foregoing and having found that there are sufficient funds available in the budget of the Leflore County Unit System for said employment, on motion made by Supervisor Moore, duly seconded by Supervisor Stewart and unanimously approved by those members in attendance, it is hereby ordered that the employment of Willie Dixon at the salary of \$1056.00 be and it hereby is approved. So ordered on this the 29th day of August, 1994. It is noted that Supervisor Sanders was absent and not voting.

5889

ORDER RECEIVING EXECUTED APPLICATION FOR CERTIFICATION OF LEFLORE COUNTY FOR THE FISCAL YEAR OF 1994-1995 FOR AUTHORITY TO EXPEND THE ONE MILL ACCORDING TO SECTION 27-39-32(b), MISSISSIPPI CODE OF 1972 AS AMENDED

### APPLICATION FOR CERTIFICATION

of Leflore County for the fiscal year of 1994-1995 for authority to expend the one (1) mill according to Section 27-39-32(b), Mississippi Code of 1972 as amended.

- I. Appraisal completed and approved \_\_September 11, 1985 (date)
- II. Method of maintaining mapping
  - A. Contract with an approved mapping firm to maintain, update and correct mapping.

A contract was let with N/A in accordance with State Tax Commission's rules, regulations and guidelines which requires that all recorded deeds be mapped, and all necessary corrections and adjustments be made according to the State Tax Commission's manuals, guidelines and regulations. (Copy of contract attached)

OR

B. A plan to maintain mapping In-house has been devised in accordance with the law and the State Tax Commission's rules, regulations and guidelines and the following named employees have the necessary knowledge and expertise to perform the required maintenance. (Copy of plan attached)

JoAnn Britt	
Ginger Gregg,	Certified
Debbie Wells	·

- III. Method of Maintaining the appraisal
  - A. Contract with an approved appraisal firm to maintain the appraisals.

A contract was let with N/A in accordance with the State Tax Commission's rules and regulations and guidelines which requires that all property has been viewed and any change to real property has been made on the property record cards and new values calculated to reflect true value of the tax roll. (Copy of contract attached)

OR

### PAGE (2) APPLICATION FOR CERTIFICATION

B. A plan to maintain the appraisal In-house has been devised in accordance with the law and the State Tax Commission's rules, regulations and guidelines and the following named county employees have the necessary knowledge and expertise to make the changes on the property record cards as they are found in the field to calculate new values in order to reflect true value on the tax roll. (Copy of plan attached)

### Roy Dailey, Certified

### Leroy Ware, Certified

- IV. Maintenance of business personal property
  - A. A contract with a firm that has approved personnel to maintain the appraisals.

A contract was let with N/A in accordance with the State Tax Commission's rules, regulations and guidelines for the maintenance of all appraisal of all business personal property. (A copy of contract attached)

B. A plan to maintain the appraisal In-house has been devised in accordance with the law and the State Tax Commission's rules, regulations and guidelines. The following named county employees have the knowledge and expertise to keep the personal property roll up to date. (Copy of plan attached)

# Rebecca Seawright

### Leroy Ware

- V. Certified appraiser according to Code Section 27-3-52
  - A. "Counties having not more than five thousand (5,000) applicants for homestead exemptions shall have at least one (1) certified appraiser".
  - B. "Counties having more than five thousand (5,000) applicants for homestead exemptions shall have at least two (2) certified appraisers".

Give the number of homestead applications for this year. 5946

<sup>\*</sup>A contract was let to Sanders & Associates Appraisal Services of Aberdeen, MS on the 9th day of May 1994 for countywide reappraisal of personal property. See attached copy of contract.

# PAGE (3) APPLICATION FOR CERTIFICATION

Check either A or B and list the names of the certified
appraisers that have been certified for this year.
A. (1) Certified appraiser required
B. (2) Certified appraisers required x
Sara Kenwright Roy Dailey Leroy Ware
Ginger Gregg Rebecca Seawright
STATE OF MISSISSIPPI
COUNTY OF LEFLORE
WILLIAM J. STEWART, being first duly sworn, deposes and says: that
he is the President of the Leflore County Board of Supervisors and
that the Board of Supervisors of Leflore County shall adopt the
property values reflected by the appraisal completed and approved
by the Mississippi State Tax Commission on September 11, 1985
(date) except to the extent that said values are altered pursuant
to the provisions of Mississippi Code Annex 27-35-1, sequence.
ASSESSOR PRESIDENT OF BOARD OF SUPERVISORS SARA KENWRIGHT WILLIAM J. STEWART
SWORN TO AND SUBSCRIBED before me this 29th day of August, 1994
(SEAL)
STATE OF MISSISSIPPI
COUNTY OF LEFLORE
I, WILLIS B. BRUMFIELD, Chancery Clerk in and for said county and
state aforesaid, hereby certify that the within and foregoing has
been recorded in Book 139, Page of the Supervisor's Minute
Records on file in the office of said Clerk.
Given under my hand and official seal of office this the29th
day of August , 1994.  Willia B. Brown Kelly CHANCERY CLERK
(SEAL)

Agric Salay

327

### LEFLORE COUNTY MAPPING MAINTENANCE PLAN

The following are basic functions to be provided by the Mapping Department for the maintenance program.

- Mapping Updates and Maintenance Data:

  - A complete set of Property Records Cards (Map Work Card)
    Loose leaf index of new owner/parcel number (Alphabetized)
    A complete set of mylars revised yearly from work maps with a blue line copy
    of each map reflecting any new changes forwarded to the Tax Assessor's
  - Office

  - Office
    A complete set of aerial photographs
    A complete set of blue line prints for mapping changes (work maps)
    A complete set of composite blue line prints for display
    A computer printout of all real property in parcel number order as well as alphabetized order of ownership.
    A copy of all instruments of conveyance including, but not limited to, warranty deeds, trustee deeds, correction deeds, quit claim deeds, and partition deeds, as well as all probates, chancery and other court instruments affecting map changes.
    Will Book Log

  - Will Book Log
    Land Deed Record Log
    Loose leaf index (Map Number Order) to record all mapping changes.
    A set of reference maps to include:
  - 10. 11. 12.

    - a. Index Map
      b. Maps of Supervisor District Lines

    - c. Drainage Maps
      d. Maps of Separate School District Lines
      e. Map Book of all Platted Subdivisions
      f. Map Book of original Township Maps
      g. Detailed Maps of all Sixteenth Section and other School Land
- Work Related Functions for Maintenance
  - Filing system of property records cards with attached documents used in compiling ownership maps to be updated by color code.

    NOTE: A different color code will be used each year on mapping work/ownership record cards and all work maps to identify all changes made during the taxing year. All instruments of conveyance will be attached to the property cards to maintain files current and complete.

- 2. Mapping personnel will make copies of all deeds, wills and other instruments as they are recorded and filed in the Chancery Clerk's Office. Each document will be recorded on a listing log, identified as to map and parcel number, and filed in map number order for updates and changes.
- 3. Change forms will be made for all splits, consolidations, name changes, size changes, pickups, cancellations, deletions, new subdivisions, property surveys by licensed engineers or land surveyors, and any other necessary changes for maintenance of ownership maps. These change forms will be submitted to the Tax Assessor's Office for use in updating assessments. The change forms are then returned to and filed in the Mapping Office for future reference.
- 4. Blue line copies of mylars and/or aerial photographs will be made in the Mapping Office for Building Inspector, Tax Office Personnel and for the general public.
- All building permits issued by Building Inspector will contain correct parcel number.
- 6. All records will be available to the County and State Tax Commission for inspection and use at all times.
- C. Proposed Projects for New Calendar Year
  - 1. Obtain copies of all layouts and plan profile sheets for road and bridge construction plans to update right-of-way and road surface changes.
  - Compile new Drainage District Maps for Assessments and Mapping Department and update maps and work cards accordingly.

دينة ج كالمطاعمة وال

To British

329

### REAL PROPERTY

The following are basic functions to be provided for maintenance of Real Property located in Leflore County.

### A. Updating Existing Real Property

- 1. We will continue to review each parcel of land starting with Map #1 and continue through Map #164. The acreage, ownership, value, and any addition or deletion that has been made to existing buildings will be checked.
- 2. There will be no change in the current land value.

- Use value will be changed to reflect the new price per acre as set by the State Tax Commission.
- We will keep a daily change log of all changes that are made-to-each parcel.

### B. Updating New Construction

- Each building permit is being checked to determine any change in the improvements that are located on each parcel.
- During our review of existing property, we will pick up all new property and additions to improvements. We will make special notes of all construction that is incomplete.

### C. Updating Sale Information

- This office will continue to update our current sale files.
- We are currently doing a sales/ratio study on selected sales in Leflore County.
- We are gathering sale information on land sales to determine if our urban land values are correct.

### PERSONAL PROPERTY

The following are basic functions to be provided for maintenance of Personal Property in Leflore County.

- A. Updating and Maintaining Old Personal Property Listing
  - This office has established a file folder for each current Personal Property Record Card.
  - Each Personal Property Record Card is being depreciated yearly according to the schedule that is provided by the State Tax Commission.
  - We will continue to mail each business a #73-033 form and letter of explanation of the reporting procedures.
  - 4. Each form that has been returned will be placed in the Property Record Card Folder and the changes made for any addition or deletions.
  - We will do a random review of a class of Personal Property (such as grocery stores or service stations) each year.
- B. Listing New Business Personal Property
  - New businesses will be checked and listed. One way to find new businesses will be to check privilege license applications. Also, building permits will be used to determine new businesses.
  - 2. Industrial accounts will have their value determined by taking the original cost and updating it to today's market value.

5890 ORDER RECEIVING PROPOSED BUDGET FOR THE GREENWOOD LEFLORE HOSPITAL FOR THE FISCAL YEAR BEGINNING OCTOBER 1, 1994

4,

English Company

•	
GREENWOOD LEFLORE HOSPITAL PROPOSED BUDGET FOR FISCAL YEAR BEGINNING OCTOBER 1, 1994	\$
*****OPERATING REVENUE***** DAILY ROUTINE SERVICE	8,861,543.00
DAILY NEWBORN SERVICE	370,931.00
OPERATING ROOMS	10,641,647.00
ENDO LAB	1,056,824.00
RECOVERY ROOMS	514,716.00
LABOR & DELIVERY ROOMS	1,385,433.00
CENTRAL STERILE SUPPLY	4,425,537.00
EMERGENCY ROOMS	5,135,592.00
GERIATRIC	189,396.00
PATHOLOGY	7,401,502.00
RADIOLOGY	6,379,005.00
PHARMACY	6,462,195.00
AMESTHESIOLOGY	2,270,840.00
PHYSICAL THERAPY	824,448.00
CARDIO-PULMONARY	4,540,997.00
CLINIC REVENUE	2,261,049.00
TOTAL PATIENT REVENUE	62,721,655.00
CAFETERIA SALES	478,166.00
CONTRIBUTIONS	100.00
INTEREST INCOME	180,000.00
OTHER MISCELLANEOUS REVENUE	260,000.00
GROSS REVENUE	63,639,921.00
LESS: CHARITY-MHEBT CHARGE OFFS	1,260,323.00
RESERVE FOR BAD DEBTS	3,704,131.00
MEDICARE-MEDICAID-BC ADJ	16,672,578.00
TOTAL REVENUE	42,002,889.00
LESS TOTAL EXPENSES-HOSPITAL -CLINIC	36,601,718.00 2,506,946.00
NET REVENUE (LOSS)	2,894,225.00
NET PROFIT MARGIN	4.55%

33 <b>a</b>	
GREENWOOD LEFLORE HOSPITAL	
PROPOSED BUDGET FOR FISCAL YEAR	
BEGINNING OCTOBER 1, 1994	
	\$
· · · · · · · · · · · · · · · · · · ·	
****OPERATING EXPENSES****	
GENERAL NURSING	
SALARIES	4,713,400.00
CONTRACT SERVICES	11,661.00
SUPPLIES & EXPENSE	242,820.00
SUPPLIES & EXPLINAL	242,820.00
TO OH HATT	
IC-CU UNIT	
SALARIES	640,144.00
SUPPLIES & EXPENSE	35,112.00
NEWBORN NURSERY	
SALARIES	351,059.00
SUPPLIES & EXPENSE	20,100.00
	,
OPERATING ROOM	•
SALARIES	1,021,081.00
SUPPLIES & EXPENSE	2,046,635.00
· · · · · · · · · · · · · · · · · · ·	2,040,033.00
ENDO LAB	
SALARIES	122,802.00
	•
SUPPLIES & EXPENSE	59,736.00
DECOVERY BOOM	•
RECOVERY ROOM	400 000 00
SALARIES	126,600.00
SUPPLIES & EXPENSE	7,636.00
LABOR & DELIVERY RM	
SALARIES	600,996.00
SUPPLIES & EXPENSE	48,204.00
	•
CENTRAL STERILE SUPPLY	•
SALARIES	163,777.00
CONTRACT SERVICES	220,000.00
SUPPLIES & EXPENSE	1,427,761.00
EMERGENCY ROOMS	
SALARIES	721,620.00
CONTRACT SERVICES	1,500,000.00
SUPPLIES & EXPENSE	157,380.00
SUFFEILS & EXPENSE	137,380.00
CEDIATRIC	
GERIATRIC	60 036 00
SALARIES	62,236.00
CONTRACT SERVICES	51,600.00
SUPPLIES & EXPENSE	5,100.00
PATHOLOGY	
SALARIES	1,170,498.00
CONTRACT SERVICES	324,280.00
SUPPLIES & EXPENSE	1,203,116.00
RADIOLOGY	
SALARIES	823,317.00
SUPPLIES & EXPENSE	969,100.00

333

GREENWOOD LEFLORE HOSPITAL	
PROPOSED BUDGET FOR FISCAL YEAR	
BEGINNING OCTOBER 1, 1994	
,	· <b>\$</b>
*****OPERATING EXPENSES****	
PHARMACY	
SALARIES	531,559.00
SUPPLIES & EXPENSE	1,848,000.00
4115071150701.004	
ANESTHESIOLOGY	
SALARIES CONTRACT SERVICES	552,400.00
CONTRACT SERVICES SUPPLIES & EXPENSE	0.00
SUPPLIES & EXPENSE	198,775.00
CLINIC	
SALARIES	1,914,521.00
SUPPLIES & EXPENSE	592,425.00
CARDIO-PULMONARY	
SALARIES	583,690.00
CONTRACT SERVICES	314,640.00
SUPPLIES & EXPENSE	206,857.00
SOCIAL SERVICES/DISCHARGE PLANNING	
SALARIES	78,493.00
CONTRACT SERVICES	12,580.00
SUPPLIES & EXPENSE	2,592.00
QUALITY ASSURANCE	
SALARIES	75,120.00
SUPPLIES & EXPENSE	13,982.00
	15,002.00
PHYSICAL THERAPY	
SALARIES	238,000.00
SUPPLIES & EXPENSE	53,460.00
MEDICAL RECORDS & LIBRARY	
SALARIES	405,546.00
SUPPLIES & EXPENSE	43,440.00
FOOD AND NUTRITION	
SALARIES	454,338.00
CONTRACT SERVICES	75,912.00
FOOD SUPPLIES	613,878.00
OTHER EXPENSES	133,300.00
	,,,,,,,,,,,,,,,,,,,,,,,,,,,,,,,,,,,,,,,
PLANT OPERATION	
SALARIES	471,165.00
CONTRACT SERVICES	600.00
SUPPLIES & EXPENSE	875,940.00
CECUDITY	
SECURITY	122 124 00
SALARIES Supplies & Expense	422,174.00 45,372.00
OUT LALD & EXPLISE	451572.00

· · · · · · · · · · · · · · · · · · ·	
34 GREENWOOD LEFLORE HOSPITAL	
PROPOSED BUDGET FOR FISCAL YEAR BEGINNING OCTOBER 1. 1994	
PEGINATING OCIOPER 11 1994	<b>g</b>
*****OPERATING EXPENSES*****	•
BUILDING SERVICES	Section 1
SALARIES	693,459.00
SUPPLIES & EXPENSE	112,560.00
LAUNDRY	
SALARIES	177,497.00
SUPPLIES & EXPENSE	12,000.00
LINEN	
SALARIES	0.00
SUPPLIES & EXPENSE	99,960.00
· .	
ARON ANNEX	
SALARIES Supplies & Expense	0.00
SUPPLIES & EXPENSE	2,940.00
FISCAL SERVICES	
SALARIES	1,422,048.00
OFFICE SUPPLIES	126,731.00
TELEPHONE	22,791.00
MEMBERSHIP DUES AUDITING AND LEGAL FEES	43,928.00 139,600.00
COLLECTION EXPENSE	206,500.00
PHYSICIAN RECRUITMENT	541,000.00
MISCELLANEOUS EXPENSE	771,630.00
UNASSIGNED EXPENSES INTEREST EXPENSE	202 755 00
DEPRECIATION	323,766.00 1,920.000.00
GENERAL INSURANCE	560,000.00
SOCIAL SECURITY	1,370,724.00
HEALTH & LIFE INSURANCE	595,000.00
PENSION PLAN	360,000.00
TOTAL EXPENSE	39.108.664.00

589 ORDER RECEIVING EXECUTED LETTER OF UNDERSTANDING BETWEEN LEFLORE COUNTY AND MEA MEDICAL CLINICS IN RE: DRUG AND ALCOHOL TESTING SERVICES



### LETTER OF UNDERSTANDING

This Letter of Understanding is entered into between MEA Medical Clinics and Leflore County on August 25, 1994.

By this agreement MEA Medical Clinics agree to provide

Leflore County with drug and/or alcohol testing services. MEA

will provide specimen collection materials, chain of custody

forms and transportation of specimen to a certified laboratory.

Prompt notification of results will be made to your designated

contact person after a medical review officer has completed any

follow-up with the employee, if necessary.

MEA Medical Clinics recommend that Leflore County adopt a written drug/alcohol policy and that the policy is presented to and understood by each employee prior to the employee being scheduled for drug testing. MEA requires each employee to present a picture ID when reporting for a drug screen.

For its services, MEA is to be compensated according to the price schedule attached to this contract as Exhibit "A". Payment shall be due when billed by invoice. Exhibit "A" is incorporated by reference into this Agreement.

Either party may terminate this relationship, with or without cause, by giving written notice to the other party at least thirty (30) days prior to the effective date of the termination.

Signaturb Villiam Felical Signature C. W. Mar.

Title Mesident Title

C. Addition/Deletion to Employee File

D. Alcohol Test (Minimum of 20 or More)

2.00

15.00

337

### MEA OCCUPATIONAL HEALTH PROPOSAL

Section 19

# PHYSICIAN SEVICES AND DRUG SCREENING: A. Drug Screen (NIDA Certified) 50.00 1. MRO Services 2. Chain of Custody (DOT) 3. Lab Services (NIDA Certified Lab) 4. Annual Reports B. Drug Screen 42.00 1. MRO Services 2. Chain of Custody 3. Lab Services (NIDA Certified Lab) 4. Annual Reports Random Selection Costs Random Selection Costs A. Initial Set up Fee 50.00 B. Selection Fee (Per Event) 25.00

### EXHIBIT A

ORDER RECORDING BENEFITS CONFIRMATION REPORT PROVIDED BY BLUE CROSS BLUE SHIELD TO LEFLORE COUNTY EMPLOYEES, CONTRACT TYPE C127, GROUP NO. 098890

### BENEFITS CONFIRMATION REPORT

NAME OF GROUP:

LEFLORE COUNTY EMPLOYEES

EFFECTIVE DATE: <u>08/01/94</u> GROUP NUMBER: <u>098890</u>

CONTRACT TYPE: C127

DATE:

August 29, 1994

SERVICE DESCRIPTION	BENEFITS LOADED
Dependent Eligibility	Dependent: 19 Student: 25
Pre-Existing Limitations	12 Months
Coordination of Benefits	Birthday Rule
Worker's Compensation	Yes
Probationary Period	
Individual Deductible	\$300.00
Family Deductible	\$900.00 (Aggregate)
Maternity	Same as Other Illness Dependent Child: No
Common Accident	Yes
Accidental Injury	Yes - \$300.00 (Excludes Prescription Drugs)
Carry-Over	If not met
Co-insurance	100%, 50/50, and 80/20
Out-of-Pocket Individual	\$1,500.00
Out-of-Pocket Family	\$4,500.00 (Aggregate)
Exclusion	Substance Abuse, TMJ, Co-pay
Calendar Year Maximum	See Psychiatric Service, TMJ Diagnostic, Private Duty Nursing, Preventive/Wellness, Alcohol/Drug Abuse
Lifetime Maximum	One Million
Pre-Admission Certification	Required for all Elective admissions. Emergency admissions must be certified within 48 hours of hospital admission
Penalty	\$1,000.00 per admission
INPATIENT HOSPITAL R&B (allowable) Ancillaries (including blood) Therapy	80% to out of pocket limit then 100%.
Inpatient Newborn Well Baby Care	Not Covered

Benefits Confirmation Report
Group Name: Leflore County Employees
Effective Date: 08/01/94
Contract Type: C127
Group Number: 098890
Page 2

SERVICE DESCRIPTION	BENEFITS LOADED
Weekend Admission	NA (Handled through Pre-certification)
OUTPATIENT HOSPITAL SERVICES	
Surgery	80% to out of pocket then 100%
Emergency Room Services	80% to out of pocket limit then 100%
Other Outpatient Hospital Services	SAME
X-Ray/Lab	100% up to \$200.00 (combined with physicians charges) - then 80% to out of pocket limit then 100%
Therapy Services	80% to out of pocket limit then 100%
Pre Admission Testing	100% within 7 days of admit (No deductible)
Ambulatory Surgery	80% to out-of-pocket then 100%
Therapy Limitations	Outpatient Occupational Therapy - Not Covered
Newborn Well Baby Care	Not covered
MEDICAL SURGICAL SERVICES (Physician)	
INPATIENT/OUTPATIENT - (Other than Physician office)	
Injections Inpatient/Outpatient Medical Visits Consultations Second Surgical Opinion	80% to out of pocket limit then 100%
X-Ray/Lab (Inpatient)	80% to out of pocket limit then 100%
X-Ray/Lab (Outpatient)	100% of the \$200.00 (combined with outpatient hospital) then 80% to out of pocket limit then 100%
INPATIENT/OUTPATIENT	
Allergy Testing Therapy Assistant Surgeon	80% to out of pocket limit then 100%
Immunizations	Covered when related to Accident or under Preventive and Wellness benefit

Benefits Confirmation Report Group Name: Leftore County Employees Effective Date: 08/01/94 Contract Type: C127 Group Number: 098890 Page 3

SERVICE DESCRIPTION	BENEFITS LOADED
PHYSICIANS OFFICE **	
Office Visits Consultations Second Opinion *Injections (Key or Non-Key Physicians)	100% no deductible after a \$15.00 Co-pay (Deductible Waived)
*INJECTION CODES SPECIFIED BY PLAN	·
**ONE CO-PAY AMOUNT FOR COMBINED SERVICES	
ALLIED OFFICE SERVICES	
Office Visits Consultations Second Opinion Injections	80% to out of pocket limit then 100%
SURGERY/ANESTHESIA	
Inpatient	80% to out of pocket limit then 100%
Outpatient	80% to out of pocket limit then 100%
AMBULANCE SERVICE: Surface and AIR	80% to out of pocket limit then 100%
PRESCRIPTION DRUGS	NETWORK OR NON-NETWORK (Deductible Waived)
Generic	100% After \$5.00 Co-pay
Brand	100% After \$10.00 Co-pay
(Pre-existing limitation does not apply)	. — . —
LIMITATION	See Pharmacy Menu
DURABLE MEDICAL EQUIPMENT (BASED ON CERTIFICATION)	80% to out of pocket limit then 100%
PROSTHETIC/ORTHOTICS EQUIPMENT (BASED ON CERTIFICATION)	80% to out of pocket limit then 100%

Benefits Confirmation Report
Group Name: Leflore County Employees
Effective Date: 08/01/94
Contract Type: C127
Group Number: 098890
Page 4

SERVICE DESCRIPTION	BENEFITS LOADED
HUMAN ORGAN TRANSPLANT (PRIOR APPROVAL REQUIRED) LIVER, HEART, LUNG, OTHERS AS DEEMED EFFECTIVE INCLUDES TISSUE TRANSPLANTS (KIDNEY COVERED BY REGULAR BENEFITS) Benefits limited to \$250,000.00 life maximum, excludes kidney.	Benefits available according to specific type of service.
PRIVATE DUTY NURSING SERVICE (CERTIFICATION REQUIRED) (\$5,000 per calendar year maximum)	80% to out of pocket limit then 100%
HOME INFUSION THERAPY (CERTIFICATION REQUIRED)	80% to out of pocket limit then 100%
TMJ - \$1,000.00 diagnostic per calendar year maximum. Life maximum \$5,000.00 applicable to surgical and medical benefits.	80%
HOSPICE NURSING HOME HOME HEALTH	Covered under Case Management Payment % specified by Case Management
CHIROPRACTOR BENEFITS	80% out of pocket limit then 100%
ALCOHOL ABUSE INPATIENT/OUTPATIENT Limited to \$1,500.00 per calendar year	80% EXCEPT Services rendered in the Physicians Office for: Visits, Injections, Consultations and Second Opinions, covered at 100% AFTER \$15.00 Co-pay (KEY OR NON-KEY PHYSICIAN)
DRUG ABUSE INPATIENT/OUTPATIENT Limited to \$1,500.00 per calendar year	80% EXCEPT Services rendered in the Physicians Office for: Visits, Injections, Consultations and Second Opinions, covered at 100% AFTER \$15.00 Co-pay (KEY OR NON-KEY PHYSICIAN)
HOSPITAL INPATIENT PSYCHIATRIC SERVICE (Limited to 30 days each calendar year)	80% to out of pocket limit then 100%
R & B (based on charge) Ancillaries Therapy	
OUTPATIENT HOSPITAL PSYCHIATRIC VISITS (Maximum of 25 each calendar year, combined with Shield)	50% to out of pocket limit then 100%

Benefits Confirmation Report Group Name: Leftore County Employees Effective Date: 08/01/94 Contract Type: C127 Group Number: 098890 Page 5

SERVICE DESCRIPTION	BENEFITS LOADED
INPATIENT PHYSICIAN PSYCHIATRIC VISITS (Limited to 30 days each calendar year)	80% to out of pocket limit then 100%
OUTPATIENT PHYSICIAN PSYCHIATRIC OFFICE VISITS (Limited to 25 each calendar year, combined with outpatient hospital psychiatric visits and outpatient physician)	KEY OR NON-KEY PHYSICIAN 100% After \$15.00 Co-pay
OUTPATIENT PHYSICIAN PSYCHIATRIC Visits other than Physicians office (Limited to 25 each calendar year, combined with Cross and physician office visits)	50% to out of pocket limit then 100%
OTHER OUTPATIENT PSYCHIATRIC SERVICES	50% to out of pocket limit then 100%
PARTIAL HOSPITALIZATION Limited to 60 day per calendar year	80% to out of pocket limit then 100%
PSYCHIATRIC SERVICES ARE LIMITED TO A LIFE MAXIMUM OF \$50,000	
OUTPATIENT PREVENTIVE/WELLNESS BENEFIT (LIMITED TO \$200.00 PER CALENDAR YEAR. DEDUCTIBLE WAIVED)	100%
PROVIDER PROVISIONS:	
Par/Non Par	Yes
Par/Non -Par Ambulatory Surgical Facility	Yes
Par/Non-Par DME:	Yes
Par/Non-Par CORFS:	Yes
Par/Non-Par Renal Dialysis	Yes
Par/Non-Par Home Health	Yes
Par/Non-Par Hospice	Yes

### MINUTES OF THE BOARD OF SUPERVISORS MINUTE BOOK 139

LEFLORE COUNTY, MISSISSIPPI AUGUST 1994

343

Benefits Confirmation Report
Group Name: Leflore County Employees
Effective Date: 08/01/94
Contract Type: C127
Group Number: 098890
Page 6

SERVICE DESCRIPTION	BENEFITS LOADED
OTHER:	
Key Physician	Yes
Allowable	Yes

## 5893 ORDER RECEIVING TRUSTMARK NATIONAL BANK STATEMENT FOR THE MONTH OF JULY 1994

August 1, 1994

As requested by the amendment of the Board of Supervisors at its meeting April 1949, Section 4350 Code of 1930, the balances shown to the credit of each separate fund listed below are as follows:

Clerk, Tax Account	#7701160100	\$ 8.71
Pecan Bayou Drainage District	#7701159375	1,829.07
Road & Bridge Bond of June 1969 Bond & Coupon Account	#7701159342	.00
Hospital Improvement Bond of June 1968, Bond & Coupon Account	#7701159276	414.25
Clerk, Tax Account	#7700803429	52,686.02
Clerk Mineral Stamp Account	#7701160720	11.20

Respectfully Submitted Trustmark National Bank Greenwood, Ms.

By Derations Support Manager

Received of Trustmark National Bank all statements of accounts listed above for the month of \_\_\_\_\_July 1994\_\_\_\_.

We certify that we have examined these accounts and found them to be true and correct.

Signed this the 2 day of August 1914.

Board of Supervisors Leflore County

By Jemne Dande

Please sign and return the attached copy to us in the enclosed self-addressed stamped envelope.

Order that warrant issue to J. J. Ferguson Sand and Gravel, Inc. in the amount of \$43,305.84 representing payment for Estimate No. 1 on Itta Bena-Quiver River Road and payable from General Account (Road Fund)

Order that warrant issue to Franklin D. Abraham in the amount of \$1005.69 representing overbid on tax sales redeemed July 1994 and payable from General Account (General County)

Order that warrant issue to Henderson Investments, Inc. in the amount of \$570.91 representing overbid on tax sales redeemd July 1994 and payable from General Account (General County)

5897 Order that warrant issue to Pat N. Jemison, Jr. in the amount of \$2223.35 representing overbid on tax sales redeemed July 1994 and payable from General Account (General County)

5898 Order that warrant issue to Valley Bank in the amount of \$7230.65 representing interest due on fire department notes and payable from General Account (Fire Rebate Fund)

Order that warrant issue to Valley Bank in the amount of \$117.40 representing interest due on fire department notes and payable from General Account (Fire Protection Fund)

ORDER RECEIVING BUDGET AMENDMENTS FOR THE MONTH OF AUGUST 1994

LEFLORE COUNTY

FUND	ACCOUNT	ORIGINAL BUDGET	AMENDMENT	AMENDED BUDGET	REASON FOR AMENDMENT
General County	State Civil Defense	18.000.00	1.500.00	19.500.00	Unbudgeted Revenue
	Criminal Justice Grant	1,225.00	875.00	2,100.00	
	Reimb-Family & Children Services	18,150.00	3,000.00	21,150.00	
	Reimb-Region 3-DHS	46,000.00	8,500.00	54,500.00	
	City Reimbursement-Inmate Meals	60,000.00	5,000.00	65,000.00	
	Interest Earnings	50,000.00	7,000.00	57,000.00	Unbudgeted Revenue
	Rental Income	112,131.42	12,000.00	124,131.42	_
	Reimb-Court Costs-Other Counties	73,000.00	12,000.00		_
	Miscellaneous	13,027.04	750.12	13,777.16 U	
	Insurance Proceeds	3,709.00	3,300.00	7,009.00   U	
	Interfund Transfers	124,072.00	7,269.11	131,341.11	-
	Total General Co. Revenue Amends.		61,194.23		
General County	County Administrator				
	Personal Services	69,392.00	(1,000.00)	68,392.00 A	Amend to other category
	Consumable Supplies	4,290.00	1,000.00	5,290.00	
	Total County Administrator Expend. Amends.		0.00		
General County	Circuit Court				
	Personal Services	146,367.00	14,870.00	161,237.00	Unbudgeted Expenditures
	Total Circuit Court Expend. Amends.		14,870.00		
General County	Lunacy Court				
	Personal Services	14,800.00	4,450.00	19,250.00	Unbudgeted Expenditures
	Contractual Services	21,200.00	3,500.00	24,700.00	Unbudgeted Expenditures
	Total Lunacy Court Expend. Amends.		7,950.00		
General County	Sheriff				
	Personal Services	428,176.00	10,910.00	439,086.00	Unbudgeted Expenditures
	Contractual Services	24,990.00	8,000.00		
	Consumable Supplies	54,300.00	19,000.00		
	Total Sheriff Expend. Amends.		37,910.00	•	

BUDGET AMENDMENTS

AUGUST I 994

# BUDGET AMENDMENTS

7.00   3,862.00   Unbudgeted Expenditures   7.00   4,183.00   Amend to Other Category   0.00   138,947.00   Amend to Other Category   0.00   92,712.42   Unbudgeted Expenditures   0.00   10,500.00   Amend to Other Category   0.00   10,500.00   Amend to Other Category   0.00   13,953.82   Unbudgeted Expenditures   0.00   110,00   Unbudgeted Expenditures   0.00   29,400.00   Amend to Other Category   0.00   29,400.00   Amend to Other Category   0.00   138,685.00   Amend to Other Category   0.00   138,685.00   Unbudgeted Expenditures   0.00		140,897.00 4,250.00 0.00	Consumable Supplies Capital Outlay	
13 28 2	52	140,897.00 4,250.00	Consumable Supplies	
13 28 2 1	2 6	140,897.00	- Clocking Octaioco	
28 22 4 4 5	<u>s</u>		Derconal Services	
28 22 4 4 5	<u>8</u>		E911	E911
	64			
28 2 4 4 5			TOTAL GEN. CO. EXPEND. AMENDS.	
			iolai iile Ilaiis. Expello: Alliellos.	
		100,000.0	Total let Trans Expend Amends	
		288 306 04	Interfund Transfers	Control of Courts
			Interfund Transactions	General County
			Total Advertising Co. Res. Expend. Amends.	
		29,500.00	Grants, Subsidies & Allocations	
		10.00	Contractual Services	
			Advertising County Resources	General County
	֡			
			Total Soil Conservation Expend. Amends.	
	265.82	13,688.00	Personal Services	
			Soil Conservation	General County
	-			
4			Total Recreation Expend. Amends.	
1 1 1 1 1 1 1 1 1 1 1 1 1 1 1 1 1 1 1 1		15,500.00	Grants, Subsidies & Allocations	
3,862.00 4,183.00 136,947.00 92,712.42	5,000.00	0.00	Consumable Supplies	
3,862.00 4,183.00 136,947.00 92,712.42			Recreation	General County
3,862.00 4,183.00 136,947.00 92,712.42	0.0		ioda Ciric Califel Capalla, Allialias.	
3,862.00 4,183.00 136,947.00	Ť	24.210,20	Tabl Chin Control Connect Amondo	
3,862.00 Un 4,183.00 Am	(00.00)	13/,64/.00	Personal Services	
3,862.00 Un 4,183.00 Arr			Civic Center	General County
3,862.00 Un 4,183.00 Am	0.0		iolai Callillodines Distrib. Experia. Allieras.	
3,862.00 Un		4,200,00	Contractual Services	
		3,845.00	Personal Services	
			Commodities Distribution	General County
96			,	
			Total Health Department Expend. Amends.	
192,038.89		191,467.00	Grants, Subsidies & Allocations	
39) 2,854.11 Amend to Other Category	(571.89)	3,426.00	Personal Services	
			Health Department	General County
T AMENDED BUDGET REASON FOR AMENDMENT	AMENDMENT .	ORIGINAL BUDGET	ACCOUNT	DND

PAGE 2

LEFLORE COUNTY

AUGUST I 994

LEFLORE COUNTY

# BUDGET AMENDMENTS

	19,169.11		Total CDBG Expend. Amends.	
157,269.11 Transfer to General Co.		150,000.00	Transfers Out	
115,006.00 Unbudgeted Expenditures			Consumable Supplies	
52,489.00 Unbudgeted Expenditures	3,700.00		9-037-Pf-01	2-113
			BG CDBG	CDBG
•				
	19,169.11			
92,191.43 Trans from Road & Gen. Co.		l	2-1139-037-Pf-01   Transfers in	2-113
239,977.68 Amend to Other Category	20,022.32) 2:	260,000.00 (2	BG CDBG Grant Funds	CDBG
	0.00		Total CDBG Expend. Amends.	
ç		0.00		
29,566.00 Amend to Other Category	(40.00)	29,606.00	9-037-Un-01	2-113
			BG CDBG	CDBG
	6,470.00		Total Mapping & ReapprsI Expend. Amends.	
1,070.00 Unbudgeted Expenditures	870.00	200.00	Capital Outlay	
2,300.00 Unbudgeted Expenditures		2,100.00	Consumable Supplies	
ς		4,350.00	Contractual Services	
Ç	7,900.00	112,791.00	Personal Services	
			Mapping & Reapprsl   Mapping & Reapprsl	Mappi
			Total Data Processing Expend. Amends.	
45,000.00 Amend to Other Category	(14,600.00)		Contractual Services	
98,384.00 Unbudgeted Expenditures	14,600.00	83,784.00   1		
			Mapping & Reapprsl Data Processing	Марр
Г	16,470.00		Total M & R Revenue Amends.	
150.00 Unbudgeted Revenue	150.00	0.00	Land Redemption	
Ç	1,577.48	0.00	Copying and Reproduction	
63,242.52 Actual Beginning Balance	1,242.52	152,000.00 1	Mapping & Reapprsl   Estimated Beginning Balance	Марр
			Total Fire Rebate Expend. Amends	
73,302.65 Unbudgeted Expenditures	7,230.65	66,072.00	Debt Service	
			Fire Rebate Fire Rebate	Fire R
П				
70,637.65 Unbudgeted Revenue	7,230.65	63,407.00	Fire Rebate Ins. Premium Tax Distribution	Fire R
-				
BUDGET REASON FOR AMENDMENT	AMENDMENT AMENDED BUDGET	ORIGINAL BUDGET AME	ACCOUNT '	

AUGUST I 994

BUDGET AMENDMENTS

	ACCOUNT	ORIGINAL BUDGET	AMENDMENT	AMENDED BUDGET	AMENDMENT AMENDED BUDGET REASON FOR AMENDMENT
	*				
	Federal Funds	35,557.92	53,678.33	89,234.25	Unbudgeted Revenue
	Total Palusha Revenue Amends.		53,676.33		
	Palusha				
	Contractual Services	35,557.92	7,028.93	42,586.85	42,586.85 Unbudgeted Expenditures
	Capital Outlay	0.00	46,647.40	46,647.40	46,647.40 Unbudgeted Expenditures
	Total Palusha Expend. Amends.		53,676.33		
ges	Sales Income	0.00	25,793.02	25,793.02	25,793.02 Unbudgeted Revenue
	Total Road & Bridges Rev. Amends.		25,793.02		
ges	County Unit Road				
	Personal Services	1,013,566.00	(20,000.00)	993,566.00	993,566.00 Amend to Other Category
	Contractual Services	194,080.00	20,000.00	214,080.00	214,080.00 Unbudgeted Expenditures
	Transfers Out	70,200.00	25,793.02	95,993.02	95,993.02 Transfer to CDBG
	Total Roads & Bridges Expend. Amends.		25,793.02		
e	Proceeds-Sale of Bonds	0.00	1,500,000.00	1,500,000.00	1,500,000.00   Sale of Bonds
4	Total R&B Bond, S 1994 Revenue Amends.		1,500,000.00		
e	Road & Bridge Bond, S 1994				4
4	Personal Services	0.00	526.50	526.50	526.50 Unbudgeted Expenditures
	Contractual Services	0.00	243,200.00	243,200.00	243,200.00 Unbudgeted Expenditures
	Estimated Ending Balance	0.00	1,256,273.50	1,256,273.50	256,273.50 Unbudgeted Revenue
	Total R&B Bond, S 1994 Expend. Amends.		1,500,000.00		

PAGE 4

IT IS ORDERED THAT THE BOARD DO NOW ADJOURN UNTIL THE NEXT MEETING

IN COURSE.

(THIS PAGE LEFT BLANK INTENTIONALLY)

SEPTEMBER 1994	BOOK 139
CLAIM	PAGE
5905- 6374 Claims Docket	352
6375 Order approving claims docket except for certain stated claims	in 352
6376 Order receiving bids for the renovation of the municipal building located in Schlater, MS	354
6377 Order receiving no bids for the purchase or lease/purchase of one or more compressed air foam systems for the Leflore County Volunteer Fire Department	356
6378 Order receiving transcript of public hearing or proposed budget held on September 6, 1994	358
6379 Order adjudicating the final preparation and the adoption of the budget of estimated receipts and disbursements of Leflore County for the fiscal year ending September 30, 1995	ne nd 396
6380 Order levying county, school and other taxing district ad valorem taxes for the fiscal year 1994-1995	528
6381 Leflore County, Mississippi Tax Levy for 1994- 1995	532
Order receiving and approving application of Greenwood-Leflore-Carroll Economic Development Foundation for exemption from ad valorem taxes for real property	533
6383 Resolution providing for the transfer of certain fund balances as provided for by Section 27-105 367, MS Code of 1972 As Amended, Laws of 1983	
6384 Order approving official bond of Arthur Langley Deptuy Sheriff	539
6385 Order receiving recapitulation of assessments or real and personal property of Leflore County, Mississippi	542
6386 Order approving assistance in cost of acquiring new Christmas lighting for downtown business area	544

1 . •

SEPTEM	BER 1994 . BOOK	139
CLAIM	P	AGE
6387	Order approving acquisition of "civil" Justice Clerk program for the Justice Court Clerk's office	545
6388	Order approving payment of certain issuance costs in relation to \$530,000.00 General Obligation Public Improvement Bonds, Series 1994, Leflore County, MS	546
6389	Order allowing travel expense to be incurred by Gary Fulgham, Fire Coordinator	553
6390	Order receiving rural fire protection agreements between Leflore County and Town of Morgan City, City of Itta Bena, Town of Sidon, Town of Schlater, Money Volunteer Fire Department, Minter City Volunteer Fire Department, Phillipston Volunteer Fire Department	554
6391	Order receiving Resitution Center report for the month of August 1994	568
6392	Order receiving letter of resignation from Debbie Wells, Leflore County Mapping Department	570
6393	Order receiving communication from Department of Environmental Quality confirming issuance of Leflore County Solid Waste Landfill Operating Permit No. SW042001430	5.71
6394	Order receiving notice of intention of the Leflore County Board of Supervisors to receive bids for the purchase or lease/purchase of one or more compressed air foam systems for the Leflore County Volunteer Fire Department	582
6395	Order receiving notice of intention of the Leflore County Board of Supervisors to receive bids for the purchase of one or more used portable heart defibri- llator/monitors to be used by AMSTAT E.M.S.	583
6396	Order receiving proof of publication of Leflore County Delinquent Tax Sale	584
6397	Order that warrant issue to Jackson Construction Co. of Grenada, Inc. in the amount of \$27,896.80 representing pay request No. 7 for Allied Enterprises renovational payable from General Account (Vocational Rehabilitation)	n

• SEPTEMBER 1994

BOOK 139

CLAIM

PAGE

- 6398 Order that warrant issue to James W. Burgoon, Jr. in the amount of \$5,150.00 representing payment for services rendered in connection with \$530,000.00 General Obligation Public Improvement Bonds, Series 1994 and payable from General Account (GO Public Improvement Bonds, S 1994)
- 6399 Order that warrant issue to Commonwealth Publishing Co., Inc. in the amount of \$586.28 representing payment for legal advertising in connection with \$530,000.00 General Obligation Public Improvement Bonds, Series 1994 and payable from General Account (GO Public Improvement Bonds, S 1994)

613

6400 Order that warrant issue to Webb Franklin in the amount of \$500.00 representing payment for State's Bond Attorney fee in connection with validation of \$530,000.00 General Obligation Public Improvement Bonds, Series 1994 and payable from General Account (GO Public Improvement Bonds, S 1994)

613

- 6401 Order that warrant issue to Watkins, Ludlam and Stennis in the amount of \$6,267.92 representing payment for services rendered and expenses incurred in connection with the issuance of General Obligation Public Improvement Bonds, Series 1994 and payable from General Account (GO Public Improvement Bonds, S 1994)
- Order that warrant issue to Willis B. Brumfield in the amount of \$604.00 representing fees for filing, copying and certifying in relation to validation of \$530,000.00 General Obligation Public Improvement Bonds, Series 1994 and payable from General Account (GO Public Improvement Bonds, S 1994)
- Order that warrant issue to Valley Bank in the amount of \$180,000 representing payoff of principal balance of the Promissory Notes dated March 2, 1992, and payable from General Account (GO Public Improvement Bonds, S 1994) 613
- 6404 Order that warrant issue to Valley Bank in the amount of \$239.61 representing interest due on Promissory Notes dated March 2, 1992, and payable from General Account (Fire Protection) 613
- Order receiving tabulation of bids for the investment of \$960,000.00 GO Public Improvement Bonds, Series 1993 funds; \$331,000.00 GO Public Improvement Bonds, Series 1994 funds; and \$1,256,369.83 Road and Bridge Bonds, Series 1994 funds

514

. ·.

SEPTEMBER 1994 BC	JOK 139
CLAIM	PAGE
Order that warrant issue to Bank of Commerce in the amount of \$960,000.00 representing investment of GO Public Improvement Bonds, S 1993 funds in certificat of deposit until October 10, 1994 and payable from General Account (GO Public Improvement Bonds, S 1993	
Order that warrant issue to Bank of Commerce in the amount of \$331,000.00 representing investment of GO Public Improvement Bonds, S 1994 funds in certificat of deposit until October 10, 1994 and payable from General Account (GO Public Improvement Bonds S 1994)	
6408 Order that warrant issue to Bank of Commerce in the amount of \$1,256,369.83 representing investment of Road and Bridge Bonds, S 1994 funds in certificate of deposit until October 10, 1994, and payable from General Account (Road & Bridge Bonds, s 1994)	of 615
6409 Order that warrant issue to Leflore County Schools in the amount of \$78,568.52 representing homestead exemption reimbursement and payable from General Account (County School Maintenance)	615
6410 Order awarding contract for renovation of municipal building located in Schlater, Mississippi	617
6411 Emergency order authorizing Chancery Clerk to negotic contract to provide for cover material sufficient to close landfill at Itta Bena	
6412 Order receiving Declaration of Intent of Leflore County Board of Supervisors in re: Public Employees Retirement System	623
6413 Order receiving approved Interlocal Agreement establishing Drug Task Force	625
. BC	OOK 140
	PAGE
6414 Order receiving abstract of mentoring program for juveniles	1
6415 Order receiving bylaws of Delta Correctional Pacility Authority	. 8
6416 Order receiving statement from Trustmark National	14

.

SEPTEMBER 1994 BOOK 140 CLAIM PAGE Order that warrant issue to Leflore County Economic Development Project No. @-1139-037-ED-IF93 in the amount of \$1,800.57 representing program income transfer from previous project and payable from General Account (CDBG Project No. 6-99-037-C9-01) Order that warrant issue to Leflore Credit Bureau and Collections Agency, Inc. in the amount of \$841.27 representing payment for fees for collection of Justi Court fines and payable from General Account (Justice 6418 Court) Order that warrant issue to Broussard, Bush & Hurst in the amount of \$ 81,287.00 representing payment for MASTRS policy for the period September 1, 1994 through September 1, 1995 and payable from General Account (General County Administration) 6419 Order that warrant issue to Peoples Bank & Trust in the amount of \$59,452.00 representing payment for MASTRS policy for the period September 1, 1994 through September 1, 1995 and payable from General Account (General County Administration) 6420 6421 Order receiving bids and awarding contract for the renovation and repair of interior office space located in the Leflore County Courthouse in Greenwood, MS 6422 Order of Board of Supervisors, Leflore County in re: underwater bridge inspections 21 6423 Order of the Board of Supervisors, Leflore County in re: bridge no. 35 located on county road no. 273 22 Order of the Board of Supervisros, Leflore County in re: collapsed bridge structure on county road no. 55 Order approving Change Order No. 2 to J. J. Ferguson Sand and Gravel in re: contract no. LC-CR 507 & 523 6425 Order approving purchase of one side mounted hydraulic cutter for Leflore County Unit System 6426

6427 Order approving Revised Solid Waste Management Plan

Order receiving Yazoo Mississippi Delta Joint Water Management District report for the month of August · ŧ

SEPTEN	1BER_ 1994	воок	140
CLAIM		P	AGE
6429	Order receiving reduction of assessment as finally approved by the State Tax Commission		3 5
6430	Order receiving Greenwood Leflore Airport reports for the months of August 1994 and September 1994	;	37
6431	Order receiving Proof of Publication of order adjudicating the final preparation and the adoption of the budget of estimated receipts and disbursement of Leflore County for the fiscal year ending 9/30/	nts	44
6432	Order receiving disbursements of the Board of Supervisors, Leflore County, Mississippi for the month August 1994	οf	4.5
6433	Order receiving Red Cross report for the month of August 1994	ı	<b>4</b> 6
6434	Order that warrant issue to Leflore County Schools the amount of \$16,513.37 representing school's sha of privilege tax distribution and payable from Gen Account (Privilege Tax Distribution)	re eral	9
6435	Order that warrant issue to City of Greenwood in tamount of \$25,563.52 representing share of privile tax distribution for the city in the amount of \$11,043.14 and for separate school in the amount of \$14,520.38 and payable from General Account (Privi Tax Distribution)	ge f lege	· • 9
6436	Order that warrant issue to City of Itta Bena in tamount of \$88.02 representing city's share of privatax distribution and payable from General Account (Privilege Tax Distribution)	ilege	÷ .
6437	Order that warrant issue to State Treasurer in the amount of \$11,358.00 representing assessment colleand payable from General Account (State Assessment	ction	ns 49
6438	Order that warrant issue to Administrative Office Courts in the amount of \$3626.60 representing net for court reporters as mandated by House Bill 548, effective August 1, 1993, and payable from General Account (General County)	pay	49
6439	Order that warrant issue to Administrative Office Courts in the amount of \$3283.97 representing grostogether with fringe benefits for court administrates mandated by Senate Bill 3096, effective July 1, and payable from General Account (General County)	s pay tors 1994	

SEPTEMBER 1994

BOOK 140

ODATH
-------

PAGE

- 07der that warrant issue to L. C. Andrews in the amount of \$1040.00 representing payment for service of process for Justice Court for the month of September 1994 and payable from General Account (Constable Clearing)
- 6441 Order that warrant issue to Horace Nash in the amount of \$1070.00 representing payment for service of process for Justice Court for the month of September 1994 and payable from General Account (Constable Clearing)
- 6442 Order that warrant issue to Norman Smith in the amount of \$1015.00 representing payment for service of process for Justice Court for the month of September 1994 and payable from General Account (Constable Clearing)
- Order that warrant issue to Curtis Underwood in the amount of \$25.00 representing payment for performing marriage ceremony and payable from General Account (Justice Court)
- 6444 Order that warrant issue to Johnny Collins in the amount of \$25.00 representing payment for performing marriage ceremony and payable from General Account (Justice Court)
- 6445 Order that warrant issue to Larry Neal in the amount of \$25.00 representing payment for performing marriage ceremony and payable from General Account (Justice Court)
- Order that warrant issue to Trustmark National Bank,
  Jackson, MS in the amount of \$68.20 representing fees
  due on Hospital Improvement Bonds dated April 1, 1972
  and payable from General Account (Hospital Improvement
  B & I)
- 6447 Order that warrant issue to MS Delta Community College in the amount of \$13,085.13 representing maintenance advalorem collections and payable from General Account (MDCC Maintenance)
- 6448 Order that warrant issue to MS Delta Community College in the amount of \$6,542.56 representing building advalorem collections and payable from General Account (MDCC Building) 51
- 6449 Order that warrant issue to MS State University in the amount of \$6,019.17 representing advalorem collections and payable from General Account(Agriculture Research) 51

SEPTEM	IBER 1994	воок 140
CLAIM		PAGE
6450	Order that warrant issue to MS Firefighters' Burn Center in the amount of \$1,632.56 representing advacellections and payable from General Account (Burn Center)	alorem 51
6451	Order that warrant issue to Leflore County General Account-GO Refunding Bond and Interest, Series 1994 the amount of \$10,399.64 as authorized and provided in order of the Board of Supervisors dated September 1994 and payable from General Account (Civic Center Bond and Interest)	i for er 6,
6452	Order that warrant issue to Leflore County Drainage Improvements Account in the amount of \$20,908.18 representing county's 44% share of Request No. 15 on CDBG Project #2-1139-037-PF-01 and payable from General Account (Road Fund)	
6453	Order that warrant issue to Leflore County Drainage Improvements Account in the amount of \$1,325.59 representing county's 44% share of Request No. 15 on CDBG Project #2-1139-037-PF-01 and payable from General Account (General County)	
6454	Resolution authorizing and approving execution of and equipment lease-purchase agreement with First Continental Leasing, a Division of Bank of Miss. for the purpose of lease-purchase certain equipment	53
6455	Order requesting the Delta Correctional Facilit Aut to execute due diligence as they proceed with the construction of the prison facility in Leflore Cour and make every effort to see that local contractors local workers are employed to construct the facilit	nty s and
6456	Order receiving proof of publication of resolution providing for the transfer of certain fund balances as provided for by Section 27-105-367, MS Code of 1972 as Amended, Laws of 1983	5 57
6457	Order receiving proof of publication of disbursement of the Board of Supervisors, Leflore County, Miss. for the month of July 1994	nts 58
6458	Order receiving proof of publication of disbursement of the Board of Supervisors, Leflore County, Miss. for the month of August 1994	nts 59
6459	Order receiving statement from Sunburst Bank, Green for the month of August 1994	boown 60

SEPTEMBER 1994

BOOK 140

CLAIM

PAGE

6460-

- Order regarding issuance of warrants relative to county appropriations and withholdings for the month of August 1994 payable in September 1994
- 6489 Order that warrant issue to First Continental Leasing in the amount of \$3524.04 representing first rental in advance on computer hardware, software and maintenance and payable from General Account (Data Processing) 64
- Order that warrant issue to Leflore County General
  Account-Road Fund in the amount of \$4696.00 representing
  reimbursement for Jerry Smith's salary and fringe
  benefits as deputy that was paid from road fund from
  October 1993 through September 1994 due to inability
  to split his salary in computer and payable from General
  Account (Sheriff's Department)
- 6491 Order that warrant issue to Franklin D. Abraham in the amount of \$178.74 representing overbid on tax sales redeemed August 1994 and payable from General Account (General County)
- 6492 Order that warrant issue to Henderson Investments, Inc. in the amount of \$893.25 representing overbid on tax sales redeemed August 1994 and payable from General Account (General County)
- 6493 Order that warrant issue to Pat N. Jemison, Jr. in the amount of \$2248.16 representign overbid on tax sales redeemed August 1994 and payable from General Account (General County)
- 6494 Order that warrant issue to Mort Jordan in the amount of \$636.67 representing overbid on tax sales redeemed August 1994 and payable from General Account (General County)
- 6495 Order that warrant issue to Charles Lo in the amount of \$399.56 representing overbid on tax sales redeemed July and August 1994 and payable from General Account (General County)
- 6496 Order that warrant issue to City of Greenwood in the amount of \$975.00 representing county's one-half share of Greenwood-Leflore Airport Runway Extension expense and payable from General Account (General County Administration)

SEPIEM	BER 1994 BOOK 14	· O
CLAIM	PAG	E
	Order that warrant issue to Leflore County General Account-General County Fund in the amount of \$116,745.14 representing transfer of escrow funds as budgeted and payable from General Account (Escrow Fund)	5
	Order that warrant issue to MCBA in the amount of \$114,063.00 representing payment for computer equipment and payable from General Account (Computer 1994)	5
	Order that warrant issue to Data Systems Management, Inc. in the amount of \$13,050.00 representing payment for computer equipment and services and payable from General Account (Computer 1994)	5
•	Order that warrant issue to Leflore County General Account-Landfill Development Fund in the amount of \$73,136.07 representing transfer and payable from General Account (General County)	5
•	Order that warrant issue to Leflore County General Account-E911 Emergency Communications Fund in the amount of \$175.35 representing transfer and payable from General Account (General County)	5
	Order that warrant issue to Circuit Clerk Juror Account in the amount of \$1193.50 representing transfer for juror warrants and payable from General Account (General County)	
•	Order that warrant issue to Leflore County General Account-Bank of Commerce in the amount of \$2,277,351.41 representing transfer of General Account funds from Deposit Guaranty National Bank, Greenwood and payable from Leflore County General Account	5
	Order receiving inventory of Leflore County, Miss. as of September 30, 1994	6
	Order receiving budget amendments for the month of September 1994 43	1

.

STATE OF MISSISSIPPI COUNTY OF LEFLORE

BE IT RESOLVED that this the first meeting of the Board of Supervisors of Leflore County, Mississippi, was held on the Tuesday, the first Monday being a legal holiday, and the 6th day of September, 1994, the same being the time and place for holding said meeting when there were present Dr. William J. Stewart, President of said Board and Supervisor from District Three; Phillip B. Wolfe, Supervisor from District One; AlixaHisor Sanders, Supervisor from District Four; James M. Hooper, Jr. . Supervisor from District Five; Willis B. Brumfield, Clerk of the Board; James W. Burgoon, Jr., Attorney for the Board; and Ricky Banks, Sheriff, and the agenda for said meeting to-wit:

PHILLIP B. WOLFE, Det. 1 GREENWOOD, MS

ROBERT E. MOORE, Dist. 2 GREENWOOD, MS

JAMES M. HOOPER, JR., Dist. 5, Vice-Pre SIDON, MS

**BOARD OF SUPERVISORS** 

LEFLORE COUNTY

POST OFFICE BOX 1468 GREENWOOD, MISSISSIPPI 38935-1468

> TELEPHONE (601) 455-3904 FAX (601) 455-7965

WILLIS B. BRUMFIELD, Clerk

REGULAR MEETINGS EACH MONDAY AT 4:00 P.M.

LEFLORE COUNTY BOARD OF SUPERVISORS AGENDA SEPTEMBER 6, 1994

4:00 P.M.

Bid Opening for the following:

- a) Renovation of the Municipal Building
- located in Schlater, Mississippi. One (1) or more Compressed Air Foam Systems for the Leflore County Vol-unteer Fire Department.

Budget Hearing.
(THE TIME ALLOWED FOR BUDGET HEARING IS ESTIMATED ONLY

THE BOARD SHALL ALLOW ADEQUATE TIME FOR THE HEARING TO GIVE TAXPAYERS THE OPPORTUNITY TO ASK QUESTIONS)

4:30 P.M. Application of Greenwood-Leflore-Carroll Economic Development Foundation for Tax Exemption from Ad ... Valorem Taxes for Real Property.

4:35 P.M. Resolution providing for the transfer of certain fund balances.

4:40 P.M. Approval of Official Bond for Arthur Langley as Deputy Sheriff for Leflore County.

### 6375 ORDER APPROVING CLAIMS DOCKET EXCEPT FOR CERTAIN STATED CLAIMS

It appearing to the Board of Supervisors of Leflore County, Mississippi, that the Claims Docket has been called and the claims passed on in the order of the entries and allowed or rejected, on due proof; and

It appearing to the Board that the Claims Docket specifies the name of each claimant, the number of the claim, the amount allowed, and on what account; and

It appearing to the Board that the President of the Board of Supervisors has checked the claims docket at the close of each day's business; and

It appearing to the Board that the claims hereinafter referred to, payment of which is directed, have been in all respects duly and legally audited, filed and entered in the Claims docket, passed upon and approved by the Board and the President hereof, all as required by law, and that said claims are lawful claims against the county and should be allowed and paid;

It is therefore ordered by this Board that the following claim numbers entered in the September Claims Docket, excepting therefrom no claims, be and the same are approved, allowed, and payment therefore authorized and directed as required by law.

FUND NAME	FROM	THROUGH
General County	5905	6200
EMS Grant	6201	6201
E911 Emergency Communications	6202	6210
Law Library	6211	6214

Temant

353

Sheriff's Narcotics	6215	6215	
Solid Waste	6216	6234	
Mapping and Reappraisal	6235	6258	
Fire Protection	6259	6284	
Juvenile Holding Center	6285	6285	
Public Works	6286	6286	
Vocational Rehabilitation	6287	6287	
Palusha Bayou Project	6288	6288	
Roads and Bridges	6289	6370	
Road & Bridge Bond Fund, S 1994	6371	6372	
Hospital Bond & Interest Sinking	6373	6373	•
Landfill Development Fund	6374	6374	

It is further ordered by the Board that no claims be continued. All members present voting "AYE". Ordered on this the 6th day of September, 1994.

PRESIDENT

6376

ORDER RECEIVING BIDS FOR THE RENOVATION OF THE MUNICIPAL BUILDING LOCATED IN SCHLATER, MISSISSIPPI

BE IT REMEMBERED that this Board of Supervisors has heretofore published its Notice of Intention to receive bids on this the 6th day of September, 1994 for the renovation of the municipal building located in Schlater, Mississippi, said publication having been made in the <u>Greenwood Commonwealth</u>, a local newspaper with general circulation in the area, said publication having been made in the manner and form as required by law and as evidenced by the Proof of Publication made a part of this order.

On motion made and duly seconded, and unanimously approved by the Board, it is hereby ordered that all bids received be taken under advisement for tabulation and recommendation by Charles M. Bowman, Jr., Architect. So ordered on this the 6th day of September, 1994. It is noted that Supervisor Moore was absent and not voting.

#### PROOF OF PUBLICATION

## NOTICE OF INTENTION OF THE LEFLORE COUNTY BOARD OF SUPERVISORS TO RECEIVE BIDS

The Leftore County Board of Supervisors, Greenwood, Mississippl, requests your firm bid for the renovation of the Municipal Building located in Schlater,

Sealed bids will be received by the Laftere County Board of by the Laftere County Board of the Leftere County Counthouse located in Greenwood, Misaissippi until 4:00 P.M., Tuesday, September 6, 1994, at which time they will be publicly opened and read. The Owner reserves the right to walve any informalities and to accept on elect any of all bids.

Bids will be on a tump surbasis and include all general work and alte work. Bids shall be based on the material brands and performance standarts executive.

Bid documents will be available at the office of Bowman and Bowman, Ltd. — 608 Tallahatchle Street — Greenwood, Mississippi 38930. A deposit of \$50.00 will be required, made payable to the Architect. This deposit shall be retunded upon the return of each complete set in good condition within 10 days after the bids have been connect.

All prime bidders must be licensed in the State of Mississippl.

Bidder shall carefully examine the site to determine the setual conditions of the work to be performed. Submission of a bid shall constitute acceptance by the bidder of existing site conditions as a part of the social present for this work.

Bid security shall be a certified check or bid bond issued by a surely licensed to do business in the State of Mississippi. Bid bond or check shall be made payable to the Owner in the amount of five percent (5%) of the bid amount. The successful bidder's security will be retained for a period of thirty (30) days or until a contract has been executed and payment and performance bonds have been signed and delivered. The Owner reserves the right to retain the security of the next low bidder until a contract has been executed or until thirty (30) days after the bid opening. All other bid security will be returned upon demand.

"The Standard Form of Agreement Between Owner and Contractor where the Basis of Payment is a Stiputated Sum," AIA Document A101, latest edition, will be the form used as a contract for this work.

A performance bond in the amount of 100% of the contract sum will be required. Performance/Labor Material A311, latest edition, will be the form used as a Performance

Given by order of the Board of Supervisors on the 1st day of August, 1994.

> A/Becky M. Kwong BECKY M. KWONG, PURCHASING AGENT LEFLORE COUNTY, GREENWOOD, MS August 4 & 11, 1994

#### STATE OF MISSISSIPPI. CITY OF GREENWOOD, LEFLORE COUNTY

The state of the s

Before me. Pam Downing , a Notary Public,
of said County, personally appeared Beth Henderson Clerk of the Greenwood Commonwealth, a newspaper published in Leflore County, who, on oath, stated that the notice attached hereto was
published in said newspaper for 2 times, beginning
8-4 1994, and ending 8-11-94
1994, in the following issues, to-wit:
Vol. 98 No. 184 Dated 8-4 1994
Vol. 98 No. 190 Dated 8-11 194
VolNo
VolNo19
VolNo Dated19
VolNo
Printer's Fee \$ Clerk's Fee Clerk's Fee Clerk's Fee Clerk
Sworn to and subscribed before me, this day of
August) 1994
Lanelale Mubroscino
My Commission Expires Sept. 24, 1995 Notary Public

6377 ORDER RECEIVING NO BIDS FOR THE PURCHASE OR LEASE/PURCHASE OF ONE OR MORE COMPRESSED AIR FOAM SYSTEMS FOR THE LEFLORE COUNTY VOLUNTEER FIRE DEPARTMENT

BE IT REMEMBERED that this Board of Supervisors has heretofore published its Notice of Intention to receive bids on this the 6th day of September, 1994 for the purchase or lease/purchase of one ore more Compressed Air Foam Systems for the Leflore County Volunteer Fire Department, said publication having been made in the Greenwood Commonwealth, a local newspaper with general circulation in the area, said publication having been made in the manner and form as required by law and as evidenced by the Proof of Publication made a part of this order.

There being no bids received, on motion made by Supervisor Wolfe, duly seconded by Supervisor Hooper and unanimously approved by those members in attendance, it is hereby ordered that the Purchase Clerk be authorized to readvertise for purchase or lease/purchase of said air foam systems. So ordered on this the 6th day of September, 1994. It is noted that Supervisor Moore was absent and not voting.

#### PROOF OF PUBLICATION

NOTICE OF INTENTION OF THE LEFLORE COUNTY BOARD OF SUPERVISORS TO RECEIVE BIDS

tore County Courthouse, P.O.

8165, Greenwood, Mississippi
38935-8165 or by calling (801)
483-1849, Sealed bids should be plainly,
marked "BID". Bids should be
filled with the Chancery Clerk's
office in the Leflore County
Courthouse, P.O. Box 1488,
Greenwood, Mississippi
38935-1488,
Greenwood, Mississippi
38935-1488,
Greenwood, Mississippi
38935-1489,
Fach bidder proposing a
lease purchase of said Compressed Air Foam System shall
state the purchase price in cash!
separately and the funding for said lease purchase for a term
of skyt (60) months.
The Board of Supervisors
may seek written competitive bids for the funding of the lease purchase from third parties
other than the vendor after the 2
bids are opened. Any such servisors

August 11 & 18, 1994 /1

STATE OF MISSISSIPPI. CITY OF GREENWOOD, LEFLORE COUNTY Before me, Pam Douning

the said of the sa

of said County, personally appeared Reth Hencerson Clerk of the Greenwood Commonwealth, a newspaper published in Leflore County, who, on oath, stated that the notice attached hereto was

published in said newspaper for\_

Aug. 11 1994, and ending Aug. 18

19 94 in the following issues, to-wit:

Dated August 18 1994 Vol. 98 No. 190

Vol. 98 No. 196 1994

andale

My Commission Expires Sept. 24, 1995

ORDER RECEIVING TRANSCRIPT OF PUBLIC HEARING ON PROPOSED BUDGET HELD ON SEPTEMBER 6, 1994

LEFLORE COUNTY BOARD OF SUPERVISORS

PUBLIC HEARING ON PROPOSED BUDGET

BOARD MEMBERS IN ATTENDANCE

PHIL WOLFE

JAMES HOOPER

DR. WILLIAM STEWART

WILLIS BRUMFIELD

ALIX SANDERS

(The public hearing was held in the Board of Supervisors' meeting room at the Leflore County Courthouse, Greenwood, Mississippi, on Tuesday, September 6, 1994, beginning at 4:00 P.M.)

IM C-100 - LASER REPORTERS PAPER & MFG. CO. 800-626-631

prior to the meeting.

 (The meeting was called to order and opened with an invocation by Dr. Stewart, President of the Leflore County Board of Supervisors. Following the opening of bids, the public hearing was begun as follows, to-wit:)

R

 BY DR. BRUMFIELD: Dr. Stewart, the next item is the public hearing on the county budget. The notice of the hearing has been published in the Greenwood Commonwealth in the manner and form required by law. I have the proof of publication and the wording of the publication is as set forth in the statute enacted by the Legislature in the Spring session, and I see some persons that have expressed an interest in it at times

So, we can commence with it, I have some sheets, if anyone would like to ask questions. I will make some general statements and then we can go from that to more specific items.

The budget for the new year, proposed budget for the new year, would provide for an increase in ad valorem taxation of .87 mills for those persons that live inside the City of Greenwood.

If you live in the rural area of the county, outside of Itta Bena and outside of the City of Greenwood, the increase will be 1.06.

The millage rate for the county school system is down by 1.10. The increase in the rural area, that's different from the county school system is the millage of 1.29, which is a tax levee to retire

-ORM C-100 - LASER REPORTERS PAPER & MFG.

)

g

1

3

5

6 7

8

10 11

12 13

14

16 17

18 19

20 21

22 23

24 25

26 27

28 29 \$250,000.00 short term notes that were issued to defray the cost of solid waste disposal until the landfill is in place.

That increase is the only thing that is different. Other than that, the proposed increase is less than 1 mill for residents inside the City of Greenwood, a little more than 1% of increase.

The budget for the new year, not counting school budgets, is \$16,993,409.00. Of that approximately \$17,000,000.00, of that, 7.7 million comes from ad valorem taxation, less than half of the budget. \* .

The increases are rather specific, proposed increases. .44 mills for raising approximately \$50,000.00 to pay the cost of personal property reappraisal. That contract was \$50,100.00. .44 is the increase there to service that obligation.

.12 increase was levied by the Commissioners of the Yazoo Mississippi Delta Joint Water Management District. They have independent taxing authority. The Board of Supervisors does not levee that tax. The Tax Collector collects it and submits it directly to the Water Management Board.

We have an increase from .5 to .62, and of the remainder there is a difference of .31, less than 1/3 mill.

In the sinking fund between those issues up and those issues down, a net difference is .3, which adds to a total of .87 increase, which, incidentally, is the smallest tax . . .

2

3

4 5

6

7

Я 9

10

11 12

13

14

15 16

17 18

19

20

21

22

23

25 26

27

28

29

REPORTERS PAPER & MFG. CO. LASER FORM C-100

)

BY MR. HOOPER: What did the sinking fund wind up with, .3, with an increase of .3?

BY MR. BRUMFIELD: An increase of .3, .31.

In the sinking fund, that's utilizing \$30,000.00 in annual rental receipts that we will receive from our contract with the Department of Corrections for their use of the County Restitution Center. And we pledged that \$30,000.00 to retire the debt incurred in the renovation and building across the street that is being prepared for a juvenile holding facility.

\$193,000.00 will be received by the County from State Aid Road Department this next year, and our county, is fortunate to receive that money to retire bonds issued prior to July 1, 1994, for bridge repair. So there will be no ad valorem taxation for that amount of money, \$193,00.00.

And then \$75,000.00 from the sale of land in the Industrial Park on the Roland tract of land which is jointly owned by the City and the County. And if that sale goes through, as it was discussed during budget preparation time, that will go into the sinking fund to retire that obligation in the coming year, the note that will be due on that, principal and interest on that note.

So that the net effect of change for the new year is less than 1 mill, .44 for personal property reappraisal and .12 increase for the Water Management District, and .31 for debt services, long term bonds.

And that is the only increase.

BY DR. STEWART: Any questions?

BY MR. ANDERSON: Mr. Chairman, how much does 1 mill bring in in Leflore County?

BY MR. BRUMFIELD: A little over \$100,000.00.

BY MR. ANDERSON: How much proposed, overall, did you say it would be, how many mills?

BY MR. BRUMFIELD: Less than 1 mill, .87. Less than 1 mill.

BY MR. ANDERSON: How much new money is that going to bring in?

requirements, that new property that has never been assessed before, new construction from last year, the purposes of the county budget that will be funded from ad valorem taxation, will be a total of about \$200,00.00. That's for all purposes, schools, debt retirement for picking up garbage in the county, and everything. But, in the general county area, where that .87 mill increased is levied, less than \$100,000.00. \$44,000.00 --- I mean, \$50,100.00 for the personal property reappraisal; .12 mills, which is about \$156,000.00 for the Water Management District, and about \$40,000.00 for debt retirement, or about \$100,000.00, a little less, is the increase countywide.

BY MR. ARANT: How much more money is coming in on this proposal than what you have got to have?

BY MR. BRUMFIELD: About \$200,000.00 in ad valorem expenditures more than last year.

JAM C-100 - LASER REPORTERS PAPER & MFG. CO. 800-626-6313

 $$\operatorname{\mathtt{BY}}$  MR. ARANT: What is the millage rate in Leflore County?

明治主持機能

BY MR. BRUMFIELD: If you live in the City of Greenwood, in the present year, 65.9. For the proposed new year, it is proposed to be 66.77.

The county school tax last year was 42.6. In the new year, it is proposed to be 41.5, and the only other difference would be for those persons who live outside of Greenwood and outside of Itta Bena, where the county picks up their garbage and we do not send monthly statements or monthly billing, there is a 1.29 mill increase there, for solid waste disposal. So that the total tax, if you live in Itta Bena, or if you live outside of Itta Bena and outside of Greenwood, would be 113.5 in the present year and 114.56 in the new year, for an overall increase of 1.06. That would include the tax levee for solid waste disposal.

BY MR. ARANT: In other words, y'all are proposing to raise \$200,000.00?

BY MR. BRUMFIELD: There would be an increase of about that much more money, yes, sir.

BY MR. ANDERSON: Well, I found there is always a lot of fat in the budget. Isn't there some place where y'all can cut down on that.

 $\ensuremath{\mathtt{BY}}$  MR. ARANT: It is always easier to spend the other man's money.

BY MR. BRUMFIELD: Well, with public money, it is all somebody else's money.

BY MR. ARANT: I know it is.

BY MR. BRUMFIELD: But, there have been tremendous decreases but there have also been increases in certain budgets, and for reasons that the Board felt was justifiable.

BY MR. SCALES: My question is that, I will put it this way: Is it on record that y'all will look at any other areas where you could decrease taxes before you increase taxes?

BY MR. BRUMFIELD: Yes, sir.

BY MR. SCALES: It is on the record?

BY MR. BRUMFIELD: A record, including a film of this conversation is being made at this time, and the Board, for instance, in general county, the total of the entire general county operation was cut \$21,000.00. Now, within that area, some were cut as much as \$112,000.00, \$90,000.00, some departments. Some departments were increased \$140,000.00, but there was justification for both the increase and decrease.

And of a budget that last year was over five and a half million, it is \$21,000.00 less this year than last year, which is a very small per cent of change, whether up or down, but there was some significant reductions in the five and a half, 5.6 million dollar general county budget last year. But there were some increases also. But, as I said, things that were justifiable in both cases.

BY MR. HENDERSON: How long has it been since you had an increase in millage?

2

3

4 5

6

7

8 9

10

11 12

13

14

15

16 17

18 19

20

21 22

23

24

25

26

27

28

29

BY MR. BRUMFIELD: Last year.

BY MR. HENDERSON: You increased it last year? How much did you increase it then?

BY MR. BRUMFIELD: I would have to go back, Jimmy, and look. As I recall, it was . . . I would have to go back and look at it. I didn't bring those figures with me.

BY MR. HENDERSON: Have you compared the millage, total millage with other counties, surrounding counties?

BY MR. BRUMFIELD: No, sir. We only govern in this county. I don't know what their circumstances are.

BY MR. HENDERSON: I thought you might like to know what other counties millage was running.

BY MR. BRUMFIELD: No, sir.

BY MR. HENDERSON: I own property in four other counties, three other counties, rather. They are close by, Grenada, Oktibbeha and Hinds, and Washington County. Leflore is 26% higher than Washington County. They have a total of 52.20 mills in Washington County. That's the highest one I have to make a comparison with. It is 41% higher than Grenada. Grenada County is 19.45 mills less. Oktibbeha County, it is 73% high-And Hinds county is 105, more than twice. I thought you might like to know that.

BY MR. BRUMFIELD: In each county there are circumstances that affect their revenues differently. For instance, in this county, the budget that we are

LASER

)

1 2

3

5 6

7

8 9

10

11 12

13 14

15

16 17

18 19

20

21 22

> 23 24

25

26 27

28

talking about, less than half that budget comes from taxation. 16.9 million and less than 8 comes from taxation in this county. Now, in other counties, perhaps they are receiving other benefits. In counties that have rather large municipalities, a large area that the county funds, perhaps, here, is funded by Hinds County municipalities. The City, perhaps has an effect. Perhaps in Washington County they have sources of revenue that this county does not have. Perhaps the casino boats, I don't know.

BY MR. HOOPER: Every county he named is having more growth than this county, too.

BY MR. BRUMFIELD: As far as making comparisons, after I got through comparing it, I still, other than making an interesting observation, that would have no bearing upon the operation of the circuit court of this county, the jail or the number of miles of road in this county, or the bridge construction project that is under way, because I don't know what they are doing there and what their circumstances are. I know what our needs are.

BY MR. ARANT: If I remember correctly, and I could be wrong in my figures, but back about 1990, our millage was considerably less than what it is right now. Do you remember the figures?

BY MR. BRUMFIELD: I have all that over in the office.

BY MR. ARANT: James, you remember us talking about all that?

2

3

5

6 7

8

10

11

12

13

14

15 16

17

18

19

20 21

22

23 24

25

26

27

28

367

800-626-6313

(Mr. Brumfield calls for additional records) BY MR. BRUMFIELD: Keep in mind, Mr. Arant, the laws change that govern how property is assessed. BY MR. ARANT: I understand.

BY MR. BRUMFIELD: And if the funding level is to remain, say, fairly constant in a department there cannot be budgeted for control. For instance, there are some agencies of the county that the Board funds, but they don't control the budget. And so, if, the Legislature or the Tax Commission has a tremendous decrease in the assessed value of farm land, if you are to fund at the same level, schools and libraries and debt service on outstanding bonds issued for the hospital or for whatever purpose, or for the junior college at Moorhead, you raise the millage and you bring in the same dollars. That happens and it happens regularly because assessed value of farm land went down again this year.

BY MR. ARANT: When was our last reappraisal? BY MR. BRUMFIELD: It was completed in '85. BY MR. ANDERSON: That's not the city, is it? BY MR. BRUMFIELD: The county and the city. BY MR. HENDERSON: In 1985 you added considerably more on the tax rolls.

BY MR. BRUMFIELD: Right. There have been very few decreases. I mean increases. There have been a lot of decreases in assessments since then. In '92, the millage rate was 64.65, for instance, and in '93,

REPORTERS PAPER & MFG. CO.

- 1	0,010.
3	year.
4	
5	total,
6	
7	'90?
8	
9	page.
10	county
11	
12	start
13	
14	
15	rate,
16	
17	58.58
18	
19	you ha
20	28.
21	
22	
23	
24	aware
25	betwee
26	

28

29

BY MR. ANDERSON: Can you give us the total overall, because we have got to pay that 114 for last year.

BY MR. BRUMFIELD: Right. It would be 114.56 total, over all.

BY MR. ARANT: All right. How much was it in

BY MR. BRUMFIELD: Let me get back to my page. Okay. In 1992, it was 113.02, schools and county, 113.02. The next year, . . .

BY MR. ARANT: Let' go back to '90. Can you'tart with '90?

BY MR. BRUMFIELD: Sure.

BY MR. HENDERSON: And give it to us separate, too, the school and the part for the county.

BY MR. BRUMFIELD: Okay. In '90, it was 58.58, and the school was 35.62.

BY MR. ANDERSON: I thought for the schools you had to have special rules or something to go over 28.

BY MR. BRUMFIELD: To go over what?
BY MR. ANDERSON: 28 mills.

BY MR. BRUMFIELD: No, sir, not that I am aware of. The assessed value of the county went down between '91 and '92 by over a million dollars, also.

BY MR. HOOPER: As I started to say a few minutes ago, some of these counties you mentioned, Jimmy, they are having growth in real property where this one has been flat and reduced. And if you have

2

3

5

6

7

8

9

10

11 12

13

14 15

16

17 18

19

20 21

22

23

24 25

26

27

28 29

12

got a tremendous reduction, I mean, rise in your assessed valuation, well, of course, everything else being equal, that cuts your millage automatically.

BY MR. HENDERSON: That's the reason I asked what the valuation was.

BY MR. BRUMFIELD: See, in '89, the assessed value of real property was \$79,667,000.00. And in '93, that same property was here, it hadn't been gotten up and carried across the county line, the land was still here, but the way in which it is assessed, which is a formula described by law, that 79.6 million was 77.7 ' million and it was the same farm land. But the factors that go into how it is assessed had changed.

BY MR. LOTT: So we paid on 2 million dollars more by raising the millage?

BY MR. BRUMFIELD: Right.

BY MR. LOTT: And had no growth in the county at that time, no --- you didn't do any reappraising on any of the other real property, other than farm land?

BY MR. BRUMFIELD: The values on all of it was maintained, but the only class of property that got a significant decrease was farm property, and it has for about three years in a row.

BY MR. HOOPER: And that is done by the Extension Service.

BY MR. BRUMFIELD: The Extension Service provides information . . . and Tax Commission. It is based on known sales, yield and commodity prices, the yield and what it is worth and what the land is selling

78M C-100 - LASER REPORTERS PAPER & MFG. CO. 800-826-6313

for. But there is only, there is about a mill difference between what it was two years ago and what it is for the coming year, for the county taxes.

BY MR. HENDERSON: That's not much increase for a year's time, but if you look back to 1990 and 1994, you have got a 20% increase in millage. That's a pretty good increase.

BY MR. BRUMFIELD: That doesn't necessarily mean 20% more tax dollars. In some ways it does. It depends on what tax district that you are in.

BY MR. LOTT: Do you have any carry over from the prior year's budget?

BY MR. BRUMFIELD: Yes, sir, I would say about a million and a half. The working cash balance in the county is about a million and a half, a million and a half, a million and three quarters.

BY MR. LOTT: That would be your cash balance after the fiscal year, 1994-95's budget?

BY MR. BRUMFIELD: Yes, sir. On those sheets you picked up earlier today it is going to be the bottom figure in the right column that says, "Ending Balance, 9/30/95" It is estimated to be \$1,534,611.00 this time next year.

BY MR. LOTT: Why do we need to increase taxes?

BY MR. BRUMFIELD: Pardon me?

BY MR. LOTT: Why do we need to go up on the taxes to raise \$120,000.00 when at the end of this budget you still have a million and a half dollars?

2

3

5

6 7

8

9

10 11

12 13

14 15

16

17

18 19

20

21

22 23

24

25 26

27

28

29

14

BY MR. BRUMFIELD: That's the working cash balance and a lot of that is sinking fund balances and you can't spend that.

BY MR. LOTT: A lot of people have to have working cash to pay the bills.

BY MR. BRUMFIELD: Yes, sir. I assure there is no way you can take any of the debt reserve money and pay for reappraising of property.

BY MR. LOTT: That's true, but what percentage of that is set aside for debt reduction? Is all of that allocated out for debt reduction?

BY MR. BRUMFIELD: No. It is on the line item --- you picked up those sheets this morning. About \$537,000.00 is estimated to be in the general county fund, \$22,000.00 in emergency medical service grant, which you can't spend for other purposes, \$3200.00 in the law library, Sheriff's Narcotics fund, roughly \$5,000.00, mapping and reappraisal, \$114,000.00, the Fire Protection Fund, about \$5500.00.

BY MR. LOTT: But you are talking about two and a half times the estimated shortfall is going to be on hand. I don't see why you need to raise taxes in you are in that kind of shape.

BY MR. BRUMFIELD: Because the purposes for which we are raising taxes are the mapping and reappraisal.

BY MR. LOTT: That's \$53,000.00. There's enough in the millage every year to take care of that.

BY MR. BRUMFIELD: We can't take any of that

3 4

5 6

7

8

10 11

12 13

14 15

16 17

18 19

20 21

22

23

24

25 26

27 28

29

money and pay for the .12 increase in the Water Management District.

BY MR. LOTT: But that's cut in half and you have got . . .

BY MR. BRUMFIELD: I would not recommend to this Board that they reduce the working cash balance or any of the debt service funds, because they were very carefully calculated.

BY MR. LOTT: I am not talking about that, I am talking about the \$537,000.00 that you said was not set aside for that.

BY MR. BRUMFIELD: No, the \$537,000.00 in the general county fund --- if the Board reduces that, I would recommend that they not do it. I know from experience about what it takes on a monthly basis to run this county, and I would not go below that. That's what it would be on the first day of October of '95. There will be no ad valorem taxes collected around here until somewhere around Christmas. We have to run the county October, November and most of December on that amount of money. I would not reduce it much more than that. If at all, it wouldn't be an appreciable amount. You can't run the county on the sinking funds. And that half a million up there, roughly \$400,000.00 in the Road Department, I certainly would not recommend going below those two figures. And if you did, based on just historical prospective here, you could very well end up, in the course of a year, on tax anticipation notes, where you have got payrolls, debts to

REPORTERS PAPER & MFG. CO. LASER

)

pay, and insurance to pay, and receipts are coming, but they are not there yet. There will be there in sixty or ninety days, millions of them, but they won't be there between October and January.

BY MR. LOTT: Of course, on a \$17,000,000.00, it is hard to believe that there isn't some place to find \$120,000.00.

BY MR. BRUMFIELD: You will be spending somebody else's money because, like I said, you can't spend the sinking fund money for those purposes and I sure am not going to recommend to the Board that they go down any lower on general county or on the Road Department.

BY MR. LOTT: Of course a lot of those things, someone asked you about, had you cut everything you could and you answered you had cut one by \$112,000.00. That \$112,000.00 was, as I understand it, was a one time expenditure.

BY MR. BRUMFIELD: It was.

BY MR. LOTT: Some of these other expenditures have come out because the state has started funding some of the court administrator's fees.

BY MR. BRUMFIELD: That's correct.

BY MR. LOTT: Basically, we have actually saved money because there are other revenues coming in to take the place of these.

BY MR. BRUMFIELD: In some instances.

BY MR. LOTT: You are really having a larger increase than what you are saying. If you take your

1 be 2 ge

beginning balance and look at the money that you have got and take your ending balance less, actually, you are budgeting, or you are spending more than what is in the budget, aren't you?

BY MR. BRUMFIELD: Spending more than what is in the budget?

BY MR. LOTT: What's in the budget, in other words, more than what you plan to raise in revenue.

Your cash balance on '94-'95 . . . What will that be?

It is over four million, isn't it?

BY MR. BRUMFIELD: Yes, but if you will look at that money, that's not all ad valorem taxes.

BY MR. LOTT: I understand that. If you are going from four and a half million to the end of the year and having one and a half, that doesn't anything to do with this money here, does it?

BY MR. BRUMFIELD: Yes, it has everything to do with it. The money that we are starting off with? The proceeds from the sale of general obligation bonds this year for construction projects will be completed in the next fiscal year, and the money will not be there, nor will the obligation be there next year. But if you sell a million and a half in bonds and put it in the bank, it is in the working balance at the end of this year. But we will have completed the construction of roads and paid the obligation and that working cash balance will not be there this time next year, nor will the appropriation or the need for it be there, because there is about four million in there this year in that

11 12

13

14 15

16

17

18 19

20

21 22

23

24 25

26

27

28

1 2

3

4

)

same category and about a million and a half next year. Those obligations will have been fulfilled. I wouldn't take that . . .

BY MR. ANDERSON: We can expect a decrease the next year, then?

BY MR. BRUMFIELD: No, sir. I would not draw that conclusion from that statement.

BY MR. LOTT: We have got departments that are up 20, 30, 40% all over the place.

BY MR. BRUMFIELD: Some of those, Ricky is in the room. It has been well publicized, the Board's commitment to enlarging the staff in the Sheriff's Department.

BY MR. LOTT: There is nobody in this county that will say anything against that. We are totally supportive of that.

BY MR. BRUMFIELD: That figure is in there. There is a figure on jurors. It was \$12,000.00 last year. It is \$50,000.00 this year. It is expected to be \$80,000.00 next year. The Board has absolutely no control over that whatsoever. There will be as many jurors as there are needs for juries. And what we used to fund with \$12,000.00, we have to raise \$80,000.00 for next year. And that is based upon the operation of the court, the crimes committed, the trials that are scheduled, and also the Legislature increased the minimum per diem to pay a juror from \$15.00 to \$25.00. Now, I don't think they are holding court up there just for the fun of spending money on juries, but that is a

LASER

	,

 significant increase. But, it is from \$12,000.00 to \$80,000.00. That's real money.

BY MR. ARANT: Is a lot of that due to the fact that there will be no plea bargaining?

BY MR. BRUMFIELD: I believe it is.

BY MR. ANDERSON: How much of that money is allocated for a raise?

BY MR. BRUMFIELD: Which amount of money are you talking about?

BY MR. ANDERSON: Of the proposed raise?

BY MR. BRUMFIELD: There are no salary in
creases in any of these figures here. The Board has

discussed, in the budget preparation that on January

1st, there would be sufficient funds after taxes were

collected and barring some perhaps unforseen expenditure, to address salary increases at that time. There

was a salary increase in January a year ago of 5%,

roughly, and I would anticipate something very similar

to that this next year.

BY MR. ANDERSON: I have no objection to raises.

BY MR. BRUMFIELD: None of these figures provide for funding a salary increase. A lot of that is going to depend upon other factors.

BY MR. LOTT: Basically, you are going to fund that out of the five hundred and thirty something thousand.

BY MR. BRUMFIELD: There is more to it than that. When I say unforeseen expenditures, I cannot

FORM C-100 - LASER REPORTERS PAPER & MFG. CO. 800-626-6313

tell you what it will cost us to construct the landfill. Me and ten thousand angels saying prayers at
the same time can't give you that answer. If we go
down into that five hundred thousand dollars, we are
going underfund the operation of the county. We have
finally gotten a permit to construct the landfill. At
the same time, we are providing an inert landfill for
the City of Greenwood and Leflore County and funding
its operation entirely. I don't know what yet will be
spent before both of those are fully developed, with
scales and full time staffing and fully constructed,
with lights and maintenance buildings. But that's how
money . . .

BY MR. LOTT: What I am asking, there are no salary increases in the budget, but y'all hope to address that in January. Well, obviously you are going to address it out of some other funds that are not in the budget and that's the only other funds that I knew of, the five hundred and thirty seven.

BY MR. BRUMFIELD: In the general county area, it would come from that fund. In the Road Department, it would come from that fund. That is depending upon the cost yet to be incurred in several areas, such as the operation of the juvenile holding facility. We have reason to believe we may get a grant to defray the cost of salaries and part of the equipment. We make application after the 1st of October, in the new fiscal year. There is no guarantee it will be funded. If it is, that's good, it will relieve,

2

4

5

8

9

10

11

12 13

14

15

16 17

18

19

20 21

22

23

24 25

26 27

28

29

perhaps, some pressure on the budget. If not, we have to fund it.

I do not know what it is going to cost yet, to overcome some impediment with the 3rd permit we have to have with the landfill. But there is a little problem there.

But barring how those things turn out, barring some disaster in how those things turn out, the Board would like, in January, to give a 5% raise. But they have not raised taxes to give a raise in January.

We are still trying to work through some other things, such as the holding facility. It will be staffed night and day. We have never run one before and have no experience in that operation. We can't tell you what the budget for it would be.

BY MR. LOTT: I think you need that, myself.

BY MR. CLARK: Will there be an income from the landfill?

BY MR. BRUMFIELD: Yes, sir, in time.

BY MR. CLARK: You know, when I am disposing of roofing and all, it is a real expensive. The one over at Kosciusko, I think there is about \$100.00 just to dump a truck.

BY MR. BRUMFIELD: We charge nothing. We don't charge anything out there.

BY MR. ANDERSON: Why did the Board of Supervisors and all of them let that get in the shape it is in? Didn't they foresee all of this coming?

BY MR. BRUMFIELD: They have worked on it for

A C-100 - LASER REPORTERS PAPER & MFG. CO. 800-628-6313

several years, Mr. Anderson.

 $$\operatorname{BY}$  MR. ANDERSON: It looks like somebody has been sitting on their . . .

BY MR. HOOPER: Are you talking about just holding the land?

 $\label{eq:BYMR.ANDERSON:} \mbox{ About getting permits and}$  all that.

BY MR. HOOPER: Did you say we were just sitting there holding the land?

BY MR. ANDERSON: I said why hasn't something been done about this landfill before now, before the government made you do something?

 $$\operatorname{\mathtt{BY}}$  MR. HOOPER: We were waiting on them to make the regulations.

BY MR. HEY: How much would that 5% pay increase, salary raise, how much is that, for the whole county?

BY MR. BRUMFIELD: We made some cost projections on that, because it is not a full fiscal year. We would be starting in January. (Asks for figures to be brought) It would take effect, start January 1st, payable February 1st. We made those calculations shortly after we got the new rates for insurance and everything, as we will be paying part of that.

BY MR. WOLFE: I have a few questions myself, because I am not real familiar with this. I am just going to go down through the budget here on some things I see. I don't understand them. You can probably explain it to me.

RM C-100 - LASER REPORTERS PAPER & MFG. CO. 800-628-6313

•	Like, in the purchasing department,	I	see
clerical	salaries going up about 50%.		

BY MR. SANDERS: What page are you on, Phil? BY MR. WOLFE: Budget expenditures.

BY MR. BRUMFIELD: Okay, the estimate, we started in January.

 $\ensuremath{\mathtt{BY}}$  MR. SANDERS: The budget worksheet, expenditures.

BY MR. BRUMFIELD: We started in January and increased it by 5%. It would be \$89,664.00 for the remainder of the fiscal year, payable February 1st, March, April, May, June and the last payment would be charged to that fiscal year the September 1st pay check. \$89,664.00.

BY MR. HOOPER: That's nine months?
BY MR. BRUMFIELD: Right.

BY MR. HEY: From then on you are going to have to fund that next year, with what, a millage increase or cost savings within the department that would off set . . .

BY MR. BRUMFIELD: Sometimes there are, sometimes staff reductions. There was a 5% increase last year and I don't think there was a salary increase at all the year before that. The year before that, we got 5%.

BY MR. ARANT: 5% across the board?

BY MR. BRUMFIELD: The way the Board has done that in the past, is not that every employee has gotten a 5% raise in all departments. In some instances, the

DRM C-100 - LASER REPORTERS PAPER & WFG. CO. 800-626-631

budget line item for wages for a department was increased by five and then that department head, at his or her discretion, could determine who got . . . for instance, you may have somebody that just went to work there the month before, and they wouldn't get a 5% raise. Maybe they had been there for three weeks. If somebody had been there for the full year, they would get a 5% raise. Some of the salary increases are statutory.

BY MR. HOOPER: I thing you had some legislation on that that allowed the department head discretion on that.

BY MR. WOLFE: I saw here, clerical salaries for purchasing and administration, a 50% increase.

BY MR. BRUMFIELD: That's a person to begin in the middle of the fiscal year, as an assistant down there, and this is for the whole year.

BY MR. WOLFE: Okay. I have got a few more. The Special Master's fees, the Lunacy Court, are they using the Special Master?

BY MR. BRUMFIELD: Yes, sir. The way the Lunacy Court operates, and that applies, the word lunacy is a term for that deployment, but it applies to drug and alcohol cases, also. If a family member, husband, wife, child, next door neighbor, or whomever, comes in and makes an affidavit that they have a family member, neighbor, whomever, in need of mental evaluation for commitment to the State Hospital at Whitfield, they make out an affidavit to that effect on a form

2

3

4

5

6

7

8

10

11

12

13

14 15

16

17

18 19

20

21

22 23

24

25 26

27 28

29

prescribed by law. Then we appoint an attorney, this procedure is described by law, we appoint an attorney to represent them, because if they are committed, they are deprived or stripped of their civil rights during that period of commitment. We have to appoint an attorney to represent them, and that attorney schedules an evaluation for them at Region VI Mental Help, or Life Help. If, after the evaluation, it is recommended they be committed, a Special Master is then appointed, and a hearing is conducted and if, as a result of the hearing, and the witness and the evidence and the doctor, they are to be committed, then they are sent to the State Hospital or to some other institution. The increase in that area, is largely, I know the Sheriff will bear this out, it has been more on the area of drugs, wouldn't you say, than mental cases?

BY SHERIFF BANKS: Yes, sir.

BY MR. BRUMFIELD: And I do not foresee a change in that. It is significantly up over recent years and we do save considerably now that we do not have to pay the hospital. But, there are many more cases now than there were just three or four years ago.

BY MR. WOLFE: Okay. Like the Law Library, \$1,000.00 for a computer. They don't have a computer. That's kind of confusing to me. I don't understand where that money goes.

BY MR. BRUMFIELD: The Law Library, as you know, is funded through the assessments on civil cases in Circuit and Chancery Court and Justice Court and

IM C-100 · LASER REPORTERS PAPER & MFG. CO. 800-626-6

DRM C-100 - LASER REPORTERS PAPER & MFG. CO. 800-626-6313

County Court. The Law Librarian receives, I believe, \$200.00 a month salary for handling the work of keeping it up there, and for computer services, the WestLaw Computer has provided services in the past. But that system . . .

BY MR. SANDERS: It is still up there.

BY MR. BRUMFIELD: As far as I know, it is still accessed primarily by Judge Wheatley. I see him using it a good bit.

BY MR. WOLFE: They have a computer? I didn't know they had a computer.

BY MR. BRUMFIELD: Most of that money goes to books and periodicals, and most of those periodicals are on a subscription basis so that you get annual updates and you have to throw away last year's law because it is out of date and up date it with a volume this year that has last year, plus amendments.

BY MR. WOLFE: This is probably to the Sheriff, or you either, jail, cable TV? I didn't know.

BY SHERIFF BANKS: That's \$25.00 a month.

BY MR. WOLFE: Is that for the prisoners?

BY SHERIFF BANKS: Yes, sir. That saves us a lot of trouble. I would rather see them watching TV than fighting and killing each other.

BY MR. WOLFE: And 25% increase in the medical.

BY SHERIFF BANKS: That could be, well, we had one that had a heart attack. He was in the hospital for about a month, month and a half. We had one

now.

 that killed the deputy. He was in the hospital for two months, or whatever. And medical, it is just hard to tell. You have got a hundred and something prisoners, so you don't know who is going to be sick and who is not. So, it goes up and down.

BY MR. WOLFE: Food Network. I see in '93 and '94, we funded it and this year we budgeted \$6,000.00 for it.

BY MR. BRUMFIELD: Correct. Because some gentlemen came to us with that from down at Jackson, and asked that we request local and private legislation to enable the county to help fund the main building or warehouse in Jackson that provides food for the Food Pantry. So, we got this act passed this last year in the Legislature and all of the counties that have a food bank or a food pantry in their county, Dr. --- what is his name? My mind is just blank.

BY MR. HOOPER: Alford.

 $\mbox{\sc BY MR. BRUMFIELD:}$  They met here with us. Dr. Alford.

BY MR. WOLFE: That's all I have got right

BY MR. ANDERSON: Mr. Brumfield, I would like to make a statement. I am not against raises. I was always glad to get one myself, when I worked for all those years. I think if y'all would look at the budget, you would find where there is a lot of fat that you could cut out. When it comes to raises, I have been paying taxes in this city since 1932.

3

4

5 6

7

R 9

10

11

12

13

14

15

16 17

18

19

20 21

22

23 24

25

26

27

28

29

wing in the A

28

BY MR. BRUMFIELD: But you recall I said there is no increase in taxation for the general county fund or for the road department. Both of those millage rates are proposed to be unchanged in the new year. And those are two departments that would fund salary raises if there were any. There is no increase in taxation for those two departments.

BY SHERIFF BANKS: Carl, he found my fat. He cut it out.

BY MR. LOTT: There was a bond issue what, last year, and that was to pay for some road construc- ' tion and building renovation.

BY MR. BRUMFIELD: Yes, sir.

BY MR. LOTT: Which building did that renovate?

BY MR. BRUMFIELD: Right across the street, the old Welfare Department.

BY MR. ANDERSON: What is that going to be? BY MR. BRUMFIELD: A juvenile holding facility. That building is being renovated and then the space between that building and the old Health Department, there is new construction in there. It will be the main entrance and elevator and restrooms.

BY MR. LOTT: Let me ask you this: A moment ago you said the way you would fund these raises, you were hoping to get a grant from the government to pay for the juvenile detention center.

> BY MR. BRUMFIELD: That's for its operation. BY MR. LOTT: Its operation.

LASER

-18

FORM C-100 . LASER REPORTERS PAPER & MFG. CO. 800-626-6313

BY MR. BRUMFIELD: The bond issue was our strictly brick and mortar money. It is not cots and blankets and all that kind of stuff, nor the increased insurance and that stuff that goes along with operating something like that, or the staffing of it.

BY MR. LOTT: Is this something that was mandated?

BY SHERIFF BANKS: Yes, sir. They passed a statue last year, but they didn't fund it.

BY MR. LOTT: Fund it?

BY SHERIFF BANKS: For the state to reimburse the county. They didn't fund it. They have got the law, but they don't have the money.

BY MR. BRUMFIELD: They passed a law that said any county that built one would get \$1.00 per head per capita, annually, to defray the cost of construction, but they just didn't appropriate that dollar. We should have gotten \$48,045.00 a year, to pay for it, but they didn't fund the money.

BY MR. LOTT: If they do come back and fund that, will that automatically go to the bond retirement?

BY MR. BRUMFIELD: Yes, sir, just like they did, and I am very thankful that they did, pass the law, that has what we call the Green amendment, Jimmy Green sponsored an amendment to the Legislature that enables counties, and I think Leflore is the only county in Mississippi that will qualify for it, counties that issued bonds prior to July 1 of '94, the

1

2

3

5

6

8

9 10

11

12 13

14 15

16

17 18

19

8

REPORTERS PAPER & MFG.

20 21

22

23 24

25

26 27

28 29

law didn't take effect until July 1 of '94, so you would have to issue that bond real quick, and we had, about four years ago, we issued about \$200,000,000.00 in bridge bonds and repaired a lot of bridges. We have been taxing to retire that bond, but under this new law, counties that have issued bonds for bridge construction will receive an amount of money they can apply to retire the debt on the bonds, so we will be getting about \$190,000.00 this next year for that. We won't levy a tax for it. We will use that \$192,000.00 or \$193,000.00.

古古诗 经分额的

BY MR. ARANT: That ought to make taxes go down a little bit.

BY MR. BRUMFIELD: For that purpose it would. That's the reason I say, in the sinking fund. Between what went up and what went down, there was a net difference of .31 and that's bonds issued for every reason, every purpose that's on the books. All of them. We opened bids just thirty or forty minutes ago to renovate the fire station and city hall at Schlater, which is part of a commitment to update all of the fire departments in the county. All of the hospital bonds, all of the road and bridge bonds, plus civic center bonds, every bond that is on the books. The total difference in retiring that for next year compared to this year is .31.

BY MR. ARANT: How many bonds are outstanding against the county, general obligation bonds for the county? I am not talking about revenue bonds and

30

2 3

> 4 5

> 6 7

8

11 12

10

13 14

15

16 17

18 19

21 22

20

23 24

25

26 27

> 28 29

things like that?

BY MR. BRUMFIELD: I have got right here before me, the amount that is due for debt retirement in the next year, but the total amount is \$9,110,000.00. That's road bonds, bridge bonds, airport bonds, nursing home bonds, hospital bonds, everything.

BY MR. ARANT: That's not bad.

BY MR. BRUMFIELD: No, sir. It means a lot of money. It would be a lot of money if I owed it, but for a county with about \$128,000,000.00 in assessed \* value, with a 20% debt capacity, we owe a relatively small per cent of our capacity to incur debt.

BY MR. ARANT: Willis, it has been my experience that you are talking about pay increases and things like that, that it takes about a third of the salary the individual draws to fund all the benefits that go along with it?

BY MR. BRUMFIELD: About 27%.

BY MR. ARANT: Is that what it runs here? BY MR. BRUMFIELD: Uh-huh. That figure I gave while ago, that includes everything, \$89,644.00.

BY MR. ARANT: That would be benefits, too? BY MR. BRUMFIELD: Yes. If anyone would like to actually see that, those calculations are right there. That has all been figured.

BY MR. HOOPER: You know, on these bridges, a lot of people don't know it, this county has more miles of bridges, more miles of bridges, than any county in

the state, and with our ongoing, I would say right now, Mr. Willis might shed some light on it. I would say that right now we are in better shape on bridges than practically any county in the state. When we finish up this other bond issue, we will be ahead of all of them. And this will be something, the way we are fixing these bridges, this is, this will last out two or three bond issues, you know what I mean, the life expectancy.

BY MR. ARANT: I will have to disagree with you on some fronts because they built one two years ago in front of my house where the pilings are coming out from under it right now. The road is closed.

BY MR. WOLFE: Which one is that?

BY MR. ARANT: That's the one just south of Highway 8, that runs east and west.

BY MR. HOOPER: In Leflore County?

BY MR. ARANT: Right.

BY MR. HOOPER: What kind of piling is underneath it?

 $$\operatorname{BY}$  MR. ARANT: It is a concrete piling that was driven in there and . . . Phil, I thought you knew about it.

BY MR. WOLFE: No, I don't.

BY SHERIFF BANKS: It is down there by the county line, isn't it, Buddy?

BY MR. ARANT: Yes, the second bridge from the county line, coming back east.

BY MR. WILLIS: And it was built two years ago?

_	1	BY MR. ARANT: Well, whenever
)	2	bond issue, two million dollars.
	3	BY MR. BRUMFIELD: '91 or '9
	4	BY MR. HOOPER: I didn't eve
	. 5	any concrete pilings on those bond issu
	6	BY MR. WILLIS: We didn't us
	7	pilings.
	8	BY MR. ARANT: Maybe it is a
	9	BY MR. WOLFE: What road is
	10	BY MR. ARANT: I don't know
11.	11	BY MR. HOOPER: Not, it is s
	12	out of that bond issue. It is epoxy co
	13	came out of that bond issue.
	14	BY MR. WILLIS: It is epoxy
	15	it came out of that bond issue.
<u> </u>	16	BY SHERIFF BANKS: Phil, he
800-626-6313	17	the road that comes from behind the sc
	18	school, to the left, I think is what h
MFG.	19	about.
FORM C-100 - LASER REPORTERS PAPER & MFG. CO.	20	(Off record discussion of br
RTERS	21	BY MR. SANDERS: I suggest w
REPO	22	bridge immediately.
· LASER	23	BY MR. BANKS: Isn't that th
91-0-18	24	into that county line road?
•	25	BY MR. ARANT: The road runs
	26	road, and it is an extension of Britt
)	27	BY MR. WOLFE: I know what y
	28	about now.

r we floated that

n know we used ues.

e any concrete

creosote piling.

that?

the number.

teel, if it came oated steel if it

painted steel if

is talking about hool, goes by the e is talking

idge)

e inspect that

e road that runs

into county line Road.

ou are talking

BY MR. SANDERS: One of the things we antici-

2

3

6 7

9

10 11

12

13

14

15

16

17

18

19

20

21

22

23

24

25

26

27

28

29

)

pated in floating that bond issue was the extreme exposure we had on our bridges and it just couldn't wait. Just one accident on a bridge could cost us way more money than we spent on repairing most of them. But if we have got a bridge out there that needs to be inspected, then I think we ought to go ahead and do that, because that's the very thing we were trying to alleviate to begin with, and with the refunding of the money we spent, I think we made the right choice and we haven't had a major accident. We, of course, are trying to provide fire protection for people in the \* ' rural areas and you just can't run a fire truck across a rickety bridge without exposing somebody. I think we made some solid choices I think we got the dollar for the money spent. If we have got any more out there or even one out there with that kind of exposure, we need to find it correct it.

BY MR. ARANT: I have no fault with the bond issue.

BY MR. HOOPER: Buddy, that bridge will be checked on this afternoon.

BY MR. WILLIS: I won't let dark come until I look at the bridge.

BY MR. ARANT: Sir?

BY MR. WILLIS: Dark won't get here until I see the bridge.

BY MR. HOOPER: Yes, we will check that today. Now, we have got an order on the Board Minutes that makes mention of the fact that there is information

REPORTERS PAPER & MFG. CO. ORM C-100 - LASER

Buddy?

brought by the general public, by any employee of the county, to the effect that a bridge is deficient, that will be checked on and that road closed immediately for evaluation by the engineer.

BY MR. ARANT: Don't close the road.

BY MR. HOOPER: You don't want it closed,

BY MR. ARANT: No.

BY MR. HOOPER: But Jack will be up there this afternoon to evaluate it.

BY MR. HEY: I have got two questions that come to mind. In the E911 budget, there is \$77,100.00 for telephone expenses. I am just wondering why that's so high.

BY SHERIFF BANKS: That's a piece of equipment that South Central Bell rents to E911.

BY MR. HEY: It is?

BY SHERIFF BANKS: Yes. That's to ---

BY MR. BRUMFIELD: Ties everybody together.

BY SHERIFF BANKS: It ties everybody together and all of it. That makes the whole thing work. I don't think that go down. That's going to be there every year.

BY MR. SANDERS: You couldn't rely on one vendor from another vendor as between the monies they estimated. We tried to pick the most reliable and hope they didn't do us too bad. It is going to be there.

BY MR. HEY: Is it all equipment cost or is some of it line?

FORM C-100 - LASER REPORTERS PAPER & MFG. CO. 800-626-631

)

 DRM C-100 - LASER REPORTERS PAPER & MFG. CO. 800-628-6311

BY MR. SANDERS: Some of it is line.

BY MR. ARANT: While you are speaking about 911, I would 1 like to voice a complaint. I believe you assessed a millage to supply to the whole county.

BY MR. BRUMFIELD: What that was, the way the law is written on that, you can collect \$1.00 from every residential user and \$2.00 from every business user. And I sort of have an idea about what your complaint might be, because I know where your house is located. And I tell you, I would probably feel that way, too.

BY MR. ARANT: I call 911 and they connect me with the Indianola Sheriff's Department and they don't know me. I called Ricky's office and the deputy wanted to know, "Are you sure you live in Leflore County?" I told him, "Yes, I have been living here forty-five years. I am sure I live in Leflore County." But I have got a different prefix from everything else in the county, but that's the way it has been for forty-five or fifty years.

BY SHERIFF BANKS: It is about four houses right there, isn't it?

BY MR. ARANT: Uh-huh. It is more than that, it is six or eight houses in there.

BY SHERIFF BANKS: 911, I don't guess they can, but they should fix that for those calls to ring here. I don't care what kind of prefix it is, they should.

BY MR. ARANT: That's what I thought.

1 2 3 5 I would feel the same way. 6 7 8 9 10 11 12 13 need it again. 14 15 16 (No response) 17 18 will move to adopt. 19 tion of the budget. 20 21 BY MR. HOOPER: Second. 22 23 for adoption of the budget. "Aye". 24 25 26 27 motion is carried.

> 28 29

BY SHERIFF BANKS: Yes.

BY MR. BRUMFIELD: We can sure ask them about that. I had heard that you had that unique problem and that would be a great source of aggravation to me, too.

BY SHERIFF BANKS: Sunflower County could probably get there quicker than we could.

BY MR. ARANT: Not on a bet. It is the same distance from Indianola as it is from Greenwood.

BY MR. HOOPER: I would love you to get on the best system in the state, because that's what the telephone company says this one is.

BY MR. ARANT: I am for that. I hope I never

BY DR. STEWART: Any other questions.

BY MR. SANDERS: If there aren't any, then I

BY DR. STEWART: There is a motion for adop-

BY DR. STEWART: We have a motion and second All those in favor say

(Unanimous response from Board members)

BY DR. STEWART: The "Ayes" have it. The

(End of hearing --- approximately 5:10 P.M.)

395

## CERTIFICATE OF COURT REPORTER

1.37

I, Gayle Burgoon, Notary Public and Official Reporter for the County Court of Leflore County, Mississippi, do hereby certify that the foregoing 37 pages constitute a true and correct transcript of the public hearing held by the Leflore County Board of Supervisors at the time and place heretofore stated, as taken by me and later reduced to typewritten form to the best of my skill and ability.

WITNESS MY SIGNATURE AND SEAL, this' the 19th day of September, 1994.

Gayle Burgoon gagn

My Commission Expires: Jan 17, 1995

DRM C-100 - LASER REPORTERS PAPER & MFG. CO. 800-828-6313

ORDER ADJUDICATING THE FINAL PREPARATION AND THE ADOPTION OF THE BUDGET OF ESTIMATED RECEIPTS AND DISBURSEMENTS OF LEFLORE COUNTY FOR THE FISCAL YEAR ENDING SEPTEMBER 30, 1995

Whereas, at the August, 1994, meeting of the Board of Supervisors of Leflore County there was presented a complete budget of the revenues and expenses estimated for the fiscal year beginning October 1, 1994, and ending September 30, 1995, prepared under the direction and supervision of the Board and based on the aggregate funds to be received and available for the said fiscal year, for each fund from which estimated expenses will be paid, and which statement of revenues shows all sources with the amount anticipated from each source, and the anticipated expenditures for said year; and

Whereas, the Board of Supervisors has given notice of a public hearing on the budget prior to its adoption, said notice having been published in the manner and form as required by law, and

Whereas, the Board of Supervisors has conducted a public hearing on the budget and the proposed tax levy for 1994-1995, and

Whereas, the budget so prepared has been reduced substantially to the form heretofore suggested by the State Department of Audit, and should now be adopted as the official budget of Leflore County for the fiscal year 1994-1995 as provided by statute.

Now, therefore, it is ordered that the budget, now before the Board and as read item by item, with necessary corrections, and made a part of this order, be, and the same hereby is, approved and adopted for the said fiscal year, and further that the scheduled tax levy for providing for the funding of said budget be prepared by the Clerk.

It is further ordered that the budget be spread upon the minutes of the Board, and the Clerk is hereby directed to cause the said budget to be published in <a href="The Greenwood Commonwealth">The Greenwood Commonwealth</a> in conformity with law, and this order, and that when the same has been published proof of publication shall also be spread upon the minutes of the Board.

S. Marine

397

The foregoing motion having been duly made and seconded, was thereupon voted upon by the "yeas" and "nays" to-wit:

Supervisor Phillip B. Wolfe voted
Supervisor Robert E. Moore voted
Yea.
Supervisor Dr. William J. Stewart voted
Supervisor Alix H. Sanders voted
Supervisor James M. Hooper, Jr. voted
Yea.

whereupon the President declared the motion carried

So ordered this the 6th day of September, 1994	4.
Notice of personal property reappraisal, Yazoo Miss. Delta Joint Water Management Dist., debt service, and solid waste in the rural areas outside Greenwood and itta Bena)  The Leffore County Board of Supervisors has proposed to increase its total Budget for fiscal year 1995.  The Leffore County Board of Supervisors has proposed to increase its property tax revenue on all classes of property provided for in section 112, Miss. Constitution, by 2.7%, inclusive of new growth, for purposes indicated above.	
IN Increase  IN Increase  In In Increase  In In Increase  In Increase  In Increase  In In Increase  In In Increase  In In	PROOF OF PUBLICATION
of said County, personally appeared DAN MODERSON Clerk of the Greenwood Commonwealth, a newspaper published in Leflore County, who, on oath, stated that the notice attached hereto was published in said newspaper for times, beginning  8-31 1944, and ending 8-31  19 944, in the following issues, to-wit: Vol. No. 2011 Dated 8-31 1944  Vol. No. Dated 19  Vol. No. Oated 19  Vo	_ 1

All concerned citizens are invited to attend a public hearing on the proposed budget and tax increase to be held on Tuesday September 6, 1994 at 4:00 P.M. in the Board Room of the Leflore County Courthouse, Greenwood, Mississippi.

A final decision on the proposed budget and levy will be made on Tuesday, September 6, 1994, after the said public hearing.

Leflore County Board of Supervisors

By: /S/ Dr. William J. Stewart

Dr. William J. Stewart, President

ATTEST:
/S/ Willis B. Brumfield
Chancery Clerk

T

County Budget Form r(06/93) Final Revenue Estimates

gereget.				
FUND 1995	101AL	11 \$ 5,920,825 12 677,917 13 4,465,274	14 11,064,016 15 7,464,004	16 \$18,528,020
LEFLORE COUNTY All All Budget of Estimated Revenues For the Fiscal Year Ending September 30, 1995	BUDGET  AMOUNTS  1 \$ 85,300 2 465,100 3 137,000 4 2,450,759 4 2,450,759 5 1,326,037 5 131,384 8 210,000 9 403,370 10 61,000		ment	ICING SOURCES
For the Fisc			.E.S. estead Exemption Reimburse	DGETED AND OTHER FINAN
	204-209 Tax and Ad Valorem (Other than tax levy) 210-229 Licenses, Commissions, and Other Revenues 230-249 Fines and Forfeitures Intergovernmental Revenue: 250-259 Federal Sources State Sources: 260-279 State Grants 280-329 State Shared Revenues 300-319 Local Sources 320-329 Charges for services 330-339 Use of Money and Property 340-379 Miscellaneous Revenue	TOTAL BUDGETED REVENUE 380-399 Other Financing Sources Cash Balance at end of year	TOTAL BUDGETED REVENUE, OTHER FINANCING SOURCES, AND CASH BALANCE AT BEGINNING OF YEAR Amount Necessary to be Raised by Tax Levy Net of Homestead Exemption Reimbursement	TOTAL BEGINNING CASH, BUDGETED REVENUE AND BUDGETED AND OTHER FINANCING SOURCES
	204-209 Tax and 210-229 License 230-249 Fines and Intergovernment 250-259 Feder State Sources: 280-279 State 280-319 Local 320-329 Charges 330-339 Use of N 340-379 Miscella	TOTAL BUI 380-399 Ot Cash Balar	TOTAL BUI AND CA: Amount Ne	TOTAL BEG

00 h

WINNIES OF THE BOOK 139

County Budget Form P(06/93)	
	bbς

LEFLORE COUNTY
Combined Budget for Publication
For the Fiscal Year Ending September 30,1995

	Government Fund Types	ypes		The second second		Proprietary Fund Types	nd Types	
	GENERAL	SPECIAL REVENUE	CAPITAL PROJECTS	DEBT SERVICE	ENTER- PRISE FUNDS	INTERNAL	NON- EXPENDABLE TRUST	TOTAL
REVENUES								
Amoun Necessary to be kaised by lax Levy Teves and Advancem (Wher Than Tay I Avv	2,036,443	2,486,471	<b>.</b>	080,872,1	0			7,464,004
	194 100	271 000	•	<b>,</b> c				465 100
Fines and Forfeitures	132,000	5,000	•	•	• •			137,000
Intergovernmental Revenue							0	2
Federal Sources	10,000	2,440,759	0 (	0	•	•	0.0	2,450,759
Cate Oraces.	108.7 6.34	470.046	> 0	707	•	•		100
Clare Grans	126,255	403,010	<b>&gt;</b> c	134,000			200	7,326,037
Local Sources	97.000	0	• •	34.384	0			131 384
Charges for Services	<u>-</u>	210,000	0	0	•			210,000
Use of Money and Property	150,000	31,000		102,145	120,225	•		403,370
Miscellaneous Revenue	29,500	1,500		0	0		0	61,000
Other Financing Sources	209,810	393,107	0	75,000	•			677,917
Total Revenues	5,723,849	6,420,853	•	1,797,819	120,225			14,062,746
Beginning Cash Balance	559,157	3,471,835	7,255	377,288	49,739		0	4,465,274
Total Revenues and Beginning Cash Balance	6,283,006	9,892,688	7,255	2,175,107	169,964		0	18,528,020
EXPENDITURES								
General Government	2,394,967	470,536	0	0	0	0	0	2,865,503
Public Sarety Diblic Mode	1,553,706	1,208,601		0 0	0 0			2,762,307
Health and Welfare	661 774	78 457	•	<b>-</b>	<b>-</b>	-		4,602,019
Cuture and Recreation	454 787	26.338		<b>.</b>	•			484 428
Education	10,000	349,370		•	• •		٠	359.370
Conservation of Natural Resources	102,734	2,105,976	0	0	•	•		2,208,710
Economic Development and Assistance	26,960	463,545	0	0	•	•		520,505
Captial Projects	0	•	7,255	0	0	•	•	7,255
Debt Service	0	0	0	1,774,442	120,225	•	•	1,894,667
Other Financina Uses	294.214	257.764	o	00	0 23			601 717
:			,	•	<u>:</u>			
To:al Expenditures	5,717,168	9,324,580	7,255	1,774,442	169,964	0	•	16,993,409
Ending Cash Balance	565,838	568,108	0	400,865	•	0	0	1,534,611
Total Expenditions and Ending Cash Balance	6 283 006	9.892.688	7,255	2.175.107	169.964	ľ	0	18 528 020

401

County Budget Form D (06/93) Final Expenditure Estimates

							1
•	TOTAL	Personal Services	Contractual Services	Consumable Surplies & Materials	Grants, Subsidies & Allocations	Debt Service	Capital
General Government	. 1						
General County Administration	<b>§</b> 590,942	<b>\$</b> 125,517	<b>3</b> 460,925	<b>\$</b> 2,500	2,000	•	•
Chancery Clerk's department	41,040	27,890	2,150	9,500			1,500
Circuit Clerk's department	47,170	31,610	2,260	12,300			1,000
Tax Assessor's department	116,837	107,987	5,700	2,650			500
Tax Collector's department	179,216	165,716	7,200	5,800			500
Tex Assessor/Collector's department							
Other general administration		•					
County Administrator's department	84,108	68,183	9,925	4,800			1,200
Financial Adm/Comptroller's department							
Purchasing administration department	39,473	34,298	1,175	4,000			
Inventory administration department							
Receiving administration department							
Other financial administration							
Board Attorney (full time)							
Other law							
Personnel administration							
Other personnel administration				-			
Superintendent of Education's dept.							
Heintenance of buildings and grounds	250,097	49,572	176,650	18,875			5,000

All County

All County

Firds

Budget of Estimated Expenditures

For the fiscal Year Ending September 30, 1995

Page 1 of

	TOTAL	Personal Services	=	Consumable	Grants,	Debt	Capital
			901 91000	Materials	Allocations		Outlay
General Government, continued							
Data processing (EDP)	<b>\$</b> 179,156	\$ 94,056	\$ 69,600	\$ 5,500	\$	•	\$ 10,000
Reappraisal and mapping	174,543	114,625	55,250	2,650		1,018	1,000
Veteran service office	12,051	11,901		150			
PBX Telephone	95,037	30,197	52,400	250		12,190	
Chancery court	121,332	108,082	7,000	1,250			5,000
Circuit court	346,690	144,840	195,650	6,200			
County court	192,887	181,037	9,900	1,950			
Juvenile court							
Family court	,						
Lunacy court	42,194	19,194	23,000				
Justice court	195,122	174,037	11,735	9,350			
Coroner and Ranger	35,380	25,280	10,100				
District Attorney							
County Attorney	31,896	28,146	3,700	50			
Public Defender							
Court administration		•					
Other judicial							
Elections	90,332	42,907	41,750	5,675			
Other elections							

All County funds
Budget of Estimated Expenditures

Page 2 of 8

\$ 18 July

403

County Budget Form 0 (06/93) Final Expenditure Estimates

	TOTAL	Personal Services	Contractual Services	Consumable Supplies & Materials	Grants, Subsidies & Allocations	Debt Service	Capitat Outlay
General Government, continued							
Other general government	\$	•	\$	\$	8	*	•
Total general government	\$2,865,503	\$1,585,075	\$1,146,070 \$	\$ 93,450	\$ 2,000	\$ 13,208	\$ 25,70
Public safety							
Sheriff administration	\$ 686,314	\$ 515,002	<b>31,</b> 500	83,750	3	\$ 51,562	\$ 4,50
Sheriff's Narcotics	26,000	15,835	2,215		7,950		
Custody of prisoners	592,461	214,811	54,150	318,500			5,00
Other crime control (Juvenile Holding	411,978		411,978				
Communication services							
Automotive services							
Medical services							
Red Cross	10,000				10,000		
Ambulance service	185,000				185,000		
EMS Grant	8,946					8,946	
Fire Protection	198,274	27,237	22,080	21,100	48,000	44,657	35,200
Other fire	341,000		40,000				301,000
Civil defense	60,260	43,505	11,030	5,375			350
National Guard armories	600				600		
Constables	10,125	6,100	3,025	1,000			
County patrolmen							

All County

All County

Budget of Estimated Expenditures
for the Fiscal Year Ending September 30, 19 95

Page 3 of

	8	All County Fund Sudget of Estimated Expenditures For the Fiscal Year Ending September 30, 1995	inty F timated Expendit r Ending Septemb	Fund itures mber 30, 19 <u>95</u>			
	TOTAL	Personal Services	Contractual Services	Consumable Supplies & Naterials	Grants, Subsidies & Allocations	Debt Service	Capital Outlay
Public Safety, continued						,	
School crossing guards	•	\$	\$	•	•	\$	•
E911 Emergency Communications	231,349	142,545	77,500	7,850		3,454	
Flood control							
Yazoo/Mississippi Delta Levee District							
Mississippi Levee District		,					
Other flood control			•				
Other public safety							
Total public safety	\$2,762,307	\$ 965,035	\$ 653,478	\$ 437,575	\$ 251,550	<b>\$</b> 108,619	\$ 346,050
Public Works		•					,
Roads and bridges	\$4,001,261	\$ 1,074,698 \$1,431,700 <b>\$</b> 545,300	\$1,431,700	\$ 545,300	*	\$ 236,541	\$ 713,022
District 1 roads and bridges							
District 2 roads and bridges							
District 3 roads and bridges							
District 4 roads and bridges							
District 5 roads and bridges							
Municipal share of road tax	59,316				59,316		
Airports	101,526				101,526		
Solid Waste	343,416	157,903	109,476	43,725		32,312	
Industrial Engineer	86,500				86,500		

Page 4 of 8

40\$

a		7	All County funds Budget of Estimated Expenditures for the fiscal Year Ending September 30, 1995	All County fundi Budget of Estimated Expenditures e Fiscal Year Ending September 3	Fund 8 Itures mber 30, 19 <u>95</u>		
		TOTAL	Personal Services	Contractual Services	Consumable Supplies & Materials	Grants, Subsidies & Allocations	Debt Service
	Public Works, continued						
	Other Public Works	\$ 10,000	•	s 10,000 s	\$	8	8
, .	Total public works	\$4,602,019	\$1,232,601	\$1,551,176	\$ 589,025	\$ 247,342	\$ 268,853
\$	Realth and Welfare						
(K.)	Public health administration	<b>\$</b> 197,293 <b>\$</b>	\$	\$ 2,400 \$	8	<b>s</b> 194,893	•
•	Other public health administration						
, ,	Communicable disease control						
	Rables and enimal control						
	Mosquito and pest control						
	Burn Center	28,457				28,457	
	Mental Health	106,295				106,295	
į,	Congregate Meals	8,552				8,552	
: 1	Department of Human Services	290,082	29,725	239,557	20,800		
•	General assistance (paupers)	3,000				3,000	
	Council on aging						
	Ruman resource agency						
	Food stamps						
_	Commodities distribution	6,572	4,422	1,400	750		
	County home						
	Family & Children's Services	10,395		2,695	2,700	5,000	

Page 5 of

and the second second

		For the Fiscal Year Ending September 30, 1995	r Ending Septemb	er 30, 1995			
	TOTAL	Personal Services	Contractual Services	Consumable Supplies & Materials	Grants, Subsidies & Allocations	Debt Service	Capital Outlay
Health and Welfare, continued		,			•		
Region 3 DHS	<b>3</b> 33,585	<b>\$</b> 18,235	s 13,950 s	1,400	\$	•	\$
Food Network	6,000				6,000		
Total health and welfare	\$ 690,231	\$ 52,382	\$ 260,002	\$ 25,650 \$	\$ 352,197	5	*
Culture and Recreation							
Cottonlandia	\$ 44,000	\$	\$	*	\$ 44,000	•	•
Civic Center	255,631	140,431	78,700	18,000			18,500
Recreation	15,500			_	15,500		
Park areas							
Other parks							
Libraries administration	139,656				139,656		
Law Library	26,338	5,338	2,200	18,000			800
Other culture and recreation							
Total culture and recreation	\$ 481,125	<b>\$</b> 145,769	\$ 80,900	\$ 36,000	\$ 199,156	\$	19,300
Education	<b>\$</b> 359,370	•	•	\$	\$ 359,370	\$	•
Conservation of Natural Resources		,			٠		
Drainage districts	•	*	*	•	•	*	•
Water management districts							
Palusha Bayou	2,000,000						2,000,000
Soil Conservation	13,952	13,952					

County Budget Form D (06/93) Final Expenditure Estimates

				T		1		
		TOTAL	Personal Services	Contractual Services	Consumable Supplies & Materials		Grants, Subsidies & Allocations	
	Conservation of Matural Resources, continued							
	County extension	\$ 78,782	\$ 66,352	\$ 5,830	\$	2,500	500 \$	
Ť.	Delta Livestock	10,000					10,000	10,000
Çivy	Agriculture Research	105,976					105,976	105,976
	Total conservation of natural resources	2,208,710	80,304 \$	5,830	•	2,500	2,500 115,976	•
	Economic Development and Assistance							
	Public housing projects	•	*	*	*		\$	8
44 (	Other urban redevelopment and housing							
ÿ. 3	Planning and development district	34,960					34,960	34,960
:}-	Community Development Block Grant	463,545		59,025				
į.	Advertising county resources	22.000			П		22,000	22,000
	Other economic development				Г			
,	Other economic opportunity, development and assistance							
	Total economic development and assistance	\$ 520,505	*	\$ 59,025	*		s 56,960	
_	Capital Projects	<b>\$</b> 7,255	•	\$	*		\$	8

All County Funds
Budget of Estimated Expenditures 05

Page 7 of 8

•		Lef	Leflore c	County	į	0	
	7	All County Funds  Budget of Estimated Expenditures for the fiscal Year Ending September 30,	All County funds Budget of Estimated Expenditures e Fiscal Year Ending September 3	Funds tures ber 30, 19 <u>95</u>			•
	TOTAL	Personal Services	Contractual Services	Consumable Supplies & Raterials	Grants, Subsidies & Allocations	Debt Service	Capital Outlay
Debt Service				· .		-	
Principal	1,010,000	•	\$	\$	\$	1,010,000	•
Interest	869,617					869,617	
Fiscal fees	15,050					15.050	
Total debt service	1,894,667	\$	\$	\$	\$	1,894,667	•
Other Departments or Programs	•	\$	8	\$	3	8	•
Total Estimated Expenditures	16,391,692	4,061,166	3,756,481	1,184,200	1,184,200 1,584,551	2,285,347	3,519,947
Other financing uses	\$ 601,717						
Ending cash balance	s1,534,611						
Total Estimated Expenditures, Other Financing Uses and Ending Cash Balance	18,528,020						

ALL

TOTAL BEGINNING CASH, BUDGETED REVENUE AND BUDGETED AND OTHER FINANCING SOURCES

6,166,113

409 TOTAL BUDGETED REVENUE
3. 380-399 Other Financing Sources
Cash Balance at end of year TOTAL BUDGETED REVENUE, OTHER FINANCING SOURCES,
AND CASH BALANCE AT BEGINNING OF YEAR
Amount Necessary to be Raised by Tax Levy Net of Homestead Exemption Reimbursement State Sources:
260-279 State Grants
280-299 State Shared Revenues
300-319 Local Sources
320-329 Charges for services
330-339 Use of Money and Property
340-379 Miscellaneous Revenue County Budget Form r[06/93] Final Revenue Estimates 204-209 Tax and Ad Valorem (Other than tax levy)
210-229 Licenses, Commissions, and Other Revenues
230-249 Fines and Forfeitures Intergovernmental Revenue: 250-259 Federal Sources LEFLORE COUNTY

GENERAL COUNTY

Budget of Estimated Revenues

For the Fiscal Year Ending September 30, 1995 932,785 10,000 11 \$1,795,860 GNUT 3.698.443 2,467,670 129,810 18

	TOTAL	Personal Services	Contractual Services	Consumable Surplies & Naterials	Grants, Subsidies & Aliocations	Debt Service	Capital Outley
General Government				-			
General County Administration	\$ 590,942	<b>s</b> 125,517	\$ 460,925	<b>\$</b> 2,500	2,000	•	<b>50</b>
Chancery Clerk's department	41,040	27,890	2,150	9,500			1,500
Circuit Clerk's department	47,170	31,610	2,260	12,300			1,000
Tax Assessor's department							
Tax Collector's department	179,216	165,716	7,200	5,800			500
Tax Assessor/Collector's department							
Other general administration							
County Administrator's department	84,108	68,183	9,925	4,800			1,200
Financial Adm/Comptroller's department							
Purchasing administration department	39,473	34,298	1,175	4,000			
Inventory administration department							
Receiving administration department				,			
Other financial administration							
Board Attorney (full time)							
Other law							
Personnel edministration		٠					
Other personnel administration				-			
Superintendent of Education's dept.							
Maintenance of buildings and grounds	250,097	49,572	176,650	18,875			5,000

General County Fund
Budget of Estimated Expenditures
for the Fiscal Year Ending September 30, 1995

Pagel of 8

化连接量

411

County Budget Form D (06/93) Final Expenditure Estimates

	TOTAL	Personal Services	Contractual Services	Consumable Supplies & Naterials	Grants, Subsidies & Allocations	Debt Service	Capital Outlay
General Government, continued							
Data processing (EDP)	•	•	*	\$	\$	*	*
Reappraisat and mapping							
Veteran service office	12,051	11,901		150			
PBX Telephone	95,037	30,197	52,400	250		12,190	
Chancery court	121,332	108,082	7,000	1,250			5,000
Circuit court	271,690	144,840	120,650	6,200			
County court	187,887	181,037	4,900	1,950			
Juvenile court							
family court							
Lunacy court	42,194	19,194	23,000				
Justice court	195,122	174,037	11,735	9,350			
Coroner and Ranger	35,380	25,280	10,100				
District Attorney							
County Attorney	31,896	28,146	3,700	50			
Public Defender							
Court administration							
Other judicial							
Elections	90,332	42,907	41,750	5,675			
Other elections							

General County Fund
Budget of Estimated Expenditures
For the Fiscal Year Ending September 30, 19 95

Page 2 of 8

Final Expenditure Estimates					Page	Page 3 of8	
		Lef	Leflore	County			•
		General Budget of Es	General County Fund Budget of Estimated Expenditure	Fund			
	-	for the fiscal Year Ending September 30, 1995	r Ending Septemb	er 30, 19 <u>95</u>			
	TOTAL	Personal Services	Contractual Services	Consumable Supplies & Naterials	Grants, Subsidies & Allocations	Debt Service	Capital Outley
General Government, continued							
Other general government	•	\$	*	*	8	*	•
Total general government	\$2,314,967	\$2,314,967 \$1,268,407	\$ 935,520	\$ 82,650	\$ 2,000	<b>3</b> 12,190	<b>1</b> 4,200
Public safety							
Sheriff administration	\$ 686,314	\$ 515,002	\$ 31,500	\$ 83,750	3	\$ 51,562	\$ 4,500
Sheriff's Narcotics							
Custody of prisoners	592,461	214,811	54,150	318,500			5,000
Juvenile Holding							
Communication services:							,
Automotive services							
Redical services							
Red Cross	10,000				10,000		
Ambulance service	185,000				185,000		
EMS Grant							
Fire Protection							
Other fire							
Civil defense	60,260	43,505	11,030	5,375			350
National Guard ermories	600				600		
Constables	10,125	6,100	3,025	1,000			
County patrolmen							
		,			THE RESIDENCE OF THE PERSON NAMED IN		

Page 3 of8

4/3

-	,	For the Fiscal Year Ending September 30, 1995	r Ending Septemb	×r 30, 1995			
	TOTAL	Personal Services	Contractual Services	Consumable Supplies & Materials	Grants, Subsidies & Allocations	Debt Service	Capital Outlay
Public Safety, continued							
School crossing guards	*	•	•	•	•	\$	3
E911 Emergency Communications							
Flood control		,					
Yazoo/Mississippi Delta Levee District							
Mississippi Levee District							
Other flood control							
Other public safety							
Total public safety	<b>\$1,544,760</b>	\$ 779,418	\$ 99,705	\$ 408,625	<b>\$</b> 195,600	\$ 51,562	\$ 9,850
Public Works							
Roads and bridges		\$	\$	\$	•	•	•
District 1 roads and bridges							
District 2 roads and bridges							
District 3 roads and bridges							
District 4 roads and bridges							
District 5 roads and bridges							
Municipal share of road tax							
Airports	101,526				101,526		
Solid Waste							
Industrial Engineer	86,500				86,500		

	TOTAL	Personat Services	Contractual Services	Consumable Supplies & Materials	Grants, Subsidies & Allocations	Debt Service	Capital Outlay
Public Works, continued							
Other Public Works	3	•	3	\$	•	•	•
Total public works	<b>\$</b> 188,026	\$	\$	\$	\$ 188,026		3
Health and Welfare					,		
Public health administration	\$ 197,293	•	\$ 2,400	\$	<b>s</b> 194,893	••	
Other public health administration							
Communicable disease control							, 1
Rabies and animal control							
Rosquite and pest control			144				
Burn Center							
Mental Health	106,295				106,295		
Congregate Meals	8,552		1 1 1		8,552	1 3 5	
Department of Human Services	290,082	29,725	239,557	20,800			
General assistance (paupers)	3,000				3,000		
Council on eging			·				
Human resource agency							
Food stemps							
Commodities distribution	6,572	4,422	1,400	750			
County home							
Family & Children's Services	10,395		2,695	2,700	5,000		

General County Fund
Budget of Estimated Expenditures
For the Fiscal Year Ending September 30, 199

Page 5of 8

County Budget Form D (06/93) Final Expenditure Estimates		Le	Leflore c	County	Page	Page 6 of 8	
	7	General County Fund Budget of Estimated Expenditures for the Fiscal Year Ending September 30, 1995	General County dget of Estimated Expendit	Fund Stures Sper 30, 1995			•
	TOTAL	Personal Services	Contractual Services	Consumable Supplies & Materials	Grants, Subsidies & Allocations	Debt Service	Capital Outlay
Health and Welfare, continued							
Region 3 DHS	<b>\$</b> 33,585	<b>s</b> 18,235	s 13,950 s	s 1,400 s	•	•	•
Food Network	6,000				6,000		
Total health and welfare	\$ 661,774	\$ 52,382	\$ 260,002	\$ 25,650 <b>\$</b>	ļu,	\$	8
Culture and Recreation							
Cottonlandia	\$ 44,000	*	8	•	44,000	•	••
Civic Center	255,631	140,431	78,700	18,000			18,500
Recreation	15,500				15,500	,	
Park areas			·				
_							
Libraries administration	139,656				139,656		
Law Library							
Other culture and recreation							
Total culture and recreation	\$ 454,787	<b>\$</b> 140,431	<b>3</b> 78,700	\$ 18,000	<b>\$</b> 199,156	8	<b>3</b> 18,500
Education	<b>\$</b> 10,000	\$	\$	\$	10,000	8	\$
Conservation of Natural Resources							
Drainage districts	•	•	•	•	•	•	•
Water management districts							
Palusha Bayou							·
soil Conservation	13,952	13,952					

**"种性"地图制是在1000年的** 

文 通 网络黄麻

<u>6</u>

	TOTAL	Personal Services	Contractual Services	Consumable Supplies & Materials	Grants, Subsidies & Allocations	Debt Service	Capital Outlay .
Conservation of Matural Resources, continued							
County extension	\$ 78,782	\$ 66,352	\$ 5,830	\$ 2,500	3	•	\$ 4,100
Delta Livestock	10,000				10,000		
Agriculture Research					,		
Total conservation of natural resources	<b>s</b> 102,734	80,304	<b>\$</b> 5,830	<b>\$</b> 2,500	10,000	•	4,100
Economic Development and Assistance							
Public housing projects	•	\$	\$	\$	\$	\$	•
Other urban redevelopment and housing							
Planning and development district	34,960				34,960		
Community Development Block Grant							
Advertising county resources	22,000				22,000		
Other economic development							
Other economic opportunity, development and assistance							
Total economic development and essistance	<b>s</b> 56,960	•	\$	\$	\$ 56,960	\$	•
Capital Projects	•	\$	\$	\$	\$	\$	*

nty Budget Form D (06/93) Il Expenditure Estimates

General County Fund Budget of Estimated Expenditures

Page 7 of 8

County Budget Form D (06/93) Final Expenditure Estimates

-		of the state of th	0	22			
	TOTAL	Personal Services	Contractual Services	Consumable Supplies & Materials	Grants, Subsidies & Allocations	Debt Service	Capital Outlay
Debt Service		, ",					
Principal	\$	\$	\$	8	\$	\$	•
Interest							
Fiscal fees							
Total debt service	\$	•	•	\$	\$	8	•
Other Departments or Programs	\$	*	\$	\$	\$	8	•
Total Estimated Expenditures	5,334,008 \$	5,334,008 2,320,942	1,379,757	\$ 537,425	985,482	63,752	46,650
Other financing uses	\$ 294,214						
Ending cash balance	\$ 537,891						
Total Estimated Expenditures, Other Financing Uses and Ending Cash Balance	6,166,113 \$						

Leflore county

General County fund
Budget of Estimated Expenditures
For the Fiscal Year Ending September 30, 1995

Page 8 of 8

TOTAL

County Budget Form D (06/93) Final Expenditure Estimates

1								
		TOTAL	Personal Services	Contractual Services	Consumable Supplies & Materials	Grants, Subsidies & Allocations	Debt Service	Capital Outley .
اق ا	General Government, continued							
9	Data processing (EDP)	•	\$	\$	*	*	*	*
<u> </u>	Reappraisal and mapping							
_	Veteran service office							
_	PBX Telephone							
Q.	Chancery court							
	Circuit court	75,000		75,000				
2	County court	5,000		5,000				
<u>-</u>	Juvenile court							
<u> </u>	Femily court							
=	Lunecy court							
<u>-</u>	Justice court							
Š.	Coroner and Ranger							
9	District Attorney							
S	County Attorney							
٦	Public Defender							
8	Court administration							
2	Other Judicial							
m	Elections							
စ္က	Other elections							

Circuit Clerk Juror fund
Budget of Estimated Expenditures
for the fiscal Year Ending September 30, 1995

Pagel of

	TOTAL	Personal Services	Contractual Services	Consumable Supplies & Materials	Grants, Subsidies & Allocations	Debt Service	Capital Outley
General Government, continued							
Other general government	*	\$	*	\$	•	•	•
Total general government	\$ 80,000 s	*	\$ 80,000	\$	*	*	•
Public safety				44.			
Sheriff administration	•	•	\$	\$	\$ .	\$	•
Sheriff's Narcotics					,		
Custody of prisoners							
Juvenile Holding							
Communication services							
Automotive services				-			
Medical services							
Red Cross					·		
Ambulance service							
EMS Grant		,					
Fire Protection							
Other fire							
Civil defense							•
National Guard armories							
Constables					,		
County patrolmen							

Gircuit Clerk Jurorfund
Budget of Estimated Expenditures
for the Fiscal Year Ending September 30, 19 95

Page 2 of

County Budget form D (06/93) Final Expenditure Estimates

.

421

Total Estimated Expenditures, Other Financing Uses and Ending Cash Balance	Ending cash balance	Other financing uses	Total Estimated Expenditures	Other Departments or Programs	Total debt service	Fiscal fees	Interest	Principal	Debt Service	,	Final Expenditure Estimates	County Budget form D (06/93)
<b>\$</b> 85,000	\$ 5,000	-	\$ 80,000 \$	•	-			-		TOTAL	7	
			*	*	-			\$		Personal Services	Circuit Budget of E	
			\$ 80,000 \$	•	-			•		Contractual Services	Leflore County Circuit Clerk Jurorfund Budget of Estimated Expenditures for the fiscal tear Ending September 30, 1995	
			*	8	-			•		Consumable Supplies & Materials	County I Fund Situres Simber 30, 19 <u>95</u>	
			*	\$	-			*		Grante, Subsidies & Allocations	Pag	•
			•	*	•			*		Debt Service	Page 3 of 3	<b>,</b>
			•	•	•			•		Capital Outlay		

31,893

TOTAL

County Budget Form (106/93) Final Revenue Estimates

 $a_{x},\,\, b_{y},\, b_{y}$ 

AND MADE

423

							County petrolmen
							Constables
							National Guard armories
							Civit defense
							Other fire
							Fire Protection
	8,946					8,946	EMS Grant
							Antalance service
							Red Cross
							Medical services
							Automotive services
							Communication services
							Juvenile Holding
							Custody of prisoners
							Sheriff's Narcotics
*	*	*	*	*	•	•	Sheriff edministration
							Public safety
*		*	*	-	*	•	Total general government
*	•	*		•	•	•	Other general government
							General Government, continued
Capital	Service	Grants, Subsidies & Allocations	Consumable Supplies & Materials	Contractual Services	Personal Services	TOTAL	
			Der 30, 17 <u>22</u>	or ending septem	or the Nacat Tel		
•			Fund tures	atimated Expendi	EMS Grant Fund Budget of Estimated Expenditures	•	
			County	re	Lef		
	Page 1 of 3	Paga		-	•		County Budget Form'D (06/93) Final Expenditure Estimates

	TOTAL	Personal Services	Contractual Services	Consumable Supplies & Materials	Grants, Subsidies & Allocations	Debt Service	Capital Outlay
Public Safety, continued							
School crossing guards	*	*	•	*	*	•	\$
E911 Emergency Communications							
Flood control							
Yazoo/Mississippi Delta Levee District							
Mississippi Levee District							
Other flood control							
Other public safety							
Total public safety	\$ 8,946	•	\$	•	•	\$ 8,946	•
Public Works							٠.
Roads and bridges	*	*	•	•	•	•	•
District 1 roads and bridges							
District 2 roads and bridges		5					
District 3 roads and bridges							
District 4 roads and bridges						    -	
District 5 roads and bridges							
Municipal share of road tax		-					
Airports							
Solid Waste							
Industrial Engineer							

EMS Grant Fund
Budget of Estimated Expenditures
for the Fiscal Year Ending September 30, 1995

Page 2 of 3

County Budget Form D (06/93) Final Expenditure Estimates

Total Estimated Expenditures, Other Financing Uses and Ending Cash Balance	Ending cash balance	Other financing uses	Total Estimated Expenditures	Other Departments or Programs	Total debt service	Fiscal fees	Interest	Principat	Debt Service					County Budget form D (06/93) Final Expenditure Estimates
s 31,893	\$ 22,947	*	\$ 8,946		•			•		TOTAL	,			
			*	•	•			•	-	Personal Services	Budget of E or the Fiscal Ye	EMS Grant	Le	•
			•	•	•			•		Contractual Services	Budget of Estimated Expenditures For the Fiscal Year Ending September 30, 1995		Leflore c	
			*	*	•			*		Consumable Supplies & Materials	tures ber 30, 19 <u>95</u>	Š	County	
			*	*	•			•		Grants, Subsidies & Allocations				Pag
			\$ 8,946	•	*			•		Debt Service				Page 3 of 3
			*	*	•			5		Capital Outlay		•		

TOTAL BEGINNING CASH, BUDGETED REVENUE AND BUDGETED AND OTHER FINANCING SOURCES

204-209 Tax and Ad Valorem (Other than tax levy)
210-229 Licenses, Commissions, and Other Revenues
230-249 Fines and Forfeitures
Intergovernmental Revenue:
250-259 Federal Sources
State Sources:
260-279 State Grants
280-299 State Shared Revenues
300-319 Local Sources
320-329 Charges for services
330-339 Use of Money and Property
340-379 Miscellaneous Revenue
TOTAL BUDGETED REVENUE
380-399 Other Financing Sources
Cash Balance at end of year
TOTAL BUDGETED REVENUE, OTHER FINANCING SOURCES,
AND CASH BALANCE AT BEGINNING OF YEAR
Amount Necessary to be Raised by Tax Levy Net of Homestead Exemption Reimbursement

11 \$ 210,000

231,349

E911 Emergency Communications FUND
Budget of Estimated Revenues
For the Fiscal Year Ending September 30, 1995

County Budget Form (06/93) Final Revenue Estimates

County Budget Form D (06/93) Final Expenditure Estimates

	TOTAL	Personal Services	Contractual Services	Consumable Supplies & Materials	Grants, Subsidies & Allocations	Debt Service	Capital Outley
Public Safety, continued							
School crossing guards	8	\$	*	\$	•	**	\$
E911 Emergency Communications	231,349	142,545	77,500	7,850		3,454	
Flood control							
Yazoo/Mississippi Delta Levee District							
Mississippi Levee District							
Other flood control							
Other public safety							
Total public safety	\$ 231,349	<b>\$</b> 142,545	\$ 77,500	\$ 7,850	*	<b>3</b> ,454	•
Public Works							,
Roads and bridges	•	•	\$	\$	•	•	*
District 1 roads and bridges							
District 2 roads and bridges							
District 3 roads and bridges							
District 4 roads and bridges							
District 5 roads and bridges							
Municipal share of road tax							
Airports							
Solid Waste							
Industrial Engineer							

Leflore county

Leflore county

Leflore county

Communications fund

Budget of Estimated Expenditures

For the fiscal Year Ending September 30, 1995

Page 1 of 2

	TOTAL	Personal Services	Contractual Services	Consumable Supplies & Materials	Grants, Subsidies & Allocations	Debt Service	Capital Outlay
Debt Service		,					
Principal	•	3	\$	\$	\$	\$	*
Interest							
Fiscal fees				.;;			
Total debt service	\$	8	\$	\$	3	8	\$
Other Departments or Programs	9	3	3.	3	\$	3	•
Total Estimated Expenditures	\$ 231,349	<b>\$</b> 142,545 <b>\$</b>	\$ 77,500 \$	\$ 7,850	•	\$ 3,454	•
Other financing uses	8						
Ending cash balance	•						
Total Estimated Expenditures, Other Financing Uses and: Ending Cash Balance	<b>\$</b> 231,349						

E911 Emergency
Communications
Budget of Estimated Expenditures
for the Fiscal Year Ending September 30, 1995

Page 2 of 2

County Budget Form r(06/93) Final Revenue Estimates

204-209 Tax and Ad Valorem (Other than tax levy)
210-229 Licenses, Commissions, and Other Revenues
230-249 Fines and Forfeitures
Intergovernmental Revenue:
250-259 Federal Sources State Sources:
260-279 State Grants
280-299 State Shared Revenues
300-319 Local Sources

TOTAL BUDGETED REVENUE 380-399 Other Financing Sources Cash Balance at end of year

320-329 Charges for services 330-339 Use of Money and Property 340-379 Miscellaneous Revenue

TOTAL BUDGETED REVENUE, OTHER FINANCING SOURCES,
AND CASH BALANCE AT BEGINNING OF YEAR
Amount Necessary to be Raised by Tax Levy Net of Homestead Exemption Reimbursement

TOTAL BEGINNING CASH, BUDGETED REVENUE AND BUDGETED AND OTHER FINANCING SOURCES

16 \$ 29,563

29,563

<u>ر</u> ر

9,000 TOTAL

Budget of Estimated Revenues For the Fiscal Year Ending September 30, 1995

LEFLORE COUNTY
Law Library

FUND

10,

Mesith and letfere, continued   Services   Services   Services   Services   Services   Services   Services   Subsidies & Sub	-	ř	Budget of Estimated Expenditures for the Fiscal Year Ending September 30, 1995	stimated Expendit or Ending Septemb	er 30, 19 <u>95</u>			
S   S   S   S   S   S   S   S   S   S		TOTAL	Personal Services	Contractual Services	Consumable Supplies & Materials	Grants, Subsidies & Allocations	Debt Service	Capital Outlay
setters         \$ </td <td>Health and Welfare, continued</td> <td></td> <td></td> <td></td> <td></td> <td></td> <td></td> <td></td>	Health and Welfare, continued							
S   S   S   S   S   S   S   S   S   S	Region 3 DHS	*	•	•	•	*		•
Section   Sect	Food Network							
S   S   S   S   S   S   S   S   S   S	Total health and welfare	*	*	•	•	•	*	•
Traction	Culture and Recreation							
testion     26,338     5,338     2,200     18,000 <td>Cottonlandia</td> <td>\$</td> <td>\$</td> <td>\$</td> <td>\$</td> <td>•</td> <td>•</td> <td>•</td>	Cottonlandia	\$	\$	\$	\$	•	•	•
tration     26,338     5,338     2,200     18,000     18,000     18,000       recreation     \$ 26,338     \$ 5,338     \$ 2,200     \$ 18,000     \$ 3     \$ 18,000     \$ 3     \$ 3       recreation     \$ 26,338     \$ 5,338     \$ 2,200     \$ 18,000     \$ 3	Civic Center							
tration     26,338     5,338     2,200     18,000     18,000       recreation     \$ 26,338     \$ 5,338     \$ 2,200     \$ 18,000     \$ \$ \$ \$ \$ \$ \$ \$ \$ \$ \$ \$ \$ \$ \$ \$ \$ \$ \$	Recreation							
tration     26,338     5,338     2,200     18,000                   I recreation     \$ 26,338     \$ 5,338     \$ 2,200     \$ 18,000     \$     \$     \$       I recreation     \$ 26,338     \$ 5,338     \$ 2,200     \$ 18,000     \$     \$     \$     \$       I recreation     \$ 26,338     \$ 5,338     \$ 2,200     \$ 18,000     \$     \$     \$     \$       I recreation     \$ 26,338     \$ 5,338     \$ 2,200     \$ 18,000     \$     \$     \$     \$       I recreation     \$ 26,338     \$ 5,338     \$ 2,200     \$ 18,000     \$     \$     \$     \$       I recreation     \$ 26,338     \$ 5,338     \$ 2,200     \$ 18,000     \$     \$     \$     \$       I recreation     \$ 26,338     \$ 2,200     \$ 18,000     \$     \$     \$     \$     \$       I recreation     \$ 26,338     \$ 2,200     \$ 18,000     \$     \$     \$     \$     \$     \$     \$       I recreation     \$ 26,338     \$ 2,200     \$ 18,000     \$	Park areas					,		
tration     26,338     5,338     2,200     18,000     18,000       recreation     \$ 26,338     \$ 5,338     \$ 2,200     \$ 18,000     \$ \$     \$ \$       recreation     \$ 26,338     \$ 5,338     \$ 2,200     \$ 18,000     \$ \$     \$ \$     \$ \$       stural Resources     \$ \$ \$ \$ \$ \$ \$ \$     \$ \$ \$ \$ \$ \$ \$ \$     \$ \$ \$ \$ \$ \$ \$     \$ \$ \$ \$ \$ \$ \$       districts     \$ \$ \$ \$ \$ \$ \$ \$ \$ \$ \$     \$ \$ \$ \$ \$ \$ \$ \$	Other parks							
26,338   5,338   2,200   18,000	Libraries administration							
recreation	Law Library	26,338	5,338	2,200				800
recrestion	Other culture and recreation							
S   S   S   S   S   S   S   S   S   S	Total culture and recreation				\$	\$	8	800
eturel Resources  S S S S S S S S S S S S S S S S S S S	Education	•	•	•	\$	\$	*	•
districts S	Conservation of Natural Resources					٠,		
Patusha Bayou  Soil Conservation	Drainage districts	•	•	*	8	\$	*	
Palusha Bayou Soil Conservation	Water management districts	-						
Soil Conservation	Palusha Bayou							
	Soil Conservation							

Law Library

43/

Total Estimated Expenditures, Other Financing Uses and Ending Cash Balance	Ending cash belance	Other financing uses	Total Estimated Expenditures	Other Departments or Programs	Total debt service	Fiscal fees	Interest	Principal	Debt Service	
				-						
29,563	3,225		\$ 26,338					*		TOTAL
			\$ 5,338	•	-			•		Personal Services
			\$ 2,200	•	•			•	•	Contractual Services
			§ 18,000	*	*			*		Consumable Supplies & Materials
			•	•	-			•		Grants, Subsidies & Allocations
			•	\$	•			•		Debt Service
			<b>\$</b> 800	•	•			•		Capital Outley

Leflore County

Law Library Fund

Budget of Estimated Expenditures

For the fiscal Year Ending September 30, 1995

Page 2 of 2

ا

204-209 Tax and Ad Valorem (Other than tax levy)
210-229 Licenses; Commissions, and Other Revenues
230-249 Fines and Forfeitures
Intergovernmental Revenue:
250-259 Federal Sources
State Sources:
260-279 State Grants
280-299 State Shared Revenues
300-319 Local Sources
300-319 Local Sources
300-319 Charges for services
300-329 Charges for services
300-319 Miscellaneous Revenue

TOTAL BUDGETED REVENUE
380-399 Other Financing Sources
Cash Balance at end of year

TOTAL BUDGETED REVENUE, OTHER FINANCING SOURCES,
AND CASH BALANCE AT BEGINNING-OF YEAR
Amount Necessary to be Raised by Tax Levy Net of Homestead Exemption Reimbursement

TOTAL BEGINNING CASH, BUDGETED REVENUE AND BUDGETED AND OTHER FINANCING SOURCES

LEFLORE COUNTY
Sheriff's Narcotics
Budget of Estimated Revenues
For the Fiscal Year Ending September 30, 1995

County Budget Form r(06/93) Final Revenue Estimates

107.

County Budget form D (06/93) Final Expenditure Estimates

	TOTAL	Personal Services	Contractual Services	Consumable Supplies & Materials	Grants, Subsidies & Allocations	Debt Service	Capital Outlay
General Government, continued							
Other general government	•	8	•	\$	•	8	*
Total general government	\$	8	\$	\$	•	*	•
Public safety							
Sheriff administration	8	8	\$	8	\$	\$	*
Sheriff's Narcotics	26,000	15,835	2,215		7,950		
Custody of prisoners							
Juvenile Holding							
Communication services							
Automotive services							
Redicat services							
Red Cross							
Ambulance service							
EMS Grant							
Fire Protection							
Other fire							
Civil defense							
National Guard armories							
Constables							
County patrolmen							

Sheriff's Narcotics fund

Budget of Estimated Expenditures
for the Fiscal Year Ending September 30, 1995

Page 1 of

	TOTAL	Personal Services	Contractual Services	Consumable Supplies & Materials	Grants, Subsidies & Allocations	Debt Service	Capital Outley
Public Sefety, continued							
School crossing guards	\$	\$	*	\$	*	•	•
E911 Emergency Communications							
Flood control							
Yazoo/Mississippi Delta Levee District							
Mississippi Levee District							
Other flood control							
Other public safety							
Total public safety	\$ 26,000	<b>\$</b> 15,835	\$ 2,215	•	<b>\$</b> 7,950	*	*
Public Works							
Roads and bridges	•	•	•	*	*	•	•
District 1 roads and bridges							
District 2 roads and bridges							
District 3 roads and bridges		.!					
District 4 roads and bridges							
District 5 roads and bridges							
Municipal share of road tax							
Airports							
Solid Waste							
Industrial Engineer							

Sheriff's Narcoticsund Budget of Estimated Expenditures for the Fiscal Year Ending September 30, 1995


Page 2 of 3

1980年1980年8

435

Linat Exheuritaine Estimates		•			7997	raya Jvi J	
		Lef Sheriff Budget of Es	Leflore county Sheriff's Narcotics Fund udget of Estimated Expenditures	County CS Fund			
	70	Budget of Estimated Expenditures For the Fiscal Year Ending September 30, 1995	timated Expendit r Ending Septemb	er 30, 19 <u>95</u>			
	TOTAL	Personal Services	Contractual Services	Consumable Supplies & Naterials	Grants, Subsidies & Allocations	Debt Service	Capital Outlay
Debt Service							
Principal	*	8	•	\$	\$	•	•
Interest							
Fiscol fees							
Total debt service	•	•	8	\$	8	\$	\$
Other Departments or Programs	•	•	\$	8	3	9	•
Total Estimated Expenditures	s 26,000	<b>\$</b> 15,835	<b>3</b> 2,215	\$	<b>\$</b> 7,950	\$	\$
Other financing uses	\$						
Ending cash balance	\$ 5,000						
Total Estimated Expenditures, Other Financing Uses and Ending Cash Balance	<b>3</b> 31,000						

Page 3 of



County Budget Form r(06/93) Final Revenue Estimates

.

等连身人员 人名

所傳製:

公司 糖醇

437

_							
	TOTAL	Personal Services	Contractual Services	Consumable Supplies & Materials	Grants, Subsidies & Allocations	Debt Service	Capital Outley
Public Safety, continued							
School crossing guards	*	•	•	•	*	*	\$0
E911 Emergency Communications						٠	
Flood control							
Yazoo/Mississippi Delta Levee District			-				
Mississippi Levee District							
Other flood control							
Other public safety							
Total public safety	•	-	•	*	*	•	-
Public Works							
Roads and bridges	•		\$	S	•	•	*
District 1 roads and bridges							
District 2 roads and bridges							
District 3 roads and bridges							
District & roads and bridges							
District 5 roads and bridges							
Municipal share of road tax		,					
Airports							
Solid Waste	343,416	157,903	109,476	43,725		32,312	
Industrial Engineer							

Solid Waste Fund
Budget of Estimated Expenditures
for the Fiscal Year Ending September 30, 1995

Page 1 of 3

	ē	Solid Waste Budget of Estimated r the Fiscal Year Ending	Expend	Fund  tures  ber 30, 19 <u>95</u>			
	TOTAL	Personal Services	Contractual Services	Consumable Supplies & Materials	Grants, Subsidies & Allocations	Debt Service	Capital Outlay
Public Works, continued					:		
Other Public Works	\$	•	\$	\$	\$		•
Total public works	\$ 343,416	<b>\$</b> 157,903	<b>109,476</b>	<b>\$</b> 43,725	\$	\$ 32,312	•
Health and Welfare							,
Public health administration	•	•	*	*	8	*	*
Other public health administration							
Communicable disease control							
Rabies and animal control							
Mosquito and pest control							
Burn Center							
Mental Health					1 4		
Congregate Meals							
Department of Human Services							
General assistance (paupers)							
Council on aging							
Human resource agency							
Food stemps							
Commodities distribution							
County home							
Family & Children's Services							

Page 2 of 3

· 乾 · 数

439

County Budget form D (06/93) Final Expenditure Estimates

-	FO	ror the riscat lear craing aspicancer 30, 1755	r chairig septem	er 30, 1755	·		
	TOTAL	Personal Services	Contractual Services	Consumble Supplies & Materials	Grants, Subsidies & Allocations	Debt Service	Capital Outlay
Debt Service							
Principal	•	3	•	\$	\$	*	*
Interest							
Fiscal fees							
Total debt service	5	•	*	*	•	•	•
Other Departments or Programs	\$	\$	8.	\$	•	•	•
Total Estimated Expenditures	<b>3</b> 343,416	343,416 8 157,903 8		109,476 3 43,725		32,312	:
Other financing uses	\$						
Ending cash balance	\$						
Total Estimated Expenditures, Other Financing Uses and Ending Cash Balance	<b>3</b> 343,416						

4 4 4

Solid Waste

Budget of Estimated Expenditures

For the Fiscal Year Ending September 30, 1995

Page 3 of

.112

County Budget Form r[06/93] Final Revenue Estimates 260-279 State Grants
280-299 State Shared Revenues
00-319 Local Sources

204-209 Tax and Ad Valorem (Other than tax levy)
210-229 Licenses, Commissions, and Other Revenues
230-249 Fines and Forfeitures
Intergovernmental Revenue:
250-259 Federal Sources
State Sources:

TOTAL BUDGETED REVERIUE 380-399 Other Financing Sources Cash Balance at end of year 120-329 Charges for services 130-339 Use of Money and Property 140-379 Miscellaneous Revenue

TOTAL BUDGETED REVENUE, OTHER FINANCING SOURCES,
AND CASH BALANCE AT BEGINNING OF YEAR
Amount Necessary to be Raised by Tax Levy Net of Homestead Exemption Reimbursement

TOTAL BEGINNING CASH, BUDGETED REVENUE AND BUDGETED AND OTHER FINANCING SOURCES

\$ 232,913

TOTAL

MDCC Maintenance

Budget of Estimated Revenues For the Fiscal Year Ending September 30, 1995 FUND

		Le	Leflore	County	• • •		
	Fo	MDCC Maintenance Fund Budget of Estimated Expenditures for the fiscal Year Ending September 30, 1995	ntenance stimated Expendi or Ending Septem	Fund Stures mber 30, 19 <u>95</u>	`.	· .	
	TOTAL	Personal Services	Contractual Services	Consumable Supplies & Materials	Grants, Subsidies & Allocations	Debt Service	Capital Outlay
Mealth and Welfare, continued				:			
Region 3 DHS	8	•	•	8	8	\$	\$
Food Network							
Total health and welfare	•	•	•	•	•	•	•
Culture and Recreation							
COLLOHIGHOTO	•	•		•	•	•	•
Recreation							
Park areas							
Other parks							
Libraries administration							
Law Library							
Other culture and recreation							
Total culture and recreation	•	\$	\$	\$	\$	•	\$
Education	<b>\$</b> 232,913	•	•	3	<b>3</b> 232,913	1	•
Conservation of Watural Resources							
Drainage districts	•	*	•	•	•	•	•
Water management districts							
Palusha Bayou							
Soil Conservation							
				0.0			

1541年10位 机新克克利面动作 油油机 碳镁纖红

Æ

		•					
	TOTAL	Personal Services	Contractual Services	Consumable Supplies & Materials	Grants, Subsidies & Allocations	Debt Service	Capital Outley
Debt Service							
Principal	\$	•	8	•	•	8	•
Interest							
Fiscal fees							
Total debt service	•	•	•	•	•	•	•
Other Departments or Programs	*	*	*	*	*	*	*
Total Estimated Expenditures	<b>\$</b> 232,913	•	\$	\$	232,913	*	•
Other financing uses	\$						
Ending cash balance	•						
Total Estimated Expenditures, Other Financing Uses and Ending Cash Balance	<b>3</b> 232,913						
			100				The second secon

Leflore County

NDCC Maintenance Fund
Budget of Estimated Expenditures
For the fiscal Year Ending September 30, 1995

Page 2 of

State Sources:
260-279 State Grants
280-299 State Shared Revenues
300-319 Local Sources
320-329 Charges for services
330-339 Use of Money and Property
340-379 Miscellaneous Revenue 443 TOTAL BUDGETED REVENUE
380-399 Other Financing Sources
Cash Balance at end of year TOTAL BUDGETED REVENUE, OTHER FINANCING SOURCES,
AND CASH BALANCE AT BEGINNING OF YEAR
Amount Necessary to be Raised by Tax Levy Net of Homestead Exemption Reimbursement 204-209 Tax and Ad Valorem (Other than tax levy)
210-229 Licenses, Commissions, and Other Revenues
230-249 Fines and Forfeitures
Intergovernmental Revenue: TOTAL BEGINNING CASH, BUDGETED REVENUE AND BUDGETED AND OTHER FINANCING SOURCES County Budget Form r[06/93] Final Revenue Estimates 250-259 Federal Sources Budget of Estimated Revenues For the Fiscal Year Ending September 30, 1995 LEFLORE COUNTY 116,457 114

County Budget form 0 (06/93) Final Expenditure Estimates					Paga	Page 1 of 2	
		Le	Leflore C	County		,	
		MDCC Building		Ē			:
		Budget of Estimated Expenditures for the Fiscal Year Ending September 30, 1995	timeted Expendit	tures er 30, 19 <u>95</u>			•
	TOTAL	Personal Services	Contractual Services	Consumable Supplies &	Grants, Subsidies &	Debt Service	Capital Outlay
Health and Welfare, continued				:			
Region 3 DHS	8	•	3	•	5	•	•
Food Network							
Total health and welfare	\$	\$	\$	\$	\$	•	•
Culture and Recreation							
Cottonlandia	\$	•	\$	\$	\$	\$	\$
Civic Center							
Recreation							
Pork ereas							
Other parks							
Libraries administration							
Law Library						J	
Other culture and recreation							
Total culture and recreation	•	*	-	5	5	<b>3</b>	*
Education	<b>\$</b> 116,457	•	5	\$	<b>s</b> 116,457	\$	\$
Conservation of Natural Resources					٠.		
Drainage districts	•	\$	•	\$	•	*	•
Vater management districts							
Palusha Bayou							
Sail Conservation							

		_				_	` ~						
Total Estimated Expenditures, Other Financing Uses and Ending Cash Balance	Ending cash balance	Other financing uses	Total Estimated Expenditures	Other Departments or Programs	Total debt service	Fiscal fees	Interest	Principal	Debt Service				County Budget form D (06/93) Final Expenditure Estimates
<b>\$</b> 116,457	\$	•	\$ 116,457	•	•			•		TOTAL	70		
			•	•	-			•		Personal Services	For the Fiscal Year Ending September 30, 1995	MDCC	Lef
			•	•	5			•		Contractual Services	Budget of Estimated Expenditures Fiscal Year Ending September 3	ding	Leflore
			•	•	•			•		Consumable Supplies & Materials	tures ber 30, 19 <u>95</u>	Fuel .	
			\$ 116,457	•	5			•		Grants, Subsidies & Allocations			Page
			•	•	•			•		Debt Service			Page 2 of2
			•	•	•			•		Capital Outley			

446 TOTAL BUDGETED REVENUE, OTHER FINANCING SOURCES,
AND CASH BALANCE AT BEGINNING OF YEAR
Amount Necessary to be Raised by Tax Levy Net of Homestead Exemption Reimbursement TOTAL BEGINNING CASH, BUDGETED REVENUE AND BUDGETED AND OTHER FINANCING SOURCES TOTAL BUDGETED REVENUE 380-399 Other Financing Sources Cash Balance at end of year 204-209 Tax and Ad Valorem (Other than tax levy)
210-229 Licenses, Commissions, and Other Revenues
230-249 Fines and Forfeitures
Intergovernmental Revenue:
250-259 Federal Sources County Budget Form r[06/93] Final Revenue Estimates 120-329 Charges for services 130-339 Use of Money and Property 140-379 Miscellaneous Revenue State Sources:
260-279 State Grants
280-299 State Shared Revenues
300-319 Local Sources LEFLORE COUNTY

Agriculture Research
FU
Budget of Estimated Revenues
For the Fiscal Year Ending September 30, 1995 GNUF

De Sty

447

County Budget Form D (06/93) Final Expenditure Estimates

	TOTAL	Personal Services	Contractual Services	Consumable Supplies & Materials	Grants, Subsidies & Allocations	Debt Service	Capital Outlay .
Conservation of Natural Resources, continued							
County extension	3	\$	\$	\$	\$	•	•
Delta Livestock							
Agriculture Research	105,976				105,976		·
Total conservation of natural resources	<b>1</b> 05,976	3	\$	\$	<b>3</b> 105,976	\$	\$
Economic Development and Assistance							
Public housing projects	•	•	*	\$	8	*	•
Other urban redevelopment and housing							
Planning and development district							
Community Development Block Grant							
Advertising county resources							
Other economic development							
Other economic opportunity, development and assistance							
Total economic development and assistance	•	*	\$	•	•	•	\$
Capital Projects	•		•	•	•	*	*

Leffore county
Agriculture Research
Budget of Estimated Expenditures
on fiscal tear Ending September 30, 1995

Page 1 of

	TOTAL	Personal Services	Contractual Services	Consumeble Supplies & Materials	Grants, Subsidies & Allocations	Debt Service	Capital Outlay
Debt Service							
Principal	\$	\$	\$	\$	•	\$	•
Interest							
Fiscal fees						1.7	
Total debt service	8	•	\$	3	3	\$	8
Other Departments or Programs		*	*	\$	\$	8	8
Total Estimated Expenditures	<b>\$</b> 105,976	•	•		<b>\$</b> 105,976	•	•
Other financing uses	\$						
Ending cash balance	\$						
Total Estimated Expenditures, Other Financing Uses and Ending Cash Balance	105,976						

Agriculture Research and Budget of Estimated Expenditures for the Fiscal Year Ending September 30, 1995

Page 2 of

TOTAL BEGINNING CASH, BUDGETED REVENUE AND BUDGETED AND OTHER FINANCING SOURCES

449 TOTAL BUDGETED REVENUE, OTHER FINANCING SOURCES,
AND CASH BALANCE AT BEGINNING OF YEAR
Amount Necessary to be Raised by Tax Levy Net of Homestead Exemption Reimbursement TOTAL BUDGETED REVENUE
380-399 Other Financing Sources
Cash Balance at end of year 320-329 Charges for services 330-339 Use of Money and Property 340-379 Miscellaneous Revenue 204-209 Tax and Ad Valorem (Other than tax levy)
210-229 Licenses, Commissions, and Other Revenues
230-249 Fines and Forfeitures
Intergovernmental Revenue:
250-259 Federal Sources County Budget Form r(06/93) Final Revenue Estimates 260-279 State Grants 280-299 State Shared Revenues 300-319 Local Sources Budget of Estimated Revenues For the Fiscal Year Ending September 30, 1895 LEFLORE COUNTY Mapping and Reappraisal FUND 141,500 500 124

45D

•	TATOT	Personal Services	Contractual Services	Materials  Materials	Grants, Subsidies & Allocations	Debt Service	Capital Outlay
General Government							
General County Administration	\$	\$	•	\$	9	8	•
Chancery Clerk's department							
Circuit Clerk's department							
Tax Assessor's department	116,837	107,987	5,700	2,650		1	500
Tex Collector's department							
Tax Assessor/Collector's department							
Other general administration		•					
County Administrator's department							
Financial Adm/Comptroller's department							
Purchasing administration department							
Inventory administration department							
Receiving administration department							
Other financial administration				,		*****	
Board Attorney (full time)							
Other Law							
Personnel administration			į				
Other personnel administration				•			
Superintendent of Education's dept.							
Maintenance of buildings and grounds							

Mapping and Reappraisal Fund

Budget of Estimated Expenditures
for the figal Year Ending September 30, 1995

Page 1 of 4

45/

County Budget Form D (06/93) Final Expenditure Estimates

		TOTAL	Personal Services	Contractual Services	Consumable Supplies & Materials	Grants, Subsidies & Allocations	Debt Service	Capital Outlay
	General Government, continued	731 051	230.70	003 03	5 500	· ·		10 000
	Data processing (EDP)	\$ 1/2,170	\$ 24,000	\$ 02,000	\$ 7,000	\$	5	8 10,000
Ž,	Reappraisal and mapping	174,543	114,625	55,250	2,650		1,018	1,000
. strain.	Veteran service office							
<b>i</b>								
j	Chancery court							
_	Circuit court					,	,	•
	County court							
;	Juveni le court							
, N	family court						,	
· .	Lunacy court							
	Justice court							
, i	Coroner and Ranger							
	District Attorney							
	County Attorney							
	Public Defender							
	Court administration		·					
	Other judicial							
	Elections							
	Other elections							

Mapping & Reappraisal Fund
Budget of Estimated Expenditures
for the fiscal Year Ending September 30, 19 95

Page 2 of

			7				
	TOTAL	Personal Services	Contractual Services	Consumable Supplies & Materials	Grants, Subsidies & Allocations	Debt Service	Capital Outlay
General Government, continued		,					
Other general government	•	\$	*	\$	\$	8	*
Total general government	\$ 470,536	\$ 316,668	\$ 130,550	\$ 10,800	*	\$ 1,018	\$ 11,500
Public safety							
Sheriff administration	•	*	1	\$	*	\$	*
Sheriff's Narcotics							
Custody of prisoners							
Juvenile Holding							
Communication services							
Automotive services							
Medical services							
Red Cross							
Ambulance service							
EMS Grant							
Fire Protection							
Other fire							
Civil defense							
National Guard armories							
Constables							
County patrolmen							

Mapping & Reappraisal fund
Budget of Estimated Expenditures
for the Kiscal Year Ending September 30, 19 95

Page 2 of

1. 黄色 1.

453

County Budget Form D (06/93) Final Expenditure Estimates

	ı	For the Fiscal Year Ending September 30, 1922	or Ending Septem	ber 30, 19 <u>22</u>		
	TOTAL	Personal Services	Contractual Services	Consumable Supplies & Naterials	Grants, Subsidies & Allocations	Debt Service
Pebt Service						
Principal	•	\$	\$	\$	\$	*
Interest						
Fiscal fees	_					
Total debt service	5	5	3	•	3	8
Other Departments or Programs	8	\$	1	\$		\$
Total Estimated Expenditures	s 470,536		316,668 8 130,550	10,800		s 1,018
Other financing uses	8					
Ending cash balance	<b>s</b> 114,887					
Total Estimated Expenditures, Other Financing Uses and Ending Cash Balance	\$ 585,423					

1944

\* Mapping and
Reappraisal fund
Budget of Estimated Expenditures
for the Fiscal Year Ending September 30, 1995

Page 4 of 4

454 TOTAL BEGINNING CASH, BUDGETED REVENUE AND BUDGETED AND OTHER FINANCING SOURCES TOTAL BUDGETED REVENUE, OTHER FINANCING SOURCES,
AND CASH BALANCE AT BEGINNING OF YEAR
Amount Necessary to be Raised by Tax Levy Net of Homestead Exemption Reimbursement TOTAL BUDGETED REVENUE: 380-399 Other Financing Sources Cash Balance at end of year County Budget Form (106/93) Final Revenue Estimates 120-329 Charges for services 130-339 Use of Money and Property 340-379 Miscellaneous Revenue 204-209 Tax and Ad Valorem (Other than tax levy)
210-229 Licenses, Commissions, and Other Revenues State Sources:
260-279 State Grants
280-299 State Shared Revenues
300-319 Local Sources ergovernmental Revenue: 250-259 Federal Sources Budget of Estimated Revenues For the Fiscal Year Ending September 30, 1995 LEFLORE COUNTY GNU

45<u>\$</u>

	TOTAL	Personal Services	Contractual Services	Consumable Supplies & Materials	Grants, Subsidies & Allocations	Debt Service	Capital Outley
Debt Service				-	77.7		
Principal	\$	\$	\$	*	\$	\$	•
Interest							
Fiscal fees							
Total debt service	8	•	5	•		•	•
Other Departments or Programs	*	*	•	\$	•	•	•
					-1225		
Total Estimated Expenditures	\$		\$	\$	*	8	*
Other financing uses	\$ 116,457						
Ending cash balance	•	ar (					
Total Estimated Expenditures, Other Financing Uses and Ending Cash Balance	116,457						

MAR MI

ESCION

Budget of Estimated Expenditures
for the Fiscal Year Ending September 30, 1995

Page 1 o

在文字 凝血

457

				7			
	TOTAL	Personal Services	Contractual Services	Consumable Supplies & Materials	Grants, Subsidies & Allocations	Debt Service	Capital Outley
Public Works, continued							
Other Public Works	•	8	•	*	*	*	•
Total public works	•	\$	8	•		•	•
Health and Welfare							
Public health administration	*		\$	•	•	•	*
Other public health administration							
Communicable disease control							
Rabies and animal control							
Mosquito and pest control							
Burn Center	28,457	,			28,457		
Mental Health							
Congregate Meals							
Department of Human Services							
General assistance (paupers)							
Council on aging							
Ruman resource agency							
Food stamps							
Commodities distribution							
County home							
Family & Children's Services							

Burn Center Fund
Budget of Estimated Expenditures
for the fjacal Year Ending September 30, 1995

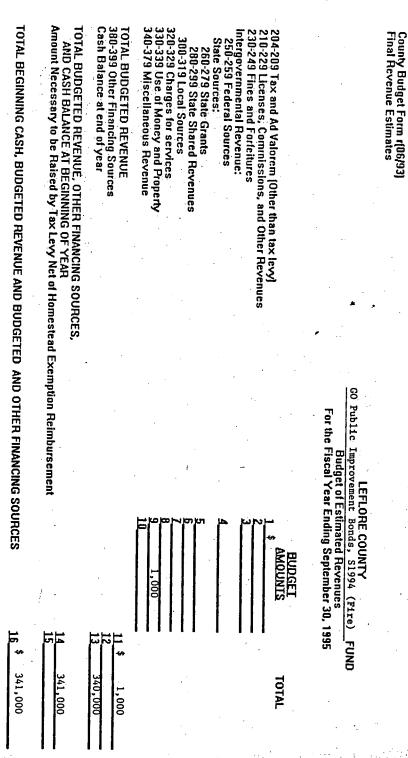
Page 1 of

Final Expenditure Estimates	7	Leflore county  Burn Center Fund  Budget of Estimated Expenditures  For the Fiscal Year Ending September 30, 1995	Leflore C enter estimated Expendi	County Fund Situres More 30, 19 <u>95</u>	70	Page 201 3	
	TOTAL	Personal Services	Contractual Services	Consumable Supplies & Materials	Grants, Subsidies & Allocations	Debt Service	Capital Outlay
Health and Welfare, continued							
Region 3 DHS	•	8	\$	*	8	*	•
Food Network							
Total health and welfare	\$ 28,457	•	•	•	<b>\$</b> 28,457	•	*
Culture and Recreation							
Cottonlandia	•	•	*	•	•	*	*
Civic Center							
Recreation							
Park areas							
Other parks							
Libraries administration							
Law Library							
Other culture and recreation							
Total culture and recreation	*	*	-	•	*	•	•
Education	*	*	•	*	•	•	•
Conservation of Natural Resources							
Drainage districts	\$	\$	5	\$	•	•	•
Water management districts							
Palusha Bayou							
Soil Conservation							
				e.f. Katawa	A CONTRACTOR OF THE PROPERTY O		

128 **(1)** 

有点感

County Budget Form D (06/93) Final Expenditure Estimates		•			Page	Page 3 of 3	
		Lef	Leflore c	County			
		Burn Center		3			
	7	Budget of Estimated Expenditures for the Fiscal Year Ending September 30, 1995	Budget of Estimated Expenditures e Fiscal Year Ending September 1	tures ber 30, 19 <u>95</u>	- 1		
	TOTAL	Personal Services	Contractual Services	Consumable Supplies & Materials	Grants, Submidies & Allocations	Debt Service	Capital Outley
Debt Service							
Principal	\$	*	\$	\$	8	•	8
Interest							
Fiscal fees							
Total debt service	•	\$	•	5	\$	8	3
Other Departments or Programs	•	•	-	•	•	3	•
Total Estimated Expenditures	<b>\$</b> 28,457	•			<b>3</b> 28,457	•	
Other financing uses	8						
Ending cash belance	\$						
Total Estimated Expenditures, Other Financing Uses and Ending Cash Balance	\$ 28,457						



1996年1996年

A CONTRACTOR

461

	Fo	for the Riscal Year Ending September 30, 19 <u>95</u>	r Ending Septent	ær 30, 19 <u>95</u>			
	TOTAL	Personal Services	Contractual Services	Consumable Supplies & Materials	Grants, Subsidies & Allocations	Debt Service	Capital Outlay
General Government, continued							
Other general government	\$	•	*	•	•	•	*
Total general government	*	8	*	*	•	•	•
Public safety							
Sheriff administration	9	•	•	•	•	•	•
Sheriff's Narcotics							
Custody of prisoners							
Juvenile Holding							
Communication services							
Automotive services							
Medical services							
Red Cross							
Anbulance service							
EMS Grant							
Fire Protection							
Other fire	341,000		40,000	`			301,000
Civil defense							
National Guard ermories							
Constables							
County patrolmen							·

Go Public Improvement Fund Bonds, \$1994 (Fire) Fund Budget of Estimated Expenditures for the Nascal Year Ending September 30, 1995

Page 1 of 3

	TOTAL	Personal Services	Contractual Services	Consumable Supplies & Materials	Grants, Subsidies & Allocations	Debt Service	Espital Outlay
Public Safety, continued							
School crossing guards	*	\$	*	•	*	•	•
E911 Emergency Communications	•						
Flood control							
Yazoo/Mississippi Delta Levee District			,				
Mississippi Levee District							
Other flood control							
Other public safety							
Total public safety	\$ 341,000	3	\$ 40,000	8	3	•	\$ 301,000
Public Works							
Roads and bridges	*		•	\$	•	•	•
District 1 roads and bridges							
District 2 roads and bridges							
District 3 roads and bridges							
District 4 roads and bridges					-		
District 5 roads and bridges							
Municipal share of road tax							
Airports							
Solid Waste			,				
Industrial Engineer							

Bonds S1994 (Pire) Fund
Bonds S1994 (Pire) Fund
Budget of Estimated Expenditures
for the Fiscal Year Ending September 30, 1995

Page 2 of

ا

	TOTAL	Personal Services	Contractual Services	Consumable Supplies & Materials	Grants, Subsidies & Allocations	Debt Service	Capital Outley
Debt Service							
Principal	\$	\$	\$	\$	\$	\$	
Interest							
Fiscal fees							
Total debt service	•	•	\$	\$	•	\$	•
Other Departments or Programs	\$	\$	\$	\$	\$	\$	\$
	34.1 000		, , , , , , , , , , , , , , , , , , ,				
Other financing uses	•						× × × ×
Ending cash balance	\$						
Total Estimated Expenditures, Other Financing Uses and Ending Cash Balance	\$ 341,000						

Leflore county
a GO Public Improvement
Bonds, S1994 (Fire) Fund
Budget of Estimated Expenditures
for the fiscal Year Ending September 30, 1995

Page 3 of 3

203,849

Fire Protection ru Budget of Estimated Revenues For the Fiscal Year Ending September 30, 1995

County Budget Form r(06/93) Final Revenue Estimates

		70	Fire Protection Fund Budget of Estimated Expenditures For the Nascal Tear Ending September 30, 19 95	tection stimated Expending r Ending Septem	tures er 30, 19 95			
		TOTAL	Personal Services	Contractual Services	Consumable Supplies & Materials	Grants, Subsidies & Allocations	Debt Service	Capital Outlay
	General Government, continued							
	Other general government	•	\$	•	•	•	•	•
Ä.	Total general government	\$	*	•	•	8	•	•
×.	Public safety							
ر فر	Sheriff administration	•	8	*	*	•	•	•
	Sheriff's Narcotics							
	Custody of prisoners							
	Juvenile Holding							
	Communication services							
	Automotive services							
3 :	Medical services							
:	Red Cross							
	Ambulance service							
	EMS Grant							
	Fire Protection	198,274	27,237	22,080	21,100	.48,000	44,657	35,200
	Other fire							
	Civil defense							
	National Guard ermories							
	Constables							
	County patrolmen							

Fire Protection fund
Budget of Estimated Excenditures

Page 1 of

	TOTAL	Personal Services	Contractual Services	Consumable Supplies & Materials	Grants, Subsidies & Allocations	Debt Service	Capital Outlay
Public Safety, continued							
School crossing guards		*	*	*	\$	•	•
E911 Emergency Communications							
Flood control							
Yazoo/Mississippi Delta Levee District							
Mississippi Levee District							
Other flood control							
Other public safety				2		,	
Total public safety	\$ 198,274	<b>3</b> 27,237	\$ .22,080	\$ 21,100	\$ 48,000	\$ 44,657	<b>\$</b> 35,200,
Public Works			,				
Roads and bridges	•	•	•	\$	•	•	5
District 1 roads and bridges							
District 2 roads and bridges							
District 3 roads and bridges							
District 4 roads and bridges							
District 5 roads and bridges							
Municipal share of road tax							
Airports							
Solid Waste		,					·
Industrial Engineer							
	-						

B-13

Fire Protection fund 8udget of Estimated Expenditures for the Fiscal Year Ending September 30, 1995

Page 2 of 3

MINUTES OF THE BOARD OF SUPERVISORS MINUTE BOOK 139

LEFLORE COUNTY, MISSISSIPPI SEPTEMBER 1994

County Budget form D (06/93)
Final Expenditure Estimates

467

y 1 3	_		j.			_	; ===	_			ì
Total Estimated Expenditures, Other Financing Uses and Ending Cash Balance	Ending cash balance	Other financing uses	Total Estimated Expenditures	Other Departments or Programs	Total debt service	Fiscal fees	Interest	Principal	Debt Service		
\$ 203,849	\$ 5,575	•	\$ 198,274	•	*			*	-	TOTAL	7
			<b>\$</b> 27,237	•	•			•		Personal Services	Leflore county  Fire Protection Fund  Budget of Estimated Expenditures for the Fiscal Year Ending September 30, 1995
			\$ 22,080	*	•			•		Contractual Services	Leflore county  Fire Protection fund  Budget of Estimated Expenditures  e Fiscal Year Ending September J
			<b>\$</b> 21,100	•	-			•		Consumable Supplies & Materials	County Fund litures mber 30, 19 <u>95</u>
			<b>48,</b> 000	•	•			\$		Grants, Subsidies & Allocations	
			48,000 8 44,657	•	•			•		Debt Service	
			<b>35,</b> 200	•	•			•		Capital Outlay	

ge 3 of 3

County Budget Form r[06/93] Final Revenue Estimates

State Sources:
260-279 State Grants
280-299 State Shared Revenues
300-319 Local Sources
320-329 Charges for services
320-329 Charges for services
330-339 Use of Money and Property
340-379 Miscellaneous Revenue TOTAL BUDGETED REVENUE, OTHER FINANCING SOURCES,
AND CASH BALANCE AT BEGINNING OF YEAR
Amount Necessary to be Raised by Tax Levy Net of Homestead Exemption Reimbursement TOTAL BUDGETED REVENUE
380-399 Other Financing Sources
Cash Balance at end of year 204-209 Tax and Ad Valorem (Other than tax levy)
210-229 Licenses, Commissions, and Other Revenues 10-249 Fines and Forfeitures tergovernmental Revenue: 250-259 Federal Sources

TOTAL BEGINNING CASH, BUDGETED REVENUE AND BUDGETED AND OTHER FINANCING SOURCES 1,160,000 1,160,000 TOTAL

GO Public Improvement Bonds, S1993 FU
Budget of Estimated Revenues
For the Fiscal Year Ending September 30, 1995 LEFLORE COUNTY

GNUF

	3	Bonds, S. 1993 Fund Budget of Estimated Expenditures For the Miscal Year Ending September 30, 1995	timated Expendit r Ending Septemb	urd ures ser 30, 19 <u>95</u>			•
	TOTAL	Personal Services	Contractual Services	Consumable Supplies & Materials	Grants, Subsidies & Allocations	Debt Service	Capital Outlay
General Government, continued							
Other general government	•	•	-	-	•	•	•
Total general government	•	•	•	•	-	8	•
Public safety							
Sheriff administration	•	*	•	\$	\$	\$	•
Sheriff's Narcotics							
Custody of prisoners							
Juvenile Holding	411,978		411,978				
Comunication services							
Automotive services							
Medical services							
Red Cross							
Ambulance service						•	
EMS Grant							
Fire Protection							
Other fire							
Civil defense							
National Guard armories							
Constables							
County patrolmen							

Pagel of 4

	TOTAL	Personal Services	Contractual Services	Consumable Supplies & Materials	Grants, Subsidies & Allocations	Service	Capital Outlay
Public Safety, continued				•			
School crossing guards	*	*	•	*	\$	•	•
E911 Emergency Communications							
Flood control	,						
Yazoo/Mississippi Delta Levee District	-						
Mississippi Levee District							
Other flood control							
Other public safety	:						
Total public safety	\$ 411,978	•	\$ 411,978	•	•	•	•
Public Works	- 1						. •
Roads and bridges	\$ 748,022	•	<b>s</b> 35,000	*	*	*	<b>\$</b> 713,022
District 1 roads and bridges				-			
District 2 roads and bridges			; ;		٠		
District 3 roads and bridges						1,	
District 4 roads and bridges							
District 5 roads and bridges							
Municipal share of road tax							
Airports							
Solid Waste		•				•	
Industrial Engineer							

"GO Tublic Improvement Bonds, S1993 Fund Budget of Estimated Expenditures for the Fiscal Year Ending September 30, 19<u>95</u>

Page 2. of

47/

Final Expenditure Estimates		•			Page	1 707 4	
	7	Leflore conty  4 GO Fublic Improvement Bonds, S1993 Fund Budget of Estimated Expenditures for the Nacet wear Ending September 30, 1995	Leflore conty GO Public Improvement Bonds, S1993 find Budget of Estimated Expenditures the Nacet Year Ending September 30	und ures er 30, 19 <u>95</u>			
	TOTAL	Personal Services	Contractual Services	Consumable Supplies & Materials	Grants, Subsidies & Allocations	Debt Service	Capital Outlay
Public Works, continued							
Orner runtic Morks	- 1	•		-	-	•	- 1
Total public works	\$ 748,022	8	\$ 35,000	8	•		\$ /13,022
Public health administration	\$	8	\$	•	•	•	
Other public health administration							
Comunicable disease control							
Rabies and animal control							
Mosquito and pest control							
Burn Center							
Mental Health							
Congregate Meals					1		
Department of Human Services							
General assistance (paupers)							
Council on aging							
Human resource agency							
Food stamps							
Commodities distribution			1				
County home							
Family & Children's Services							
		٠.					

Page 3 of

B-14

Į

	TOTAL	Personal Services	Contractual Services	Consumable Supplies & Materials	Grants, Subsidies & Allocations	Debt Service	Capital Outlay
Debt Service							_
Principal	•	\$	\$	\$	\$	•	
Interest							
Fiscal fees							
Total debt service	\$	\$	5	\$	\$	\$	•
Other Departments or Programs	•	\$		•	•	•	•
Total Estimated Expenditures	\$1,160,000 \$	*	\$ 446,978	8	\$	*	\$ 713,022
Other financing uses	•	ESAKA					
Ending cash balance	•						
Total Estimated Expenditures, Other Financing Uses and Ending Cash Balance	<sub>\$</sub> 1,160,000						

\* GO PUBLIC Improvement
Bonds, S1993 fund
Subject of Estimated Expenditures
for the fiscal Year Ending September 30, 1995

ege 4 of

473 TOTAL BUDGETED REVENUE, OTHER FINANCING SOURCES,
AND CASH BALANCE AT BEGINNING OF YEAR
Amount Necessary to be Raised by Tax Levy Net of Homestead Exemption Reimbursement TOTAL BUDGETED REVENUE 380-399 Other Financing Sources Cash Balance at end of year 320-329 Charges for services
330-339 Use of Money and Property
340-379 Miscellaneous Revenue 204-209 Tax and Ad Valorem (Other than tax levy)
210-229 Licenses, Commissions, and Other Revenues
230-249 Fines and Forfeitures
Intergovernmental Revenue:
250-259 Federal Sources TOTAL BEGINNING CASH, BUDGETED REVENUE AND BUDGETED AND OTHER FINANCING SOURCES County Budget Form r[06/93] Final Revenue Estimates State Sources:
260-279 State Grants
280-299 State Shared Revenues
300-319 Local Sources CDBG\_Project\_No.\_2-1139-037-ED-1F93\_\_\_\_FU
Budget of Estimated Revenues
For the Fiscal Year Ending September 30, 1995 . FUND 413,806 463,545 142

							Control of the last of the las
	TOTAL	Personal Services	Contractual Services	Consumable Supplies & Materials	Grants, Subsidies & Allocations	Debt Service	Capital Outlay
Conservation of Natural Resources,							
County extension	s	•	\$	\$	•	\$	•
Delta Livestock							
Agriculture Research							
Total conservation of natural resources	\$	\$8	\$	\$	\$	\$	\$
Economic Development and Assistance				,		-	
Public housing projects	•	*	•	*	8	8	*
Other urban redevelopment and housing							
Planning and development district							
Community Development Block Grant	463,545		59,025				404,520
Advertising county resources							
Other economic development							
Other economic opportunity, development and assistance						,	
Total economic development and assistance	\$ 463,545 <b>\$</b>	•	\$ 59,025	<b>S</b>	•	*	\$ -404,520
Capital Projects	•	*	3	*	•	*	3

CDBG Project NO Fund 2-1139-03/-ED-1F93 Fund Budget of Estimated Expenditures for the Fiscal Year Ending September 30, 1995

Page 1 of 2

47\$

Fiscal fees
Total debt service Other financing uses Total Estimated Expenditures, Other Financing Uses and Ending Cash Balance Ending cash balance Interest Personal Contractual Services Debt Service Capital Outlay

Leflore county

CDBG PROJECT
NO. 2-1139-037-ED-IF fund
Budget of Estimated Expenditures
For the fiscal Year Ending September 30, 1995

142

B-17

County Budget Form D (06/93) Final Expenditure Estimates

•	;			1			
	TOTAL	Personal Services	Contractual Services	Consumable Supplies & Materials	Grants, Subsidies & Allocations	Debt Service	Capital Outlay
Public Works, continued							
Other Public Works	10,000	•	\$ 10,000	*	\$	\$	\$
Total public works	<b>\$</b> 10,000	\$	10,000	8	8	8	\$
Health and Welfare							
Public health administration	•	•	*	\$	*	-	*
Other public health administration							
Communicable disease control							
Rabies and animal control							
Mosquito and pest control							
Burn Center							
Mental Health							
Congregate Meals							
Department of Human Services							
General assistance (paupers)							
Council on aging							
Ruman resource agency							
Food stemps							
Commodities distribution							
County home							
Family & Children's Services							
		•				·. i	
		٠		h-	44	{*	٧.

Leftore county

CDBC Project

No. 2-1139-037-UN-01 Find

Budget of Estimated Expenditures
for the Fiscal Year Ending September 30, 1995

Page 1 of 2

	2	Leflore county  4 CDBG Project NO. 2-1139-037-UN-01 Fund 8 Budget of Estimated Expenditures for the Fiscal Year Ending September 30, 1995	Leflore colere NO. -037-UN-01 of Estimated Expendi	County Fund Itures mber 30, 19 <u>95</u>			
	TOTAL	Personal Services	Contractual Services	Consumable Supplies & Materials	Grants, Subsidies & Allocations	Debt Service	Capital
Debt Service							
Principal	•	•	-	•	•	•	-
Interest							
Fiscal fees							
Total debt service	*	•	•	\$	•	•	•
Other Departments or Programs		*	•	*	\$	•	-
Total Estimated Expenditures	\$ 10,000	•	s 10,000 s	•	8	•	•
Other financing uses	•						
Ending cash balance	•						
Total Estimated Expenditures, Other Financing Uses and Ending Cash Balance	10,000						

County Budget Form D (06/93) Final Expenditure Estimates

٤ أ

Intergovernmental Revenue:
250-259 Federal Sources
State Sources:
260-279 State Grants
260-299 State Shared Revenues
300-319 Local Sources
320-329 Charges for services
330-339 Use of Money and Property
340-379 Miscellaneous Revenue TOTAL BUDGETED REVENUE, OTHER FINANCING SOURCES,
AND CASH BALANCE AT BEGINNING OF YEAR
Amount Necessary to be Raised by Tax Levy Net of Homestead Exemption Reimbursement TOTAL BEGINNING CASH, BUDGETED REVENUE AND BUDGETED AND OTHER FINANCING SOURCES TOTAL BUDGETED REVENUE 380-399 Other Financing Sources Cash Balance at end of year County Budget Form r(06/93) Final Revenue Estimates 204-209 Tax and Ad Valorem (Other than tax levy)
210-229 Licenses, Commissions, and Other Revenues 30-249 Fines and Forfeitures Emergency Disaster 895 FU
Budget of Estimated Revenues
For the Fiscal Year Ending September 30, 1995 LEFLORE COUNTY FUND

Debt Service Principal Interest	TOTAL	Personal Services	Contractual Services	Consumable Supplies & Materials	Grants, Subaldies & Allocations	Debt Service
Fiscal fees		. ,				
Total debt service	•	*	*	•	•	*
Other Departments or Programs	5	•	-	-	•	*
				٠		
Total Estimated Expenditures	*	•	*	*	\$	*
Other financing uses	\$ 66,189					
Ending cash belance	•					
Total Estimated Expenditures, Other Financing Uses and Ending Cash Balance	<b>\$</b> 66,189					

Emergency Disaster 895and
Budget of Estimated Expenditures
for the fiscal Year Ending September 30, 1995

Page 1 of 1

TOTAL BEGINNING CASH, BUDGETED REVENUE AND BUDGETED AND OTHER FINANCING SOURCES

481

State Sources:
260-279 State Grants
280-299 State Shared Revenues
300-319 Local Sources
320-329 Charges for services
330-339 Use of Money and Property
340-379 Miscellaneous Revenue TOTAL BUDGETED REVENUE, OTHER FINANCING SOURCES,
AND CASH BALANCE AT BEGINNING OF YEAR
Amount Necessary to be Raised by Tax Levy Net of Homestead Exemption Reimbursement TOTAL BUDGETED REVENUE
380-399 Other Financing Sources
Cash Balance at end of year 204-209 Tax and Ad Valorem (Other than tax levy)
210-229 Licenses, Commissions, and Other Revenues
230-249 Fines and Forfeitures
Intergovernmental Revenue:
250-259 Federal Sources County Budget Form r(06/93) Final Revenue Estimates LEFLORE COUNTY

Emergency Disaster 906

Budget of Estimated Revenues

For the Fiscal Year Ending September 30, 1995

	Other Departments or Programs \$ \$ \$ \$ \$	Principal \$ \$ \$ \$ S S S S S S S S S S S S S S S	TOTAL Personal Contractual Consumable Grants, Services Services Supplies & Subsidies & Allocations Debt Service.	Final Expenditure Estimates  Leflore county  Emergency Disaster 906 Fund  Budget of Estimated Expenditures For the fiscal Year Ending September 30, 1995	County Budget form D (06/93)
•	• •		ortions Debt Copical Continue	Page of	

TOTAL BEGINNING CASH, BUDGETED REVENUE AND BUDGETED AND OTHER FINANCING SOURCES

2,000,000

483, 260-279 State Grants
280-299 State Shared Revenues
300-319 Local Sources
320-329 Charges for services
330-339 Use of Money and Property
340-379 Miscellaneous Revenue TOTAL BUDGETED REVENUE
380-399 Other Financing Sources
Cash Balance at end of year TOTAL BUDGETED REVENUE, OTHER FINANCING SOURCES,
AND CASH BALANCE AT BEGINNING OF YEAR
Amount Necessary to be Raised by Tax Levy Net of Homestead Exemption Reimbursement 204-209 Tax and Ad Valorem (Other than tax levy)
210-229 Licenses, Commissions, and Other Revenues
230-249 Fines and Forfeitures County Budget Form r(06/93) Final Revenue Estimates ergovernmental Revenue: !50-259 Federal Sources Budget of Estimated Revenues For the Fiscal Year Ending September 30, 1995 LEFLORE COUNTY
Palusha Bayou 2,000,000 2,000,000

							SOIL COINCIPELION
						•	soil forestation
2,000,000						2,000,000	Palusha Bayou
							Water management districts
\$	•	•	*	*	\$	\$	Drainage districts
							Conservation of Natural Resources
*	-	*	•	*	*	*	Education
*	-	*	•	•	*	*	Total culture and recreation
							Other culture and recreation
							Law Library
							Libraries administration
							Other parks
							Park areas
							Recreation
							Civic Center
*	•	•	*	*	*	*	Cottonlandia
							Culture and Recreation
•	•	•	\$	\$	*	•	Total health and welfare
							Food Network
•	\$	9	\$	\$	•	*	Region 3 DHS
							Health and Welfare, continued
Outlay	Service	Subsidies & Allocations	Supplies & Materials	Services	Services	,	
Capital	Debt	Grants.	Consumable	Contractual	Personal	101VL	
			er 30, 19 <u>95</u>	r Ending Septemb	For the Fiscal Year Ending September 30, 1995	70	
			Ī	Вауоц	Palusna Bayou		
•	•		County				
	Page 2 of 3	Page		3	<b>.</b>		County Budget Form D (06/93) Final Expenditure Estimates

	TOTAL	Personal Services	Contractual Services	Consumable Supplies & Materials	Grants, Subsidies & Allocations	Debt Service	Capital Outlay .
Conservation of Matural Resources, continued				•			
County extension	8	\$	8	\$	\$	8	•
Delta Livestock							
Agriculture Research							
Total conservation of natural resources	, 2,000,000	•	•	•	\$	8	, 2,000,000
Economic Development and Assistance							
Public housing projects	•	•	8	*	*	•	\$
Other urban redevelopment and housing							
Planning and development district							
Community Development Block Grant							
Advertising county resources							
Other economic development							
Other economic opportunity, development and assistance							
Total economic development and assistance	•			<b>us</b>	•	•	•
Capital Projects	_	•	•	•	*	*	\$

Leflore county
Palusha Bayou fund
Budget of Estimated Expenditures
For the Fiscal Year Ending September 30, 1995

Page 2 of

486e

	TOTAL	Personal Services	Contractual Services	Consumable Supplies & Materials	Grants, Subsidies & Allocations	Debt Service	Capital Outlay
Pebt Service							
Principal	•	\$	•	\$	•	*	\$
Interest					,		
Fiscal fees							
Total debt service	5	-	•	•	\$	\$	\$
Other Departments or Programs	*	\$	•	\$	\$	8	•
	-						
Total Estimated Expenditures	\$2,000,000	9	\$	\$	\$	\$	\$ 2,000,000
Other financing uses	\$						
Ending cash balance	\$						
Total Estimated Expenditures, Other Financing Uses and Ending Cash Balance	<b>\$</b> 2,000,000						

Palusha Bayou fund
Budget of Estimated Expenditures
for the Fiscal Year Ending September 30, 1995

Page 3 of 3

7
County Budget Form (106/93)
Final Revenue Estimates TOTAL BUDGETED REVENUE
380-399 Other Financing Sources
Cash Balance at end of year 320-329 Charges for services 330-339 Use of Money and Property 340-379 Miscellaneous Revenue TOTAL BEGINNING CASH, BUDGETED REVENUE AND BUDGETED AND OTHER FINANCING SOURCES TOTAL BUDGETED REVENUE, OTHER FINANCING SOURCES,
AND CASH BALANCE AT BEGINNING OF YEAR
Amount Necessary to be Raised by Tax Levy Net of Homestead Exemption Reimbursement 204-209 Tax and Ad Valorem (Other than tax levy)
210-229 Licenses, Commissions, and Other Revenues 230-249 Fines and Forfeitures State Sources:
260-279 State Grants
280-299 State Shared Revenues
300-319 Local Sources ergovernmental Revenue: 50-259 Federal Sources Roads and Bridges FU

Roads and Bridges FU

Budget of Estimated Revenues

For the Fiscal Year Ending September 30, 1995 40,000 16,953 1,231,107 1,200,869 2,431,976

4-88

					The second secon		
	TOTAL	Personal Services	Contractual Services	Consumable Supplies & Materials	Grants, Subsidies & Allocations	Debt Service	Capital Outlay
Public Safety, continued							
School crossing guards	*	*	\$	•		*	\$
E911 Emergency Communications							
Flood control							
Yazoo/Mississippi Delta Levee District					1		
Mississippi Levee District							
Other flood control			h h				
Other public safety							
Total public safety	•	\$	•	5	•	•	•
Public Works							
Roads and bridges	<b>\$</b> 1,933,239	\$1,933,239 \$1,074,698 <b>\$</b>	\$ 76,700	\$ 545,300	•	<b>\$</b> 236,541	*
District 1 roads and bridges							
District 2 roads and bridges							
District 3 roads and bridges							
District 4 roads and bridges							
District 5 roads and bridges				,			
Municipal share of road tax	59,316				59,316		
Airports						٠	
Solid Waste							
Industrial Engineer							

B-13

Roads & Bridges fund
Budget of Estimated Expenditures
For the Fiscal Year Ending September 30, 1995

Page 1 of

rinat expenditure Estimates					roge	. 40 7 aba	•
		Leflore		County		•	
ž.	Fo	Roads & Bridges  Budget of Estimated Ex  the Fiscal Year Ending \$	Roads & Bridges Fund Budget of Estimated Expenditures for the Fiscal Year Ending September 30, 1995	ures er 30, 19 <u>95</u>			
	TOTAL	Personal Services	Contractual Services	Consumable Supplies & Materials	Grants, Subsidies & Allocations	Debt Service	Capital Outlay
Public Works, continued							
Other Public Works	8	•	8	\$		8	*
Total public works	\$1,992,555 <b>\$</b> 1,074,698	\$1,074,698	\$ 76,700	76,700 \$ 545,300	\$ 59,316	59,316 \$ 236,541	•
Health and Welfare							
Public health administration	•	<b>*</b>	•	*	•	•	•
Other public health administration							
Comunicable disease control							
Rabies and animal control							
Mosquito and pest control							
Burn Center							
Mental Bealth							
Congregate Meals							
Department of Human Services							
General assistance (paupers)							
Councit on aging							
Human resource agency							
Food stamps							
Commodities distribution							
County home							
Family & Children's Services							
		,			1 1 1 1 1 1 1 1 1 1 1 1 1 1 1 1 1 1 1	•	

							Ending Cash Balance
						2,431,976	Total Estimated Expenditures, Other Financing Uses and
	**						
						\$ 439,421	Ending cash balance
						•	Other financing uses
•	236,541	545,300 \$ 59,316	545,300	, 76,700	1,992,555 1,074,698	1,992,555 \$	Total Estimated Expenditures
•	•	•	•	•	•	•	Other Departments or Programs
*	*	•	-	•	•	•	Total debt service
							Fiscal fees
							Interest
•	*	•	*	•	•	•	Principal
							Debt Service
Capital Outlay	Debt Service	Grants, Subsidies & Allocations	Consumable Supplies & Naterials	Contractual Services	Personal Services	TOTAL	

Leflore county
Roads & Bridges fund
Sudget of Estimated Expenditures
for the fiscal Year Ending September 30, 1995

Page 3 of

150

491 State Sources:
260-279 State Grants
280-299 State Shared Revenues
300-319 Local Sources
320-329 Charges for services
330-339 Use of Money and Property
340-379 Miscellaneous Revenue TOTAL BUDGETED REVENUE
380-399 Other Financing Sources
Cash Balance at end of year TOTAL BUDGETED REVENUE, OTHER FINANCING SOURCES,
AND CASH BALANCE AT BEGINNING OF YEAR
Amount Necessary to be Raised by Tax Levy Net of Homestead Exemption Reimbursement TOTAL BEGINNING CASH, BUDGETED REVENUE AND BUDGETED AND OTHER FINANCING SOURCES County Budget Form r(06/93) Final Revenue Estimates 204-209 Tax and Ad Valorem (Other than tax levy) 30-249 Fines and Forfeitures 250-259 Federal Sources Budget of Estimated Revenues For the Fiscal Year Ending September 30, 1995 1,320,000 ,320,000 167

	TOTAL	Personal Services	Contractual Services	Consumable Supplies & Materials	Grants, Subsidies & Allocations	Debt Service	Capital Outlay
Public Safety, continued							
School crossing guards	*	*	*	*	s	•	5
E911 Emergency Communications							
Flood control							
Yazoo/Mississippi Delta Levee District							
Mississippi Levee District							
Other flood control							
Other public safety							
Total public safety	•	*	*	•	*	\$	•
Public Works							,
Roads and bridges	\$1,320,000 \$	8	\$1,320,000 \$	\$	\$	•	•
District 1 roads and bridges							
District 2 roads and bridges							
District 3 roads and bridges							
District 4 roads and bridges							
District 5 roads and bridges							
Municipal share of road tax							
Airports							
Solid Waste	,		,				
Industrial Engineer							

KORD & Bridge

RONDS, \$1994

Budget of Estimated Expenditures

for the Fiscal Year Ending September 30, 199

Page 1 of 3

493,

										Ş. 3		1		_		Ya .	A Maga	. :	Ē.	
Family & Children's Services	County home	Commodities distribution	Food stamps	Human resource agency	Council on aging	General assistance (paupers)	Department of Human Services	Congregate Meals	Mental Health	Burn Center	Mosquito and pest control	Rabies and animal control	Comunicable disease control	Other public health administration	Public health administration	Health and Welfare	Total public works	Other Public Works	Public Works, continued	
															•		1,320,000	*		TOTAL
				,											*		•	•		Personal Services
															*		1,320,000	\$		Contractual Services
			·												*		\$	8		Consumable Supplies & Materials
															•		*	\$		Grants, Subsidies & Allocations
															•		-	•		Debt Service
															•		*	•		Capital

Road and Bridge Fund
Bonds, 51994 Fund
Budget of Estimated Expenditures
for the fiscal Year Ending September 30, 1995

Page 2 of

	TOTAL	Personal Services	Contractual Services	Consumable Supplies & Materials	Grants, Subaidies & Allocations	Debt Service	Capital Outlay
Debt Service							
Principal	\$	•	\$	•	\$	\$	•
Interest							
Fiscal fees							
Total debt service	•	•	•	8	8	\$	•
Other Departments or Programs		•	\$	\$	\$	\$	\$
Total Estimated Expenditures	1,320,000	\$	1,320,000	\$	\$	\$	•
Other financing uses	•						
Ending cash balance	\$						
Total Estimated Expenditures, Other Financing Uses and Ending Cash Balance	1,320,000						

Road & Bridge Bond, S1994
S1994
Sudget of Estimated Expenditures
for the fiscal Year Ending September 30, 1995

Page 3 of

495 TOTAL BUDGETED REVENUE
380-399 Other Financing Sources
Cash Balance at end of year TOTAL BUDGETED REVENUE, OTHER FINANCING SOURCES,
AND CASH BALANCE AT BEGINNING OF YEAR
Amount Necessary to be Raised by Tax Levy Net of Homestead Exemption Reimbursement 320-329 Charges for services 330-339 Use of Money and Property 340-379 Miscellaneous Revenue 204-209 Tax and Ad Valorem (Other than tax levy)
210-229 Licenses, Commissions, and Other Revenues
230-249 Fines and Forfeitures County Budget Form r(06/93) Final Revenue Estimates TOTAL BEGINNING CASH, BUDGETED REVENUE AND BUDGETED AND OTHER FINANCING SOURCES State Sources:
260-279 State Grants
280-299 State Shared Revenues
300-319 Local Sources tergovernmental Revenue: 250-259 Federal Sources GO Public Improvement B & I, S1991 Budget of Estimated Revenues
For the Fiscal Year Ending September 30, 1995 TOTAL 23,500 2,500 211

	29,790 1,000 8 85,790 8	w w	• • •	u u u	w w	29,790 1,000 9, 85,790 9, 85,790	Interest Fiscal fees  Total debt service Other Departments or Programs  Total Estimated Expenditures
Capital Outlay	service	Grants, Subsidies & Allocations	Consumable Supplies & Materials	Contractual Services	Personal Services	TOTAL P	<u>Pebt Service</u> Principal

GO Public Improvement
B & I S 19 Ju Provement Fund
Budget of Estimated Expenditures
for the fiscal Year Ending Sectember 30, 1995

Page | of |

497 260-279 State Grants
280-299 State Shared Revenues
300-319 Local Sources
320-329 Charges for services
330-339 Use of Money and Property
340-379 Miscellaneous Revenue TOTAL BUDGETED REVENUE, OTHER FINANCING SOURCES,
AND CASH BALANCE AT BEGINNING OF YEAR
Amount Necessary to be Raised by Tax Levy Net of Homestead Exemption Reimbursement TOTAL BUDGETED REVENUE
380-399 Other Financing Sources
Cash Balance at end of year TOTAL BEGINNING CASH, BUDGETED REVENUE AND BUDGETED AND OTHER FINANCING SOURCES 204-209 Tax and Ad Valorem (Other than tax levy)
210-229 Licenses, Commissions, and Other Revenues
230-249 Fines and Forfeitures County Budget Form (106/93) Final Revenue Estimates ergovernmental Revenue: 250-259 Federal Sources LEFLORE COUNTY

Public Improvement B & I, \$1993 FU

Budget of Estimated Revenues

For the Fiscal Year Ending September 30, 1995 213

	TOTAL	Personal Services	Contractual Services	Consumable Supplies & Materials	Grants, Subsidies & Allocations	Debt Service	Capital Outlay
Debt Service							
Principal	<b>\$</b> 35,000	\$	\$	\$	\$	\$ 35,000	\$
Interest	115,650					115,650	
Fiscal fees	1,100					1,100	
Total debt service	<b>\$</b> 151,750	•	3	3	\$	<b>\$</b> 151,750	\$
Other Departments or Programs	•	•	*	•	*	•	•
Total Estimated Expenditures	151,750	•	•	\$	*	151,750 \$	•
Other financing uses	\$						
Ending cash balance	\$ 77,446						
Total Estimated Expenditures, Other Financing Uses and Ending Cash Balance	\$ 229,196						

GO Public, Improvement B & 1,5193 revenent B was 1 for Estimated Expenditures for the Fiscal Year Ending September 30, 1995

Page 1 of 1

499 TOTAL BEGINNING CASH, BUDGETED REVENUE AND BUDGETED AND OTHER FINANCING SOURCES TOTAL BUDGETED REVENUE, OTHER FINANCING SOURCES,
AND CASH BALANCE AT BEGINNING OF YEAR
Amount Necessary to be Raised by Tax Levy Net of Homestead Exemption Reimbursement TOTAL BUDGETED REVENUE
380-399 Other Financing Sources
Cash Balance at end of year 204-209 Tax and Ad Valorem (Other than tax levy)
210-229 Licenses, Commissions, and Other Revenues
230-249 Fines and Forfeitures
Intergovernmental Revenue:
250-259 Federal Sources County Budget Form r[06/93] Final Revenue Estimates 320-329 Charges for services 330-339 Use of Money and Property 340-379 Miscellaneous Revenue State Sources:
260-279 State Grants
280-299 State Shared Revenues
300-319 Local Sources CO Refunding S1994 B & I Budget of Estimated Revenues For the Fiscal Year Ending September 30, 1995 347,864 TOTAL

	TOTAL	Personal Services	Contractual Services	Consumable Supplies & Materials	Grants, Subsidies & Allocations	Debt Service	Capital Outlay
Debt Service							
Principal	\$ 70,000	**	8	*	\$	\$ 70,000 \$	*
Interest	119,832					119.832	
Fiscal fees	1,100					1,100	
Total debt service	\$ 190,932	•	\$	\$	\$	<b>s</b> 190,932	<b>*</b>
Other Departments or Programs	*	•	•	•	•	•	*
Total Estimated Expenditures	<b>\$</b> 190,932	•	•	•	•	<b>\$</b> 190,932	•
Other financing uses	\$						
Ending cash balance	<b>\$</b> 156,932						
Total Estimated Expenditures, Other Financing Uses and Ending Cash Balance	347,864						

\$1994 Fund
Budget of Estimated Expenditures
for the Fiscal Year Ending September 30, 1995

Page 1 of

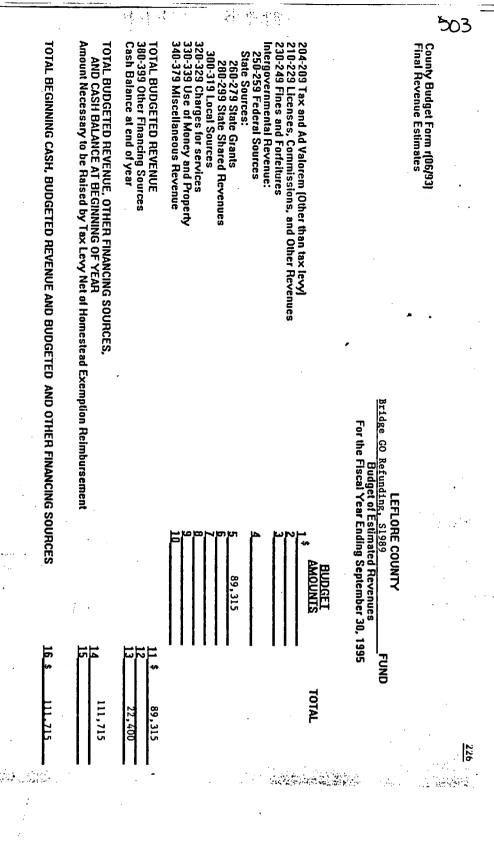
204-209 Tax and Ad Valorem (Other than tax levy)
210-229 Licenses, Commissions, and Other Revenues
230-249 Fines and Forfeitures
Intergovernmental Revenue:
250-259 Federal Sources
State Sources:
260-279 State Grants
280-299 State Shared Revenues
300-319 Local Sources
320-329 Charges for services
330-339 Use of Money and Property
340-379 Miscellaneous Revenue TOTAL BUDGETED REVENUE, OTHER FINANCING SOURCES,
AND CASH BALANCE AT BEGINNING OF YEAR
Amount Necessary to be Haised by Tax Levy Net of Homestead Exemption Reimbursement TOTAL BUDGETED REVENUE
380-399 Other Financing Sources
Cash Balance at end of year TOTAL BEGINNING CASH, BUDGETED REVENUE AND BUDGETED AND OTHER FINANCING SOURCES County Budget Form (06/93) Final Revenue Estimates Road & Bridge B & I, S1994 FU
Budget of Estimated Revenues
For the Fiscal Year Ending September 30, 1995 164,183 3,688 220

	TOTAL	Personal Services	Contractual Services	Consumable Supplies & Naterials	Grants, Subsidies & Allocations	Debt Service	Capital
Debt Service							
Principal	\$ 65,000	5	•	\$	8	\$ 65,000	•
Interest	88,515					88,515	
Fiscal fees	1,100					1.100	
Total debt service	\$ 154,615	•	•	\$	3	\$ 154,615	•
Other Departments or Programs	•	3	•	*	•	•	•
Total Estimated Expenditures	s 154,615	\$	\$	3	\$	<b>s</b> 154,615	•
Other financing uses	•						
Ending cash balance	\$ 9,568						
Total Estimated Expenditures, Other Financing Uses and Ending Cash Balance	<b>s</b> 164,183						

Road & Bridge
B & I,S1994 Fund
Budget of Estimated Expenditures
for the fiscal Year Ending September 30, 1995

Page 1 of

220



	TOTAL	Personal Services	Contractual Services	Consumable Supplies & Materials	Grants, Subsidies & Allocations	Debt Service	Capital Outlay
Debt Service							
Principal	\$ 55,000	\$	•	\$	•	\$ 55,000	*
Interest	42,023	-				42,023	
Fiscal fees	1,000					1,000	
Total debt service	\$ 98,023	\$	\$	\$	\$	\$ 98,023	\$
Other Departments or Programs	•	\$	3	\$	3	•	•
	98 023					08 023	
Other financing uses	-						
Ending cash balance	<b>\$</b> 13,692						
Total Estimated Expenditures, Other Financing Uses and Ending Cash Balance	<b>\$</b> 111,715						

Bridge GO Refunding
S1889
Budget of Estimated Expenditures
For the fiscal Year Ending September 30, 1995

Page 1 of 1

227

State Sources:
260-279 State Grants
280-299 State Shared Revenues
300-319 Local Sources
320-329 Charges for services
330-339 Use of Money and Property
340-379 Miscellaneous Revenue 204-209 Tax and Ad Valorem (Other than tax levy)
210-229 Licenses, Commissions, and Other Revenues
230-249 Fines and Forfeitures
Intergovernmental Revenue:
250-259 Federal Sources TOTAL BUDGETED REVENUE
380-399 Other Financing Sources
Cash Balance at end of year County Budget Form r(06/93) Final Revenue Estimates TOTAL BUDGETED REVENUE, OTHER FINANCING SOURCES,
AND CASH BALANCE AT BEGINNING OF YEAR
Amount Necessary to be Raised by Tax Levy Net of Homestead Exemption Reimbursement TOTAL BEGINNING CASH, BUDGETED REVENUE AND BUDGETED AND OTHER FINANCING SOURCES LEFLORE COUNTY Road & Bridge B & I, S1989 Budget of Estimated Revenues For the Fiscal Year Ending September 30, 1995 FUND 204,185 204,185 144,785

	TOTAL	Personal Services	Contractuat Services	Consumable Supplies & Materials	Grants, Subsidies & Allocations	Debt Service	Capital
Debt Service							
Principal	\$ 110,000	\$	<b>.</b>	\$	•	\$ 110,000 S	
Interest	79,365				, .	79,365	
Fiscal fees	2,000					2,000	
Total debt service	<b>\$</b> 191,365	\$	*	•	•	\$ 191,365	•
Other Departments or Programs	•	•	•	-	•	•	•
Total Estimated Expenditures	<b>s</b> 191,365	•	\$		*	<b>3</b> 191,365	•
Other financing uses							
Ending cash balance	<b>\$</b> 12,820						
Total Estimated Expenditures, Other Financing Uses and Ending Cash Balance	204,185						

Page 1 of

250

County Budget Form r[06/93] Final Revenue Estimates

State Sources:
260-279 State Grants
280-299 State Shared Revenues
300-319 Local Sources
320-329 Charges for services
330-339 Use of Money and Property
340-379 Miscellaneous Revenue TOTAL BUDGETED REVENUE, OTHER FINANCING SOURCES,
AND CASH BALANCE AT BEGINNING OF YEAR
Amount Necessary to be Raised by Tax Levy Net of Homestead Exemption Reimbursement TOTAL BUDGETED REVENUE
380-399 Other Financing Sources
Cash Balance at end of year TOTAL BEGINNING CASH, BUDGETED REVENUE AND BUDGETED AND OTHER FINANCING SOURCES 204-209 Tax and Ad Valorem (Other than tax levy)
210-229 Licenses, Commissions, and Other Revenues
230-249 Fines and Forfeitures
Intergovernmental Revenue:
250-259 Federal Sources Hospital Bond and Interest FU
Budget of Estimated Revenues
For the Fiscal Year Ending September 30, 1995 **TFUND** 114,965 14,500

	TOTAL	Personal Services	Contractual Services	Consumable Supplies & Materials	Grants, Subsidies & Allocations	Debt Service	Capital Outlay
Debt Service		,					
Principat	<b>\$</b> 110,000	•	\$	\$	\$	<b>\$</b> 110,000	5
Interest	14,438					14,438	
Fiscal fees	150					150	
Total debt service	\$ 124,588	•	\$	\$	•	\$ 124,588	•
Other Departments or Programs	•	•	\$	•	•	•	•
Total Estimated Expenditures	§ 124,588	•			•	<b>\$</b> 124,588	•
Other financing uses	8						
Ending cash balance	\$ 4,877						
Total Estimated Expenditures, Other Financing Uses and Ending Cash Balance	129,465						

Leflore county
Hospital B & I Fund
Budget of Estimated Expenditures
For the Fiscal Year Ending September 30, 1995

Page 1 of

250

509 TOTAL BUDGETED REVENUE 380-399 Other Financing Sources Cash Balance at end of year 320-329 Charges for services
330-339 Use of Money and Property
340-379 Miscellaneous Revenue TOTAL BUDGETED REVENUE, OTHER FINANCING SOURCES,
AND CASH BALARCE AT BEGINNING OF YEAR
Amount Necessary to be Raised by Tax Levy Net of Homestead Exemption Reimbursement 204-209 Tax and Ad Valorem (Other than tax levy)
210-229 Licenses, Commissions, and Other Revenues
230-249 Fines and Forfeitures
Intergovernmental Revenue:
250-259 Federal Sources TOTAL BEGINNING CASH, BUDGETED REVENUE AND BUDGETED AND OTHER FINANCING SOURCES County Budget Form r[06/93] Final Revenue Estimates State Sources:
260-279 State Grants
280-299 State Shared Rovenues
300-319 Local Sources Hospital GO Refunding, S1989 FU
Budget of Estimated Revenues
For the Fiscal Year Ending September 30, 1995 139, 700 182, 122 321,822

				T			
	TOTAL	Personal Services	Contractual Services	Consumable Supplies & Naterials	Grants, Submidies & Allocations	Debt Service	Capital Outlay
Debt Service							
Principal	\$ 200,000	•	••	•	\$	\$ 200,000	•
Interest	79,550					79,550	
Fiscal fees	2,500					2,500	
Total debt service	\$ 282,050	*	•	\$	\$	\$ 282,050	•
Other Departments or Programs	•	•	-	*	*	*	*
Total Estimated Expenditures	<b>s</b> 282,050	*	\$	8	8	<b>\$</b> 282,050	•
Other financing uses	\$						
Ending cash balance	\$ 39,772						
Total Estimated Expenditures, Other Financing Uses and Ending Cash Balance	<b>3</b> 21,822						

B & 1 fund sugget of Estimated Expenditures for the fiscal Year Ending September 30, 1995

Page 1 of

252

511 320-329 Charges for services 330-339 Use of Money and Property 340-379 Miscellaneous Revenue TOTAL BUDGETED REVENUE, OTHER FINANCING SOURCES,
AND CASH BALANCE AT BEGINNING OF YEAR
Amount Necessary to be Raised by Tax Levy Net of Homestead Exemption Reimbursement TOTAL BUDGETED REVENUE
380-399 Other Financing Sources
Cash Balance at end of year TOTAL BEGINNING CASH, BUDGETED REVENUE AND BUDGETED AND OTHER FINANCING SOURCES State Sources:
260-279 State Grants
280-299 State Shared Revenues
300-319 Local Sources County Budget Form r[06/93] Final Revenue Estimates 204-209 Tax and Ad Valorem (Other than tax levy) 210-229 Licenses, Commissions, and Other Reve tergovernmental Revenue: 30-249 Fines and Forfeitures 250-259 Federal Sources Licenses, Commissions, and Other Revenues Airport Bond and Interest 'FU'
Budget of Estimated Revenues
For the Fiscal Year Ending September 30, 1995 GND. 41,484

	7	For the Fiscal Year Ending September 30, 1995	he Fiscal Year Ending September 3	er 30, 19 <u>95</u>			
	101VT	Personal Services	Contractual Services	Consumable Supplies & Materials	Grants, Subsidies & Allocations	Debt Service	Capital Outlay
Debt Service							
Principat	\$ 35,000	•	•	*	\$	\$ 35,000	*
Interest	33,019					33,019	
Fiscal fees	750					750	
Total debt service	\$ 68.769	*	3	8	\$	\$ 68.769	\$
Other Departments or Programs	•	•	•	\$	•	•	•
Total Estimated Expenditures	\$ 68,769	\$	\$	8	<b>و</b> بالم	68,769	•
Other financing uses	\$						
Ending cash balance	\$ 5,725						
Total Estimated Expenditures, Other Financing Uses and Ending Cash Balance	\$ 74,494						

Airport B & I Fund
Budget of Estimated Expenditures
for the fiscal Year Ending September 30, 1995

Page 1 of

280

100 County Budget Form r[06/93] Final Revenue Estimates TOTAL BUDGETED REVENUE
3 380-399 Other Financing Sources
Cash Balance at end of year 260-279 State Grants
280-299 State Shared Revenues
300-319 Local Sources
320-329 Charges for services
330-339 Use of Money and Property
340-379 Miscellaneous Revenue TOTAL BEGINNING CASH, BUDGETED REVENUE AND BUDGETED AND OTHER FINANCING SOURCES TOTAL BUDGETED REVENUE, OTHER FINANCING SOURCES,
AND CASH BALANCE AT BEGINNING OF YEAR
Amount Necessary to be Raised by Tax Levy Net of Homestead Exemption Reimbursement 230-249 Fines and Forfeitures Intergovernmental Revenue: 250-259 Federal Sources 204-209 Tax and Ad Valorem (Other than tax levy) Industrial Development B & I FU
Budget of Estimated Revenues
For the Fiscal Year Ending September 30, 1995 FUND 165,867 140,825 25.042

	TOTAL	Personal Services	Contractual Services	Consumable Supplies & Materials	Grants, Subsidies & Allocations	Debt Service	Capital Outlay
Debt Service							
Principal	\$ 60,000 \$	\$	•	\$	\$	\$ 60,000	*
Interest	93,100					93,100	
Fiscal fees	1,100					1,100	
Total debt service	\$ 154,200	•	•	\$	\$	\$ 154,200	•
Other Departments or Programs	\$	3	8	3	\$	4	•
Total Estimated Expenditures	s 154,200	\$	3	\$	\$	<b>\$</b> 154,200	*
Other financing uses	*						
Ending cash balance	<b>\$</b> 11,667						
Total Estimated Expenditures, Other Financing Uses and Ending Cash Balance	165,867						

Industrial Development
Ball Development
Fund
Budget of Estimated Expenditures
for the fiscal Year Ending September 30, 1991

Page 1 of 1

State Sources:

260-279 State Grants
280-299 State Shared Revenues
300-319 Local Sources
320-329 Charges for services
330-339 Use of Money and Property
330-379 Miscellaneous Revenue **SIS** TOTAL BUDGETED REVENUE
380-399 Other Financing Sources
Cash Balance at end of year TOTAL BUDGETED REVENUE, OTHER FINANCING SOURCES,
AND CASH BALANCE AT BEGINNING OF YEAR
Amount Necessary to be Raised by Tax Levy Net of Homestead Exemption Reimbursement TOTAL BEGINNING CASH, BUDGETED REVENUE AND BUDGETED AND OTHER FINANCING SOURCES 204-209 Tax and Ad Valorem (Other than tax levy)
210-229 Licenses, Commissions, and Other Revenues
230-249 Fines and Forfeitures County Budget Form r[06/93] Final Revenue Estimates governmental Revenue: 0-259 Federal Sources Industrial Development II B & I FU
Budget of Estimated Revenues
For the Fiscal Year Ending September 30, 1995 **FUND** TOTAL 106,020 282

5ile

	TOTAL	Personal Services	Contractual Services	Consumable Supplies & Materials	Grants, Subsidies & Allocations	Debt Service	Capital
Debt Service							
Principal	\$ 40,000	•	•	*	\$	\$ 40,000	
Interest	107,635					107,635	
Fiscal fees	1,050					1,050	
Total debt service	<b>\$</b> 148,685	\$	\$	\$	\$	\$ 148,685	\$
Other Departments or Programs	8	\$	3	\$	\$	\$	8
Total Estimated Expenditures	<b>\$</b> 148,685	•	•	•	•	<b>\$</b> 148,685	•
Other financing uses	*						
Ending cash balance	\$ 43,843						
Total Estimated Expenditures, Other Financing Uses and Ending Cosh Balance	192,528						

Letiore county
Industrial Development
II B & I Fird
Sudget of Estimated Expenditures
for the fiscal Year Ending September 30, 1995

**ā17** 

TOTAL BUDGETED REVENUE, OTHER FINANCING SOURCES,
AND CASH BALANCE AT BEGINNING OF YEAR
Amount Necessary to be Raised by Tax Levy Net of Homestead Exemption Reimbursement 320-329 Charges for services
330-339 Use of Money and Property
340-379 Miscellaneous Revenue 204-209 Tax and Ad Valorem (Other than tax levy)
210-229 Licenses, Commissions, and Other Revenues
230-249 Fines and Forfeitures
Intergovernmental Revenue:
250-259 Federal Sources TOTAL BEGINNING CASH, BUDGETED REVENUE AND BUDGETED AND OTHER FINANCING SOURCES TOTAL BUDGETED REVENUE 380-399 Other Financing Sources Cash Balance at end of year County Budget Form r[06/93] Final Revenue Estimates State Sources: 260-279 State Grants 280-299 State Shared Revenues 300-319 Local Sources Solid Waste Notes I & S FU
Budget of Estimated Revenues
For the Fiscal Year Ending September 30, 1995 FUND TOTAL

		,					
	TOTAL	Personal Services	Contractual Services	Consumable Supplies & Materials	Grants, Subsidies & Allocations	Debt Service	Capital Outlay
Debt Service							•
Principal	35,000		*	*	\$	35,000	••
Interest	18,140	V .				18,140	
Fiscal fees	1,000					1,000	
Total debt service	\$ 54,140	•	•	\$	•	\$ 54,140	\$
Other Departments or Programs	•	\$	\$	\$	\$	\$	\$
Total Estimated Expenditures	\$ 54,140	•	•	\$	•	\$ 54,140	•
Other financing uses	\$						
Ending cash balance	\$ 8,146						
Total Estimated Expenditures, Other Financing Uses and Ending Cash Balance	62,286						

Page 1

290

Commence of the Commence of th

**\$19** TOTAL BEGINNING CASH, BUDGETED REVENUE AND BUDGETED AND OTHER FINANCING SOURCES TOTAL BUDGETED REVENUE, OTHER FINANCING SOURCES,
AND CASH BALANCE AT BEGINNING OF YEAR
Amount Necessary to be Raised by Tax Levy Net of Homestead Exemption Reimbursement County Budget Form r[06/93] Final Revenue Estimates TOTAL BUDGETED REVENUE 380-399 Other Financing Sources Cash Balance at end of year 320-329 Charges for services 330-339 Use of Money and Property 340-379 Miscellaneous Revenue 04-209 Tax and Ad Valorem (Other than tax levy) ergovernmental Revenue: 250-259 Federal Sources 0-249 Fines and Forfeitures 260-279 State Grants
280-299 State Shared Revenues
100-319 Local Sources GO Public Improvement B & I, S1994 FU
Budget of Estimated Revenues
For the Fiscal Year Ending September 30, 1995 **TUND** 70,600 70,600 291

		70	GO Public In B&I, S1994 Budget of Esti	nprovemen (Fire) mated Expend Ending Septe	County It Fund Itures mber 30, 19 <u>95</u>			
	<i>;</i> `	TOTAL	Personal Services	Contractual Services	Consumeble Supplies & Materials	Grants, Subsidies & Allocations	pebt Service	Capital
Debt Service	. "							
Principal		\$ 40,000	•	•	•	•	\$ 40,000	•
Interest		28,435					28,435	
Fiscal fees		1,100					1,100	
Total debt service		<b>\$</b> 69,535	8	*	5	8	<b>\$</b> 69,535	\$
Other Departments or Programs		\$	8	•	8	\$	3	8
		<i>:</i>			•			
Total Estimated Expenditures		\$ 69,535	\$	•	\$ .	•	<b>s</b> 69,535	*
Other financing uses		\$						
Ending cash balance		<b>s</b> 1,065						
Total Estimated Expenditures, Other Financing Uses and Ending Cash Balance		70,600						

Page 1 o

29

A Marie Marie Marie

্য // County Budget Form r[06/93]
Final Revenue Estimates 280-279 State Grants
280-299 State Shared Revenues
300-319 Local Sources
320-329 Charges for services
330-339 Use of Money and Property
340-379 Miscellaneous Revenue TOTAL BUDGETED REVENUE, OTHER FINANCING SOURCES,
AND CASH BALANCE AT BEGINNING OF YEAR
Amount Necessary to be Raised by Tax Levy Net of Homestead Exemption Reimbursement TOTAL BUDGETED REVENUE
380-399 Other Financing Sources
Cash Balance at end of year TOTAL BEGINNING CASH, BUDGETED REVENUE AND BUDGETED AND OTHER FINANCING SOURCES 250-259 Federal Sources tergovernmental Revenue: )4-209 Tax and Ad Valorem (Other than tax levy) 0-229 Licenses, Commissions, and Other Revenues 0-249 Fines and Forfeitures Industrial Development
Budget of Estimated Revenues
For the Fiscal Year Ending September 30, 1995 LEFLORE COUNTY GNUF 363

<b>\$</b> 7,255	\$	\$	\$	\$	*	<b>\$</b> 7,255	Capital Projects
8	\$	•	\$	\$	•	•	Total economic development and assistance
							Other economic opportunity, development and assistance
							Other economic development
							Advertising county resources
							Community Development Block Grant
							Planning and development district
							Other urban redevelopment and housing
•	**	•	•	•	**	*	Economic Development and Assistance Public housing projects
	•	•	•	•	*	-	Total conservation of natural resources
							Agriculture Research
							Delta Livestock
•	••	•	•	•	•		continued County extension
							Conservation of Matural Resources.
Capital Outlay	Debt Service	Grants, Subsidies & Allocations	Consumable Supplies &	Contractual Services	Personal Services	TOTAL	

Leflore county
Industrial Developments
Budget of Estimated Expenditures
for the fiscal Year Ending September 30, 1995

Page 1 of 2

	: . · · ·		Š.		₫° -		Paris			
Total Estimated Expenditures, Other Financing Uses and Ending Cash Balance	Ending cash balance	Other financing uses	Total Estimated Expenditures	Other Departments or Programs	Total debt service	Fiscal fees	Interest	Principal	Debt Service	
<b>3</b> 7,255	\$	•	\$ 7,255	•	•			•		TOTAL
			•	•	•			•		Personal Services
			•	•	*			•		Contractual Services
			•	•	•			•		Consumable Supplies & Materials
			*	3	*			•		Grants, Subsidies & Allocations
			•	•	•			•		Debt Service
			<b>\$</b> 7,255	•	•			•		Capital Outlay

Industrial

Industrial

Development fund

Budget of Estimated Expenditures

For the fixed Very Forling Southern 10 1995

Page 2 of 2

524 260-279 State Grants
280-299 State Shared Revenues
300-319 Local Sources
320-329 Charges for services
330-339 Use of Money and Property
340-379 Miscellaneous Revenue TOTAL BUDGETED REVENUE, OTHER FINANCING SOURCES,
AND CASH BALANCE AT BEGINNING OF YEAR
Amount Necessary to be Raised by Tax Levy Net of Homestead Exemption Reimbursement TOTAL BUDGETED REVENUE
380-399 Other Financing Sources
Cash Balance at end of year TOTAL BEGINNING CASH, BUDGETED REVENUE AND BUDGETED AND OTHER FINANCING SOURCES County Budget Form r(06/93) Final Revenue Estimates 04-209 Tax and Ad Valorem (Other than tax levy)
10-229 Licenses, Commissions, and Other Revenues )-249 Fines and Forfeitures governmental Revenue: 0-259 Federal Sources LEFLORE COUNTY
FUN
Golden Age \$1.5 M11 B&I

Budget of Estimated Revenues
For the Fiscal Year Ending September 30, 1995 120,225

1. 48 1 A 1 8 30

525

-	7	Budget of Estimated Expenditures for the Fiscal Year Ending September 30, 1995	timated Expendit	tures per 30, 19 <u>95</u>			
	TOTAL	Personal Services	Contractual Services	Consumable Supplies & Materials	Grants, Subsidies & Allocations	Debt Service	Capital Outley
Debt Service							
Principal	<b>\$</b> 100,000	•	\$	•	\$	<b>3</b> 100,000	3
Interest	20,125					20,125	
Fiscal fees	100					100	
Total debt service	<b>120,225</b>	\$	•	\$	\$	\$ 120,225	•
Other Departments or Programs	•	*	•	*	*	•	•
Total Estimated Expenditures	<b>\$</b> 120,225	•	\$	•	\$	120,225	•
Other financing uses	•						
Ending cash balance	•						
Total Estimated Expenditures, Other Financing Uses and Ending Cash Balance	<b>\$</b> 120,225						

526 TOTAL BEGINNING CASH, BUDGETED REVENUE AND BUDGETED AND OTHER FINANCING SOURCES TOTAL BUDGETED REVENUE, OTHER FINANCING SOURCES,
AND CASH BALANCE AT BEGINNING OF YEAR
Amount Necessary to be Raised by Tax Levy Net of Homestead Exemption Reimbursement TOTAL BUDGETED REVENUE 380-399 Other Financing Sources Cash Balance at end of year County Budget Form r(06/93) Final Revenue Estimates 20-329 Charges for services 30-339 Use of Money and Property 40-379 Miscellaneous Revenue 0-249 Fines and Forfeitures 260-279 State Grants 280-299 State Shared Revenues 0-319 Local Sources governmental Revenue: 0-259 Federal Sources BG Project No. 6-99-037-09-01 FU
Budget of Estimated Revenues
For the Fiscal Year Ending September 30, 1995 FUND 49,739

**\$27** 

7								
		TOTAL	Personal Services	Contractual Services	Consumable Supplies & Naterials	Grants, Subsidies & Allocations	Debt Service	Capital Outley
ro Co	Pebt Service							
10	Principal	\$	\$	\$	\$	8	<b>3</b>	*
-	Interest							
<u>_</u>	Fiscal fees							
1-	Total debt service	•	•	3	\$	\$ .	3	•
ь	Other Departments or Programs	\$	3	3	\$	3	\$	•
<u> </u>	Total Estimated Expenditures	\$	8	•	•	•	\$	**
0	Other financing uses	\$ 49,739						
<u></u>	Ending cash balance	\$						
=	Total Estimated Expenditures, Other Financing Uses and Ending Cash Balance	<b>\$</b> 49,739						

CDBC Project
No. 6-99-037-C9-01red
Budget of Estimated Expenditures
for the fiscal Year Ending September 30, 1995

Page 1 of

## BOARD OF SUPERVISORS, LEFLORE COUNTY, MISSISSIPPI SEPTEMBER 1994 TERM

### ORDER LEVYING COUNTY, SCHOOL AND OTHER TAXING DISTRICT AD VALOREM TAXES FOR THE FISCAL YEAR 1994-1995 6380

On this the 6th day of September, 1994, the Board took up the matter of levying ad valorem taxes for the fiscal year 1994-1995, beginning October 1, 1994, on assessed property as of January 1, 1994, for the county and schools and all other taxing districts, including drainage districts, in accordance with the provisions of Section 27-39-317, Code of 1972, and considered the needs and requirements of the various funds of the county and of the said districts, and the levies which will be required by law, and it having ascertained that the maintenance levies of the school district are supported by proper and necessary petitions, and that such levies are necessary in order to raise the funds needed to meet the expenses of the county and said taxing districts for the fiscal year 1995. taxing districts for the fiscal year 1995.

IT IS, THEREFORE, ORDERED AND ADJUDGED, by the Board of Supervisors of IT IS, THEREFORE, ORDERED AND ADJUDGED, by the Board of Supervisors of Leflore County, Mississippi, that the ad valorem rates be, and they are hereby imposed and levied for the fiscal year 1994-1995 upon the assessed value of all districts of the County as the property is now listed and assessed, and may hereafter be listed and assessed, upon the assessment rolls of said county as of January 1, 1994, including the assessment of Motor Vehicles as provided by the Motor Vehicle Ad Valorem Act of 1968 except property subject to State Taxes only, and the value of homes to the extent exempted by the Homestead Exemption laws, and said rates, expressed in mills, being levied upon each dollar of assessed valuation appearing on the assessment rolls of Leflore County, Mississippi, as aforesaid for the following purposes; and when the money is collected it shall be credited to the respective funds as provided by law: the respective funds as provided by law:

There is hereby levied upon each dollar of assessed valuation in the county, except values subject to state tax only, for countywide purposes as follows:

For General County purposes (current expense and maintenance) as authorized by Section 27-30-303 Miss. Code of 1972. . . . . 33.94 Mills

The levy of 33.94 mills for General County Purposes is for the following items: Office and administration judicial and law enforcement, health and sanitation, charity and public welfare, operation and maintenance of public buildings and grounds, support and maintenance of public libraries, for advertising resources of the county, and for the purpose of cooperating with and appropriating funds to the Delta Council, Chamber of Commerce, and other agencies, for support of industrial engineer jointly with the City of Greenwood, for support of Delta Livestock Fair Association, for providing emergency medical services, including emergency ambulance service, and for construction, operation and maintenance of mental illness and retardation facilities, in accordance with the budget adopted for the fiscal year. in accordance with the budget adopted for the fiscal year.

1.00 mill

For maintenance and construction of roads and bridges as authorized by Section 27-39-305, Code of 1972 . . . . . . 1.81 mills

To defray the cost of establishing and operating a rubbish and garbage disposal system as authorized by Section 19-5-21, Code of 1972
on public roads throughout the county as authorized by Section 65-15-7, Code of 1972 8.74 mills
For Yazoo Mississippi Delta Joint Water Management District as authorized by Section 51-8-43, Code of 1972
For Improvement and maintenance of Mississippi Delta Comm. College as authorized by Section 37-29-141, Code of 1972 2.00 mill
For Development of educational facilities of Mississippi Delta Comm. College as authorized by Section 27-39-329, Paragraph A, Code of 1972, as amended 1.00 mill
For Mapping and Reappraisal as authorized by Section 27-39-325, Miss. Code of 1972
For Escrow Funds as authorized by Section 27-39-329, Paragraph B, Miss. Code of 1972, as amended
For Mississippi State Extension Service, for agricultural research at Delta Branch Experiment Station as provided by Section 27-39-329, Paragraph A, Code of 1972, as amended91 mills
For Yazoo Mississippi Delta Levee District as authorized by Chapter 62 Laws of 1892
For Mississippi Firefighters Memorial Burn Center, Greenville Mississippi, maintenance and operation, as authorized by Section 27-39-332
SECTION 2. There is hereby levied upon each dollar of assessed valuation in the county (except property subject to state taxes only) for payment of outstanding bonds and interest and other bond purposes, as follows:
For Hospital Bonds dated 4-1-72, and interest thereon and authorized by Chapter 13, of Title 41, Miss. Code of 1972 1.01 mills
For Hospital General Obligation Refunding Bonds, and interest thereon dated June 1, 1989, authorized by Section 31-27-1, Miss. Code of 1972
For Road and Bridge Bonds Series 1994, and interest thereon as authorized by Sections 19-9-1 through 19-9-31, Code of 1972 1.41 mills
For Airport Bonds dated 8-1-88 and interest thereon as authorized by Sections 19-9-1 through 19-9-31 and Sections 61-5-1 through 61-5-49, Miss. Code of 1972
For General Obligation Public Improvement Bonds, Series 1991, as authorized by Sections 19-9-1 through 19-9-31, Miss. Code of 1972
For Industrial Development Bonds, and interest thereon as authorized by Section 19-5-99, Miss. Code of 1972, as amended22 mill
For General Obligation Public Improvement Bonds, Series 1993, and interest thereon as authorized by Sections 19-9-1 through 19-9-31, Miss. Code of 1972

For General Obligation Solid Waste System Notes, Series 1994, and interest thereon as authorized by Sections 19-5-17 through 19-5-27, Miss. Code of 1972
For General Obligation Refunding Bonds, Series 1994, and interest thereon as authorized by Sections 31-27-1 through 31-27-25, Miss. Code of 1972
For Industrial Development II Bonds, and interest thereon as authorized by Section 19-5-99, Miss. Code of 1972, as amended76 mill
SECTION 3. There is hereby levied upon each dollar of assessed valuation of taxable property in the Leflore County School District for maintenance and support of the Minimum Program of Leflore County and all incidental expenses as authorized by Section 37-57-1, Code of 1972 2.95 mills
There is hereby levied for the purpose of suppplementing teachers' salaries, extending school terms, purchasing supplies and materials and for other lawful operating and incidental expenses of the Leflore County School District, as authorized by Section 37-57-105, Code of 1972
SECTION 4. There is hereby levied upon each dollar of assessed valuation of taxable property in Leflore County School District for the purpose of paying principal and interest upon General Obligation School Bonds, Series 1991, of said school district which will become due and payable during the fiscal year 1992-1993 as authorized by Section 37-59-1 through 37-59-45, Miss Code of 1972 and settled directly by Tax Collector of Leflore County to Leflore County School District 6.29 mills
SECTION 5. There is hereby levied upon each dollar of assessed valuation of taxable property in Leflore County outside the City of Greenwood and the City of Itta Bena for the purpose of supporting Volunteer Fire Departments pursuant to Section 83-1-39(2) (1988 Supp.), as authorized by Section 19-5-95 (1981 Supp.), Code of 1972
SECTION 6. For carrying out organized fire control in forests there is hereby levied a special tax of 9¢ per acre on all timbered and uncultivated land in Leflore County, known as forestry acreage tax, as authorized by Section 49-19-115, Code of 1972
SECTION 7. It is the intention of the Board that all ad valorem taxes hereby levied and imposed are fixed within the limits as stated in Sections 27-29-3 and 27-41-13, Code of 1972, for the General County and Road and Bridge Levies, Section 65-15-7 for the bridge and culvert levies and Sections 37-57-1 and 21 for the school levies.
SECTION 8. The Board of Drainage Commissioners having jurisdiction of the following drainage districts respectively have certified the levies to be made for the 1995 year, and it is ordered that the said levies for the drainage districts be, and the same are made for the fiscal year, to-wit:

Teoc-Sub .25% on Special Benefits Cude 3.0% on Special Benefits 4.0% on Special Benefits Lake Henry Abiaca 3.0% on Special Benefits Pecan Bayou 1.0% on Special Benefits Big Sand 3.0% on Special Benefits 0.5% on Special Benefits Fighting Bayou New Jones Walton 0.5% on Special Benefits Rucker-Ellsberry 1.0% on Special Benefits Abotlapoota 1.0% on Special Benefits

W. Friday

The state of the s

SECTION 9. It is further ordered that the above rates, or levies, shall be applied to each dollar of assessed valuation as shown by the 1994 assessment rolls of Leflore County, and the respective districts upon which rates of levies are fixed, except as to such valuation as may be exempt by law in whole or in part, from certain rates, or levies, it being the intention and purpose of the Board to fully comply with all the requirements of law pertaining and relating thereto, and especially Section 29-37-317 and Chapter 280, Laws of 1946, and amendments subsequent thereto.

SECTION 10. It is further ordered that all monies received and collected by the tax collector and paid by her to the proper fund according to the provisions of this order shall be credited to the designated fund by the county auditor in accord with the budget heretofore adopted, and shall be expended in the manner and for the purpose set forth in said budget, and for no other purpose.

SECTION 11. It is further ordered that the Clerk of the Board be, and he is hereby expressly directed to comply with the requirements of law prescribed in Section 27-39-319, Code of 1972, relating to the certification of the ad valorem rates, or levies, herein made and fixed.

SO ORDERED THIS, THE 6th day of September, 1994.

### CERTIFICATE OF CLERK

I, Willis B. Brumfield, Chancery Clerk of Leflore County, Mississippi, and ex-officio Clerk of the Board of Supervisors of said county, hereby certify that the foregoing is a true and correct transcript of the order of the Board of Supervisors fixing the tax levies for the fiscal year 1994-1995 adopted on the 6th day of September, 1994, in and during the September 1994 Term, as the same appears of record in my office.

GIVEN under my hand and official seal, this, the 6th day of September, 1994.  $\bigcirc$ 

Willis B. Brumfield, Chancery Clerk and Clerk of the Board of Supervisors of Leflore County, Mississippi

(SEAL)

6381

### LEFLORE COUNTY, MISSISSIPPI TAX LEVY FOR 1994-1995

At the September, 1994, meeting of the Board of Supervisors of Leflore County, Mississippi, county taxes for the year 1995 were levied upon all taxable property in Leflore County, as follows:

General County	33.94 Mills
*General County	1.00 Mill
*Agriculture Research	.91 Mill
Mapping & Reappraisal	3.90 Mills
*Escrow	1.00 Mill
Burn Center	.25 Mill
Road Maintenance	1.81 Mills
Bridge and Culvert	8.74 Mills
GO Public Improvement Bond Interest, Series 1991	.68 Mill
GO Public Improvement Bond & Interest, Series 1993	1.75 Mills
GO Refunding Bond & Interest, Series 1994	2.97 Mills
Road & Bridge Bond & Interest, Series 1994	1.41 Mills
Hospital Bond and Interest	1.01 Mills
Hospital GO Refunding	1.60 Mills
Airport Bond and Interest	.29 Mill
Industrial Development Bond & Interest	.22 Mill
Industrial Development II Bond & Interest	.76 Mill
MS Delta Community College Maintenance	2.00 Mills
*MS Delta Community College Building	1.00 Mill
Yazoo MS Delta Levee District	.91 Mill
Yazoo MS Delta Joint Water Management District	62 Mill
·	66.77

\*State Tax Only - 3.91 Mills

Add for Leflore County School District
(all property outside Greenwood Separate School District)

County School Maintenance and Early Childhood	32.26 Mills
County School Minimum Program	2.95 Mills
County School Bonds	6.29 Mills
Total :	<u> 41.50</u>

For Property outside the City of Greenwood and the City of Itta Bena:

To support Volunteer Fire Departments To support Solid Waste Collection and Disposal	1.00 Mill 4.00 Mills
To provide for payment of Solid Waste Notes and	
interest thereon	1.29 Mills

### Total for each taxing district in the county is as follows:

A.	Leflore County Outside Greenwood & Itta Bena114.56 Mills
	Greenwood Separate School District Outside City of Greenwood73.06 Mills
	City of Greenwood
	City of Itta Bena
E.	City of Greenwood in Leflore County School District

Forestry Acreage Tax is 9 cents per acre on all timbered and uncultivated land.

### DRAINAGE DISTRICT LEVIES

Teoc-Sub-0.25% on special benefits Rucker-Ellsberry-1% on special benefits Fighting Bayou-0.5% on special benefits Cude-3.0% on special benefits New Jones Walton-0.5% on special benefits Big Sand-3% on special benefits Pecan Bayou-1% on special benefits Abiaca-3% on special benefits Lake Henry-4% on special benefits Abotlapoota-1% on special benefits

I, Willis B. Brumfield, Chancery Clerk of Leflore County, Mississippi, and exofficio Clerk of the Board of Supervisors of said county, hereby certify that the foregoing is a true and condensed statement of the tax levy as fixed by the Board of Supervisors for the fiscal year 1994-1995, adopted on the 6th day of September, 1994, in and during the September 1994 Term, as the same appears of record in my office.

GIVEN UNDER MY HAND AND OFFICIAL SEAL, this the 6th day of September, 1994.

Willis B. Brumfield, Chancery Clerk
Ex-Officio Clerk of the Board of
Supervisors of Leftore County,
Mississippi

<del>5</del>33

6382 ORDER RECEIVING AND APPROVING APPLICATION OF GREENWOOD-LEFLORE-CARROLL ECONOMIC DEVELOPMENT FOUNDATION FOR EXEMPTION FROM AD VALOREM TAXES FOR REAL PROPERTY

THERE NEXT CAME ON FOR CONSIDERATION the matter of receiving the application of Greenwood-Leflore-Carroll Economic Development Foundation for exemption from ad valorem taxes for real property. Said application to-wit:

# APPLICATION OF GREENWOOD-LEFLORE-CARROLL ECONOMIC DEVELOPMENT FOUNDATION FOR TAX EXEMPTION FROM AD VALOREM TAXES FOR REAL PROPERTY

TO: Board of Supervisors of Leflore County, Mississippi City Council of Greenwood, Mississippi

Greenwood-Leflore-Carroll Economic Development Foundation (the "Foundation") does hereby make application for exemption from ad valorem taxes on certain real property, pursuant to Section 17-21-1 of the Mississippi Code, and in support thereof states as follows:

- 1. The Foundation is a non-profit economic development foundation organized and operated solely for public purposes of promoting economic and industrial development in the City of Greenwood, and in Leflore and Carroll Counties.
- 2. The Foundation presently owns certain real property, located in Leflore County, Mississippi, and more fully described on Exhibit "A" hereto, which property was acquired solely for the purpose of making sites available for industrial development.
- 3. No part of the income of the Foundation inures to the benefit of any private stockholder or individual, but rather all income is dedicated solely for purposes of promoting economic and industrial development.

WHEREFORE, the Foundation requests that the real property described on Exhibit "A" hereto, be exempt from ad valorem taxes so long as the Foundation has title thereto.

Respectfully submitted,

GREENWOOD-LEFLORE-CARROLL ECONOMIC DEVELOPMENT FOUNDATION

H. D. Brock, Chairman

#### CRAIG PROPERTY

Description of a 30.04 acre tract of land located in the Northwest Quarter (NW%) of Section 21, Township 19 North, Range 1 East, Leflore County, Mississippi, and being more particularly described as follows, to-wit:

Begin at an iron pipe marking the northeast corner of that certain tract of land conveyed to Baldwin Piano & Organ Company by Leflore County, Mississippi, as recorded in Deed Book 235, at Page 296, of the records on file in the Office of the Chancery Clerk of Leflore County, Mississippi, said iron pipe also being located 2,262.21 feet East of and 2,649.19 feet South of the Northwest Corner of Section 21, Township 19 North, Range 1 East, Leflore County, Mississippi; From said Point of Beginning proceed North 89 degrees 46 minutes 33 seconds West along the north boundary of Baldwin Piano & Organ Company property for a distance of 2,266.17 feet to an iron pipe on the west boundary of said Section 21; Thence proceed North 0 degrees 05 minutes 08 seconds East along said west boundary of Section 21 for a distance of 729.50 feet to an iron pipe on the south boundary of Walker Lake Canal; Thence proceed North 67 degrees 48 minutes 54 seconds East along the south boundary of Walker Lake Canal for a distance of 852.55 feet to an iron pipe on the west boundary of a 60 foot street on the west side of Block 1 of the Greenwood-Leflore Industrial Park as recorded in Plat Book 6, at Page 6, of the records on file in the Office of the Chancery Clerk of Leflore County; Thence proceed South 0 degrees 43 minutes 06 seconds West along said west boundary of 60 foot street for a distance of 598.80 feet to an iron pipe on the south boundary of Sycamore Street; Thence proceed South 89 degrees 17 minutes 54 seconds East along said west boundary of Sycamore Street for a distance of 1,227.43 feet to an iron pipe marking the intersection of the south boundary of Sycamore Street and the west boundary of Eastman Street; Thence proceed South 29 degrees 48 minutes 29 seconds East along said west boundary of Eastman Street for a distance of 514.58 feet to an iron pipe and the Point of Beginning.

(All bearings in this description are by solar observation.)

(CONTINUED)

### INDUSTRIAL PARK PROPERTY

A part of the Greenwood Leflore Industrial Park, being all of Lots 9 and 10 and parts of Lots 7, 8, 11, 12, 13 and 14, all in Block 3 of said Industrial Park as recorded in Map Book 6, at pages 6 and 7 of the records of Leflore County, Mississippi, and being more particularly described by metes and bounds as follows:

The While

. Att som alla fredering og fra sam får skyllige som en skyllige og konstruer.

Beginning at the SW corner of Lot 10 of Block 3 of the Greenwood Leflore Industrial Park, said point being a set iron pin on the north ROW of Sycamore Street and on the east ROW of a railway and utility easement; proceed thence N 280 59' 20" W 679.68' to a set iron pin; thence S 890 55' 00" E 892.34' to a set iron pin; thence S000 05' 00" W 594.04' to a set iron pin on the north ROW of said Sycamore Street; thence along said north ROW N 890 55' 00" W 562.08' to the point-of-beginning, containing 10.0 acres, more or less.

### LESS & EXCEPT THE FOLLOWING DESCRIBED TRACT SOLD TO GATCO:

4.00 acre tract of land located in Block 3 of the Greenwood Leflore Industrial Park as shown on a plat of said Greenwood Leflore Industrial Park recorded in Plat Book 6 on Page 6 and 7 in the office of the Chancery Clerk of Leflore County, Mississippi described as follows:

Begin at an iron pipe marking the southwest corner of Lot 10 of Block 3 of the Greenwood Leflore Industrial Park and proceed North 28 degrees, 39 minutes, 20 seconds West along the west boundary of Lots 10, 9 and 8 a distance of 309.76 feet to an iron pipe, thence proceed South 89 degrees, 36 minutes, 00 seconds East a distance of 718.84 feet to an iron pipe; thence proceed South 0 degrees, 05 minutes 00 seconds West and perpendicular to Sycamore Street a distance of 270.73 feet to an iron pipe on the north boundary of Sycamore Street; thence proceed North 89 degrees, 55 minutes 00 seconds west along the north boundary of sycamore Street a distance of 568.33 feet to the Point of Beginning.

### HIGHWAY NO. 7 PROPERTY

Survey plat of a 3.738 acre tract of land located in the west one half of the northwest quarter of Section 13. Township 19 North. Range 1 East, in the City of Greenwood, Leflore County, Mississippi and being more particularly described as follows, to-wit: Begin at a point where the west Section line of said Section 13 intersects the north Right of Way boundary of U.S. Highway 82-E, said point also being the southeast corner of the Henderson Subdivision as said Subdivision is shown on a plat on file in the office of the Chancery Clerk of Leflore County, Mississippi in Map Book 5 on Page 11 and proceed North along the west boundary of said Section 13 for a distance of 998.69 feet to an iron pipe marking the Point of Beginning of the tract herein described; from said Point of Beginning proceed North along said west boundary of Section 13 a distance of 300.00 feet to a 5/8" rebar; thence proceed East and along the northern edge of the existing block wall a distance of 570.10 feet to the west R.O.W. Boundary of Miss. Highway No. 7; thence proceed South 5 degrees 53 minutes 47 seconds West along said west R.O.W. boundary a distance of 36.98 feet to a point; thence proceed South a distance of 70.00 feet to a point; thence proceed South a distance of 80.00 feet to a point; thence proceed South a distance of 70 feet to an iron pipe; thence proceed West a distance of 219.38 feet to an iron pipe; thence proceed West a distance of 70 feet to an iron pipe; thence proceed North a distance of 25.00 feet to a point; thence proceed West a distance of 70 feet to an iron pipe; thence proceed North a distance of 25.00 feet to a point; thence proceed West a distance of 25.00 feet to a point; thence proceed West a distance of 25.00 feet to a point; thence proceed West a distance of 25.00 feet to a point; thence proceed West a distance of 25.00 feet to a point; thence proceed West a distance of 25.00 feet to a point; thence proceed West a distance of 25.00 feet to a point; thence proceed West a distance of 26.54 feet to the Point of

Having considered the foregoing, on motion made by Supervisor Sanders, duly seconded by Supervisor Wolfe, and unanimously approved by those members in attendace, it is hereby ordered that the foregoing application be and hereby is approved.

So ordered on this the 6th day of September, 1994. It is noted that Supervisor Moore was absent and not voting.

2. 43 7 8.4

**537** 

RESOLUTION PROVIDING FOR THE TRANSFER OF CERTAIN FUND BALANCES AS PROVIDED FOR BY SECTION 27-105-367, MS CODE OF 1972 AS AMENDED, LAWS OF

Whereas, Section 27-105-367, MS Code of 1972 as amended, Laws of 1983, provides for the proper disposition of surplus funds, transfers to other funds, procedures to be followed to allow said transfers, and

Whereas, there are surpluses in certain funds of Leflore County which could and should be transferred to other funds as needed and as provided for by Section 27-105-367, MS Code of 1972 as amended, Laws of 1983, and

Whereas, it is the desire of the Leflore County Board of Supervisors to come within the provisions of Section 27-105-367 so as to allow for the proper utilization of said surpluses for the purpose of compliance with the system of accounts of the Clerk's Office and to permit utilization of said surpluses, and

Now, therefore, be it resolved that this Board of Supervisors give notice by publication in the Greenwood Commonwealth that the ending fiscal year surplus funds as indicated in the following funds and accounts and subsequent advalorem tax collections for certain of said funds from collections, settlement of delinquent taxes from current or prior years or settlement of current advalorem collections settled with the Clerk on or after October 1, 1994, shall be transferred as provided for by law not less than thirty (30) days after the first publication in a newspaper as above stated unless within said thirty (30) days, a petition against the proposed transfer, signed by twenty percent (20%) or fifteen hundred (1500), whichever is less, of the qualified electors residing in the county shall be filed with the Board of Supervisors. In the event such petition is filed, an election on the question of such transfer shall be called and held as provided for by Section 27-105-367, MS Code of 1972, as amended.

### Fund or Account Approximate Balance

 Civic Center Bond and Interest to GO Refunding Bond and Interest, Series 1994

\$9,800.00

 Hospital Improvement Bond and Interest Series 1968 to Hospital Improvement Bond and Interest, Series 1972

\$414.25

Be it further resolved that the above balances are listed in the approximate amount subject to minor adjustment by final receipts and disbursements for September 1994.

The foregoing having been introduced by Alix H. Sanders , was thereupon duly seconded by Dr. William J. Stewart , and unanimously adopted on this the 6th day of September , 1994.

6384 ORDER APPROVING OFFICIAL BOND OF ARTHUR LANGLEY, DEPUTY SHERIFF

THERE NEXT CAME ON FOR CONSIDERATION the matter of receiving the following official bond:

NAME

COMPANY

BOND NO.

Arthur Langley

U.S.F. & G.

32-0170-13617-94-1

and it appearing that said bond is in the proper amount and form as required by law, it is hereby approved on this the 6th day of September, 1994.

### UNITED STATES FIDELITY AND GUARANTY COMPANY BALTIMORE, MARYLAND

BOND NO. 32-0170-13617-94-1

KNOW ALL MEN BY THESE PRESENTS: That we,

ARTHUR LANGLEY
Principal and UNITED STATES FIDELITY AND GUARANTY COMPANY, a corporation incorporated under the laws of the State of Maryland, as Surety, are held and firmly bound unto LEFLORE COUNTY (SHERIFFS DEPT.)

Obligee, in the sum of \$25,000., for the payment of which we bind ourselves, our heirs, executors, administrators, successors and assigns, jointly and severally, firmly by these presents.

WHEREAS, the Principal was duly appointed Deputy, in and for Leflore County (Sheriffs Dept), for an indefinite term beginning September 1, 1994.

WHEREAS, the parties hereto mutually agree that regardless of the number of years this bond shall continue in force and the number of premiums which shall be payable or paid, the limit of the Surety's liability shall be the penal sum of the bond and shall not be cumulative from year to year or from period to period.

The condition of this obligation is such, that if the Principal, ARTHUR LANGLEY shall well and faithfully perform the duties of his office, then this obligation shall be void, otherwise to remain in full force and effect.

The parties hereto mutually agree that the Surety may cancel this bond by giving thirty (30) days notice in writing to the Obligee. Such cancellation shall be effective only as to acts committed by the Principal after the expiration of said thirty (30) day period. The Surety shall, upon surrender of this bond and its release from all liability thereunder, refund the premium paid, less a pro rata part thereof for the time this bond shall have been in force.

SIGNED, SEALED AND DATED: AUGUST 29, 1994

UNITED STATES FIDELITY AND GUARANTY COMPANY

JANICE S. HAWKINS ATTORNEY-IN FACT

COUNTERSIGNED BY:

Resident Mississippi Agent

865150

#### UNITED STATES FIDELITY AND GUARANTY COMPANY

### POWER OF ATTORNEY NO. 108119



KNOW ALL MEN BY THESE PRESENTS: That UNITED STATES FIDELITY AND GUARANTY COMPANY, a comporation organized and under the laws of the State of Maryland and having its principal office at the City of Baltimore, in the State of Maryland, does bereby constitute and appoint Michael W. Vann, Diane M. Jackson, Janice S. Hawkins, Sherry D. Sutton, Ford Mosby, Melinda J. Williams, Terry Sensing and Andy Everett

of the City of JECKSON , State of Mississippi its true and lawful Attorney(s)-in-Fact, each in their separ capacity if more than one is named above, to sign its name as surety to, and to execute, seal and acknowledge any and all bonds, undertakings, contracts and of written instruments in the nature thereof on behalf of the Company in its business of guaranteeing the fidelity of persons; guaranteeing the performance of cont and executing or guaranteeing bonds and undertakings required or permitted in any actions or proceedings allowed by law.

In Witness Whereof, the said UNITED STATES FIDELITY AND GUARANTY COMPANY has caused this instrument to be sealed with its corpor duly attested by the signatures of its Senior Vice President and Assistant Secretary, this 23xd day of December , A.D. 19 93.

nent to be sealed with its corporate seal, , A.D. 19 93 .

UNITED STATES FIDELITY AND GUARANTY COMPANY

(Signed) By Talk Mu

STATE OF MARYLAND)

19 THAS POON

On this 23rd day of December .A.D. 1993, before me personally came Robert J. Lamendola

Senior Vice President of the UNITED STATES FIDELITY AND GUARANTY COMPANY and Paul D. Sims .Assistar

Secretary of said Company, with both of whom I am personally acquainted, who being by me severally duly sworn, said, that they, the said Robert J.

Lamendola and Paul D. Sims were respectively the Senior Vice President and the Assistant Secretary the said UNITED STATES FIDELITY AND GUARANTY COMPANY, the corporation described in and which executed the foregoing Power of Antoney; that the each knew the seal of said corporation; that the seal affixed to said Power of Antoney was such corporate seal, that it was so affixed by order of the Board of Directo of said corporation, and that they signed their names thereto by like order as Senior Vice President and Assistant Secretary, respectively, of the Company.

My Commission expires the 11th day in March A.D. 1995.

(Signed) angela P Fahran NOTARY PUBLIC 100mg

This Power of Attorney is granted under and by authority of the following Resolutions adopted by the Board of Directors of the UNITED STATES FIDELITY AND GUARANTY COMPANY on September 24, 1992:

RESOLVED, that in connection with the fidelity and surety insurance business of the Company, all bonds, undertakings, contracts and other instruments relating to said business may be signed, executed, and acknowledged by persons or entities appointed as Attorney(a)-in-Fact pursuant to a Power of Attorney issued in accordance with these resolutions. Said Power(s) of Attorney for and on behalf of the Company may and shall be executed in the name and on behalf of the Company, either by the Chairman, or the President, or an Executive Vice President, or a Senior Vice President, or a Vice President or an Assistant Vice President, jointly with the Secretary or an Assistant Secretary, under their respective designations. The signature of such officers may be engraved, printed or lithographed. The signature of each of the foregoing officers and the seal of the Company may be affixed by facsimile to any Power of Attorney or on any certificate relating thereto appointing Attorney(s)-in-Fact for purposes only of executing and attesting bonds and undertakings and other writings obligatory in the nature thereof, and, unless subsequently revoked and subject to any limitations set forth therein, any such Power of Attorney or certificate bearing such facsimile signature or facsimile seal shall be valid and binding upon the Company with respect to any bond or undertaking to which it is validly attached.

Attomey(s)-in-Fact for purposes only of executing and attesting bonds and undertakings and other writings obligatory in the nature thereof, and, unless subsequently revoked and subject to any limitations set forth therein, any such Power of Attorney or certificate bearing such facsimile signature or facsimile seal shall be valid and binding upon the Company and any such power so executed and certified by such facsimile signature and facsimile seal shall be valid and binding upon the Company with respect to any bond or undertaking to which it is validly attached.

RESOLVED, that Attorney(s)-in-Fact shall have the power and authority, unless subsequently revoked and, in any case, subject to the terms and limitations of the Power of Attorney issued to them, to execute and deliver on behalf of the Company and to attach the seal of the Company to any and all bonds and undertaking and other writings obligatory in the nature thereof, and any such instrument executed by such Attorney(s)-in-Fact shall be as binding upon the Company as if signed by an Executive Officer and sealed and attested to by the Secretary of the Company.

1. Paul D. Sims

1. An Assistant Secretary of the UNITED STATES FIDELITY AND GUARANTY COMPANY, on hereby certify that the foregoing is a true except from the Resolution of the said Company as adopted by its Board of Directors on September 24, 1992 and that this Resolution is in full force and effect.

1. The undersigned Assistant Secretary of the UNITED STATES FIDELITY AND GUARANTY COMPANY do hereby certify that the foregoing Power of Attorney is in full force and effect.

1. The undersigned Assistant Secretary of the UNITED STATES FIDELITY AND GUARANTY COMPANY do hereby certify that the foregoing Power of Attorney is in full force and effect.

1. The undersigned Assistant Secretary of the UNITED STATES FIDELITY AND GUARANTY COMPANY do hereby certify that the foregoing Power of Attorney is in full force and effect.

1. The undersigned Assistant Secretary of the UNITED STATES FIDELITY AND GUARANTY

ant Secretary of the UNITED STATES FIDELITY AND GUARANTY COMPANY, d Company as adopted by its Board of Directors on September 24, 1992 and that this

ad the seal of the UNITED STATES FIDELITY AND GUARANTY COMPANY on this 29th day Vane U. S

AUGUST

.19 94

Assistant Secretary

FS 3 (10-92)

6385 ORDER RECEIVING RECAPITULATION OF ASSESSMENTS OF REAL AND PERSONAL PROPERTY OF LEFLORE COUNTY, MISSISSIPPI

		00111170			001001					
ac chown	by the Di	L COUNTY	, SIAIEU	v the Ass	SSIPPI	,				
				y ule As	868801	·I .				
ii Supervisu	. Or San	a County at	ilis .							
; and furthe	r equalize	ed, and com	ected, fixe	d, revise	ed, and				. *-	
29,	, 19_	94 me	eting, after	conside	ring all			*		
ng on file in	the offi	ce of theCl	lerk of sai	d Board	in the					•
Greenw	ood								*	
						***	• •			
						1		Τ.	NEW INDUS	
			٠.					Sul	bject to Sec. and School	27-39-329 I Tax
Tr	True Value of All Properties Reflected in Columns 2 and 3		Ratio	Ass (Use wi	2 essed Valua nole dollars	tion no cts.)	8 DO NOT INCLUDE VALUE			
Billions	Millions	Thousands	Hundreds	%	Millions	Thousands	Hundreds	Ц.		,
	68	563	333	30	20	569	000	Α		ļ
	4	430	207	15		664	531	8		
	21	059	187	15	3	018	517		140	361
	30	761	367	15	3	187	976	2	1,426	229
			<u> </u>					3		
	47	803	847	15	6	536	569		634	008
							2732291	5		
			<b>†</b>	t				H		
						,	<u> </u>	,		
+	172	617	961	<del>                                     </del>	33	976	503	ŁΉ	2 200	508
	-			<del> </del>	<del>  </del>			悄	1 \ )	111
+	1/2	01/	741	<del> </del>	33	7/0	273	Н		
	L	L	1	<u> </u>	,		l	뭐	2,200	770
D				1,215			<i>j.</i> 3.	1	, H	
Parcels Ass	sessed _						<del> ;</del> ;		•	, ,
DIAL AND 14	ANHEACT	I IDING DI A	NTS INCLU	DED N VA	LIES ARC	WE	,	Sul	bject to Sec.	27-39-329
THAL AND M	ANUFAU			JEU N VA	,		<u> </u>		and School	I Tax
No.		Taxes Loc	al	Ratio		Taxes Local		<b> </b>	·	
			T	%	ļ <u>.</u>	and State		H	نجدت	
			<del></del>					•		
4	1	590	100	15		238	515	Ц		├
				L				٠		ļ
1		710	400	15		106	560	<u>,                                     </u>		<u> </u>
1		593	453	15		89	018	L		
			1	1		00	F	ı l	i	t
1		617	107	15		92	566			
1		617	107	12	·	92	366	ļ,		
1	-	617	107	13		92	366	<u> </u>		
	as shown of Supervisor; and furthe 29, and furthe 29, and on file ir Greenward Billions  Parcels As: RIAL AND M  No.  11 4	as shown by the Reference of Supervisors of said and further equalized to the supervisors of said and further equalized to the supervisors of said and further equalized to the supervisors of said and said and said an	as shown by the ROLLS thereof Supervisors of said County at and further equalized, and correctly and further equalized, and correctly and further equalized, and correctly and further equalized, and correctly and further equalized, and correctly and further equalized, and correctly and further equalized, and correctly and further equalized, and further equalized, and further equalized and further equalized	as shown by the ROLLS thereof, made but Supervisors of said County at its and further equalized, and corrected, fixe 29, 19 94 meeting, after any on file in the office of theClerk of said Greenwood    True Value of All Properties Reflected in Columns 2 and 3	as shown by the ROLLS thereof, made by the As of Supervisors of said County at its and further equalized, and corrected, fixed, revised 29, 19 94 meeting, after considering on file in the office of theClerk of said Board Greenwood    True Value of All Properties Reflected in Columns 2 and 3   Ratio %	Ratio   Subject To All   Parcels Assessed   1,215   Ratio   Assessed   Ratio   All Parcels Assessed   Ratio   Ratio   All Parcels Assessed   Ratio   Assessor   Supervisors of said County at its	Assessor of Supervisors of said County at its and further equalized, and corrected, fixed, revised, and 29,, 1994 meeting, after considering all ng on file in the office of theClerk of said Board in the Greenwood    True Value of All Properties Reflected in Columns 2 and 3	Assessed   Supervisors of said County at its	as shown by the ROLLS thereof, made by the Assessor of Supervisors of said County at its and further equalized, and corrected, fixed, revised, and 29, 19 94 meeting, after considering all and on file in the office of theClerk of said Board in the Greenwood	

REAL PROPERTY-19\_94 8 DO NOT INCLUDE VALUE IN COLUMN 2 True Value of All Properties Reflected in Columns 2 and ns Millions Thousands Hu Assessed Valuation lions Thousands Hundreds Class of Land 777 261 977 860 10 6 786 1 371 3. Plat Country Lands 120 216 10 956 440 15 13 043 466 86 294 247 301 229 027 8 250 125 009 15 57 696 338 19 664 680 15 57 430 106 18 744 135 23 131 107 15 115 2 648 45 121 828 18 375 405 887 123 314 15 77 713 367 465 852 121 355 696 616 1 927 526 2 250 360 399 355 696 465 852 Total Number of Real Property Parcels Assessed **CERTIFICATE OF BOARD OF SUPERVISORS** To the State Tax Commission of the State of Mississippi: In compliance with the requirements of Section 27-35-111, Mississippi Code of 1972, we the undersigned, constituting the Board of Supervision Code of 1972, we the undersigned, constituting the Board of Supervision Code of 1972, we the undersigned constituting the Board of Supervision Code of 1972, we the undersigned constituting the Board of Supervision Code of 1972, we the undersigned constituting the Board of Supervision Code of 1972, we the undersigned constituting the Board of Supervision Code of 1972, we then undersigned constituting the Board of Supervision Code of 1972, we then undersigned constituting the Board of Supervision Code of 1972, we then undersigned constituting the Board of Supervision Code of 1972, we then undersigned constituting the Board of Supervision Code of 1972, we then undersigned constituting the Board of Supervision Code of 1972, we then undersigned constituting the Board of Supervision Code of 1972, we then undersigned code of 1972, we then undersigned code of 1972 and 1972 Leflore County, State of Mississippi, do hereby certify: That we have, this day, carefully compared the recapitulations appearing on the reverse side hereof with the assessment rolls of real and personal property, as of the first day of January, 19  $\underline{-94}$  that said recapitulations contain true, correct as August said rolls as finally fixed and revised by said Board at its \_ . 19\_94 meeting; that said recapitulations are in all things true and complete, and are hereby transmitted in good faith to comply Witness our signatures, this the 6th September THE BOARD OF SUPERVISORS and By . STATE OF MISSISSIPPI CERTIFICATE OF CHANCERY CLERK Leflore County of \_ I, the undersigned, the Clerk of the Chancery Court of Le and Ex-Officio Clerk of the Board of Supervisors of said County do hereby certify: Leflore \_ County, State of Mississippi That I have carefully verified the footings of the pages and recapitulations of the rolls of assessment the real and personal property of said County, and have carefully compiled the foregoing statements as statements are true, correct and complete statements of the final totals of the quantities and valuation. ons of said rolls, as finally equalized, fixed, corrected, revised and perfected by the said Board of Supervisors at the August .19.94 meetin and that said statements are in all things true, correct and complete recapitulations of said rolls; and I do hereby further certify that the foregoin are the signatures of the members of the said Board of Supervisors. \_ . 19<u>94</u> meeting Witness my nand and seal of office, this the \_\_\_\_\_6th\_ day of Jule Dau. (SEAL)

Do not write below this line

ORDER APPROVING ASSISTANCE IN COST OF ACQUIRING NEW CHRISTMAS LIGHTING FOR DOWNTOWN BUSINESS AREA

THERE NEXT CAME ON FOR CONSIDERATION the matter of receiving a request from Belva Pleasants, a representative of the Greenwood Leflore Chamber of Commerce Committee in charge of Christmas lighting and decorations for the City of Greenwood, that the Board of Supervisors assist in the cost of acquiring new Christmas lighting and decorations; and

Having been informed of the significance of the lighting program to attracting tourism and Christmas season shopping; and

Having found that the new emphasis on Christmas lighting has long term benefits, not only for the enhancement of the seasonal spirit, but also for the economic growth and development of the area, on motion made by Supervisor Sanders, duly seconded by Supervisor Wolfe, and unanimously approved by the Board, it is hereby ordered that the Board contribute \$6,000.00 to assist in the cost of acquiring new Christmas lighting for the downtown business area, which will stimulate retail trade in the area and attractively display the city during the holiday season, thus advertising the resources and possibilities in the county and contribute to the well being of the citizens of the county. So ordered on this the 6th day of September, 1994.

6387 ORDER APPROVING ACQUISITION OF "CIVIL" JUSTICE CLERK PROGRAM FOR THE JUSTICE COURT CLERK'S OFFICE

ON MOTION made by Supervisor Sanders, duly seconded by Supervisor Wolfe, and unanimously approved by the Board, it is hereby ordered that the Justice Court Clerk be, and she hereby is, authorized to requisition and purchase a "Civil" Justice Clerk Program for her office. So ordered on this the 6th day of September, 1994.

DHLe

ORDER APPROVING PAYMENT OF CERTAIN ISSUANCE COSTS IN RELATION TO \$530,000.00 GENERAL OBLIGATION PUBLIC IMPROVEMENT BONDS, SERIES 1994, LEFLORE COUNTY, MISSISSIPPI

It is hereby ordered that the following fees and expenses incurred in the course of issuing \$530,000.00 General Obligation Road Public Improvement Bonds, Series 1994, be and they are hereby allowed for payment, to-wit:

LAW OFFICES OF

BURGOON & OAKES

101-103 FULTON STREET P.O. DRAWER 1640

GREENWOOD, MISSISSIPPI 38935-1640

TELEPHONE (601) 453-7373 TELEFAX (601) 453-7378

August 24, 1994

RICHARD A. OAKES

BOARD OF SUPERVISORFS LEFLORE COUNTY COURTHOUSE GREENWOOD, MS 38930

JAMES W. BURGOON, JR.

IN RE: \$530,000.00 GENERAL OBLIGATION PUBLIC IMPROVEMENT BONDS, SERIES 1994, LEFLORE COUNTY, MISSISSIPPI

FOR LEGAL SERVICES RENDERED. . . . . . . . \$5,150.00

### LEGAL ADVERTISING INVOICE

Publishers: The Greenwood Commonwealth

THE COMMONWEALTH PUBLISHING COMPANY, INC.
379 HWY. 87 WEST - P.O. BOX 8050
GREENWOOD, MISSISSIPPI

7-11-94

In Account With #201

Po Box K168

Greenwood, HS 38935 - K168

DATERUN	TYPE OF LEGAL	WORDS	TIMES RUN	AMOUNT
7-11-04	Notice TO 1	134	F 15	10.12
	Taxpages =	¥ 1, 1,	B. 27	:
	TO PE !O	JUL	1994	<u>.</u>
	Validation of			d 5 7
	\$530,000	TILLIS II THE		
	No. 694-01.98			
	Proofs (5)		500	5.00
			<u> </u>	
			AMOUNT DUE	15.72

### LEGAL ADVERTISING INVOICE

Publishers: The Greenwood Commonwealth

THE COMMONWEALTH PUBLISHING COMPANY, INC.

379 HWY. 87 WEST - P.O. BOX 8050
GREENWOOD, MISSISSIPPI

with #201

\*Ather Courty Payable • Ath. Accounts Payable • P.O. Box 1968 • Guerwood, HS 38935-1968

7-25-JT

	<del></del>			
DATE RUN	TYPE OF LEGAL	WORDS	TIMES RUN	AMOUNT
1-21-04	Notice of	2201	足	28621
7-14-04	Band Sale			
	\$530 ccc	<b>t</b>		i ·
	General		π.α. <b>10</b> €+	
	Obligation	de	930	
	Public Topox	كيمور		\$4.5 × · ·
	Bonds Series			) a til <del>end</del> .
	1994			
;	Proofs		5	<i>ე</i> ა.₹
	001-100-521		AMOUNT DUE	·291.91

## LEGAL ADVERTISING INVOICE

Publishers: The Greenwood Commonwealth

### THE COMMONWEALTH PUBLISHING COMPANY, INC. 337 HWY. 82 WEST - P.O. 80 X 8050 GREENWOOD, MISSISSIPPI

In Account With #201

6-24-9

\* Xeflore County Cayable P.O. Box 1968 Greenword Les - - -

d, ns 38930

Greynogo, 42 2020							
DATERUN	TYPE OF LEGAL	WORDS	TIMESRUN	AMOUNT			
6-3-09	Fotostion of	1205	4	211.15			
6-10-99	board of						
6-17-09	Superios 6						
6-29-04	issue General		930	)			
	Obligation						
	Bonds to Co	untz	001-100	-,521			
	\$350,000	0.					
				160			
	Proofs		5	500			
			AMOUNT DUE	1218 15			

STATE OF HISSISSIPPI STATE'S BOND ATTORNEY 202 WEST MARKET STREET POST OFFICE BOX 1176 GREENWOOD, MISSISSIPPI 38930

WEDB FRANKLIN STATE'S BOND ATTORNES TELEPHONE (601) 453-6576 PACSINILE (601) 453-2777

July 5, 1994

Board of Supervisors Leflore County, Mississippi

INVOICE NO. 94-109

RE: Validation of \$530,000 General Obligation Public Improvement Bonds, Series 1994, Leflore County, Mississippi, Dated August 1, 1994

Bond Attorney Opinion July 5, 1994

\$500.00

Please refer to Invoice Number on remittance.

Tax I.D. #64-0757994

Watkins Ludlam & Stennis

Attorneys at Law

633 North State Street Post Office Box 427 Jackson, Mississippi 39205-0427 (601) 949-4900

> \$530,000 General Obligation Public Improvement Bonds, Series 1994, Leflore County, Mississippi

STATEMENT RENDERED

August 31, 1994

PROFESSIONAL SERVICES

For services rendered and expenses incurred in connection with the issuance of General Obligation Public Improvement Bonds, Series 1994, of Leflore County, Mississippi, dated August 1, 1994, in the principal amount of Five Hundred Thirty Thousand Dollars (\$530,000)

FEE:

\$4,750.00

EXPENSES:

Protocopies	\$357.75
Postage	50.74
Telephone	84.08
Telecopier	77.50
Word Processing	174.85
Federal Express	78.00
Printing	695.00

TOTAL AMOUNT DUE THIS ISSUE:

\$1,517.92 \$6,267.92



#### LEFLORE COUNTY GREENWOOD, MISSISSIPPI 38930

#### WILLIS B. BRUMFIELD

Clerk of the Chancery Court
Clerk of the Board of Supervisors
County Auditor
County Treasurer
County Administrator

September 8, 1994

In re: Validation of \$530,000 General Obligation Public Improvement Bonds, Series 1994, of Leflore County, Mississippi, Dated August 1, 1994

Following is an itemized cost bill for fees of the clerk for filing, copying, and certifying the above referenced matter:

Court Cost for filing in Chancery Court	\$75.00
Copies of court record and certificates thereto (79 copies at c.50 each\$39.50) (6 certificates at \$1.00 each\$6.00)	\$45.50
Copies of Transcript and certificates thereto: (415 copies at ¢.50 each\$207.50) (7 certificates at \$1.00 each\$7.00)	\$214.50
Copies of related documents: (538 copies at c.50 each\$269.00)	\$269.00
Total Clark's Fees	\$604.00

P.O. BOX 1468 • GREENWOOD, MS 38930 • PHONE: 601-453-6203 • FAX: 601-455-7965

SO ORDERED ON THIS 6th DAY OF September , 1994.

6389 ORDER ALLOWING TRAVEL EXPENSE TO BE INCURRED BY GARY FULGHAM, FIRE COORDINATOR

Comes now Gary Fulgham, Fire Coordinator, Leflore County, Mississippi, who represents to this Board of Supervisors that he should incur travel expenses in the performance of his job by traveling to: Jackson, MS, September 12, 1994, to FEMA and further requests that this Board of Supervisors authorize said request for travel authority on county business and that Leflore County, Mississippi, pay the actual costs incurred, not exceeding the legal, limitations approved by law and only for those official expenses authorized by law.

Having received the above request and having determined that it is in the best interest of Leflore County that Gary Fulgham be allowed to incur travel related expenses in the performance of his duties, and to later be reimbursed for said expense upon filing a documented travel voucher.

Be it Resolved that Gary Fulgham be and he hereby is authorized to incur travel related expense in the performance of his duties and present to the Clerk of this Board of Supervisors a documented travel voucher consisting of cash receipts, invoices and other supporting data verifying expenses for allowance by this Board.

So ordered on this the 6th day of September, 1994.

6390

ORDER RECEIVING RURAL FIRE PROTECTION AGREEMENTS
BETWEEN LEFLORE COUNTY AND TOWN OF MORGAN CITY,
CITY OF ITTA BENA, TOWN OF SIDON, TOWN OF SCHLATER,
MONEY VOLUNTEER FIRE DEPARTMENT, MINTER CITY VOLUNTEER
FIRE DEPARTMENT, PHILLIPSTON VOLUNTEER FIRE DEPARTMENT

## RURAL FIRE PROTECTION AGREEMENT BETWEEN LEFLORE COUNTY BOARD OF SUPERVISORS AND TOWN OF MORGAN CITY

The LEFLORE COUNTY BOARD OF SUPERVISORS and the TOWN OF MORGAN CITY recognizing the necessity and wisdom of cooperation in fire protection, do hereby agree to assist each other as described below.

The Board of Supervisors has begun a process of improving fire protection for rural residents. A part of this protection will be provided by county-owned volunteer fire departments located throughout the rural areas in Leffore County. The Board recognizes that rural residents who live within five road miles of a municipal fire station may be served most efficiently by that station. The Board also recognizes that other residents living beyond the five mile limit may also be served by that municipality. Because the Board has an interest in providing effective fire protection through the use of municipal fire departments, the following agreement is reached:

The TOWN OF MORGAN CITY agrees to respond to fires in the county whose location are within five road miles of the fire station. It is understood by the Board that the town has a first responsibility to protect municipal residents. Therefore, the Board recognizes and agrees that the town shall respond to county fires as manpower, equipment available, and other factors permit. The town further agrees to respond to rural fires beyond the five mile limit as the town feels is necessary and proper. The town makes no representation that the municipal facilities and manpower to be provided are adequate for the intended purpose. It is recognized by both parties that the nature of the volunteer fire service is to respond with the facilities at hand and to do the best job possible under the conditions at the time.

In return for this rural service by the town, the Board agrees to provide the sum of money necessary "solely for the purposes of defraying training expenses and for the purchase and improvement of, or for pledging as security for a period of not more than ten (10) years in the financing of the purchase and improvement of, fire fighting

equipment and initial capital construction or improvements," and "to provide fire protection in the unincorporated area" as provided by state law. (H.B. 607, reg. sess. 2989)

AGREED TO BY THE UNDERSIGNED on this the 29 th day of <u>August</u> 19 44

WILLIAM J. STEWART, PRESIDENT LEFLORE COUNTY BOARD OF SUPERVISORS

ATTEST:

ATTEST:

GARY FULGHAM

FIRE COORDINATOR

# RURAL FIRE PROTECTION AGREEMENT BETWEEN LEFLORE COUNTY BOARD OF SUPERVISORS AND CITY OF ITTA BENA

The LEFLORE COUNTY BOARD OF SUPERVISORS and the CITY OF ITTA BENA recognizing the necessity and wisdom of cooperation in fire protection, do hereby agree to assist each other as described below.

The Board of Supervisors has begun a process of improving fire protection for rural residents. A part of this protection will be provided by county-owned volunteer fire departments located throughout the rural areas in Leflore County. The Board recognizes that rural residents who live within five road miles of a municipal fire station may be served most efficiently by that station. The Board also recognizes that other residents living beyond the five mile limit may also be served by that municipality. Because the Board has an interest in providing effective fire protection through the use of municipal fire departments, the following agreement is reached:

The CITY OF ITTA BENA agrees to respond to fires in the county whose locations are within five road miles of the fire station. It is understood by the Board that the city has a first responsibility to protect municipal residents. Therefore, the Board recognizes and agrees that the city shall respond to county fires as manpower, equipment available, and other factors permit. The city further agrees to respond to rural fires beyond the five mile limit as the city feels is necessary and proper. The city makes no representation that the municipal facilities and manpower to be provided are adequate for the intended purpose. It is recognized by both parties that the nature of the volunteer fire service is to respond with the facilities at hand and to do the best job possible under the conditions at the time.

In return for this rural service by the city, the Board agrees to provide the sum of money of Eighteen thousand six hundred and 00/100 Dollars (\$18,600) annually payable in equal monthly installments. This money may be used by the city "solely for the purposes of defraying training expenses and for the purchase and improvement of, or

for pledging as security for a period of not more than ten (10) years in the financing of the purchase and improvement of, fire fighting equipment and initial capital construction or improvements," and "to provide fire protection in the unincorporated area" as provided by state law. (H.B. 607, reg. sess. 2989)

AGREED TO BY THE UNDERSIGNED on this the  $\frac{2A^{4L}}{2}$  day of  $\frac{2a_{2}a_{2}}{2}$ .

WILLIAM J. STEWART, PRESIDENT LEFLORE COUNTY BOARD OF SUPERVISORS

MAYOR, CITY OF ITTA BENA

ATTEST:

WILLIS B. BRUMFIELD, CLERK

ATTEST:

GARY FULGHAM
FIRE COORDINATOR

## RURAL FIRE PROTECTION AGREEMENT BETWEEN LEFLORE COUNTY BOARD OF SUPERVISORS AND TOWN OF SIDON

The LEFLORE COUNTY BOARD OF SUPERVISORS and the TOWN OF SIDON recognizing the necessity and wisdom of cooperation in fire protection, do hereby agree to assist each other as described below.

The Board of Supervisors has begun a process of improving fire protection for rural residents. A part of this protection will be provided by county-owned volunteer fire departments located throughout the rural areas in Leflore County. The Board recognizes that rural residents who live within five road miles of a municipal fire station may be served most efficiently by that station. The Board also recognizes that other residents living beyond the five mile limit may also be served by that municipality. Because the Board has an interest in providing effective fire protection through the use of municipal fire departments, the following agreement is reached:

The TOWN OF SIDON agrees to respond to fires in the county whose location are within five road miles of the fire station. It is understood by the Board that the town has a first responsibility to protect municipal residents. Therefore, the Board recognizes and agrees that the town shall respond to county fires as manpower, equipment available, and other factors permit. The town further agrees to respond to rural fires beyond the five mile limit as the town feels is necessary and proper. The town makes no representation that the municipal facilities and manpower to be provided are adequate for the intended purpose. It is recognized by both parties that the nature of the volunteer fire service is to respond with the facilities at hand and to do the best job possible under the conditions at the time.

In return for this rural service by the town, the Board agrees to provide the sum of money necessary "solely for the purposes of defraying training expenses and for the purchase and improvement of, or for pledging as security for a period of not more than ten (10) years in the financing of the purchase and improvement of, fire fighting

equipment and initial capital construction or improvements," and "to provide fire protection in the unincorporated area" as provided by state law. (H.B. 607, reg. sess. 2989)

AGREED TO BY THE UNDERSIGNED on this the  $39^{44}$  day of 0

WILLIAM J. STEWART, PRESIDENT LEFLORE COUNTY BOARD OF SUPERVISORS

MAYOR, TOWN OF SIDON

ATTEST:

WILLIS B. BRUMFIELD, CLERK

ATTEST:

GARY FUEGHAM
FIRE COORDINATOR

## RURAL FIRE PROTECTION AGREEMENT BETWEEN LEFLORE COUNTY BOARD OF SUPERVISORS AND TOWN OF SCHLATER

The LEFLORE COUNTY BOARD OF SUPERVISORS and the TOWN OF SCHLATER recognizing the necessity and wisdom of cooperation in fire protection, do hereby agree to assist each other as described below.

The Board of Supervisors has begun a process of improving fire protection for rural residents. A part of this protection will be provided by county-owned volunteer fire departments located throughout the rural areas in Leflore County. The Board recognizes that rural residents who live within five road miles of a municipal fire station may be served most efficiently by that station. The Board also recognizes that other residents living beyond the five mile limit may also be served by that municipality. Because the Board has an interest in providing effective fire protection through the use of municipal fire departments, the following agreement is reached:

The TOWN OF SCHLATER agrees to respond to fires in the county whose location are within five road miles of the fire station. It is understood by the Board that the town has a first responsibility to protect municipal residents. Therefore, the Board recognizes and agrees that the town shall respond to county fires as manpower, equipment available, and other factors permit. The town further agrees to respond to rural fires beyond the five mile limit as the town feels is necessary and proper. The town makes no representation that the municipal facilities and manpower to be provided are adequate for the intended purpose. It is recognized by both parties that the nature of the volunteer fire service is to respond with the facilities at hand and to do the best job possible under the conditions at the time.

In return for this rural service by the town, the Board agrees to provide the sum of money necessary "solely for the purposes of defraying training expenses and for the purchase and improvement of, or for pledging as security for a period of not more than ten (10) years in the financing of the purchase and improvement of, fire fighting

equipment and initial capital construction or improvements," and "to provide fire protection in the unincorporated area" as provided by state law. (H.B. 607, reg. sess. 2989)

AGREED TO BY THE UNDERSIGNED on this the  $\cancel{31}^{40}$  day of  $\cancel{august}$  19  $\cancel{94}$ .

WILLIAM J. STEWART, PRESIDENT LEFLORE COUNTY BOARD OF SUPERVISORS

MAYOR, TOWN OF SCHLATER

ATTEST:

WILLIS B. BRUMFIELD, CLERK

ATTEST:

GARY RULGHAM FIRE COORDINATOR

## RURAL FIRE PROTECTION AGREEMENT BETWEEN LEFLORE COUNTY BOARD OF SUPERVISORS AND MONEY VOLUNTEER FIRE DEPARTMENT

The LEFLORE COUNTY BOARD OF SUPERVISORS and the MONEY

VOLUNTEER FIRE DEPARTMENT recognizing the necessity and wisdom of cooperation
in fire protection, do hereby agree to assist each other as described below.

The Board of Supervisors has begun a process of improving fire protection for rural residents. A part of this protection will be provided by county-owned volunteer fire departments located throughout the rural areas in Leffore County. The Board recognizes that rural residents who live within five road miles of a community fire station may be served most efficiently by that station. The Board also recognizes that other residents living beyond the five mile limit may also be served by that community fire department. Because the Board has an interest in providing effective fire protection through the use of community fire departments, the following agreement is reached:

The MONEY VOLUNTEER FIRE DEPARTMENT agrees to respond to fires in the county whose location are within five road miles of the fire station. It is understood by the Board that the community fire department has a first responsibility to protect its residents. Therefore, the Board recognizes and agrees that the MONEY VOLUNTEER FIRE DEPARTMENT shall respond to county fires as manpower, equipment available, and other factors permit. The MONEY VOLUNTEER FIRE DEPARTMENT further agrees to respond to rural fires beyond the five mile limit as it feels is necessary and proper. The MONEY VOLUNTEER FIRE DEPARTMENT makes no representation that its facilities and manpower to be provided are adequate for the intended purpose. It is recognized by both parties that the nature of the volunteer fire service is to respond with the facilities at hand and to do the best job possible under the conditions at the time.

In return for this rural service by the MONEY VOLUNTEER FIRE DEPARTMENT, the Board agrees to provide the sum of money necessary "solely for the purposes of defraying training expenses and for the purchase and improvement of, or for pledging

as security for a period of not more than ten (10) years in the financing of the purchase and improvement of, fire fighting equipment and initial capital construction or improvements," and "to provide fire protection in the unincorporated area" as provided by state law. (H.B. 607, reg. sess. 2989)

2015年1月4日安全

AGREED TO BY THE UNDERSIGNED on this the 39th day of lugust 19 94 .

ATTEST:

ATTEST:

WILLIAM J. STEWART, PRESIDENT LEFLORE COUNTY BOARD OF SUPERVISORS

GARY FULGHAM FIRE COORDINATOR

# RURAL FIRE PROTECTION AGREEMENT BETWEEN LEFLORE COUNTY BOARD OF SUPERVISORS AND MINTER CITY VOLUNTEER FIRE DEPARTMENT

The LEFLORE COUNTY BOARD OF SUPERVISORS and the MINTER CITY

VOLUNTEER FIRE DEPARTMENT recognizing the necessity and wisdom of cooperation
in fire protection, do hereby agree to assist each other as described below.

The Board of Supervisors has begun a process of improving fire protection for rural residents. A part of this protection will be provided by county-owned volunteer fire departments located throughout the rural areas in Leflore County. The Board recognizes that rural residents who live within five road miles of a community fire station may be served most efficiently by that station. The Board also recognizes that other residents living beyond the five mile limit may also be served by that community fire department. Because the Board has an interest in providing effective fire protection through the use of community fire departments, the following agreement is reached:

The MINTER CITY VOLUNTEER FIRE DEPARTMENT agrees to respond to fires in the county whose location are within five road miles of the fire station. It is understood by the Board that the community fire department has a first responsibility to protect its residents. Therefore, the Board recognizes and agrees that the MINTER CITY VOLUNTEER FIRE DEPARTMENT shall respond to county fires as manpower, equipment available, and other factors permit. The MINTER CITY VOLUNTEER FIRE DEPARTMENT further agrees to respond to rural fires beyond the five mile limit as it feels is necessary and proper. The MINTER CITY VOLUNTEER FIRE DEPARTMENT makes no representation that its facilities and manpower to be provided are adequate for the intended purpose. It is recognized by both parties that the nature of the volunteer fire service is to respond with the facilities at hand and to do the best job possible under the conditions at the time.

In return for this rural service by the MINTER CITY VOLUNTEER FIRE DEPARTMENT, the Board agrees to provide the sum of money necessary "solely for the

purposes of defraying training expenses and for the purchase and improvement of, or for pledging as security for a period of not more than ten (10) years in the financing of the purchase and improvement of, fire fighting equipment and initial capital construction or improvements," and "to provide fire protection in the unincorporated area" as provided by state law. (H.B. 607, reg. sess. 2989)

AGREED TO BY THE UNDERSIGNED on this the 39 th day of august,

WILLIAM J. STEWART, PRESIDENT LEFLORE COUNTY BOARD OF SUPERVISORS

ATTEST:

ATTEST:

GARY EULGHAM FIRE COORDINATOR

E Smith

# RURAL FIRE PROTECTION AGREEMENT BETWEEN LEFLORE COUNTY BOARD OF SUPERVISORS AND PHILLIPSTON VOLUNTEER FIRE DEPARTMENT

The LEFLORE COUNTY BOARD OF SUPERVISORS and the PHILLIPSTON VOLUNTEER FIRE DEPARTMENT recognizing the necessity and wisdom of cooperation in fire protection, do hereby agree to assist each other as described below.

The Board of Supervisors has begun a process of improving fire protection for rural residents. A part of this protection will be provided by county-owned volunteer fire departments located throughout the rural areas in Leflore County. The Board recognizes that rural residents who live within five road miles of a community fire station may be served most efficiently by that station. The Board also recognizes that other residents living beyond the five mile limit may also be served by that community fire department. Because the Board has an interest in providing effective fire protection through the use of community fire departments, the following agreement is reached:

The PHILLIPSTON VOLUNTEER FIRE DEPARTMENT agrees to respond to fires in the county whose location are within five road miles of the fire station. It is understood by the Board that the community fire department has a first responsibility to protect its residents. Therefore, the Board recognizes and agrees that the PHILLIPSTON VOLUNTEER FIRE DEPARTMENT shall respond to county fires as manpower, equipment available, and other factors permit. The PHILLIPSTON VOLUNTEER FIRE DEPARTMENT further agrees to respond to rural fires beyond the five mile limit as it feels is necessary and proper. The PHILLIPSTON VOLUNTEER FIRE DEPARTMENT makes no representation that its facilities and manpower to be provided are adequate for the intended purpose. It is recognized by both parties that the nature of the volunteer fire service is to respond with the facilities at hand and to do the best job possible under the conditions at the time.

In return for this rural service by the PHILLIPSTON VOLUNTEER FIRE DEPARTMENT, the Board agrees to provide the sum of money necessary "solely for the

purposes of defraying training expenses and for the purchase and improvement of, or for pledging as security for a period of not more than ten (10) years in the financing of the purchase and improvement of, fire fighting equipment and initial capital construction or improvements," and "to provide fire protection in the unincorporated area" as provided by state law. (H.B. 607, reg. sess. 2989)

AGREED TO BY THE UNDERSIGNED on this the  $\mathcal{A}^{NL}$  day of <u>August</u>. 19 <u>94</u>.

WILLIAM J. STEWART, PRESIDENT LEFLORE COUNTY BOARD OF SUPERVISORS

ATTEST:

FIRE COORDINATOR

639 ORDER RECEIVING RESTITUTION CENTER REPORT FOR THE MONTH OF AUGUST 1994

### Mississippi Department of Corrections

Division of Community Services

Greenwood/Leffore Chitnly Restitution Center
P. O. Box 1346
Greenwood, Mississippi 38930
(601) 453-5134

DATE: AUGUST 26, 1994

TO: Raymond "Tip" tampkin

FROM: LEFLORE CO. RESTITUTION CNETER SOS

RE: Monthly Report

Enclosed is a copy of the monthly report for AUGUST 1994 along with a cumlative report for our first 185 months of operation.

If you need additional information, please advise.

cc: Dallas Brown
Willis Brumfield
Judge Eugene Bogen
Judge Gray Evans
Judge Howard Q. Davis

#### AREA SUPERVISOR'S FORM

#### RESTITUTION CENTERS

AUGUST 26, 1994

۸.	POPU	LATION DATA	•	
	1	Resident population at beginning of month		40
	2.	Number received	11	
	3.	Number completed program	5	
	4.	Number revoked	3	
	5.	Number absconded	2	
rai	6.	Number transferred	0	
	7.	Other exits .	0	
	8.	Resident population at end of month		41
	9.	Average daily resident population	43	- •
	10.	Number of inmate camp support	6	
B.	PINA	HCIAL DATA		
	1.	Number of hours of dommunity service work	311	
	2.	Number of hours of paid employment	8821.1	
	3.	Gross earnings	•	\$ 37031.60
	4.	Taxes and FICA	\$4991.08	
	5.	Other deductions	<b>\$</b> 0	-
	6.	Net earnings		\$32040.52
	7.	Miscellaneous Income	·	<u>\$</u> 0
	8.	Net Income		\$32040.52
	9.	Restitution paid	6091.00	•
	10,	Fines and Court costs	13909.00	
	11.	Family support	\$ 0	
	12.	Holding accounts	3985.52	•
	13.	Personal allowances	\$2875.00	
	14.	Room and board	\$5180.00	
	15.	Total disbursements		. \$32040.52
	16.	Medical bills paid by residents	2,114.88	•

6392 ORDER RECEIVING LETTER OF RESIGNATION FROM DEBBIE WELLS, LEFLORE COUNTY MAPPING DEPARTMENT

Debbie Wells Leflore County Mapping Department

August 31, 1994

Ms. Sara Kenwright Leflore County Tax Assessor/Collector

Subject: Letter of Resignation

Dear Ms. Kenwright,

Please accept this my written Letter of Resignation as advance notice of my intent to terminate my employment in the Mapping Department. With this letter dated August 31, 1994, I give the required ten working days of advance notice. My last day of work will be September 14, 1994.

I appreciate the opportunity to work for you. The Leflore County Mapping Department is a well-organized department, and the work has been a pleasure. I am not leaving this position as a result of any action resulting from my employment with the county. Instead, I am leaving because my former employer of many years has made me an offer which I find that I cannot refuse.

Over the next two weeks, I hope I can assist you in every way to train any personnel and to accomplish as much as possible to leave the Mapping Department up-to-date for the coming year.

Respectfully,

Dbbe wels

Debbie Wells

THE STATE OF THE STATE

571

6393
ORDER RECEIVING COMMUNICATION FROM DEPARTMENT OF ENVIRONMENTAL QUALITY CONFIRMING ISSUANCE OF LEFLORE COUNTY SOLID WASTE LANDFILL OPERATING PERMIT NO. SW042001430



## STATE OF MISSISSIPPI DEPARTMENT OF ENVIRONMENTAL QUALITY JAMES I. PALMER, JR. EXECUTIVE DIRECTOR

August 26, 1994

#### CERTIFIED MAIL NO. P 300 839 124

Dr. William Stewart, President Leflore County Board of Supervisors P. O. Box 1468 Greenwood, MS 38903

Dear Dr. Stewart:

te: Leflore County Solid Waste Landfill Operating Permit No. SW042001430 Section 8 and 9, Township 18 North, Range 1 East Leflore County

On August 23, 1994, the Mississippi Environmental Quality Permit Board approved the issuance of the above referenced permit for the operation of a municipal solid waste landfill. The enclosed permit is issued in accordance with the provisions of the Mississippi Solid Waste Disposal Act of 1974 (Section 17-17-1 et seq., Mississippi Code of 1972) and the Mississippi Air and Water Pollution Control Act (Sections 49-17-1 et seq., Mississippi Code of 1972)

If you desire that a Permit Board hearing be held regarding this permit, you must make written application to the Permit Board within thirty (30) days of the date the Permit Board took action on this matter; otherwise, the terms and conditions of this permit become final.

Please be sure that you and your landfill operator(s) understand all of the conditions of this permit.

Sincerely,

Gradip R. Bhows

Pradip Bhowal Environmental Engineer Nonhazardous Waste Branch

PKB:ah

Enclosure

cc: Conrad Stacks Nancy Moore, NRO

OFFICE OF POLLUTION CONTROL, P. O. BOX 10385, JACKSON, MS 39289-0385, (601) 961-5171

### STATE OF MISSISSIPPI

#### SOLID WASTE MANAGEMENT

#### **PERMIT**

TO OPERATE A SOLID WASTE MANAGEMENT FACILITY IN ACCORDANCE WITH THE REGULATIONS GOVERNING SOLID WASTE MANAGEMENT

#### THIS CERTIFIES THAT

Leflore County Board of Supervisors

has been granted permission to operate a solid waste management facility

#### located at

55.7 acres in Sections 8 and 9, Township 18 North, Range 1 East,

Leflore County under the name of

Leflore County Municipal Solid Waste Landfill

This permit is issued in accordance with the provisions of the Mississippi Code Annotated, and the regulations and guidelines adopted and promulgated thereunder.

MISSISSIPPI ENVIRONMENTAL QUALITY PERMIT BOARD

HEAD, OFFICE OF POLLUTION CONTROL MISSISSIPPI DEPARTMENT OF ENVIRONMENTAL QUALITY

Issued: August 23, 1994

Expires: August 23, 2004

Permit No. <u>SW042001430</u>

(See Conditions Inside)

Page 1 of 9 Permit No. SW042001430

#### CONDITIONS

THE REPORT OF THE PROPERTY OF

#### A. EFFECT OF PERMIT

The permittee shall operate the solid waste management facility in accordance with the Mississippi Nonhazardous Solid Waste Management Regulations and Criteria, applicable federal regulations, and conditions of this permit.

#### B. PERMIT ACTIONS

This permit may be modified, revoked and reissued, or terminated for noncompliance with the terms and conditions of the permit. The filing of a request for a permit modification, revocation and reissuance, or termination or the notification of planned changes or anticipated noncompliance on the part of the permittee does not stay the applicability or enforceability of any permit condition.

#### C. SEVERABILITY

The provisions of the permit are severable, and if any provision of this permit or the application of any provision of this permit to any circumstance, is held invalid, the application of such provision to other circumstances, and the remainder of this permit shall not be affected thereby.

#### D. DUTIES AND REQUIREMENTS

- 1. Duty to Comply. The permittee shall comply with all conditions of this permit. Any permit noncompliance constitutes a violation of the solid waste law and regulations promulgated thereunder and is grounds for enforcement action, permit termination, revocation and reissuance, modification, or for denial of a permit renewal application.
- 2. Duty to Reapply. If the permittee wishes to continue an activity allowed by this permit after the expiration date of this permit, the permittee must submit a complete application for a new permit at least 180 days before this permit expires.
- Duty to Mitigate. The permittee shall take all reasonable steps to minimize or correct any adverse impact on the environment resulting from noncompliance with this permit.

#### Page 2 of 9 Permit No. SW042001430

- 4. Proper Operation and Maintenance. The permittee shall at all times properly operate and maintain all equipment and systems which are installed or used by the permittee to achieve compliance with the conditions of this permit and application as submitted and approved by the Department of Environmental Quality (Department).
- 5. Duty to Provide Information. The permittee shall furnish to the Department, within a reasonable time, any relevant information which the Department may request to determine whether cause exists for modifying, revoking and reissuing, or terminating this permit, or to determine compliance with this permit.
- 6. Inspection and Entry. The permittee shall allow an authorized representative of the Department upon the presentation of credentials and other documents as may be required by law to:
  - a. Enter on the permittee's premises where a regulated activity is located or conducted, or where records must be kept under the conditions of this permit;
  - b. Have access to and copy at reasonable times any records that must be kept under the conditions of this permit;
  - c. Inspect at reasonable times any facilities, equipment, practices, or operations regulated or required under this permit;
  - d. Sample or monitor at reasonable times for the purposes of assuring permit compliance.
- 7. Transfer of Permits. This permit is not transferable to any person except after notice to and approval of the Permit Board. The Permit Board may require modification or revocation and reissuance of the permit to change the name of the permittee and incorporate such other requirements as may be necessary.

#### E. SITE SPECIFIC OPERATING CONDITIONS

 Construction of landfill components shall be conducted by qualified and experienced personnel. The Department shall be notified of an approximate construction schedule at least one week prior to liner and final cover construction activities.

#### Page 3 of 9 Permit No. SW042001430

2. Construction of the landfill shall be in accordance with the following, unless an alternate method is approved by the Department:

Committee of the second second

The first of the second

- a. The insitu subbase shall be inspected for cracks, large stones, other protrusions, and for soil material which would not be suitable buffer material. Unsuitable materials shall be removed and replaced with suitable buffer material. The surface shall be compacted, smooth, uniform, and free of desiccation cracks.
- b. In areas of the landfill on the cell bottom and side wall where the buffer below the liner must be replaced or filled, the replaced/filled buffer must meet permeability of less than or equal to 1 x 10<sup>-6</sup> cm/sec.
- c. Prior to placement of the soil liner, the surface of the prepared subbase shall be scarified for proper bonding with the liner. The liner shall be placed in 6 inch lifts, evenly compacted to the density and moisture content required. Placement of the liner on the side slopes shall be in lifts along the slope, not in horizontal lifts. Between lifts, the surface shall be scarified for proper bonding.
- d. In construction/preparation of the buffer subbase and the soil liner, the surface shall not be allowed to dry out and crack before placement of the next layer. If desiccation cracks do form, the surface shall be rewetted, rehomogenized, and recompacted to the depth of the cracks before placement of the succeeding layer.
- e. Field density, permeability, and moisture content tests shall be conducted in accordance with the approved plan.
- f. Prior to placement of the geomembrane, the soil liner shall be smooth, uniform, and free from protrusions or cracks.
- g. During construction, only rubber wheeled vehicles shall be allowed directly on the geomembrane. Field seams shall be oriented vertically along the side slopes (i.e, top to bottom of side slope).

### Page 4 of 9 Permit No. SW042001430

- 3. Prior to the disposal of any solid waste:
  - a. All borings drilled on the site in preparation of the permit application, which will not be converted to monitoring wells, shall be properly sealed.
  - b. Access restrictive and security measures must be installed and implemented.
  - c. An installation report shall be submitted to the Department for the groundwater monitoring system, to include methodology, well specifications, depths, and surveyed locations.
  - d. The first groundwater monitoring sampling event shall be conducted in accordance with state regulation.
  - e. Construction quality assurance for the first cell or subcell shall be submitted to the Department in accordance with the approved plan and state regulations. The report shall also include field logs, results of testing, surveyed locations, and construction testing methods.
  - f. Documentation that facility personnel have been properly trained to recognize regulated hazardous waste and PCB waste shall be submitted to the Department.
  - g. Documentation of compliance with operator certification requirements in accordance with state regulations shall be submitted to the Department.
  - h. The permittee shall establish and maintain visual screening along all edges of the property where a 500 feet setback distance does not exist between the disposal area and the property line. Such screen shall be sufficient to restrict the view of the facility from the property line.
- 4. The disposal of solid waste shall be restricted to the approved permitted area, cells 1 and 2, consisting of approximately 55.7 acres, and shall be within approved elevations.
- Construction, operation, closure, and post-closure activities of the facility shall be conducted in accordance with the approved plans, as submitted to the Department.

#### Page 5 of 9 Permit No. SW042001430

11 11 11 12

 Security must be maintained at the facility site to prohibit unauthorized access and disposal. Access to the site shall be secured or locked when the site is closed and when no attendant is on site.

Beech Beech

- 7. The service area of the facility shall be consistent with the service area listed in the approved Leflore County Solid Waste Management Plan. Solid waste generated by areas not within the approved service area shall be prohibited from disposal, unless specifically approved by the Commission on Environmental Quality.
- 8. Asbestos containing material shall not be accepted for disposal, unless an operating plan and demonstration of compliance with EPA NESHAP regulations 40 CFR 61.153 and 61.154 (reporting and standards for active waste disposal sites) is submitted to and approved by the Department.
- 9. Infectious medical wastes, as defined by the Mississippi Department of Health, generated by established medical facilities, shall be prohibited from disposal unless such wastes have been satisfactorily rendered non-infectious and placed in special bags or other appropriate packages.
- 10. Vehicles entering the facility shall be operated and maintained to prevent loss of liquids or solid waste material. Vehicles failing to meet this requirement, after one warning to the owner or driver, shall be refused acceptance at the site.
- 11. Burning or smoldering wastes accepted at the site shall be extinguished in an area separate from the active disposal area and shall not be unloaded into the active area until all smoldering debris has been adequately extinguished. Such wastes, however, shall not be left uncovered at the close of operations for that day.
- 12. Should an accidental fire occur, the operator shall immediately take action to extinguish the fire and shall notify the Department as soon as possible.
- 13. All solid waste shall be covered each day before the close of operations, or more frequently, if necessary, to control disease vectors, fires, odors, blowing litter, and scavenging. Cover shall consist of at least six inches of earthen material or an alternate approved method of cover. An alternate method of cover may be used if a specific description and plan of operation is submitted to the Department, and written approval is obtained.

### Page 6 of 9 Permit No. SW042001430

- 14. Litter and scattered debris on the landfill area and along the property access roads shall be collected at the end of every operating day and returned to the active disposal area.
- 15. Small portions of earthen cover shall be removed from low areas of each lift in order to facilitate downward movement of leachate to the collection system. The amount of soil removed shall be minimized as much as possible.
- 16. Filled areas of the landfill, which will not receive waste within 30 days shall receive an intermediate cover of twelve inches of earthen cover. An alternate cover system may be approved by the Department.
- 17. Upon completion of each subcell, final cover shall be placed, in accordance with state regulations and the approved plan. Notice of intent and closure certification shall be accomplished for each subcell, in accordance with state regulations.
- 18. Closure activities of each subcell shall begin no later than 30 days after the date on which the subcell receives the known final receipt of wastes or, if the subcell has remaining capacity and there is a reasonable likelihood that the subcell will receive additional waste, no later than one year after the most recent receipt of waste. Extensions beyond the one year may be granted by the Department in accordance with state regulations.
- 19. Closure activities of each subcell must be completed within 180 days following the beginning of closure. Extensions may be granted by the Department in accordance with state regulations.
- 20. The condition of daily, intermediate, and final earthen cover shall be routinely inspected by landfill personnel during the operation of the facility. Erosion, cracks, ponding, leachate outbreaks, and similar problems shall be promptly repaired.
- 21. Solid waste shall not be placed on top of or within 50 feet of the stormwater plastic cover.
- 22. The permittee shall include in each annual report a signed statement from the landfill site manager certifying that the stormwater plastic cover was properly removed from appropriate areas during the report year.

### Page 7 of 9 Permit No. SW042001430

The Holde

23. The landfill shall be constructed, operated, and maintained with berms, ditches, or other means such that uncontaminated surface water is directed around and away from the landfill area. Likewise, each cell shall be constructed and maintained to direct uncontaminated surface water around and away from the active disposal area. Uncontaminated surface water shall be diverted to an onsite sedimentation pond.

A STATE OF S

- 24. The sedimentation pond shall be constructed and maintained to collect and control at least the water volume resulting from a 24 hour, 25 year event storm. Periodic dredging shall be conducted to maintain proper elevations.
- 25. Surface water contaminated by contact with solid waste and surface leachate flowing from filled areas of the landfill shall be collected and disposed as leachate. Surface leachate and contaminated surface water shall not flow offsite of the landfill property.
- 26. Leachate collection systems shall be cleaned, maintained, and pumped as necessary to properly manage leachate collection. The depth of leachate over the liner shall not exceed 30 cm. Measurements of leachate head shall be made daily. Records shall be kept of daily measurements, quantities pumped, cleaning, maintenance, any analysis and method of disposal.
- 27. Leachate shall not be recirculated back into the landfill or solidified and placed in the landfill, unless a plan of operation is submitted to and approved by the Department.
- 28. Groundwater monitoring shall be conducted at the facility in accordance with state regulations. Monitoring shall be conducted semiannually, unless otherwise directed by the Department, according to the following schedule:

### Monitoring period Report Due

January - June July - December

August 31 March 1 (of the following year)

Samples may be taken at any time during the monitoring period; however, all sampling events shall be at least four months apart. The following reports and records shall be retained in the operating record, and a copy shall be submitted to the Department according to the schedule above:

### Page 8 of 9 Permit No. SW042001430

- The dates, exact location, and time of sampling;
- b. The individual who performed the sampling;
- c. Results of groundwater level measurements and a map indicating direction of flow;
- d. The date(s) laboratory analyses were performed;
- e. The individual(s) who performed the analyses;
- f. The analytical techniques or methods used;
- g. The results of such analyses, provided by the laboratory;
- h. The results of such analyses, prepared on a form provided or approved by the Department;
- i. The statistical comparison of analyses;
- j. A determination of statistically significant increase; and
- k. Chain of custody forms.
- 29. Groundwater assessment monitoring and corrective action, if necessary, shall be conducted at the facility, in accordance with state regulations.
- 30. Methane monitoring, and corrective action, if necessary, shall be conducted at the facility in accordance with state regulations and the approved operating plan. Unless otherwise approved by the Department, all wells should be screened at depths of 3 to 5 feet below the existing ground surface. The first monitoring event shall be conducted no later than three months after the first acceptance of waste. Monitoring shall be conducted quarterly unless otherwise directed by the Department, according to the following schedule:

### Monitoring Period

### Report Due

January - March April - June July - September August 31 August 31 March 1 (c

March 1 (of the following year)
March 1 (of the following year)

October - December

## Carlo Same Page 9 of 9 Permit No. SW042001430

**海游大岛牌**。

Measurements may be taken at any time during the monitoring period; however, all monitoring events shall be at least 45 days (1½ months) apart. The following reports and records shall be retained in the operating record, and a copy shall be submitted to the Department according to the schedule above:

- dates, exact location, measurements:
- b. The individual(s) who performed the measurements; and
- The results of methane level measurements, for all monitoring wells and for facility structures. Results shall be submitted on a form provided or approved by the Department. c.
- Financial assurance, as required by state law and regulations, shall be established and maintained for closure and post-closure costs.
- Operation of the facility shall be conducted in accordance with all applicable requirements of the U.S. Army Corps of Engineers.
- No private contractor shall operate the facility unless a disclosure statement for the contractor has been submitted to and approved by the Department.
- Property line setback distances as indicated in the permit application and as approved by the Permit Board shall be maintained.
- Any changes to the approved closure or post-closure plan must be submitted to the Department for approval before being implemented.
- 36. Upon completion of disposal and final cover activities within cells 1 and 2, a surveyed landfill drawing shall be submitted to the Department showing final contours and the boundaries of waste disposal.

ORDER RECEIVING NOTICE OF INTENTION OF THE LEFLORE BOARD OF SUPERVISORS TO RECEIVE BIDS FOR THE PURCHASE OR LEASE/PURCHASE OF ONE OR MORE COMPRESSED AIR FOAM SYSTEMS FOR THE LEFLORE COUNTY VOLUNTEER FIRE DEPARTMENT

NOTICE OF INTENTION OF THE LEFLORE COUNTY BOARD OF SUPERVISORS TO RECEIVE BIDS

The Leflore County Board of Supervisors, Greenwood, Mississippi, requests your firm bid for the purchase or lease purchase of one (1) or more Compressed Air Foam Systems for the Leflore County Volunteer Fire Department.

Bids will be received until 4:00 P.M., Monday, October 3, 1994 and opened immediately thereafter.

Specifications can be obtained from the Purchasing Department located in the Leflore County Courthouse, P.O. 8165, Greenwood, Mississippi 38935-8165 or by calling (601) 453-1549.

Sealed bids should be plainly marked "BID". Bids should be filed with the Chancery Clerk's office in the Leflore County Courthouse, P.O. Box 1468, Greenwood, Mississipi 38935-1468.

Each bidder proposing a lease purchase of said Compressed Air Foam System shall state the purchase price in cash separately and the funding for said lease purchase for a term of sixty (60) months.

The Board of Supervisors may seek written competitive bids for the funding of the lease purchase from third parties other than the vendor after the bids are opened. Any such lease purchase agreement or funding contract shall include a cancellation clause based on the unavailability of funds, as required by 31-7-13(e) of the Mississippi Code.

Given by the order of the Leflore County Board of Supervisors on the 6th day of September, 1994.

(SEAL)

Becky M. Kwong, Purchasing Agent Leflore County, Greenwood, MS September 13 & 20, 1994

ORDER RECEIVING NOTICE OF INTENTION OF THE LEFLORE COUNTY BOARD OF SUPERVISORS TO RECEIVE BIDS FOR THE PURCHASE OF ONE OR MORE USED PORTABLE HEART DEFIBRILLATOR/MONITORS TO BE USED BY AMSTAT E.M.S.

NOTICE OF INTENTION OF THE LEFLORE COUNTY BOARD OF SUPERVISORS TO RECEIVE BIDS

A STATE OF THE STA

The Leflore County Board of Supervisors, Greenwood, Mississippi, requests your firm bid for the purchase of one (1) or more used portable heart defibrillator/monitors to be used by AMSTAT E.M.S.\*

Bids will be received until 4:00 P.M., Monday, October 3, 1994 and opened immediately thereafter.

Specifications can be obtained from the Purchasing Department located in the Leflore County Courthouse, P.O. Box 8165, Greenwood, Mississippi 38935-8165 or by calling 453-1549.

Sealed bids should be plainly marked "BID". Bids should be filed with the Chancery Clerk's office in the Leflore County Courthouse, P.O. Box 1468, Greenwood, Mississippi 38935-1468. Bids should be filed

The Board of Supervisors reserve the right to reject any and all bids.

Given by order of the Leflore County Board of Supervisors on this the 6th day of September, 1994.

(SEAL)

BECKY M. KWONG, PURCHASING AGENT LEFLORE COUNTY, GREENWOOD, MS September 13 & 20, 1994

6396 ORDER RECEIVING PROOF OF PUBLICATION OF LEFLORE COUNTY DELINQUENT TAX SALE

	<u> </u>				STATE OF MISSISSIPPI. CITY OF GREENWOOD, LEFLORE COUNTY  Before me, Pam Downing, a Notary Public,
Public Notice	I, the undersigned Tax Collector of Leffore County, Mississippi, in compliance with Section 27-41-55, 25-7-21 and 27-41-59 of the Mississippi Code of 1972 as amended, will begal horing on Monday the 29th day of August, 1994, within legal horins, and confirming them day to as long as necessary at the south door of the Leffore County Country Country and set in the City of Cheenwood, Mississippio, finit for sale at public outry, and set in the Mighest bidder for cash, all of the following described lands in Leffore County on which the 1993 taxes have not been peld, or so much as due thereon	PARCL 1D/MMER NAME 10 GAL DECKIPTION 10/14 ANT 144.	100' X 180' 30' FT OFF SULFF BOAL LOT & RLOCK 3 PEERLES ADDITION 20' A 30' REERLES ADDITION	DATION ALERT & DELOCES FART 1 TAIN LAKES EAST SLID 182.74  DATION ALERT & DELOCES FART 1 TAIN LAKES EAST SLID 182.74	of said County, personally appeared BAH Lenderson Clerk of the Greenwood Commonwealth, a newspaper published in Leflore County, who, on oath, stated that the notice attached hereto was  published in said newspaper for

585

Continued from page 10	212 VALLEY DRIVE		08309040101400 BANKS HENRY E ET UK	LOT 14 PROMING SUBDIVISION PHASE 1 76.27'M131-36'MIRREG
08510020400400 ZAMORA DANILO ET UN	LOT 4 BLOCK 10 BOULEVARD ADD 100 X 200 115 EAST CLEVELAND	112.15	10014010701000 BANKS HERMAN & LESSEE	LOTE 6: 6: 7 & 9 LESS 78 FT 1 6 IN OFF SOUTH END LOTS 7 & 8 8LOCK 22 AUSTIN & MRIGHT
10114011200700 ABBEY JOHN TYLER ET UN	TOT IS BLOCK IS MITTING	144.79	10014010200000 BARCUS ELVIRA (LESSEE)	ADDITION  LOT 4 & M 1/2 LOTS 3 & E 1/2 LOT 5 BLOCK 1 AUSTIN & MRIGHT ADDITION
LEGZPO40100POO ABERNATHY JEANNIE A	LOTS 4 & 5 BLOCK 6 SHIFTON	07.04		100. K 120.
- 04731031200600 - ABRON OTIS ET AL	LOT 11 BLOCK 11 LANE ADDITION SO X 150	256.47	09620040301600 BARLOW JOSEPHINE	100' OFF EAST END LOT 2 BLOCK 27 HALEY ADDITION 105 LAKESHORE
10432010200800 ADD150M JAMES JR ET UX	LOT PRISING SUM ADDITION NO S 108 CHAMPAGNE STREET	217.49	10114022300900 BARNES JAMES C JR ET UK	N 1/Z LOT 7 BLOCK 78 MADISON JONES ADDITION POZ BROAD
ALDRIDGE SHEDIAN	LOTS 2 & 3 LESS 40 FT EAN N 42 FT NES DESC IN DU 149 PAGE 292 SLOCK 7 LESS PART DESC IN DO 208	30.00	10114012901100 BARNETT ALBERTA F	LOT ZO BLOCK I EASTLANN ADDIT:
	PAGE 490 PEEBLES ADDITION 316 ASM STREET DOES NOT INCLUDE LOT #2		10010013300500 BARR CHARLIE	LOT T BLOCK 28 HC SHAME ADDITION 213 MEST TAFT 25' M 100'
10015040500500 ALLEN BARBARA	LOTS 9 & 10 BLOCK 8 MHITTINGTON ADDITION	54,64	10016030801300 BARR CHARLIE	LOT 20 THIN GATES SUBDIVISION
09510049700500 ANDS JACK EARL (TRUSTEE	50' OFF THE MEST PART LOT 7 BLOCK 24 DESC AS TRACT NO 2 IN DB228 PG 679 DOUGLAR ADDITION 12' N 50' N TRIKES	11.89	08411020802600 BARRENTINE JAMES & CT UN	1931 BRADFORD  OP-22-67 OIST OF LOT 10 BLOCK C RIDGECREST ADD
08510043707600	B11 GEORGE PART OF LOTS 7 & 10 BLOCK 24	140.65	00124000000000 BASSIE CARROL ET UN	TRACT OF LAND IN DB 195 PG 544 824 TZO RIE
AMOS JACK EARL STRUSTEE	TO S BROCK 4 MITTINES	503.43	09619020201110 BEAL KENNETH C ET UN	A STRIP OF LAND BEING ALL THE PROPERTY LYING EAST OF THE BEI 2 ACRE TRACT AND MEST OF THE
ANSLEY JAMES E	SO'KISO'		•	GREER PROPERTY BEING A PART OF LOT 3 GREER COLLEGE SUBDIVISION SIP VIP RIM
10114010400300 AMSLEY JAMES E	ECT   BLOCK 4 WILLIAMS ADDITION	82.33	09620031001600 BEAL KENNETH C JR	LOT 39 BLOCK 14 HALEY MEST ENG ADDITION
E0015010900400 ARNOLD JAMES R	H 1/2 LOT P BLOCK ZE HENRY ADD	68.69	OP619020201200 BEAL KENNETH ET LIN	46 ACRES IN 819 T19 RIM
10018040700300 ASSOLD JAMES R	TOL 4 BTOCK SO MMILLINGLOW	94.92	OPGZOGZIGODSOG BEAL KERNETH EY LOL	N1/2 LOTS 15 16 & 17 BLOCK 1 GREER ADDITION 107 GREER
Tree -	323 MCGEE 25' X 100'		OPSZOCZ1000600 BEAL KENNETH ET LDI	LOTE 13 AND 14 ELOCK 1 GREEK ADDITION 300 GANGAGE
10114022301100 ARNOLD JAMES R	LOT 8 DESCRIBED IN OBED DOCK 188 PAGE 398 BLOCK 75 MADISON JONES ADDITION 900 BEDAD 701 703 708 & 707 AVE MORTH	442.72	OP620031001700 BEAL KENNETH JR ET LOC	197 42 BLOCK 14 HALEY MEST ENG ADDITION 40' N 120'S
10015012500800 ARNOLD JAMES R ET UN	33 FT OFF SOUTH END LOT 11 & 12 BLOCK 15 NESMANK ADDITION	110.43	1333600001014 BECKNORTH LEE VON ET UIX	A 0.91 ACRE TRACT OF LAND LYII IN PART OF FORMER R B SCHLATE SCHOOL PROPERTY IN THE UE 1/4 S36 718 826 (109" R 122")
10018012800900 ARNOLD JAMES R ET LIX	FUD BLOCK 12 HE CHANE ADDITION	101.29	OPAZZOCZO401000 BELL LELIA M	A PARCEL OF LAND DESC IN DB 179 P 479 B C SEITZLERS MAP 101 AL THOMAS
10015012600000 ARNOLD JAMES R ET LDI	COTS 11 & 12 BLOCK 19 MCSHAME ADDITION	72.39	1011402300100 BERRY JOHNIE MAE	THAT PART LOT & MORTH OF STA- HIGHMAY BLOCK TZ RADISON JOHE ADD
10114022000000	50' X 100' 909:811:813 & 817 AVE E 50FT OFF EAST END LOT 2 BLOCK 49	97.01	10124040100500 BOND BARRY	TO AVE M LOT 41 LAKEVIEW ADDITION NO 3 319 QUALL TRAIL 115 H 241 + N IRRED
ARMOLD JAMES R ET LIN	MADISON JONES ADDITION 50' X 50' TO4 & TO6 ST. CHARLES		00510022700200 BOND BARRY KE1TM : :.	LOT B BLOCK 6 HOMELL HIGHLAND ADDITION (NO X 149" X IRREG) 302 MEST PRESIDENT
ASHMORTH JIMMY O ET LIX	LOT 4 BLOCK 4 PITCHFORD-HARRIS ADDITION (48' K 200') 309 TENTH STREET	174.30	08509042500600 BOND JAME T	65' GFF EAST END LOTS 5 & 6 DESC IN DEED BOOK 183 PAGE 90: BLOCK & KINEROUGH ADDITION
09619040890400 ASKEN BORTS	LOT 3 BLOCK 2 KIMBROUGH MEST END ADDITION 207 MITCHELL 50' X 125'	33.90	• •	808 MEST, MASHINETON
096190Z0100BLO ASKEM HILDRED AMM	PART OF LOT 7 LESS PART DESC IN DB193 POSPS & DB245 PG107 OF THE LOT 2 SUBD GREEK COLLEGE SUBD S19 719 RIM 22 N G7 N 18926	66.76	BOOME MILLIAM	AN 0.85 ACRE TRACT OF LARD LOCATED MEST OF THE LEVEE IN M 1/2 OF THE NE 1/4 S30 TZO RZE Z04' K 387' X IRRES
09619010401800 ASEOC FINANCIAL ERRYICES	LOT 3 PARK SUBD NO 1 91' X 104' X IRRES 406 BIRCH STREET	368.63	08401010600110 BONIE MARK L ET LIK	A LOY SO: X 115' SITUATED IN I 1 DESC IN DS 254 PG 129 FREDERICK SUBDIVISION 50' X 116'
09318000000110 AUCO INVESTMENT INC	ALL OF THE M 1/2 LYING MORTH OF THE MEM QUIVER RIVER CHANGEL 818 TIP R2M	907.03	00009010804800 BONLIN JANES E ET LDL	LOT 37 MALLACE E JOHNSON SUED
BOOLGOI 1 100200 AUSTIN PAY E ET UX LESSE	LOTS 11 & 12 BLOCK 24 AUSTIN & MRIGHT ADDITION POZ YAZOO AVE.	405.28	• 10114041302B00	513 TAYLOR DRIVE
LOGISCILLOGAGO AUSTIM FAY E ET UK LESSE	LOTS 1 & 2 BLOCK 24 AUSTIN & MRIGHT ADDITION POLLEPLORE	160.46	90VD NILLIAM 0650P011P01200	M 1/2 LO 8 BLOCK 1 MEST ADAMS
07610000000220 AUSTEN LEEPING	A 5.0 ACRE PARCEL OF LAND BEING PART OF TRACTS I & 11 DEBC IN DB 279 PG 273 LESS 4.19 ACRES	11.39	BOYKIN GLENDA 9 08510043101400	ADDITION
The state of the s	DB 277 PG 273 LESS 4.17 ACRES		BRADY ETHEL LEE	LOT 10 LESS 9 PT OFF MEST SEE

	<u> </u>					
5	عا8					
		09618000100100 AUSTIN LEE		066.86	09617000002000 BRASEL JONNY R & SUSIE	313 YOUNG CONTROL IN LOT 6 BARNES PLANTATION AS DESC IN DB 230 PG 547 S17 T19 RIM
	1	09618000100200 AUSTIN LEE 09618000100300	LOT 2 AUSTIN SUBDIVISION PART 1 75' X 100'	57.66		134" X 354" S 1/2 LDT M RI (ICK M2 MADI COM
2	7	AUSTIN LEE	LOT 3 AUSTIN SUBDIVISION PART 1	57.66	BRAZIL MILLIAM H	SIS AVE 1
		AUSTIN LEE 09618000100500	LOT 4 AUSTIN SUBDIVISION PART 1 76' X 100' LOT 5 AUSTIN SUBDIVISION PART 1	57.66	09619020200900 BROOKS JOHN ET UK	2 PARCELS OF LAND 50' K 75' DESC IN DB 217 PB 656 AND 658 819 T19 RIM: /
İ		AUSTIN LEE 09419000100600	75' X 100'	57.44	10114021200600 BROWN ALBERTA MEST	80 FT OFF MEST END LOT 10 DESC
		MESTIN LEE	15. X 125.	57.66	_	IN DEED BOOK 94 PAGE 271 BLOCK 60 MADISON JONES ADDITION 509 AVE L
	1	AUSTIN LEE 09619000101100 AUSTIN LEE	75' X 125' LOT 11 AUSTIN SUBDIVISION PART 1	B7.66	09620031200800 BROWN ELLENER ET AL	LOT 11 BLOCK & HALEY HEST END
	1	09618000101200 AUSTIN LEE	76' K 125'	67.66	10114021200400 BROWN ESTELLA	SO' OFF NEST END LOT 6 BLOCK 60 MADISON JOHES ADDITION 505 AVE L T
		07618900101300 AUSTIN LEE	75' X 125' LOT 13 AUSTIN SUBDIVISION PART 1 76' X 125'	57.66	08411032100500	THAT PART OF LOTE BY & NA HERP
		07618000101400 AUSTIN LEE	LOT 14 AUSTIN SUBDIVISION PART 1 75' X 125'	57.66	BROISE ROY L ST LIX	DESC IN DB 122 PG 67 BLOCK 19 MADISON JOHNS ABDITION
		09618030100310 AUSTIN LEE	A TRIANGULAR SHAPED TRACT OF LAND IN THE SE CORNER OF THE	4.82	10015020500600 BROWN ROY L ST UK	50' OFF MEST SIDE LOT & DOTO AN
	•	And the second	SW 174 BEING A PART OF TRACT 11 AS DESC DB 279 PG 273 S18 T19 RIM (60'S X 80'B X [RR8)	` . •.	The state of the s	DB 136 PG 234 BLOCK B!
		AUSTIN LEE 09619010200110	A TRACT OF LAND IN THE NM CORNER OF THE NE 1/4 LESS PART PLATTED IN AUSTIN SUBO PART 1 B19 TIP RIM	14.90	08308040000400 BUCHANAN LOU ENNA	A LOT 100 FT X 150 FT IN 51/2 OF MI/2 OF THE SE 1/4 DESC IN DEED BOOK 154 PAGE TO ABEING LOT 4 OF THE PROPOSED BROWNING SUBD 68
		09419020100110 AUSTIN LEE	A TRACT OF LAND IN THE NE CONSER OF THE NM 1/4 BEING PART OF TRACT II DESC DE 279 PG 273 SIP TIP RIM 370'S N 225'S N IRREA	10.27	08509011604000 BURDEN ROSAL M	SO TIP RZE CT.  LOT 28 LESS TO: OFF NORTH END THEREOF GREENBOOD HOMES ADDITION 354 MEST ADMS.
	:	09620030900200 BAILEY FLOYD	LOTS 4 & 5 SLOCK 15 HALEY MEST END AUDITION 206 MORRIS	91.23	10114021001300 BURFORD RANSON ALLAN ETAL	LOT 1 LESS PART SOLD SERIO DESC IN DEED BOOK 94 PAGE 343 SLOCK 9 MC SHAME ADDITION
\		09620030401000 BAILEY FLOYD ET UK	FEST END ADDITION FOR X 110.	532.63	10015011801700	20'8 X 149' \$
		09619020100700	202 DOUGLAST 110 & 112 MCKINELLY	: · · .	BURIO-EAD RICKY	LOTS 19 & 20 SLOCK 4 MC SHANE ADDITION 614 ROOSEVELTE: 25' X 75'
		BAILEY FLOYD T ET UN	2 GREEN'S COLLEGE SURD LESS D. 19	145.67	10114041001300 BURGHEAD RICKY	IN EDIT 2 BLOCK 10 MAGNER SOUTHEAST ADDITION BE SOUTHEAST BOOK N 100' BE'
1	;	BAILEY JAMES K ESTATE	67, X 120,	142.31	IO114041001400 BURKHEAD RICKY	LOT 1 BLOCK 10 MAGNER SOUTHEAST ADDITION 50' K 100' 50'
	,	09420041800400 BAILEY JAMES K ESTATE	S 1/Z LOTS 89 & 99 BLOCK 8 TOWN 7 OF ITTA SEMA 405 CLEVELAND 69' X 100'		10528000000700 BURSE ROBERT	A LOT CONTAINING 5 1 ACRES IN N 1/2 OF N 1/2 829 TIP RIE
	·	10015011900100 BAIN MILLIAM C ET UX	LOT I LESS 25' OFF MEST SIDE I PLOCK 5 MC SHANE ADDITION 301 MEST MCLAURIN	02.21	10016041001900 BUTLER CARL T (LESSES)	LOT 69 TERRACE GARDENS ADDITION 76' N 125' 11 909 ROSE
		10015011900200	28' K 100'		09419040200900 BYRD HARY L 08610043200800	LOT 3 MESTGATE SUBDIVISION 122 KENNEDY DRIVE
	19. 15.	BAIN HILLIAM C ET UK	NC SHANE ADDITION 303 NEST NCLAURIN 25' X 100'		BYRD MADE ET UN	LOT 6 8 5 PT OFF MEST SIDE LOT 4 BLOCK & JOHNSON SURVEY ADD 304 & 306 YOUNS
		09401010701200 BAKER EDMARD ET UN	THE EASTERN PORTION OF LOTS 11 71 AND 12 FREDERICK SUBDIVISION		10114041000300 C J C INVESTMENTS L P	LOT 12 SLOCK 10 MASNER SOUTHEAST ADDITION 50' N 100'
		08412040100500 BAKER EMMA	80, X 130, 3:02 MCKENNEDA BEIAE		10114041000400 C J C INVESTMENTS L P	LOT 11 BLOCK 10 HAGNER SOUTHEAST
		11404000000900 BAKER JOHN NAVNE	1 ACRE IN THE NE CORNER OF THE TRISSELL PLACE & SOUTH OF OLD 82 HIGHMAY IN THE H 1/2 OF THE SM 1/4 DESC IN DB 184 PG 87 S4 T18 R2M	75.14	10114041000500 C J C INVESTMENTS L P	LOT 10 BLOCK 10 MAGNER SOUTHEAST ADDITION 50' X 100'
	•	SECTION A RELEGIES OF THE SECTION AS	A PARCEL OF LAND SITUATED IN 99	51.49	10114041000600 F J C INVESTMENTE L P	LOT 8 SLOCK 10 MAGNER SOUTHEAST ADDITION STOP X 100 STOP STOP STOP STORY
	•	11035000000900 BAKER JOHN MAYNE ET LOS	PARCEL OF LAND IN THE LAW DEEP IN	22.64	J C INVESTMENTS L P	20. X 100.
11			DE 74 PS 390 LEES PART DESC DE 207 PG 338 MEING A 209' X 419' LUT 338 T19 RZM CLESS ROAD!		C J C INVESTMENTS L P	LOT T BLOCK 10 MAGNER SOUTHEAST ADDITION 50' X 100'
		10114021200300 BAKER ROBERT ET AL	SO FT OFF MEST END LOT 3 BLOCK 60 MADISON JONES ADDITION		O J C INVESTMENTS L P	LOT & BLOCK 10 MAGNER SOUTHEAST ADDITION 50' X 190'
		OP619040900500 BALDHIN LYNDON	LOT 3 BLOCK 1 KINBROUGH MEST END 13 ADDITION 111 HITCHELL 60' N 125'		0114041001000 : J C INVESTMENTS L P	LOT 5 BLOCK 10 MAGNER SOLTHEAST ADDITION 50' X 100'
		00108000000000 BALL MARGAREY			0114041001100 : J C INVESTMENTS L P	LOT 4 BLOCK 10 MAGNER SOUTHEAST ADDITION 8

the action of the property of the control of the co

THE THE

W 1975 1. 35





587

## Commonwealth, Greenwood, Miss., Friday, August 19, 1994—Page 13

LOT 14 BROWNING SUBDIVISION PMASE 1 75.27'N131-36'NIRREG	308.01	C J C INVESTMENTS L P	ADDITION	<del></del>
LOTS 6: 4: 7 & B LESS TO PT & 6 IN OFF SOUTH END LOTS 7 & 8 BLOCK 22 AUSTIN & WRIGHT	233.16	10114041001500 C J C INVESTMENTS L P	LOT 28 BLOCK 10 MAGNER SOUTHEAST ADDITION 50' X 100'	36.33
ADDITION  LOT 4 & M 1/Z LOTS 3 & E 1/2 LOT 5 BLOCK 1 AUSTIN & MRIGHT	162.43	10114041001600 C J C 1MVESTMENTS L P	LGT 27 BLOCK 10 MAGMER SOUTHEAST ADDITION 50' X 100'	30.33
100, X 120, 502 SIEGNS VDD111CM		10114041001700 . C J C INVESTMENTS L P	LOT 26 BLOCK 10 MAGNER SOUTHEAST ADDITION 50' X 100'	20.33
100' OFF EAST END LOT 3 BLOCK 27 MALEY ADDITION 105 (ANGENORS	447.65	10114041001800 C J C INVESTMENTS L P	LOT 25 BLOCK 10 MAGNER SOUTHEAST ADDITION 50' X 100'	30.33
N 1/2 LOT T BLOCK TS MADISON JONES ADDITION 902 BROAD	71.48	10114041001900 C J C INVESTMENTS L.P	LOT 24 BLOCK 10 NAGMER SOUTHEAST ADDITION	30.33
LOT 28 BLOCK & EASTLANN ADDITION	29.90	10114041002000	50' X 100' LOT 23 BLOCK 10 MAGNER SOUTHEAST	30.33
ADDITION	72.81	C J C INVESTMENTS L P	20. X 100. VDD1410M	_
213 MEST TAPY 25' X 100'		10114041002100 C J C INVESTMENTS L P	LOT 22 BLOCK 10 HAGNER SOUTHEAST ADDITION 50' X 100'	90,33
THIN GATES SUBDIVISION 1931 BRADFORD	466.56	C J C INVESTMENTS L P	LOT 21 BLOCK 10 MAGNER SOUTHEAST ADDITION 50' X 100'	30.33
OP-22-67 0157 0501 LOT 10 BLOCK C RIDBECREST ADD	5.68	10114041002300 C J C INVESTMENTS L P	LOT 20 BLOCK 10 MASHER SOUTHEAST ADDITION	30.33
TRACT OF LAND IN DB 195 PG 066 526 TZD RIE A STRIP OF LAND BEING ALL THE	707.69	10114041002400 C J C INVESTMENTS L P	CO' X 100' LOT 19 BLOCK 10 MARNER SOUTHEAST ADDITION	30.33
PROPERTY LYING EAST OF THE BEAL 3 ACRE TRACT AND MEST OF THE GREER PROPERTY BEING A PART OF LOT 3 GREER COLLEGE SUBDIVISION 319 TIP RIN		10114041002500 C J C INVESTMENTE L P	50' K 100' LOT 18 BLOCK 10 MAGNER SOUTHEAST ADDITION 50' K 100'	30.33
LOT 39 BLOCK 14 MALEY MEST END ADDITION	612.50	10114041002600 C J C INVESTMENTS L P	LOT 17 BLOCK 10 MAGNER SOUTHEAST ADDITION 50' X 100'	30.33
44 ACRES IN SIP TIP RIM	77.22	10114041002700 C J C INVESTMENTS L P	LOT 16 BLOCK 10 MAGNER SOUTHEAST ADDITION	30.33
N1/2 LOTE 16 16 & 17 BLOCK 1 GREEN ADDITION 107 GREEN	276.75	10114041100200 C J 2 INVESTMENTS L P	50' X 100'  LOT 13 BLOCK 12 MAGNER SOUTHEAST ADDITION	20.33
LOTS 13 AND 14 BLOCK 1 GREER ADDITION 300 GAMMAGE	380.77	10114041100300	COT 12 BLOCK 12 MAGNER SOUTHEAST	30.23
19T 42 BLOCK 14 HALEY MEST END ADDITION 40' X 120'S	140.92	C J C INVESTMENTS L P	ADDITION 50' X 100' LOT 11 BLOCK 12 MAGNER SOUTHEAST	
A 0.31 ACRE TRACT OF LAND LYING : 11 PART OF FORMER R 8 SCHLATER SCHOOL PROPERTY IN THE UE 1/4		C J C INVESTMENTS L P	ADDITION 50' X 100' LOT 10 BLOCK 12 MAGNER EQUINEART	30.33
\$36 718 R2H (109' X 128')	104.07	C J C INVESTMENTS L P	ADDITION 50' X 100'	30.33
101 AL THOMAS	161	C J C INVESTMENTS L P	LOT 9 BLOCK 12 MAGNER SOUTHEAST ADDITION 50' X 100'	30.33
THAT PART LOT 6 NORTH OF STATE : HIGHAY BLOCK 72 HADISON JONES AND SERVICE OF THE PARTY OF AVE B	64.77	10114041100700 C J C INVESTMENTS L P	LOT 6 BLOCK 12 MAGNER SOUTHEAST ADDITION BO' N 100	30.33
LOT 61 LAKEVIEW ADDITION NO 3 319 QUAIL TRAIL 115' X 241' X IRREQ	469.65	10114041100800 C J C INVESTMENTS L P	LOT 7 BLOCK 12 MAGNER SOUTHEAST ADDITION BO' X 100'	30.33
LOT 9 BLOCK 6 HOMELL HIGHLAND ADDITION (50' X 149' X IRREG) 302 MEST PRESIDENT	82.24	10114041100900 C J C INVESTMENTS L P	LOT 4 BLOCK 12 MAGNER SOUTHEAST ADDITION 50' X 100'	30.39
85' OFF EAST END LOTE 5 & 6 DESC IN DEED BOOK 183 PAGE 308 BLOCK I KINSROUGH ADDITION	359.10	10114041101000 C J C INVESTMENTS L P	LOT 5 BLOCK 12 MAGNER SOUTHEAST ADDITION 50' K 100'	30.33
85' X 187' 808 MEST, MASHINGTON AN O.88 ACRE TRACT OF LAND	151.15	10114041101100 C J C INVESTMENTS L P	LOT 4 BLOCK 12 MAGNER SOUTHEAST ADDITION	30.33
LOCATED HEST OF THE LEVEE IN THE H 1/2 OF THE NE 1/4	101.10	10114041101200 C J C INVESTMENTS L P	50' X 100' LOT 3 BLOCK 12 MAGNER SOUTHEAST ADDITION	30.33
A LOT BO! X 115' SITUATED IN LOT I DESC IN DB 204 PG 128	172.30	08509041803200 CARL FRED E JR ET UX	FO. X 100.  FO. X 110.  FO. X 110.  FO. X 110.  FO. X 100.	505,27
LOT 37 MALLACE E JOHNSON SUBD NO 1 1/2 64' X 130 513 TAYLOR DRIVE	196.14	08510021300600 CAROTHERS DR JOHN ANDREM	MEST 1/3 OF LOT 3 & ALEO A 12 FT STRIP OFF NORTH END OF EAST 2/3 LOT 3 & 33 1/2 FT OFF GAST SIDE LOT 4 BLOCK 22 BOLLEVARD ADD 47 X 1889 X 1888	464.58
LOT 15 BLOCK 16 MAGNER SOUTHEAST ADDITION 52' X 109	, 67.46	10114021001910 CARPENTER MENRY	115 EAST ADAMS  LOT 1 LESS 47' OFF NORTH END & LESS 28' OFF STITU FOR B OFF Y	24.27
1/2 LO 8 BLOCK 1 MEST ADAMS	220.96	10114021501300	PEEBLES ADDITION .	
LOT 10 USS 9 PT OFF NEST SIDE	49.44	CARPENTER HENRY	LOT 12 LESS 67 1/2' OFF EAST END THEREOF AND LESS THAT PART DESC IN DB 241 PG 444 BLOCK 51	64.14

5	88		· ·		
	313 YOUNG			413-413 1/2-415-417 & 418 ST. CHARLES	— <u>—</u>
;	LOT LOCATED IN LOT 6 BARNES PLANTATION AS DESC IN DS 230 PG 547 SI7 TIP RIM 134' X 354'	72.09	10015012000100 CARPENTER MENRY ET UX	A LOT BO: X 72' SITUATED IN 97.01 LOTS 1 & 2 BLOCK 6 MC SHANK ADDITION	
	S 1/2 LOT 5 BLOCK 52 MADISON JONES ADD 518 AVE 1	131.34	10015022000100 CARPENTER HENRY ET LIX	700 AVE MEST 46' OFF LOTS 2 & LOT 3 166.73 GLOCK 59 HENRY ADDITION	
	2 PARCELS OF LAND 50' X 75' DESI IN 88 217 P8 656 AND 658 519 T19 RIN / 50' X 150'	179.46	10114022200900	46' X 100' 511 MENRY STREET 20' OFF NORTH END LOT 7 M OCK 74	
	90 FT OFF MEST END LOT 10 DESC IN DEED BOOK 94 PAGE 271 BLOCK	74.36	CARPENTER HENRY ET UX	MADISON JONES ADDITION 613 AVE NORTH  LOT 7 BLOCK IN HALEY WEST END 23,50	
	40 MADISON JONES ADDITION BOP AVE L LOT 11 BLOCK 6 HALEY NEST END	55.25	CARPENTER MARIE	LOT 233	
	90' OFF MERY EMD LOT A BLOCK AN	64.97	CARPENTER MARVIN R ET UX 08510020400600	LAKEBEND ESTATES SUBD 2707 BLAIR CIRCLE 75 FT OFF EAST SIDE LOT : BLOCK 446.26	
	HADISON JONES ADDITION		CARTER ALAN M ET UX	10 BOLLEVARD ADDITION 75 X 200 118 EAST HAROING	
	THAT PART OF LOTS 53 & 56 DESC IN DB 62 PG 253 LESS THAT PART DESC IN DB 122 PG 87 BLOCK 18 HADISON JONES ADDITION 1313 & 1315 CARROLLTON AVE	357.89 -	09619040300500 CARTER CARRIE C	03-02-77 0197-0272 99.69 LOT 6 BLOCK 8 KIMBROUGH MEST END ADDITION 209 JEFFRIES ET	
	60' OFF MEST SIDE LOT 6 DESC IN DB 138 PG 334 BLOCK 51	265.02	CATION FRANK R ET LOC	LOT 14 BLOCK 4 MC SHAME 25.21	
	412 COLLEGE STREET	•	04016000001100 CAULDER HILLARD L ET EX 10015015600100	COT 13 BRALEY CAMP SITE 301.03 SUBDIVISION S16 TZ1 RIE  LOT 1 BLOCK 39 HENRY ADDITION 767.86	
	A LOT 100 FT'N 150 FT IN \$1/2 OF M1/2 OF THE BE 1/4 DESC IN DEED	5.68	CENTURY FUNERAL HOME INC	LOT 1 BLOCK 39 MEMRY ADDITION 767.86	- 1
	BOOK 154 PAGE 10 BEING LOT 4 OF THE PROPOSED BROWNING SUBD SO SO TIP RZE	,	OS510011200700 CHAMPION JAMES H JR	LOT 19 AND E 1/2 LOT 21 BLOCK 250.30 8 MILSON 8 HARRIS ADDITION 5 DO4 BELL 5	.
•	LOT 28 LESS 70' OFF NORTH END THEREOF ENEMBOOD HONES ADDITION 354 MEST ADAMS 50' X 150' }-	165.53	10114041601500 CHANDLER BRENDA ET AL	LOT 7 BLOCK II MAGNER SOUTMEAST 418.34 ADDITION 50' X 94'	<u> </u>
	LOT 1 LESS PART SOLD SERIO DESC IN DEED BOOK 64 PAGE 343 BLOCK 9 NC SHANE ADDITION 20'S K 149'	4.63	01834000000300 CHANDLER DAVID	I ACRE SITUATED IN E 1/2 OF 346.98 NN 1/4 LYING SOUTH OF HMY S34 722 R2M	:
•	25 FT OFF NORTH END OF S 1/2 LOTS 19 8 20 BLOCK 4 NC SHANE ADDITION	60.49	01834000000400 CHANDLER DAVID 06521000000800	E 1/2 OF NN 1/4 LESS 1 ACRE DESC 544.43 DB250 PG 02 S34 T22 R2M	•
	414 ROOSEVELT 28' X 75'	·	CHAU CHARLES & R GUY	A TRACT OF LAND DESC IN DB 65.10 216 PAGE 637 S21 T20 R1E RT 3. GREENMOOD	:
	LOT 2 BLUCK 10 MAGNER SOUTHEAST ADDITION 80° N 100°	57.66	CHESTEEN CARLA HIMS	107.65 FT OFF NORTH SIDE LOT 5 140.92 BLOCK 10 PITCHFORD HARRIS ADDITION (70', X 108') :	;
	LOT 1 BLOCK 10 MAGNER SOUTHEAST ADDITION 50' X 100' A LOT CONTAINING 5 1 ACRES	249.47	10015021301000 CHILDRESS SAMUEL D EY UK	S 1/2 LOT 12 LESS 50' OFF MEST 259.17 END & LOT 13 LESS 50' OFF MEST END BLOCK 57 MEMRY ADDITION 68' K 65'	;
	IM M 1/2 OF N 1/2 828 T19 RIE		08510030700500 CLARK BORBY G ET UK	LOT 6 BLOCK 1 HOMELL ADDITION 221.24 204 MARTIN & 202 BRODGEN	:
	LOT 69 TERRACE GARDENS ADDITION 78' X 125' 909 ROSE	184.77	08504040603600 CLARK CARL F	LOT 7 SLOCK 3 PITCHFORD HARRIS 208.76 ADDITION 1305 MRIGHT STREET	,
•	LOT 9 MESTRATE SUBDIVISION 122 KERNEDY DRIVE	310.13	08509011401000	LOTS 7 & 8 LESS 78 FT OFF HEST 1:008.79	
- 0	LOT 5 A 5 FT OFF MEST SIDE LOT 4 BLOCK 6 JOHNSON SURVEY ADD 304 & 306 YOUNG	94.17	CLARK CARL F	SIDE LOT 7 BLOCK 17 BOLLEVARD ADDITION 605 MAGNOLIA & 200, 202 M.MCMRGE	
. ;	LOT 12 BLOCK 10 HAGNER SOUTHEAST ADDITION BO' H 100'	30.33	08510040400100 CLARK CARL F	LOTS 1 2 2 4 8 N END LOTS 8 9 10 605.46 11 12 8 13 IN CLUDING LAND BETNE SUBDIVISION AND PELUCIA ALSO LAN BETNEEN SUDVISION & VAZOO 306-306 1/2-306-310 8 312	
- 4	LOT 11 BLOCK 10 NAGNER SOUTHBAST	30.33		EAST FRONT STREET	
1	BO' N 100'   LOT 10 BLOCK 10 MAGNER SOUTHEAST MIDITION	30.23	08610040900100 CLARK CARL F	100 FT OFF EAST END LOTS 1. 4 & G22.12 5 BLOCK 7 DOUGLAS ADD 202 LAMAR-308 EAST MARKET	٠.
,	BD" X 100"	' 30.33	08510043100200 CLARK CARL F	LOTS 2 3 & 11 BLOCK 1 JOHNSON 247.64 SURVEY ADDITION 312.314.316 & 316 HCMEILL	
•	SO' N 100'	30.33	0851004370L000 CLARK CARL F	PART OF LOTS 8 & 9 BLOCK 24 & 269.26 PART DESC IN DB 228 PG 707 DOUGLAS ADDITION	
. (	ADDITION BO'N 100'	30,33	10015010701700 CLARK CARL F	LOT 4 BLOCK 28 HENRY ADDITION 125.62 306 & 308 AVE 6	
1	DO. M 700.		10015012300500 CLARK CARL F	PART OF LOTS 23 & 24 AS DESC IN 148.09 DB 226 P 497 IN BLOCK 18 MCSHAME ADDITION	:
;	LOT 6 BLOCK 10 MAGNER SOUTHEAST EXPLICION 50" H 100"		10015015201200 CLARK CARL F	LOT 9 & N 1/2 LOT 9 BLOCK 3 94.16 HERRY ADDITION 1 94.16	
(	LOT 6 BLOCK 10 MAGNER SOUTHEAST ADDITION 80" N 100"	• 1	10015015300200 DLARK CARL F	34 3' OFF SOUTH END LOTE 4-6 4 450.61 25 B' OFF NORTH SIDE LOT 7 BLOCK 2 HENRY ADDITION 607 MALTHALL	- !
	LOT 4 BLOCK 10 MAGNER SOUTHEAST ADDITION 80' X 100'		10114022600300 CLARK CARL F	A LOT FRONTING 100' ON BROAD ST 416.14 8 100' ON AVE K SITUATED IN LOTS 5 & 6 BLOCK 67 MADISON JONES	
•	JOT 3 BLOCK 10 MAGNER SOUTHEAST	30.33		ABBITION:600:602:606 & 608 BROAD	1

The state of the state of the



589

Page 14—Commonwealth, Greenwood, Miss., Friday, August 19, 1994

	703 & 705 AVE K (DB 248 PG 13 DB 248 PG 9 DB 248 PG 6 DB 248 PG 1)		HODISO40900900 CORDMALL SHIRLEY MC (LE)	LOT 12 & LOT 11 LESS 15' OFF SOUTH END BLOCK 21 M41T13MGT/ ADDITION 221 & 221 MCGEE STREET
10533030500400 CLARK CARL F	LOT 56 RISING SUN ADDITION #4 203 RUCKER CIRCLE	420.69	10015040901000 CORNALL SHIRLEY MC (LE)	15' X 25' IN NH CORNER OF LOT DESC IN NR 73 PG 509 BLOCK 23
08401010600500 CLARK CHARLES LEE ET UN	A TRACT OF LAND BEING THE EASTERN MOST PART OF LOT 5 FREDERICK SUBDIVISION 101' X 162' X 18FEG	105.14	10114011401100 CORNNALL SHIRLEY MC (LE)	MHITYINGTON ADDITION  LOT 13 BLOCK 9 LAMAR ADDITION 310 SENICA # 2 318 1/2 SENICA
08401010701500 CLARK CHARLES LEE ET UX	LOT 15 FREDERICK SURDIVISION	777.71	10114011601100 CORNMALL SHIRLEY MC (LE)	LOT 15 BLOCK 7 LAMAR ADDITION 1211 & 1213 JORDAN
08401020201500 CLARK CHARLES LEE ET UK	LOT 20 SECOND CHAPMAN SUDDIVIBION	674.97	10114011601300 COMMALL SHIRLEY HC (LE)	LOT 11 BLOCK 7 LAMAR ADDITION 412 & 414 BONIE LAME
09401020201700 CLARK CHARLES LEE ET LOK	LOT 16 SECOND CHAPHAN SUBDIVISION	129.34	10114012801500 CORMALL SHIRLEY MC CLEY	LOT 35 BLOCK I EASTLANN AUDIT
08510041000600 CLARY CHARLES LEW ET UX	SI TION RIE LOT 9 & 10' OFF S/SIDE LOT 8 BLOCK 9 DOUGLAS ADDITION 407 MASHINGTON-209 MCLENDRE	200.66	10114020501000 CORNMALL SHIRLEY MC (LE)	LOTS 10-12 BLOCK 2 PEEBLES ADDITION : 116-118-120 & 122 AVE I & 315-317-319 & 319 1/2 OAK STRI
09917011000300 CLARK FRANCLIN	PART OF LOT 3 & 4 DESC IN DB 213 PG 62 BLOCK I ZOA ADDITION	329.08	10114020600100 CORMMALL SHIRLEY MC (LE)	LOTE 2 & 3 & N 1/2 LOT 1 DLOC! PEBLES ADDITION 311.313.316 & 317 ELM STREET 314.316.318.320.322 & 324 OAK
i0114022401200 CLARK FRANKLIN	PART OF LOTS 11 & 12 DESC IN DB 205 PAGE 199 BLOCK 67 MADISON JONES ADDITION 49 X 100' X IRREG	242.82	10114020900500 COMMALL SHIRLEY MC (LE)	LOT 4 BLOOM 6 PEEBLES ADDITION
10114023200100 CLARK FRANKLIN	LOT & BLOCK 71 MADISON JONES ADDITION GO N BO'S N JEREO 424 & 426 STATE	172.37	10114021801000 CORNMALL SHIRLEY MC (LE)	LOTS 10 & 11 BLOCK C5 MADISON JONES AUDITION S01-505-507-509 & 509 1/2 BRO. 419 AVE JE
10014030801000 CLARK FREDERICK B ET UN	11-28-79 0210-0040 LOT 23 & E 1/2 LOT 24 THIN GATES SUBDIVISION	295.70	10114022700100 CORMALL EMIRLEY MC (LE)	LOTE 1 AND 15 FT OFF NORTH SI LOT 4 BLOCK 56 MADISON JONES ADDITION 46' X 150' 512 514 8 514 BROAD ST
0114020200300 CLARK FREDRICK B	2008 BAXTER AVENUE  45 FEET OFF EAST END LOT 24 BARRENTINE & MC CAIN ADDITION 45 X 40*	270.25	08510041500800 CORMALL SHIRLEY HCVAIN	LOT 1. 2 & 9 BLOCK 2 MCMEILL
10220010202300 CLARK GEORGE RANDALL ET U	LOT 24 LESS A 10 ' STRIP DESC IN DB 205 PAGE 789 FAIRFIELD ADDITION (100' X 179')	233.12	09419020200710 COTTON HAROLD C ET UN 09420031402570 COTTON SUSIE E	A LOT IN M 1/2 OF LOT 3 & 4 GREER COLLEGE BUBD A TO FT K 125 FT TRACT OF LAN LOCATED IN SECTIONAL LOT 11 A
10632000000300	2 244 ACRES IN NEI/4 OF NN 1/4	869.01		BEING EAST OF MC GEDY DRIVE
CLARK TRAVIS H JR &	DB 203 PAGE 457 532 Y19 R1E 4 ACRES IN M1/2 DESC IN DEED BOOK 47 PAGE 58 & DEED BOOK	11.74	10015021500400 COLLTER MILLIE MILLIAMS	E 1/2 OF E 1/2 OF LOT 9 BLOCK 5 HENRY ADDITION 212 & 214 HENRY STREET
CLARK TRAVIS H JR ET AL  08411041800810 CLARK HILLIAN & ET UK	125 PAGE 174 S4 T17 R1M 50' K 125' LOT IN S 1/2 OF SE 1/4 LYING NORTH OF CARROLLTON	166.87	10114022400600 COURSE EDWARD ET UN	36 PT OFF MEST END LOTS 1 & AS DESC IN DEED BOOK 126 PAGE 218 BLOCK 68 MADISON JONES ADDITION 10
	AVE & SOUTH OF RAILROAD BIT TIPN RIE 2009 CARROLLTON AVE		10018011600300	LOT 6 BLOCK 1 HCSHANE ADDN
10015011101000 CLAY JAMES JR ET UX	H 1/2 OF LOT B LESS 25 FT OFF N END THEROF BLOCK 27 HENRY ADDITION 220 MCLAURIM 25' X F5'	51.45	COX MARY ALBERTA & IRA 04521000000300 CRAIGSIDE INC	A TRACT OF LAND IN MM CORNER I BEING MEET OF RAILROAD & M OF GRAVEL ROAD 621 T20M HIE
10014040600700 CLAY JOE G (LESSEE)	LOT 8 TERRACE GARDENS ADDITION 60 H 125 804 LINDEN	247.65	06521000000410 CRA16SIDE INC	A TRACT OP LAND IN SECTIONAL 1 LYING MEST OF RAILROAD LES: 0.7625 ACRES IN SE CORNER THE OF DESC DB-264 PGS 01 AND 04
OSSO3021300300 CLAY JOSEPH G ET LIX	LOT 2 BLOCK 2 LITTLE BEND PLANTATION ADDITION 100' X 190' 700 ROBERT & LEE	369.70	06521000000420 CRAIDSIDE INC	821 T20 RIE (LESS ROAD) 4.3 ACRES IN 8 1/2 SECTIONAL 1 LYING EAST OF RAILROAD AND
OBSO4041400100 CLEVELAND NANCY	70 FT OFF EAST SIDE LOTS 1 & 2 BLOCK 10 PTICHFORD-HARRIS ADDITION (70 K 215') 301 MEST BARTON	271.72	04016000006200	MEST OF COUNTY PAVED ROAD SZ1 TZO RIE: LOT 49 CRALEY CAMPSITE
10220010404300 COBB GILBERT & ET UN	LOT 46 EASTOVER HEIGHTS SUBDIVISION PHASE 1 PO X 136	292.49	CREMSHAM TOWNY LESSEE 10015023200200 CRIGLER LULA	SUBDIVISION
09619040400500 COCKRELL MALTER EARL JR	LOT & BLOCK 7 KINEROUGH NEST END ADDITION 109 JEFFERIES	187.32	10114022601100 CRIGLER MILLIE ET AL	LOT & BLOCK 13 HENRY ADDITION 811 FULTONS LOTS 11 & 12 LESS PART DESC 1
08412020400100 COPEN HUGH E	LOT 3 & A STRIP OF LAND OFF ME CORNER LDT 4 BROADLAMN ADD 2320 GRENADA BLVD	4.34	10114023300400	DB 200 PG 199 BLOCK 47 MADISC JONES ADDITION 609 STATE STREET THAT PART OF LOT 1 AS DESC
OB401010600100 COGGINS CLARENCE	82' X 110' X IRREG A LOT SITUATED IN LOT 1 OF FREDERICK SUBDIVISION AS DESC IN	95.52	CRIGLER MILLIE ET AL	DB 129 PG 451 BLOCK 72 MADIS JONES ADDITION TOO STATE
•	DB 244 PG 487 LESS PART OFF INM END DESC IN DB 254 PG 128 FREDERICK SUBDIVISION 73' X 100' X IRREG	•	06510031500500 CRUMP H L MRS ET AL	M 1/4 OF THAT CERTAIN TRACT DESC AS 1019 25 FT SOUTH OF CLAUDONNE BY IN SHI CONNER OF
10018011601600 . COLEMAN KELVIN A	PART OF LOT 18 DESC IN DD 209 PG 149 BLOCK I MCSHAME ADDITION 109 SCOTY	113.16	• • • • • • • • • • • • • • • • • • • •	LEGAL SUBDIVISION LOT 13. DESCRIBED IN DEED BOOK 53. P 345 AS DEVISED IN MILL BOOK PAGE 285 SIO 19 RIG IRREG TRACTE MORTH OF YAZOO RIVER
06413000000300 COLEMAN HICHAEL MALLACE	A PARCEL OF LAND CONTAINING 57 ACRES DESC IN DEED BOOK 150 PAGE 800 813 T20 R1E	70.49	GBS 10022000600 CRUTCHER JAMES E	LOT 2 BLOCK 33 BOULEVARD ADDITION 3 313 GRAND BLVD
OP620031101700 COLEMAN ROSSANNA A	LOT 12 BLOCK 5 HALEY MEST END ADDITION 230 GRANT	200,63	OBAGEO10100F00 CRUTCHER JAMES E	LOT 9 BLOCK 9 FRAISER COMMERCIAL ADDITION
10114011901700 COLEMAN ZANDRA R ET AL	80' X 140' N 1/2 LOT 14 BLOCK 4 LAMAR ADD, 10 00'0 1, 706 1/2 BONIE LAME	. e	09411020200900 CUMMINS MILLIAM LIFE EST	10-19-81 0219-6 LOT 6 SITUITED IN NO 1/4 S11 TIP BUT S11 TIP BUT 10-1-1-1

5	COLEMAN ZANDRA R ET	AL			
	001020000000000 10 COLLINS CATHERINE	A STRIP OF LAND CONTAINING 4 ACRES IN THE CORNER OF SE 1/4 SE 1/4 SB 122 RZM	•	119,56 CLRY18 JOSEPH DR EY	CORNER OF SEL/4 EDUNDED ( & MEST BY RAILROAD & ON : PUBLIC ROAD S19 719 RIM 196 X 127 X IRREG
	09620031700500 COLLINS IVORY L JR 09619040202300	LOT 15 MCGEOY ADDITION NO 1	· . 2:	10015024600700 CURTIS JOSEPH W ET UM 32.22	•
	COLLINS MILLIE G ET 10124030201900 COMPTON JOHN L ESTATE	902 FREEDOM		09401040400500 DALLAS MENDELL T ET A	
	. 10016030901000 "CONFED HOUS ASS LESSE			0.54 08510011101110 DJ ASS CHARLES R	ALL OF LOT 4 LECS A 16.67 STRIP OFF EAST SIDE! AND A
	10016031000900 10016031001500	E THIN GATES SUBDIVISION .		.28	OF MILSON & HARRIS ADDITIO
53	CONFED HOUS ASS LESSES OSSOPOIOSOSIOO CONNER (LAUDE G ET UX	LOT 4 BLOCK 2 CHESSIAN		.28 DAVES MALLIE EARL JR L	FIREMALL: ON THIS LOT)  LOT 28 SLOCK 9 MHITTINGTON SQUITHSIDE ADDITION 607 MINOSA
	08509041400300 CONMAY MYRA A	408 CHEROKEE  LOT 3 BLOCK 1 MAGNER ADDITION 73' X 150'	71.	DAVIS ALICE ET AL	S 1/2 LOT 36 DESC IN DB 20
	10436000000710 COPELAND H H ET UX	90' MIDE OFF THE NORTH END OF THE SN 1/4 336 T19 RIE DRAINAGE DITCH	•	04931031500400 DAVIS BEN ET UK 60	437 & 437 1/2 ASH STREET LOTS 1 & 2 BLOCK 18 LANE ADDITION 60 X 190
	04021800000400 JACKS MIKE	ALL THAT PART OF NM 1/4 MEST OF MCINTYRE LAKE LESS 5 ACRES PUBLIC ROAD LEASEHOLD	94.1	08308040001740	LOT 6 BLOCK 17 LANE ADDITE
	13336000100100 "CORBIN HILLIE J ET AL	A 80 FT X 180 FT TRACT OF LAND DESC AS LOT 1 IN THE NE 1/4 S36 T18 RZN 80' X 180'	219.6	DAVIS DARLENE	A 0.29 ACRE TRACT OF LAND I SE 1/4 OF THE SE 1/4 LYING NORTH OF BROWNING ROAD SO TIP RZE 90' X 135' X IR
	08412031000510 CORDER RICHARD D ET UX	LOT 9 LYING NEST OF HIGHMAY FAIRHAVEN ADDITION 90' X 271' X IRREG	453.4	2 10114012701600	A 22 FT X 60 FT TRACT OF LAI LOCATED IM LOT 10 BLOCK 7 PEEBLES ADDITION 22' X'60'
ı	10015021800200 CORNMALL S M	26 FT OFF SOUTH SIDE OF THE N1/2 OF LOT 18 BLOCK 7 HENRY ADDITION /O7 COTTON	94.0	DAVIS EULA ET AL 6 10114012701900 DAVIS EULA ET AL	W 1/2 LOT 13 SEVIER ADDITIONS 1216 EAST STONE 23' X 121'S X IRREG E 1/2 LOT 13 SEVIER ADDITIC 23'X1201X19986784
	10015040800100 CORNMALL S M	ALL BLOCK 26 MHITTINGTON ADDITION 301:303 & 305 SOUTH STREET	241.33	•	1215 1/2 EAST STONE
ı	08510040800400 CORMALL SHIRLEY MC (LE) 3 10015010200900	A PARCEL IN MESTERN PART LOTS 6 3 7 BLOCK 6 DOUGLAS ADDITION 205 MALTHALL	904.58	00311000001000	NE 1/41 (NN 1/4 OF SE 1/41 S OF NN 1/4 & NN 1/4 OF SN 1/4 LESS ROAD S11 T22N R2N NE 1/4 OF SE 1/4
- 1	CORNMALL SHIRLEY MC (LE)	LOT 6 BLOCK 20 HENRY ADDITION 700 CARROLLTON	231,47		SII TZZN RZM LESS ROAD
	CORNMALL SHIRLEY MC (LE)	LOT 11 BLOCK 20 HENRY ADDITION 109 & 109 1/2 OAK STREET	318.40	1.00	M 1/2 OF SE 1/4 SE 1/4 OF SM S 1/2 OF NE 1/4 UF SM 1/4 LESS ROAD 1 6 ACRES S12 TZZN RZM
ı	** 10015010800200	25' N & S X 75' E & M IN LOT 11 AS DESC IN DB 103 PG 362 BLOCK 26 MENRY ADDITION 325 AVE P	67.29	00210000000000 R MARIH 21VAG 00010000001500 R MARIH 21VAG	NE 1/4 DF SH 1/4 S10 T22N R2N H 1/2 OF SE 1/4
H	CORNMALL SHIRLEY MC (LE)	LOTS 5-8 BLOCK 22 HENRY AUDITION 123 LONGING	231.82		SE 1/4 DF SH 1/4
	S CORNHALL SHIRLEY NC (LE)	LOTS 7 & 8 BLOCK 18 MC SHAME ADDITION 212: 214 & 214 1/2 REAR TAFT	190,49	-10015013000800 DAVIS JAMES	PART OF LOTS 6 & 7 DESC IN DEI
	CORNMALL SHIRLEY MC (LE)	LOTS 1-4 BLOCK 12 MC SHAME ADDITION 114-120 & 218 EAST SCOTT & 504 & 606 AVE G	325.81	10015020600700 DAVIS JAMES	04-29-81 MB17-0485
.	10015014001200 CORNMALL SHIRLEY HC. (LE)	LOTS 15-18 BLOCK 4 MHITTINGTON ADDITION 124-126-128 & 130 MEST STONE 1009 & 1011 ROSSEVELT	344.43	10015022100100	ADDITION 48' X 138
	10015014201700 CORNWALL SHIRLEY MC (LE)	ALL BLOCK DESC IN DB 105 PG 459 BLOCK 30 MHITTINGTON ADDITION	40.02	DAVIS JOHNNY L ET UK	BLOCK 44 HENRY ADDITION
	9 10015014900500 CORNMALL SHIRLEY HC (LE)	30' FRONTING ON HOMARD ST X 45' ESM ITS NORTHERN BOUNDRY LINE LOCATED 50' SOUTH OF NORTH DOUNDARY LINE OF LOT 23 BLOCK 9 HERRY ADDITION	114.13	09509040400300 DAVIS PAUL G ET UX	LOT 13 BLOCK 4 PEEL ADDITION 608 MEST PRESIDENT 50 X 150
	10015014900600 a. CORNMALL SHIRLEY MC (LE)	HERRY ADDITION 719 HOMARD STREET LOT 29 LESS 80 MAS X 45' EAM IN NM CORNER PLOCK 9 MENRY ADDITION	219.96	02907000001200	GNE ACRE IN UNIT 10 TONNES PAR SUED DESC DB191 PG 797 LESS PAR DESC IN DB 284 PG 306 S7 T211RIM
	10015021800100	ADDITION 721-721 1/2-723-725 & 726 1/2 HOMARD STREET	217.76	10015030500200 DAVIS RAFUS ET UK	(106.18 X 207" X IRREG) (104.18 X 207" X IRREG) (107.17 \$ 10 AND 25" OFF THE SOUT SIDE OF LOT 6 AS DESC OB 52 PG 148 12h 8 347 BLOCK 63 CONGRESS HEIGHTS TO THE HERRY ADD
	CORNMALL SHIRLEY MC (LE)	N 1/2 LOT 18 BLOCK 7 HENRY ADDITION LESS 25 OFF 8/SIDE 311-311 1/2-313-313 1/2-315 315 1/2-317 & 317 1/2 MEST HENRY	392.65 🖦	10018030800700 DAVIS RAFUS ET UK	110 X 139
	S 10018023200100	LOTS 2 & 3 BLOCK 13 HENRY ADDITION 607 & 809 FULTON:215:215 1/2: 217:217 1/2:221-222	774.62	09620020800300	CONGRESS HEIGHTS TO THE HENRY
	1001B040201000 CORNMALL BHIRLEY MC (LE)	225 MEST GIRDS LOTS 10 & 16 BLOCK 11 MHITTIMSTON ADDITION 1101:1103 & 1106 ROCSEVELT	150.59	DAVIS ROBERT E ET AL	10-21-78 01930 311 LOT 4 BLOCK 10 GREER 2ND ADD 203 1/2 AL THOMAS LOT 15 AND 16 PLOCE & MARCH
	ري. د د د د د د د د د د د د د د د د د د د	THE MODEVELT		DAVIS MANDO H.O.	LOT 18 AND 16 BLOCK 5 MAGNER SOUTHEAST ADDITION 1001.8 1003 PAYTON APTS.
	· · · · · · · · · · · · · · · · · · ·		•		





E)	LOT 12 & LOT 11 LESS 15' OFF SOUTH END BLOCK 21 HHITTINGTON ADDITION 221 & 221 NCGEE STREET	138.74		100. × 111,	
,	15' X 25' IN IN CORNER OF LOY I DESC IN DB 73 PG SOP BLOCK 23 MITTINGTON ADDITION	8.64	09620031602550 DAY LEE HENRY ET LIX	A TRACT OF LAND IN SECTIONAL LOT 11 M 1/2 OF SM 1/4 EAST OF MC GEOV DRIVE EZO 719N RIM	269,44
	LOT 19 BLOCK 9 LAMAR ADDITION 318 SENICA # 2 318 1/2 SENICA	216.66	10015013501000 DENNIS MILLIAM PERCY ET	LOTS 8 & 9 BLOCK 35 MCSHAME ADDITION 107 MEST PERCY	84,92
,	LOT 15 BLOCK 7 LAMAR ADDITION 1211 & 1215 JORDAN	274.64	10015013800900 DIAMOND GERTRUDE A	NORTH 1/2 LOTS 11 & 12 BLOCK 44 NCSHANE ADDITION	47.67
	LOT 11 BLOCK 7 LAMAR ADDITION 412 & 414 BOHIE LAME	115.68	10016013801000	323 MEST PERCY LOTS 11 & 12 LESS N 1/2 DLOCK	81.44
	LOT 35 BLOCK I EASTLANN AUDITION 1001 EAST LANN DRIVE	115.33	DIAMOND NELLIE ESTATE 07014000000200	44 MC SHAME ADDITION  A PARCEL OF LAND IN NE CONGER OF	593.29
	LOTS 10-12 BLOCK 2 PEEBLES ADDITION	1,140.54	DIXIE CUSTOM SERVICES	NEI/4 814 TZON RZM LESS ROAD	
	116:118:120 & 122 AVE 1 & 316:317:319 & 319 1/2 DAK STREET		13336041200100 DIXON BERTHA C	LOTS 1 & H 1/2 LOT 4 BLOCK 5 VILLAGE OF MORBAN	102.41
	LOTS 2 & 3 & M 1/2 LOT 1 DLOCK 3 PEEBLES ADDITION 311-313-315 & 317 ELM STREET	518.17	09620030700900 DONELSON FRANK ET UX	LOT 13 BLOCK 17 HALEY WEST END	55.25
	\$14-316-318-320-322 & 324 OAK -		10016021800700 DONLEY BETTY LESSEE	LOT 4 BLOCK 5 MHITTINGTON SOUTHSIDE ADDITION 40' X 125'	179.42
	LOT 4 BLOCK 6 PEEBLES ADDITION	373.54 464.08	04021000000110 DOMELL MICHAEL &	THAT PART OF A 3.0 ACRE TRACT OF LAND IN THE SE 1/4 OF THE SE 1/4	71.13
	JONES ADDITION 501:505:507:509 8 509 1/2 BROAD 419 AVE J	404.08	04022000000240	S21 T21 RIE THAT PART OF A 3.0 ACRE TRACT OF	1.240.77
· •	LOTS 1 AND 15 FT OFF NORTH SIDE LOT 4 BLOCK 56 MADISON JONES	269.49	DONELL MICHAEL E	LAND IN THE SM 1/4 OF THE SM 1/4 SZZ TZ1 RIE	
	ADDITION 45' N 150'	199,73	PRAKE ROCILE IWORY	10-14-76 LOTS 9 & 10 BLOCK 18 MHITTINGTON ADDITION 418 MCGER STREET	111.96
	401 & 403 AVE A A LOT IN N 1/2 OF LOT 3 & 4	113.79	13336042700700 DRANE GEORGE	LOT 9 BLOCK C VILLAGE OF MORGAN	17.09
	GREER COLLEGE SUSD A 76 FT X 125 FT TRACT OF LAND	272.29	10015011801600 DUNLAP EARL ET AL	25 FT OFF SOUTH END LOTS 19 & 20 SLOCK 4 NC SHANE ADDITION	120.76
	LOCATED IN SECTIONAL LOT 11 AND BEING EAST OF MC GEDY DRIVE 820 TIP RIM (76' N 125')			416 ROOSEVELY FRANKIE IS NARRID TO EARL	
	E 1/2 OF E 1/2 OF LOT 9 BLOCK 6 HENRY ADDITION 212 & 214 HENRY STREET	146.42	10015030900100 DUNLAP HANASH ET UK	A TRACT OF LAND 100' N 200' LOCATED IN THE NE CORNER OF THE SN 1/4 LYING EAST OF HENDERSON STREET B15 T19N R1E	208.18
	34 PT OFF MEST END LOTS 1 & 4 AS DEEC IN DEED BOOK 126 PAGE 318 BLOCK 45 MADISON JONES ADDITION	97.98	10015013200300 DUNLAP MILLIE	LOT 4 BLOCK 29 MC SHAME ADDITION 25' N 100' 307 MEST TAFT	42,53
	BOZ BROAD : NCSHANE ADDN 613 AVE F 4	67.80	10015014602000 DUBN CHARLES H	LOTS 4 & 7 LESS 25 X 49 FT IN ME CORNER OF LOT 4 BL 40 HENRY ADD 811 MAIN STREET	336.62
	A TRACT OF LAND IN NM CORNER LOT I BEING MEST OF RAILROAD & MORTH	20.12	10015014603100 DUNN CHARLES H	N 1/2 OF EAST 48 FT OF LOT 4 AS DESCRIBED IN DEED BOOK 107 PAGE 243 BLOCK 40 HENRY ACCITION	21.54
	OF GRAVEL ROAD S21 YZON HIE	29.24	07620030303400 BURN EARTHA LEE	LOTE 1 & 2 BLOCK A MORRIS RAIMEY ADDITION 102 ROOSEVELY	119.76
	O.7825 ACRES IN SE CORNER THERS OF DESC DB 264 PGS OI AND O4 SZI TZO RIE (LESS ROAD)		10432000002800 DYER M B	60' X 226'S  A TRACT OF LAND CONTAINING 6 14  ACRES DESC IN DEED BK 146 PAGE	956.71
٠	4.3 ACREE IN S 1/2 SECTIONAL LOT 1 LYING EAST OF RAILROAD AND MEST OF COUNTY PAVED ROAD 521 T20 RIE	22.55	10432000002600	454 & SITUATED IN LOTS I & 8 532 TIP RIE A PARCEL OF LAND DEEC IN DEED	1,239,43
	LOT 69 ERALEY CAMPSITE SUBDIVISION	250.27	DYER M B ET LOX	BOOK 157 PAGE 147 AND A PARCEL OF LAND DESC IN DEED BOOK 161 PAGE 318 832 T19 R1E	• 2 • .
	26 FT OFF MORTH SIDE OF M 1/2 LOT 6 BLOCK 13 HENRY ADDITION	49.76	12321030700700 EAKIN MARY P ESTATE	LOT 1 BLOCK 18 TOWN OF BIRON	338.66
	BIL FULTON:  API  LOTS 11 & 12 LESS PART DESC IN  DB 205 PG 199 BLOCK 67 HADISON	69.65	10016022000600 EBERHARDT GRACIE M LEESEE	LOT 8 BLOCK 7 MHITTINGTON SOUTHSIDE ADDITION 60' X 130'	147.76
	JONES ADDITION 409 STATE STREET THAT PART OF LOT 1 AS DESC		10015012001700 ELAM LECH ET AL	LOTE 26 & 27 LESS A STRIP OF 5' MIDE OFF THE MEST SIDE OF LOT 26 BLOCK 6 MC SHAME ADDITION	84.02
	DB 129 PG 451 BLOCK 72 MADISON JONES ADDITION TOO STATE	69.18	10015020900700	45' X 100' E 1/2 LOT 11 & E 1/2 OF LOT 14	162.25
	M 1/4 OF THAT CERTAIN TRACT DESC AS 1019 25 FT EOUTH OF CLAIBORNE ST IN SM CORNER OF LEGAL BUSDIVISION LOT 13.	52.00.	ELAM MILLIE EARL ET AL	BLOCK A BARNES & PHILLIPS TO THE HENRY ADD SOS MEST HENRY 69' X 134'	
	DESCRIBED IN DEED COOK 63. PAGE 345 AS DEVISED IN MILL BOOK 6 PAGE 285 BIO TIP RIE IRREG		10425000001500 ELLIOTT ELIZABETH BYAS	A LOT SITUATED IN LOT 4 MAYFIELD PLACE 825 719N RIE	451.87
	TRACTS NORTH OF VAZOO RIVER	240.80	04022000000220 ELLIOTT H MAC & MARTHA	A 2.79 ACRE TRACT OF LAND IN THE SM 1/4 OF THE SM 1/4 S22 TZ1 R 1E	1.000.07
	313 GRAND BLVD	240.00	10114022903300 ELLIS FRANK	LOT 6 BLOCK 68 MADISON JONES ADDITION	140.44
	LOT 9 BLOCK 9 FRATEER COMMERCIAL ADDITION	112.96	100180002400100	200 K 21	•
,	10-19-81 0219-0652 LOT 6 SITUATED IN No. 174 S11 T19 R18	222.69	10015023600100 ELL1S FRANK EDHARD ET AL	LOT 1 AND PART LOT 2 DESC IN DEED BOOK 148 PAGE 124 BLOCK 63 HENRY ADDITION	259.76 (93.160.50) (3.66) (3.6)

<del>`</del>			····		
59	$\mathbf{Q}$				23/2
	CORNER OF SEI/4 BOUNDED ON NORTH & MEST BY RAILROAD & ON SOUTH BY PUBLIC ROAD SIO TIP RIM 196 X 127 X IRREG		EPPS LARRY DONNELL ET DE	LOT 4'8'S'F' OF SOUTH STUL OF "LOT" I'AS DESC IN DEED BOOK 153" PC 290 & "O OF NORTH STUL LOT 8 DESC IN DEED BOOK 153 PACAL 208 FLOCK 18 MILLIAMS ADDITION 404 THIRD AVE NORTH	94.19
	50 FT OFF EAST SIDE LOT 4 CLOCK 76 CONGRESS MEIGHTS TO THE MENRY ADD 508 GORDON	136.41	08504041300100	53' X 150' LOT 1 BLOCK 7 PITCHFORD-HARRIS	66;47
	A PARCEL OF LAND KNOWN AS LOT 6	13.22	ENING V FAVETTE CLAY	ADD	
•	SITUATED IN S 1/2 SI TISH RIE ALL OF LOT 4 LEGS A 16.67 FT	129.92	ENING V FAYETTE CLAY	LOT 19 & 3 FT OFF EAST SIDE LOT 21 BLOCK I MILSON-HARRIS ADDITION 404 CROCKETT	154.40 1. a
	LOT 6 LESS A 16.84 FT STRIP OFF	127.72	09308040104900 FAIR MARIE PURNELL	LOT 49 BROWNING SUBDIVISION PHASE 1 4327 KING CIRCLE	154.31
. *	(BEING TRACT NO 2) JARMAN PART OF MILSON & HARRIS ADDITION 67' X 150' (FIREMALL ON THIS LOT)	·· · · ·	08412030800200 FANCHER DONALD B ET UX	LOT 76 GREEN ACRES SUBDIVISION	141.28
	LOT 28 BLOCK 9 MHITTINGTON SOUTHSIDE ADDITION 607 MINOSA	437.22	OB411041000800 FANCHER DONALD E ET UN	LOT 12 BLOCK 2 MADISON PLACE ADDITION	243.31
	S 1/2 LOT 36 DESC IN DB 209 PAGE 443 BLOCK 2 NICHOLS ADDITION 437 4 437 1/2 ASH STREET	66.46	10113020300100 FANCHER DONALD E ET UN	LOT 3 & THO TRACT LYING IN LOT 2 AS DESC IN DB 231 PG 173 & DB . 233 PG 428 IN EASTGATE HALL IN NN 174 DF S13 TL9N RIE EAST BATE HALL ADDITION	1,562,46
,	LOYS 1 8 2 BLOCK 18 LANE ADDITION 60 X 190	51.10	10113020300210 FANCHER DONALD E ET UK	THAT PART OF LOT 2 DESC IN D8247 PG71 EAST GATE MALL S13 T19 RIE 176 X 217	## <b>69.56</b>
	LDT 6 BLOCK 17 LANE ADDITION 50 X 190	144,45	10113030202800 FANCHER DONALD E ET LIX	LOT 28 COUNTRY CLUB ADDITION 128 COUNTRY CLUB DRIVE	724.93
<del>.</del>	A 0.28 ACRE TRACT OF LAND IN THE SE 1/4 OF THE SE 1/4 LYING NORTH OF BROWNING ROAD	331.24	10114010601400 FANCHER DONALD E ET LIK	LOT 4 BLOCK 6 HILLIAMS ADDITION 204 & 204 1/2 SECOND AVE NORTH	218.27
* : *,	S8 T19 RZE 90' X 135' X IRREG A ZZ FT X 60 FT TRACT OF LAND LOCATED IN LOT 10 BLOCK 7	26 17.1 1 <b>7.9</b> 5	10114012500100 FANCHER DONALD E ET UN	LOT 1 BLOCK 18 HILLIAMS , ADDITION 50 YHERD AVE NORTH	176.61
• :	PEEBLES ADDITION 22' X'60'  M 1/2 LOT 13 SEVIER ADDITION 1216 EAST STONE 23' X 121'S X 1RREG	64.42	10114012401000 FANCHER J M JR ET LIX	A LOT 45 FT X 136 FT IN THE SE 1/4 OF THE NE 1/4 LYING EAST OF THIRD AVE SI4 TIP RIE (45' X 134')	137.26
, a.	E 1/2 LIOT 13 SEVIER ADDITION 23'X120'XIRREGULAR 1215 1/2 EAST STONE	59.79	08509011605000 FARMER EARL DALE EY UX	LOT 19 GREENHOOD HOMES AUDITION 336 NEST ADAMS	184.12
	NE 1/4 OF SN 1/41 N 1/2 OF NE 1/41:NN 1/4 OF SE 1/41 S 1/2 OF NN 1/4 & NM 1/4 OF SN 1/4	1.269.30	09620031003400 FEDERICK MATTIE LUE	LOT 9 BLOCK 14 HALEY WEST END 204 COLLEGE 40' X 115'B	129.68
	LESS ROAD SII TZZN RZM NE 1/4 CF SE 1/4 EII TZZN RZM LESS ROAD	186.51	08510011100200 FINCHER CARLTON S ET UK	E 1/Z OF N 1/2 LOT 9 & N 1/2 LOT 7 & M 1/2 OF N 1/2 LOT 6 ELOCK D HILSON HARRIS ADDITION 1100' X 78') 514 PARSONS	218.72
	H 1/2 OF SE 1/4 SE 1/4 OF SH 1/4 S 1/2 OF NE 1/4 OF SH 1/4	610.95	OBSO9010400600 FINCHER HALLACE TODD	LOT 9 BLOCK 5 BOULEVARD ADD	331.49
, i. '	LESS ROAD 1 6 ACRES 812 T22N R2M		08510031601100 FINCHER HALLACE TODD	PART OF LOTS 2 3 & 4 BLOCK 4 DOUGLAS ADDITION 60 X 138	550.89
	NE 1/4 OF SM 1/4 S10 T22N R2M N 1/2 OF SE 1/4	181.04	10124010202600	111 EAST MARKEY LOT 19 LAKEVIEW ADDITION NO 2	1.111.31
	\$10 T22N R2M SE 1/4 DF SM 1/4	179.22	FIORANELLI EUGENE N ET U	EZ4 T19 RIE 205 GUAIL TRAIL	********
	PART OF LOTS A B 7 DESC IN DEED	200.58	FISK CECIL D EY UK	0.11 ACRE TRACT IN THE M 1/2 OF BE 1/4 OF SE 1/4 S13 T19 R1E BO' X 100'	222.21
	BOOK 113 PAGE 159 BLOCK 31 HC SHANE ADDITION 04-29-81 MB17-0485		10114022201900 FITZPATRICK ROXIE ET AL	LOT 13 LESS 20 FT OFF NEET END THEREOF BLOCK 76 MADISON JONES ADDITION	121.46
	PART OF LOTS 5 & 8 DESC IN DB 192 PAGE 184 BLOCK 53 HENRY ADDITION	229.02		717 4 721 BROAD STREET 30' X 150'	
•	48' X 138'	243.78	FITZPATRICK ROXIE ET AL	LOT 14 BLOCK 76 MADISON JONES ADDITION	55.89
•	M 1/2 LOTS 2 3 & 6 LESS 21' MIDE' OFF ENTIRE S/SIDE OF M 1/2 LOY 6 BLOCK 64 HENRY ADDITION 611 NEST HENRY		10114011700600 FLAGG CHARLEME D	LOT 7 BLOCK & LAMAR ADDITION 50' X 95' X IRREB 1200 JORDAN	61.12
	LOT 13 BLOCK 4 PEEL ADDITION	89.37	01020000000800 FLEMING CAROLINE	MICES HOMES SUBDIALISION	109.70
	ONE ACRE IN UNIT 10 TOWNES FARM SUBD DESC DB191 PG 797 LESS PART	338.91	01018000001000 FLEMING EDMARD 8 ET AL	A TRACT OF LAND IN SE CORNER OF SH 1/4 LYING SOUTH OF RAILROAD SIB T22N RIE	25.64
•	DESC IN DB 284 PG 306 S7 T21 RIM (104'S X 207' X 1RREG)	49.62	08509010809100 FLEMING HAYS &	LOT 14 MALLACE E JOHNSON SUBDIVISION NO 1 526 TAYLOR DRIVE 70' X 140'	270.32 •
	LOT V & 10 AND 20' OFF THE SOUTH SIDE OF LOT 6 AS DESC DB 62 PG 168 124 & 367 BLOCK 83 CONGRESS HEIGHTE TO THE HENRY ADD 110' X 138'	40.02	0:412040800200 FLEMING RUTHIE PERKINS	LOT 73 THIN LAKES EAST SUBDIV PART 1 304 VALLEY DRIVE	246.49
	LOTS 8.9. & 10 OFF S SIDE 5 AS DESC IN DEED BOOD 52 PAGES 148. 124. & 367 BLOCK 83 CONGRESS HEIGHTS TO THE HENRY ADDITION	344.70	1/114021900800 LOMERS CLARENCE	THAT PART OF LOT 12 AB DESC IN DEED BOOK 140 PAGE 163 -19 FT E & M X 47 FT N & B- BLOCK 62 MADISON JONES ADD 619 BROAD	74.63
	10-21-75 01930 312 LOT 4 SLOCK 10 GREER 2ND ADD 203 1/2 AL THOMAS	44.44	10114012801000 FLMCER JEFFERSON EDGAR LE	LOT 4 BLOCK 1 EASTLANN ADO 1012 BROAD STREET 43' X 97' X IRREG	<b>60.</b> 93
	LOT 15 AND 16 BLOCK 5 MAGNER SOUTHEAST ADDITION 1001 & 1003 PAYTON APTS.	92.32	OBS10011000300 FONDREN JOHN W ET UX	M 1/2 LOTS 11 & 12 & A STRIP OF LAND ON MEST SIDE OF E 1/2 OF LOTS 11 & 12 BLOCK E MILSON-	214.22





	MARRIS ADDITION 600 PARSONS		BREEHHOOD LUMBER CO	28 DESC IN DEED BOOK 162 PM 310 BLOCK 9 MADISON JONES AT 30' X 150'
04016000005900 FORD GERALD LESSEE	LOT 66 BRALEY CAMPSITE SUBDIVISION 816 TEIN RIE	93.12	08411032400300 GREENMOOD LUNDER CO	85 FT OFF EAST SIDE LOTS 1 2 BLOCK 1 HADISON JONES ADDITI
14815000000700 FOSTER CHARLES ET UN	A TRACT OF LAND LOCATED IN LOTE 23 & 26 MEST OF PUBLIC GRAVEL ROAD 815 T17 RZM	433.40	10114040701500	65' N 205' X IRREG LOT 27 BLOCK & MAGNER SOUTHE
08509031300100 FOUNTAIN FRED L III ET UN	LOT 1 BLOCK 1 OMEAL, COMMERCIAL ADDITION	413.93	GRIFFIN THOMAS ET AL	ADDITION 1025 RUSSELL
DESOPO1:400100 FRAISER SHARON H	LOT 1 BLOCK 17 BOXALEVARD ADDITION 100 H 190	333.29	OP419040701700 GUICE CLARENCE ET UN	LOT 23 BLOCK 2 MESTFIELD PLACE ADDITION 333 MITCHELL
08503032700400 FREEMAN JOHN HOMARD 111	201 MEBY CLEVELAND PART OF LOTS 1 & 2 BLOCK 12 BOULEVARD ADDITION	148.94	OBS10043001200 GULLEDGE LUCINDA	SOUTH 20 PT OF A SO FT STHIP OF LAND IN LOTS 5 & 4 BLOCK . DESC IN DEED BOOK 161 PAGE 4'
OPA19040203400 PREEMAN THEOLA ET UK	LOT 17 BLOCK 3 MESTFIELD PLACE ADDITION 332 MITCHELL	246.62	06522000000600	JOHNSON BURVEY ADDITION 316 STEPHENS
08308040101600 FRISON JOSEPHINE	LOT 16 BROWNING SUBDIVISION	313.12	GUNSO HUNTENG CLUB INC	DB 247 PG 124 (LEES RR 1.4 ACRES) S22 Y20 Rtg
08401010800500 GABBERT PHILLIP M ET UK	76 04'X 218 19'X IRR	365,66	08411030800500 HADDON NORA B	LOT 10 BLOCK 2 BIRCHHOOD ADDITION 707 ELIZABETN
G8411031300600 GALEREATH JAMES JR	23 1/3 FT N & S X 150 FT E & M IN LOT 15 DESC IN DEED BOOK 96	48.41	10114041401400 MAINES TERRY N	LOT 11 BLOCK 15 HAGNER BOUTHEAST ADDITION
	PAGE 197 BLOCK 4 MADISON JONES ADDITION		06317000001100 HALEY CHARLES H EY LDL	A TRACT OF LAND IN THE ME COL OF THE SE 1/4 LYING EAST OF GRAVEL ROAD S17 T20 R2E
09619010500700 GARGLE CLAUZEL ET UX	PIS HORSON STREET	225,81	14815000000400 HALL O D ET LIX	A TRACT OF LAND LOCATED IN LA
GARDNER PERCY A 10015014101500	LOT 5 BLOCK 3 MITTINGTON ADD 25 X 100 LOTS 3 & 4 BLOCK 3 MITTINGTON	16.33	*************	LOT 5 RIVERSIDE HEIGHTS
DARDNER PERCY A	ADDITION 117 MEST STONE		MANILTON JONES S	MO Z ALTA VISTA
10015011100900 GARDNER PERCY MINGFIELD	80 FT OFF SOUTH END LOT 7 BLOCK 29 HENRY ADDITION 222 & 224 HEST NCLAURIN	300.07	13336041200900 HARROND MALTER ET UK 06510020800200	BLOCK U VILLAGE OF MORGAN  LOT 6 BLOCK 14 BOLLEVARD ADD
10015011500300 GARDNER PERCY MINGFIELD	45' X 75' OFF NEST SIDE OF NORTH END OF LOT 2 DESC IN DB 90 PG 344 BLOCK 8 NC SHANE ADDITION	111.59	MANNONS ROBERT ALLAN ETUK	205 EAST MONROE
10015012800500 GARDHER PERCY MINOFIELD	200 EAST MCLAURIN LOT 12 BLOCK 20 MC SHANE ADDITION	45,34	10015013701000 HAMPILTON DAISY B	LOTS 17-19 BLOCK 7 MAINTINGTON ADDITION 434 MEST STONE 97' K 100'
10015012800600	101 EAST TAFT LOT 11 BLOCK 20 HC SHAME	74.08	10114012701000 HARPTON DOROTHY ET AL	12-15-72 0181 ( LOT 13 BLOCK 1 EASTLANN ADDIT
GARDNER PERCY MINGFIELD	ADDITION 103 EAST TAFT LOTS 9 & 10 BLOCK 20 MC SHAME	168.42	10124011001200 MARRICK LEE F 111 ET UN	1200 BROAD STREET LOT 154 LAKEVIEW ADDITION #4 90' N 140'
GARDNER PERCY MINGFIELD	ADDITION 105 EAST TAPT		04016000002500, HANSON JAMES CLIFTON ETUN	LOT Z6 BRALEY CAMPBITE SUBDIVISION S16 TZIN R1E
10015021701000 GARDNER PERCY MINGFIELD	29' OFF MEST END OF A LOT 67' N a S N 100' E & M IN LOT 22 BLOCK 8 HENRY ADDITION 25' X 57'	19,93	09608010100800 MARPER LEASING SERV INC	LOT 8 BLOCK 9 FRAISER COMMERCIAL ADDITION 600 TALLLAMATCHIE
10015021701100 GARDNER PERCY WINGFIELD	60' OFF MEST END LOT 22 DESC IN DB 88 PG 152 BLOCK 8 MENRY ADDITION 716 REAR MOMARD	181,05	00509011405100 HARRELL DANNY L ET UK	LOT 18 GREENHOOD HOMES ADDI: 334 MEST ADAMS 50' X 176'
10114021601300 GARDNER PERCY MINGFIELD	60' X 67'	254,64	08510041700300 MARRELL MARQUITA	LOT 2 BLOCK 9 MC MEILL ADDIS
10114021601400 BARDHER PERCY HINDFIELD	BLOCK 53 MADISON JONES ADDITION 25' OFF MEST END LOT 4 BLOCK 53 MADISON JONES ADDITION	70.24	08510043001500 HARRELL MARQUITA	LOT 9 LESS 60 PT OFF NORTH EN BLOCK 2 JOHNSON SURVEY ADDIT:
10114021401500 GARDNER PERCY WINGFIELD	616 REAR AVE I LOT 3 BLOCK 63 MADISON JONES ADDITION	482.14	06510043001600	50' K 100' 209 YOUNS ' 50' OFF NORTH END LOT 9 BLOCI
10015021700310	410-412-414 A.B & C AVE [ M 1/2 LOT 21 LESS 42' OFF MORTH	48.49	HARRELL MARQUITA	JOHNSON SURVEY ADDITION 50' X 60' 207 YOLNG REAR
GARDNER RUTH LANG 08411020200120	END BLOCK 8 HENRY ADDITION 723 R FULTON A PARCEL OF LAND 125' X 90'	··.	09619040801300 MARRIES RICHARD ET UK	LOT 7 BLOCK 2 KIMBROUGH HEST END ADDITION
GASTON CARTER III	BITUATED IN MI/2 OF MM 1/4 S11 T19 R1E 125' X 90	41.84	09420031200500 MARRIES RICHARD ET UN	LOT 4 BLOCK 4 MALEY NEST END ADDITION 50' X 140'
08411040501700 GASTON PATRICIA J ET AL	LOT 42 GREEN ACRES SUSDIVISION 414 KINNEY STREET	512.62	10632010200100 HARRIS ANNIE LEE	A PARCEL OF LAND SITUATED IN 1-A DESC IN DB 246 PG 616 RI: SUN ADD NO 1
07619010401500 GASTON TOWNY LEE ET LIX	LOT 6 PARK SUBD NO 1 S19 T19 RIM 203 JEFFERIES	226.90	09419040100000	30' X 48' LOT 8 & 15 PT OFP MEST SIDE LOT 4 RUTH TOLLIVER SINS
08412040300200 BATLIN ELLA H	LOT 109 THIM LAKES EAST SUB PART NO 3 2801 THIM LAKE BLLVD	246.48	HARRIS CLEMNIE 6	ADDITION 106 JEFFRIEB ST.:
08509011901400 GATLIN JASON	MEST 1/2 LOT 10 BLOCK 1 MEST ADAMS ADDITION	161.71	OP420030306700 MARRIS DORIS MALKER ETAL	LOTS 3,4 5 & 4 BLOCK 9
10015010300200 GEE JENNIE MAE ET AL	(50' H 200') 339 MEST ADAMS  LOT 1 LESS 7 FT OFF MORTH END BLOCK 21 MEMBY ADDITION	92.41	10114020303100 HARRIS HENRY D	LOTS 29 & 31 BLOCK 1 NICHOL! ADD 504 ELM STREET
10015011700900 .	DIG AVE F .  LOT B BLOCK Z MC SHAME ADDITION	177.38	10114012901200   MARRIS ISRAEL ET LDC	LOT 29 BLOCK 1 EASTLANN ADDITION 1010 EASTLANN
GEE JENNIE MAE ET AL	125 HEST HOLAURIN	-		he er

- du				
GEE MARY FLENING ET VIR	4.4 ACRES SITUATED IN THE SE 1 OF SE 1/4 DESC, IN DD 187, ER 40	74 44.90 III	AARTS J C	RIBING SUN ADDITION NO 2 211 MESTERN CIRCLE
01016000000900 GEE MARY FLEMING ET VIR	3.7 ACRES IN S 1/2 OF SE 1/4 DESC IN DB 197 PG 740 . S18 T22 RIE (LESS ROAD)	11.74	08411030300100 HARRIS JERRY	LOT 48 LESS & EXCEPT 12 1, OFF MEST END THEREOF BLOCK GREER SUBDIVISION TO MADISI JONES ADDITION 110 MINCHESTER
GEE MARY FLEMING ET VIR	LOTE 1 & 2 SIP YZZ RIE LESS ROAD	458.83	08411030300200	50' X 143'
09619010501400 G1950N MANUEL JR ET LDK	LOT 21 PARK SUBD NO 2 927 HOBSON STREET	364.09	HARRIS JERRY	OFF MEST END THEREOF AS DESCRIBED IN DEED BOOK 130 225 BLOCK 34 GREER SUUDIVI:
12420040400700 GILBERT ROSE BROWN	(DAVIS NELA ESTATE) M 1/2 OF S 1/2 LOT 12 BLOCK 11 VARDAMAN ADDITION	52.42		TO MADISON JONES ADDITION 50' X 143'
OSSICOSSICOS ON THE STATE OF TH	* EOT 13 LESS 85 PT OFF NORTH ENE BLOCK 17 HOMARD ADDITION	D 400.76	08230000000900 HARRIS JERRY M	A PARCEL OF LAND IN SW 1/4 NE 1/4 (100 X 225) S30 T20
07332000000100 GILLILAND E L JR	AUL E 1/2 OF SEC 32 LYING EAST OF PUBLIC GRAVEL ROAD	T 196.69	08509011602700 HARRIS JERRY M ET UK 09619010400100	LOT 34 GREENHOOD HOMES ADDI 353 HEST MONROE
07433000000600	\$32 T21 R2M LESS ROAD E 1/2 OF NM 1/4 \$33 T20 R2M	190.79	HARRIS JOHNNY JR ET UN 08411040401500	LOT 2 PARK SUBD NO 1 S19 T1 407 BIRCH STREET
07433000000800	SH 1/4 OF NH 1/4 S33 T20 R2M	96.74	HARRIS KENNETH N	60 FT OFF EAST SIDE LOT 15 BLOCK 1 ROSEMOOD ADDITION 1912 GRENADA BLVD
GILLILAND E L JR 07433000000900 GILLILAND E L JR	SN 1/4 833 T20 R2N	283,13	08411040401600 HARRIS KENNETH M	LOT 15 LESS 40 FT OFF EAST SIDE THEREOF BLOCK 1 DESC 11 DEED BOOK 155 PAGE 137 ROSEMOOD ADDITION
09620010401600 GILLILAND E L JR ET LIK	LOTS 10 AND 11 AND A STRIP OF LAND DEEC IN DB 148 PAGE 93 BLOCK 40 HALEY ADDITION	165.91	V8308030101300 HARRIS LIZZIE CARPENTER	1710 GRENADA SLVD 1 76 ACRES IN E1/2 OF SE 1/- DESC IN DEED BOOK 94 PAGE 31
00308040103100	401 MEELER LOT 31 BROWNING SUBDIVISION	272.67	10632030802400	SS TIP RZE LOT 4 LESS 0.05 ACRE IN SM
GIVENS CHARLES & 08309040104500 GIVENS DOROTHY	PHASE I LOT 45 BROWNING SUBDIVISION PHASE 1	296.48	HARRIS COVETY	CORNER TO USA DESC IN DR 274 PG 44 RISING SUN ADDITION NO 80' X 102' X 1RREG
08411020201100 GLASS JESSIE JR ET UK	4345 KING CIRCLE  LOT 3 SITUATED IN THE NM 1/4 SII TIP RIE	296.37	09619040202900 HARRIS MARY OLA	LOT 22 BLOCK 3 MESTFIELD PLACE ADDITION 342 MITCHELL
10220010201700	RT Z BOX 241 GREENHOOD LOT 18 FAIRFIELD ADDITION \$20	71 242.05	09420030305800 HARRIS ROSETTA N	LOTS 1 & 2 BLOCK 9 HALEY HE
900DN1GHT TOPHY L &	RZE 109 SYCAMORE ST GREENHOOD. I A PARCEL OF LAND CONTAINING ALI	<b>168</b>	09917011200300 HARVEY B J JR	LOT 4 BLOCK 3 ZOA ADDITION BO' X 150'
GOSS CHARLES K	OF LOT 11 & PART OF LOTS 10 & 1 OF THE GERSON SUBDIVISION IN H 1/2 OF NE 1/4 S12 T19N RIN	1773.21	01020000002200 HAMCINS BENJAMIN F	62.8 x 130. HITER HOMES ENBBIAISION
08412031000600 GOSS CLIFTON	LOT 8 LYING MEST OF HIGHWAY FAIRHAVEN ADDITION 90' X 250' X IRREG	139.00	010Z0000002500 HANKINS MEHENIAH ET UK	HILES HONES SUBDIVISION
10113040100310 9055 DEERA F	A TRACT OF LAND IN THE NE 1/4 ( THE SE 1/4 DESC AS TRACTS 1+ 1)	or 427.23	10016012002100 HANKINS ROSE ALICE	43 FT OFF NORTH END LOT 33 BLOCK 6 MC SHANE ADDITION
10015014402800	& V AND DESC IN DR 267 PG 129 S13 T19 RIE 50 FT NAS X 60 FT ESH IN LOT	46.31	HAYDEN MC KINLEY ET LIK	4 PT OFF MEBT END LOT 6. ALL LOT 6 8 16 FT OFF EAST SIDE L T DESC IN DEED BOOK 94 PAGE : BLOCK 10 MC SMANE ADDITION 302 & 306 BROAD 302 & 306 BROAD
GOSS TRAVIS	11 BLOCK 40 HENRY ADD		09917011301000	1075 5 4 4 H 00V 4 704 APOLT
10015014602900 GOSS TRAVIS	LOT 10 LESS 30° OFF MEST END SOLD STATE HIGHWAY CONTISSION DESC IN DEED BOOK 150 PAGE 232 BLOCK 40 HENRY ADDITION	623.02	HAVE ARCHIE TRUST ESTATE	100' X 150' 2237 TAFT; AVE LOT 13 BLOCK 5 MAGNER ADDITIC
08510021000300	LOT 9 BLOCK 2 LORE ADDITION	244.45	HEINRICH JULIE J 10114020900600	1202 MEST PRESIDENT NORTH 1/2 LOT B BLOCK 6
GRAGSON KEITH A ET UK OBSIO043900900 GRAHAM PATSY	96' X 190' A PARCEL OF LAND IN LOT 4 BLOCK 26 DOUGLAS ADD DESC IN	401.47	HEMPHILL LOUIS 10114021000200	PEEBLES ADDITION SO' X 70' 304 ELM STREET. A PART OF LOTS 2 & 3 DESC IN
09420041200200	DB 190 PAGE 478 (MAAMON & CLA) DB 190 PAGE 478 (MAAMON & CLA) DB 190 PAGE 478 (MAAMON & CLA)	121.30	HENPHILL LOUIS	206 PAGE 472 BLOCK 7 PEEBLES ADDITION 0 318 A.B & C ASM STREET
GRANT JOHN H	1TTA BEINA 26' X 138' A 0.26 ACRE TRACT OF LAND BEIN		HEMPHILL LOUIS ET AL	LOT. 14 BARRENTINE & MCCAIN ADDITION 419 BARRENTIME
GREEN JOE B	PART OF THE FORMER R B SCHLATES SCHOOL PROPERTY IN SE 1/4 S36 T18 RZM (100' X 125')		LOZZO040201000 HEMPHILL RICHARD SR ESY	THE NORTH 5 ACRES IN THE N 1/ OF M 1/2 OF E 1/2 OF M 1/2 OF SE 1/4 S20 T19 RZE
10124040104400. GREENVILLE LER CO	A PARCEL OF LAND SOUTH OF LOT ( LAKEVIEW BUBDIVIBION NO 3		10220040201010 MEMPHILL, RICHARD ER EST	THE SOUTH 2 ACRES IN THE N 1/ OF N 1/2 OF E 1/2 OF N 1/2 OF SE 1/4 SZO T19N R2E
10124040104400 GREENVILLE LUMBER CO	A PARCEL OF LAND SOUTH OF LOT 124 LAKEVIEW SUB # 4	107.92	10114022800700 MEMPHILL RONALD LEE	LOT 11 LESS 10' OFF FAST FWD
OBSO9010300600 GREENHOOD LEFLORE REALTY	LOTS IS & 16 PILLUPS ADDITION	2.010.44		THERBOF & S 1/2 LOT 10 LESS 1 OFF EAST END THEREOF BLOCK 5 MADISON-JONES ADDITION 717 AVE 1 &
08411032300100 GREENHOOD LUMBER CO	67 FT OFF MEST SIDE LOT 27 & 67 FT OFF MEST BIDE LOT 26 SOU OF C & G'RR BLOCK P MADISON JONES ADDITION	127.68 TH	10018041000700 HENDERSON IRENE	LOT Y BLOCK 22 INSTTINGTON ADDITION
08411032300200	1003 CARROLLTON AVE 47' X 204' PART OF LOTS 28:24 & 27 DESC 1	N 371.47	10015014201100 MENDERSON TREMS ESTATE	LOT 10 AND 8 FEET OFF MEST SIDE LOT 9 BLOCK 2 MHITTINGTON ADDITION
GREENHOOD LIMBER CO	1018 CARROLLTON AVE 1019 CARROLLTON AVE 1019 CARROLLTON AVE		10015014201300 MENDERSON IRENE ESTATE	203 EAST STONE  LOT 8 BLOCK 2 MHITTINGTON ADDITION 207 EAST STONE
08411032300300 GREENHOOD LURGER CO	DO FT OFF MEST SIDE LOT 28 DES IN DS 65 PG 101 BLOCK 9 MADISON JONES ADDITION DO'N 150'	£ 24.00	DEPOSOCOCOCOCOCOCOCOCOCOCOCOCOCOCOCOCOCOCO	64 ACRE SITUATED IN UNIT 17 88 T21 RIM 140' X 200'
08411032300400	30 FT X 180 FT IN MIDDLE LOT	24,00	10220010400400 HENDERSON ICC	SH 1/4 OF HE 1/4 820 TISH R2E





## Commonwealth, Greenwood, Miss., Friday, August 19, 1994—Page 15

ESC IN DEED BOOK 162 PAGE BLOCK 9 HADISON JONES AND  T OPP EAST SIDE LOTS 1 & 4 K 1 MADISON JONES ADDITION K 2001 X IRRES  27 BLOCK 6 MAGNER SOUTHEAST TION RUSSELL 29 BLOCK 2 18 LOCK 2 18 LOCK 2 18 LOCK 6 MAGNER SOUTHEAST TION HITCHELL 18 OPT OF A CO FT ETRIP NO IN LOTS 0 & 4 BLOCK 2 IN OEZO BOOK 161 PAGE 45 ON SURVEY ADDITION TO PO 124 TO PO 1	62.28 461.50 226.34 27.81 313.47	02708000000300 MEMORESON MAYNE  10018021100500 MEMORIX JOHNNY  18829040400100 MEMORY LEE ROY ET UX  08510042902100 MEMORY MILLIE  08411030200210 MEMORY MILLIE  04931030400200 MEMORY MILLIAM R ET UX	I ACRE SITUATED IN NE 1/4 OF THE ON 1/4 DESC IN DEED BOOK 190 PAGE 140 ES TZI RIM  LOT 4 BLOCK 71 MENRY ADDITION 600 MEST HENRY  11-02-T7 O200-0110 LOT 1 DESC IN DEED BOOK 92 PAGE 291 BLOCK 1 SMIFTONN & PAGT DEEC IN DB 234 PAG 264 8-29-19-2M  PART LOTS 1 Z & 3 BLOCK 3 JOHNSON SERVEY ADDITION 32B STEPMENS A TRACT OF LAND IN M1/2 LOT 19 OREHADA BL-VO ADD 82" N 94" LOTS 3 & 4 BLOCK 7 LANE ADDITION	49,46 156,04 348,02 96,99 4,34
K I MADISON JONES ADDITION  K 205 X IRREG  27 BLOCK & MAGNER SOUTHEAST  TIELD PLACE ADDITION  HITCHELL  12 BLOCK 2  HO DET OF A SO FT STRIP  NO IN LOTS 6 & 6 BLOCK 2  HO DEED GOOK 161 PAGE 45  TOP SULVEY ADDITION  HEPHENS  DO FON 1/4 LESS PART DESC IN  17 PO 124  18 RI 1.4 ACRES  20 RIGGOOK 2 SIRCHMOOD  TOR  LIZABETH	451.50 225.34 39.81	MENDRIX JOHNNY 16829040400100 MENRY LEE RDY ET UX 08510042902100 MENRY MILLIE 08411030200210 MENRY MILLIE 04931030400200 MENSON MILLIAM R ET UX	LOT 4 BLOCK 71 MEMRY ADDITION 600 MEST MEMRY  11-02-77	348,02 96.99
27 BLOCK & MAGNER SOUTHEAST TION THE STATE OF THE SOUTHEAST 23 BLOCK 2 18 BLOCK 2 18 BLOCK 2 18 CONTROL OF THE SOUTHEAST 18 CONTROL OF THE SOUTHEAST 18 CONTROL OF THE SOUTHEAST 18 CONTROL OF THE SOUTHEAST 18 CONTROL OF THE SOUTHEAST 18 CONTROL OF THE SOUTHEAST 19 CONTROL OF THE SOUTHEAST 20 RIGHT OF THE SOUTHEAST 20 RIGHT OF THE SOUTHEAST 20 RIGHT OF THE SOUTHEAST 20 RIGHT OF THE SOUTHEAST 21 CONTROL OF THE SOUTHEAST 21 CONTROL OF THE SOUTHEAST 21 CONTROL OF THE SOUTHEAST 22 CONTROL OF THE SOUTHEAST 23 CONTROL OF THE SOUTHEAST 24 CONTROL OF THE SOUTHEAST 25 CONTROL OF THE SOUTHEAST 26 CONTROL OF THE SOUTHEAST 27 CONTROL OF THE SOUTHEAST 28 CONTROL OF THE SOUTHEAST 28 CONTROL OF THE SOUTHEAST 29 CONTROL OF THE SOUTHEAST 29 CONTROL OF THE SOUTHEAST 29 CONTROL OF THE SOUTHEAST 20 CONTROL OTHER OF THE SOUTHEAST 20 CONTROL OTHER	220.34 39.81 313.47	MENRY LEE ROY ET UX  08510042902100 MENRY MILLIE  08411030200210 MENSON GEORGIA MARIE ETAL  04931030400200 MENSON MILLIAM R ET UX	11-02-77  LOY 1 DEED IN DEED BOOK 92 PAGE 291 BLOCK 1 SMIFTOWN & PART DEEC IN DO 234 PAG 266 B-29-19-2M  PART LOTS 1 2 8 3 BLOCK 3  JOHNSON SLRVEY ADDITION 325 STEPMENS  A TRACT OF LAND IN NI/2 LOT 19  GREWADA BL-VO ADD 82' N 84'  LOTS 3 8 4 BLOCK 7 LANE ADDITION	96.99
TICLD PLACE ADDITION ITCHELL I 20 PT OF A CO FT ETRIP IND IN LOTS 5 & 6 BLOCK 2 IN OECO GOOK 16: PAGC 46 ON CLAVEY ADDITION TEPPERS OF EN 1/4 LESS PART DESC IN 7 PG 124 PR 1.4 ACRES) 20 RIG O BLOCK 2 SIRCHMODD 1.00 1.14 BLOCK 15 MAGNER	39.81 313.47	MENSON MILLIAN R ET LON	PART LOTS 1 2 & 3 BLOCK 3 JOHNSON SERVEY ADDITION 325 STEPMENS A TRACT OF LAND IN N1/2 LOT 19 GRENADA BLOV ADD 82' N 84' LOTS 3 & 4 BLOCK 7 LANE ADDITION	4.34
IND IN LOTS 6 & 6 BLOCK 2 IN DEED BOOK 161 PAGE 45 IND ELBWAYEY ADDITION ITEPHEMS OF EN 1/4 LESS PART DESC IN 7 PG 124 RR 1.4 ACRES) 20 RIG 10 BLOCK 2 BIRCHMODD 1100 111 BLOCK 15 MAGNES	313.47	MENSON GEORGIA MARIE ETAL 04931030400200 MENSON MILLIAM R ET LX	A TRACT OF LAND IN MI/2 LOT 19 GRENADA BLVD ADD 82 X 84* LOTS 3 & 4 BLOCK 7 LANE ADDITION	
OF SN 1/4 LESS PART DESC IN 17 PO 124 FRR 1.4 ACRES) 20 RIG 10 BLOCK 2 BIRCHMOOD 10N 1.1ZABETN	STALM SAMPA SAMPA	HENSON HILLIAN R ET UK	ADDITION	234.94
20 RIG 10 BLOCK 2 BIRCHMODD 11 BLOCK 15 MAGNER	336.44	04831020001905	100 X 140	
11 BLOCK IS HAGNER		04931020001200 HEY DAVID L ET UX	40 FT N & S X 80 FT E & M EDUTH OF RAILROAD AND NORTH OF MC MITT LAKE DESC IN DB 114 PG 626 AND DB 117 PG 64 IRREG TRACTS TO	119.16
	57.66	5 a, ++	SCHLATER (40' X 80') 831 TZ1 1E	*
EAST ADDITION ICT OF LAND IN THE NE CORNER	106.74	09917011101400 HICKS MARY ANN ET AL	LOTS 6 & 7 BLOCK 4 ZOA ADDITION 100 K 160 2113 SHERMAN	67.84
L ROAD B17 T20 R2E	49.45	10533030802200 HILL BOBBY ET AL	LOT & RISING SUN ADDITION NO 4A	90.44
OF PUBLIC GRAVEL ROAD 117 R2M	•	OSSICOLISOZNO HILL J B ET UM	THAY PART OF LOTS 2 & 3 GESC IN DEED BOOK 146 PAGE 846 RIVERSIDE ADDITION 76 X 126 X IRREQ	140.79
(91' X IRREG ALTA VISTA (OFF MEST RIDE LOT 12	46.36	09917011100800 MILL BADIE	LOTS 15 & 16 LESS 50 FT OFF MEST END BLOCK 4 ZDA ADDITION 2100 MEST TAFT AVE	163.92
BLOCK 14 BOLLEVARD ADD	262.88	07917011101100 HILL SADIE MAE	100' X 161' X TRREQ  LOT 1 LESS PART DESC IN DB 142 PAGE 267 BLOCK 4 ZOA ADDITION 400 COMMON	106.47
17-19 BLOCK 7 INGTON ADDITION EST STONE	234.68	09620031202500 HIMES CLAUDETTE B	50' X 65' 12-17-73 0104 0512 LOTS 20 & 21 BLOCK & HALEY MEST END	467.84
5-72 0181 0179 3 BLOCK 1 EASTLANN ADDITION	203.11	10124020300900 HOBGOOD GENE E ET LIK	LOT 9 GLENDALE SUIDS BADT NO. 1	299.33
54 LAKEVIEW ADDITION #4 :	437.78	08401040400100 M080000 SORDOM F ST AL	A PARCEL OF LAND DESC AS LOT 1	390.42
VISION SIG TZIM RIE	232.29	08401040400700	8 1/2 SI TI9N RIE A PARCEL OF LAND DESC AS LOT 2	494.42
ERCIAL ADDITION	862.41	HOBGOOD GORDON E ET AL.	IN S 1/2 S1 T19N ALE	440.57
10 GREENOOD HOMES ADDITION	296.07	HOBSOOD GORDON E ET AL	67' X 188' X TRREG	•
S BLOCK 3 HC NEILL ADDITION	112.93	10124020302100 H080000 SORDON E ET AL	LOT 21 GLENDALE SUBDIVISION #1 165 H 165 H 1230 GLENDALE .	288.74
( 120' 405 PELICAN D LESS 60 EY OFF MORTH FUR	159.19	10124030101000 H09G00D BORDON E ET AL	LOT 123 GLENDALE SUBD PART NO 1 75' X 125' 2604 NURPHREE DRIVE	437.69
C 2 JOHNSON SURVEY ADDITION	•	08510033400710 H08G00D GORDON E ET LDI	N1/2 OF LOT 7 BLOCK 72 HENRY ADD	404,15
ON SURVEY ADDITION	70.84	10124010604000 HORGOOD GORDON E EY UX	LOT 92 LAKEVIEM ADDITION NO 3 111 CANARY COVE 107' N 180'	450.69
BLOCK 2 KINBROUGH MEST	626.43	10124020205800 MOBGOOD GORDON E ET UX	LOT 55 GLENDALE SUED PART NO 1 130' X 129' X IRRES	443.11
TION .	167.40	10124020205900 HOSGOOD GORDON E ET UK	LOT 56 GLENDALE SUDDIVISION PART 1 (130' X 125' X IRREG) 1251 GLENDALE CIRCLE	298.1Z
MEC IN DB 246 PG 616 RISING	356.41	10124020300800 H080000 BORDON E ET LIX	LOT 8 GLENDALE SUBD PART NO 1 76' X 148' X IRRES 1254 GLENDALE	75.67
S & 15 FT OFF MEST SIDE RUTH TOLLIVER SIMS	314.10	10124020302300 MORROOD GORDON E ET UK	LOT 23 GLENDALE SUBDIVISION PART NO 1 (66' X 177' X 1RREG) 1226 GLENDALE CIRCLE	616.13
3 4 5 8 6 BLOCK 9	305.60	10124020302400 HDBGOOD BORDON E ET UN	LOT 24 GLENDALE SUDDIVISION #1 66' K 246' K 1RREG 1224 GLENDALE CIRCLE	509.43
27 & 31 BLOCK 1 MICHOLS	107.66	10124030100900 . MOBGOOD GORDON'E ET UR	LOT 122 GLENDALE SUED PART NO 1 2406 BURPHREE DRIVE 76' X 125'	272.85
29 BLOCK 1 EASTLANN	74.71	10124030402900 MOSGOOD SORDON E ET LIK	LOT 13 BURNS ESTATES SUBDIVISION 301 ORCHARD	783.04
	EST 1/4 LYING EAST OF L. ROAD BIT 720 RZE L. ROAD BIT 720 RZE L. ROAD BIT 720 RZE L. ROAD BIT 720 RZE L. ROAD BIT 720 RZE L. ROAD BIT 720 RZE SILVERSIDE LOT 12 C. OF PLUBLIC GRAVEL ROAD L. ROAD BIT REE L. ROAD BIT REE L. ROAD BIT ROAD L. ROAD L. ROAD BIT ROAD L. ROAD BIT ROAD L. ROAD BIT ROAD L. ROAD BIT ROAD L. ROAD BIT ROAD L. ROAD BIT ROAD L. ROAD BIT ROAD L. ROAD BIT ROAD L. ROAD BIT ROAD L. ROAD BIT ROAD L. ROAD BIT ROAD L. ROAD BIT ROAD L. ROAD BIT ROAD L. ROAD BIT ROAD L. ROAD BIT ROAD L	## SET /4 LYING EAST OF L. ROAD BIT YE ROAD STORY LINGUIS CONTROL OF PUBLIC GRAVEL ROAD BIT REM 1971 K ROA	### SET /4 LYING EAST OF LAND LOCATED IN LOT 2 OF PUBLIC GRAVEL ROAD  ### PUBL	### 25 C PAT A LYING EAST OF ### 25 C PAT A LANGE DETAILS NO 25 C PAT A LANGE DETAILS


596					
1 4.5	RISING SUN ADDITION NO 2 211 MESTERN CIRCLE	101.=0	<del></del>	48' X 131' X JAREG	
	LOT 46 LESS & EXCEPT 12 1/2 FT OFF MEST END THEREOF BLOCK 34 GREER SUBDIVISION TO MADISON	238,70	10533030500300 H0BGOOD GORDON E ET UK	LOT 55 RISING SUN ADDITION #4 201 RUCKER CIRCLE 87' X 127' X IRREG	465.34
·	JONES ADDITION 110 MINCHESTER 50' X 143'	•	OSSIGNITION OF THE PROPERTY OF	LOT 5 AND W 1/2 LOT 3 BLOCK J WILSON-MARSIS ADDITION 516 CROCKETT 75' X 180'	244.01
	LOT 44 LESS & EXCEPT 12 1/2 FT OFF MEST END THEREOF AS DESCRIBED IN DEED BOOK 138 PAGE 275 BLOCK 34 GREER SUDDIVISION TO MADISON JONES ADDITION 50' X 143'	134.22	OB510011600300 HODGES JACK R SR ET UX	LOT 7 BLOCK J MILSON-HARRIS ADDITION 504 CROCKETT 50' X 150'	197.81
	A PARCEL OF LAND IN SM 1/4 OF NE 1/4 (100 X 225) \$30 T20 RZE	412.64	14924000000900 HOLEMAN DOUGLAS M	1 24 ACRE SITUATED IN NE 1/4 OF SE 1/4 S24 T17 R2M LESS ROAD	716.49
unt	LOT 34 BREENHOOD HOMES ADDITION 353 NEST MONROE	170.33	08308040002200 HOLLIDAY ANDREN JOE ET AL	A PARCEL OF LAND SITUATED IN THE H 1/2 OF SE 1/4 SOUTH OF RR SB T19 R2E	102.07
TUX	LOT 2 PARK SUBD NO 1 S19 T19 R1M 407 BIRCH STREET 60 FT OFF EAST SIDE LOT 18	58.30 95.90	04931030400100 HOLLIMAN DAVID M	A LOT ON FORMER RAILROAD DEPOT GROUNDS IN SM 1/4 (OLD FILLING STATION LOT) IRREGULAR TRACTS	48.90
4.3	BLOCK I ROSEHOOD ADDITION 1912 GRENADA BLVD LOT 15 LESS 60 FT OFF EAST	*	04931030400600	TO SCHLATER SSI T21 RIN 50'S X 140'S X IRREG	299.21
	SIDE THEREOF BLOCK I DESC IN DEED BOOK 165 PASE 137 ROSEHOOD ADDITION 1910 GRENADA SLVD	5,48	HOLLIMAN DAVID N	RE CORRER OF THE LANDS APPEARING AS THE STATION GROUNDS OF THE LANE ADDITION TO SCHLATER AS DESC IN DB 158 PG 69 IRREG TRACTS TO SCHLATER	299.21
ENTER	1 76 ACRES IN E1/2 OF SE 1/4 DESC IN DEED BOOK 94 PAGE 316 SB 719 RZE	13.70	13336040400400 HOLLIMAN Y L	60' X 110' 25' OFF SOUTH END OF NORTH 50' LOTS 5 & 6 BLOCK 7 MARTIN ADD	12.72
	LOT 4 LESS 0.05 ACRE IN SM CURNER TO USA DESC IN DR 276 PG 44 RISING SUN ADDITION NO 4A	39.43	08510042500300 HOLMAN SOLOMAN	LOT 7 AND 16FT OFF NORTH SIDE LOT 10 BLOCK 16 DOUGLAS AUDITION	664.34
	90' X 102' X 1RRES LOT 22 BLOCK 3 MESTFIELD PLACE ADDITION 342 NITCHELL	222.30	10015010400800 HOLMES LANRENCE EDMARD E	02-06-73 MB13-0283 11-27-74 MB14-0229 LOT II LESS 50 FT OFF EAST END BLOCK 27 MENRY ADDITION 321 AVE	81.49
	LOTS 1 & 2 BLOCK 9 HALEY MEST	62.56	10015010600900 HOLMES LAWRENCE EDNARD E	02-06-73 MB13-0283 12-27-74 MB14-0229	55.68
	FOT 4 BLOCK 3 ZOA ADDITION	169.82		50 FT OFF EAST END LOT 11 ELOCK 27 HENRY ADDITION	
	LOT 18 SHORES SUBDIVISION BS'S X 130°	264.37	08509011901400 HONY JOHN CHARLES	04-19-74 0186-0295 MI/2 LOT 9 BLOCK 1 MEST ADAMS ADDITION 335 MEST ADAMS	152.49
UX.	MILES HOMES SUBDIVISION 43 PT OFF NORTH END LOT 33	296.21 17.32	00104000000700 HOOPER THEODA ET UX	PART OF UNITS 23 & 24 AND ALL THE SM 1/4 OF SE 1/4 NORTH OF QUIVER RIVER S& 722 R2M	234.23
ux .	BLOCK 6 MC SHANE ADDITION  4 FT OFF MEST END LOT 6. ALL LOT 6 B 16 FT OFF EAST SIDE LOT	79.37	00106000001000 HOOPER THEODA ET UN	PART OF UNIT 23 & PART OS SE 1/4 OF SE 1/4 NORTH OF GUIVER RIVER S6 T22 R2M	176.30
<b>-</b>	T DESC IN DEED BOOK 94 PAGE 240 BLOCK 10 NC SMANE ADDITION 302 & 304 BROAD LOTS 5 & 6 BLOCK 6 ZOA ADDITION	148.78	08510043300400 HOOVER SYLVESTER ET LIX	LESS ROAD  N 1/2 LOT 3 AS DESC IN DB 89 PBS 233 & 236 ELOCK B JOHNSON SURVEY ADDITION	152.28
STATE	100' X 180' 2237 TAFT; AVE	140.75	10528010102100 HOOVER SYLVESTER ET UX	214 YOUNG STREET LOT 16 LONG ACRE ESTATES	384.72
	LOT 13 BLOCK 5 MAGNER ADDITION 1202 MEST PRESIDENT NORTH 1/2 LOT 5 BLOCK 6	274.68 98.42	10015014900800 HORTON ELDKED	A LOT 55 FT X 85 FT SITUATED IN LOT 24 BLOCK 9 HENRY ADDITION 55' X 85'	510.45
	PEEBLES ADDITION 50' X 70' 304 ELM STREET A PART OF LOTS 2 & 3 DESC IN DB	38.33	10018014900900 HORTON ELDRED	PART LOT 24 BLOCK 9 HENRY ADD 50' K 150'	62.33
	205 PAGE 492 BLOCK 7 PEEBLES ADDITION 6 318 A.B & C ASH STREET	38.33	10632000002100 HORTON ELDRED ET UX	1 63 ACRE IN LEGAL SUBDIVISION OF LOT 1 DESC IN DEED BOOK 97 PAGE 338 S32 T19 RIE	119.88
	LOT 14 BARRENTINE & MCCAIN ADDITION 14 413 BARRENTINE	84.29	10114012105910 HOUSE FRANKLIN D ET UK	FOLS 2 9 8 FESS 10. OLE SORTH	222.53
EST	THE NORTH 5 ACRES IN THE N 1/2 OF W 1/2 OF E 1/2 OF M 1/2 OF SE 1/4 SEO T19 R2E 1	B7 - 40	10015015201400 HOHARD JAMES D	LOT 3 & 6 FT OFF EAST SIDE LOT 4 BLOCK 3 HENRY ADDITION B1' X 140' X IRRES	235.83
EST	THE SOUTH 2 ACRES IN THE N 1/2 OF N 1/2 OF E 1/2 OF N 1/2 OF SE 1/4 S20 TIPN R2E	21.95	08509042804000 HOHARD HARY AUGUST	UNIT E EDGEMATER MANOR PHASE I LOT 9 BLOCK 6 MEST KIMBROUGH	594.39
	LOT 11 LESS 10' DFF EAST END THEREOF & S 10' LOT 10 LESS 10' OFF EAST END THEREOF BLOCK 67 RADISON-JONES ADDITION 717 AVE 1 #	165.53	08412040800800 HOMARD VIRGINIA	ADDITION LOT 79 THIN LAKES EAST SUBDIVISION PART 2 2910 CADILLAC COVE	284.69
,	LOT T BLOCK 22 MITTINGTON ADDITION	15.69	04931031401000 HLIDSON ROOSEVELT JR ET U	LOT 22 & EAST 20 FT OF LOT 21 BLOCK 9 LANE ADDITION 50 X 150	168.54
ITE .	LOT 10 AND 5 FEET OFF MEST BIDE LOT 9 BLOCK 2 MHITTINGTON ADDITION	108.34	10015011402100 HEFFHAN DOROTHY M ET AL	S 1/2 LOT 9 & ALL LOT 12 BLOCK 1 MC SHANE ADDITION	94.24
	LOT 6 SLOCK 2 MHITTINGTOM	44.03	HUGHES JOHN E JR ET UX	TRACT IN SH 1/4 OF SE 1/4 DEBC IN DB 109 PG 428 S33 T19 R1E	22.66
-TE	ADDITION 207 EAST STORE -64 ACRE SITUATED IN UNIT 17		10114022001300 HURT LILLIE THURMAN ESTAT	40 FT X 100 FT IN LOTS 9 & 12 DESC IN DEED BOOK 110 PAGE 63 BLOCK 43 MADISON JONES ADDITON 717 BROAD	44,54
: 817	140. X 500.	164.16	08412040601500 HERT HAYNARD ST UK	LOT 104 THIN LAKES EAST SUBD PART NO 3	269.28
	8M 1/4 OF ME 1/4 820 T19N R2E	400.02	4 Z . - X	229 VALLEY DRIVE 71' X 125' X IRREG	

5.97

#### Page 16—Commonwealth, Greenwood, Miss., Friday, August 19, 1994

10015030600610 JACKSON CHARLES ARTHUR ET	LOT 2 BLOCK 84 CONGREES HEIGHTS TO HENRY ADDITION	165.20	119 EAST MONROE
10015010800100	GO' X 139'	04016800000150 LEFLORE CO SCHOOL LAND 124.70	AN IRREGULAR TRACT OF LAND ON THE MEST SIDE OF LITTLE ROUND LAKE IN THE BOUTH 1/2
JACKSON EDMARD R ET AL 09620021501800	20, X 100,	5.12 (2.1)	CINCLUDING CLUBHOUSE: GROUNDS
JACKSON HENRY L ET LIX	LOTS 5 6 7 & W 1/2 LOT 4 PLOCK 3' GREER ADDITION 87 5 K 95 (5) K ERR	08711000000200 LEFLORE COUNTY COUNTRY C	CARETAKERS HOUSE)  NM 1/4 LESS 2 ACRES HIGHWAY LESS 1 496 ACRES DESC IN DD
10015022300810 JACKEGN KING H ET LIK	BOUTH 1/2 LOT 8 AND NORTH 1/2 LOT 9 BLOCK 8 BARNES 9 PHILLIPS TO THE HENRY ADDITION 50' X 138'	214.68	194 PAGE 502 S11 T19 RIM -LEFLORE COUNTY COUNTRY CLUB-
09620030303300 JACKSON ROSIE B	04-29-82 ALL LOT 5 LESS 30 FT OFF SOUTH SIDS THEREOF BLOCK A MORRIS RAINEY ADDITION	09419040501200 148.47 LEFLORE MARGIE JOHNSON E	LOT 14 BLOCK 6 KIMBROUGH MEST END ADDITION 106 MITCHELL 1 107 Z 6 PART OF LOTE 1 & 5
10533030405500 JEERS JOHONY L ET AL	LOTS 67 AND 68 RISING SUM ADD NO 2 104 X 123 X 1RRES	LEMLEY JERMALL, 94.09	DESC IN DB 39 PG 518 BLOCK 4 KIMBROUGH ADDITION 805 MASHINGTON
10533030405700 JEENS JOHNNY L ET UK	LOT 66 RISING SUM ADDITION #2	260,48	85' X 208' X IRRES LOT 26 PARK BUSD NO 2 100 SIMS CIRCLE
JENKINS JOHN DAVID	44' OFF EAST SIDE LOT 3 AND A 20 FT X 200 FT STRIP LYING EAST OF THE EASTERN BOUNDARY LINE OF LOT 3 BLOCK 40 BOULEVARD ADDITION 84' X 200'	261.30 OLOZOGOGOZ400 LEMIS CALVIN C ET UX	100.2 N 130.8 MITES HOMES STRDIALSION TOO 31M2 CHACTS
10014011500200 JENKINS JOHN L ET UK	LOT 2 BLOCK & MHITTINGTON SOUTHSIDE ADDITION GOS PIME STREET	49.53 1103400000500 LEHIS BORA ETHEL	A TRACT OF LAND DESC IN DB 14 PG 406 LESS A LOT DESC IN DB PG 614 & LESS A LOT DESC IN DB 68 PG 219 AND PART DESC IN DB 207 PG 02 AND 485 LESS A LOT
OP619030200810 JDHNSON AMNIE MILLIAM	A RECYANGILAR SMAPED TRACY OF LAND IN THE S 1/2 OF THE E 1/2 OF THE SM 1/4 S19 T19 RIM 130' X 120'	46.24	DESC IN DB 279 PG 504 836 T19 R2N
09619040204400	LOT 7 BLOCK 9	08510041600100 LENTS JOHN HENRY ET UX	418 PELCIAN
JOHNSON ARTHUR L ET LIK 10425000001400	MESTFIELD PLACE ADDITION 312 MITCHELL A LOT SITUATED IN LOT 4 MAYFIELD	OSS10043101000 LEWIS JOHN HENRY ET UN	THAT PART OF LOT 7 IN BLOCK I DESC IN DB 168 PG 217 JOHNSON SURVEY
JOHNSON AUBREY ET UN	PLACE S25 T19 RIE LOT 8 BLOCK 16 MHITTINGTON	10015010400200 162.06 LEMIS JOHN HENRY ET UK	PART OF LOT 1 DESC IN DB 137 PG 431 BLOCK 25 HENRY ADDITIO
JOHNSON BERNICE ET AL.	ADDITION 200 MCGEE (ELDORA MAYE ESTATE)	10015021500300 28.89 LENIS JOHN HENRY ET UK	H 1/2 OF E 1/2 OF LOT 9 BLOCK
JOHNSON BRENDA GREEN ETAL	E 1/2 LOT 12 BLOCK 2 MCSHAME ADD 124 NOSL	10114012900500	216 1/2 HENRY, STREET LOT 22 BLOCK 1 EASTLANN ADD
08509042701100 JOHNSON M PARKER ET UK	LOT 2 LESS 17 FT OFF MEST END THEREOF AND A STRIP OF LAND 100 MIDE OFF M/END OF LOT 3 DCSC IN DB 122 PAGE 426 BLOCK 3	230.20 LIDDELL LAWAR B ET ESTATE 08401010201000 LITTLE PATRICIA M	LOT 32 SECOND CHAPMAN SUBDIVISION
•	KIMBROUGH 107 KIMBROUGH	14411000000100	
09619010500300 JOHNSON J T	LOT 10 PARK SUBD NO 2 905 HORSON STREET	237.26 LLOYD JAMES E JR	E 1/2 LESS 2 65 ACRES EOLD P KINDROUGH DESC IN DB 60 PG 41 LESS 1 ACRE COUNTY MIGHMAY S11 T17N RZM K.
10220020301400 JOHNSON J Y	PART OF LOT 4 USED FOR HELL SITE BLOCK 2 J Y JOHNSON SUBDIVISION	21.22 14411000000400 LLOYD JAMES E JR	LOT 11 & LOTS:P 10 & 12 SCUTH & EAST OF RR AS DESC IN DEED BOOK 147 PAGE 415 S11 T17N R2
10220020401200 JOHNSON J Y	PART OF LOTS 4 & 5 USED FOR MELL SITE J Y JOHNSON 2ND SUBDIVISION	21.22 14411000000700 LLOYD JAMES E JR	LOTE 19 & 20 AS DESC IN DR 13 PG 491 OR S 1/2 OF SM 1/4
10018012400210 JOHRSON O C	PART OF LOTE 1 & 2 BLOCK 14 HC SHAME ADDITION	15530000000300	HARPER PLACE SII TIT RZM
10015012400100 JOHNSON O C ET AL	PART OF LOTE Z-4 BLOCK 16 MC SHANE ADDITION ZO'X 98: X IRRES	28.81 LLOYD JAMES E JR	U S A DESC DB 252 PG 339 & LV IN E 1/2 LOT 3 830 T17 RIM LOTS O4 & O5 LESS THAT PART C
10114022600400 JOHNSON PEARLIE	SO FT OFF SOUTH END LOTS 4. G AND 6 LESS THAT PART DESC IN DEED BOOK 145 PAGE 254 SLOCK 47 MAISSON JONES ADDITION TOT AVE K	78.46 LLOYD JAMES E JR	LOT 6 DESC IN DB 94 PG 363 830 T17 RIM (LESS ROAD) A PARCEL OF LAND CONTAINING 6 ACRES BITUATED IN SEC 24 & 27
10015012000500 JOHNSON THOEDORE ET AL	N 1/2 LOTS 8 & P BLOCK 6 NCSHAME ADDITION 317 NOCL	160-98	DESC IM DB 144 PAGE 111 & LESS A PARCEL OF LAND IN SM: TO COUNTY & LESS 1 36 ACRE DESC IN DB 1812P 334 824/25
07619040400400 JONES ALBIDRA L	LOT 6 BLOCK 7 KINBROUGH MEST END ADDITION 107 JEFFERIES	485.38 13325000000400 LLOYD JAMES EDMARD JR	A PARCEL OF LAND SITUATED IN MM1/4 825 TIS RZM
10018011300P00 JONES HENRY & MARY	LOTS 13 & 16 IN MC SHARE ADD	372.94 15829040101300	M 1/2 LOT 1 BLOCK 3
JUNES PEDINY & MANY	34 HENRY ADD DESC IN DB GO PAGE 120 LESS PART DESC IN DB 196 PAGE 760 RCSHAME ADD 115 EAST MCLAURIM	LLOYD RANDY J SR ET UX 13334000100200 LOCKETY MILLIE B ET AL	A 72 FY X 150 PT TRACT OF LA DESC AS LOT 2 IN THE ME 1/4 S36 T18 RZN V/
13334000100300	A 80 FT X 180 FT TRACT OF LAND DESC AS LOT 3 IN THE ME 1/4 B34 T10 R2M	94.37 08401010801900 LODEN L J JR	PART OF LOT 34 FREDERICK SUB
10015013200700 JONES LILLIE Y ET AL	FOL & BPOCK SA MC SHAWE WOLLLOW	49-12 10114022701400 LOPTON VIRGINIA MELL M	A PARCEL OF LAND 45' E & M X M & S LYING PARTLY IN LOT 2 BLOCK 38 MC SHAME ADDITION &
15832000000400 JONES LUCY BROWN	A TRACT OF LAND IN E 1/2 OF NM 1/4 DEBC IN DEED BOOK 97 PAGE 69 -100 K 35- S32 T17 RZM	78.78	PARTLY IN LOTS 4-6 BLOCK 39 HC SHAME ADDITION 303 PERCY
· · · · · · · · · · · · · · · · · · ·			4
10114040901300 JONES MARY & HENRY	FOL 5 SPOCK & MYGHEL SOULHEVEL VIDELLION GO, N 100,	147.11 08510043300100 LOGAN MILLIAM J ET AL	LOT 1 AS DESC IN DEED BOOK 7 PAGES 202, 204 & 449 LESS 20 OFF MEST SIDE BLOCK & JOHNSO SURVEY ADDITION

\$98





	ADDITION 401 MEST TAFT			216 YOUNG STREET
10015024000600	142- 66	94.89	13336041000300 LONG BANDY SUZZETTE ET AL	LOTE 6 & 7 BLOCK 4 VILLAGE OF MORGAN
JOURNEY M K	LOT 4 BLOCK H DAK GROVE TO HENRY ADDITION 906 PARKHAY	•	13336041000400 LONG SANDY SUZZETTE ET AL	LOTS 8:9 & 10 BLOCK 4 VILLAGE OF MORGAN
KEARNEY JOHN M JR ET AL	A 3.0 ACRE TRACT OF LAND IN N 1/2 SECT LOTS 13 & 14 KNOWN AS HOUSE SITE 820 T21 R1E	264.13	10016020500500 LOONEY JOHN B JR LESSEE	LOTS 7 & 6 BLOCK 10 AUSTIN B WRIGHT ADDITION 100' X 150' LITH STREET
08411832500100 KELLUM OIL CO 09617040600400	RIGHT-OF-MAY 6 73 AC 811 T19N RIE MRS BOBBIE H KELLY	195.01	10114021001660 LORD CYRSTAL ET AL	A TRACT OF LAND IN THE NORTHERN PART OF LOT 11 BLOCK Y PEEBLES ADDITION
KELLY CARL & JR	ALL THAT PART DESC IN DEED BOOK 104 PAGE 291 LESS PART SOLD E P MC CARLEY DESC IN DEED	20.42	10114021001690	41' X 65' X IRREG
	BOOK B1 PAGE 130 & LESS THAT PAR DESC IN DB 91 PAGE 73 BLOCK 46 B SEITZLERS MAP		LORD CYRSTAL ET AL	FOCATED IN LOTS 10 8 11
09420010200100 KELLY CARL & JR	MRS BOBBIE H KELLY ALL THAT PART DESC IN DEED BOOK 104 PAGE 291 LESS PRT SOLD P HC CARLEY DESC IN DEED BOOK 81	20.42	10114020200900 LOU TIN 8 ET UK	S 1/2 LOT 27 BARRENTINE 6 MCCAIN ADDITION 416 FLOWERS
	PAGE 130 & LESS THAT PART DESC 1 DEED BOOK 91 PAGE 73 BLOCK 48 B SEITZLERS MAP		08308040100500 LIMPKIN CHARLES E ET UX	LOT 5 BROWNING SUBDIVIBION PHASE
09620010200200 KELLY CARL H JR	LOT 1 BLOCK 49 HALEY ADDITION	20.42	10220010100100 LUSK FAY GREEN EY UM	A TRACT OF LAND SIYUATED IN E1/2 OF NE1/4 AB DESC IN DEED BOOK 138 PAGE 241 S20 T19 RZE 212 B LANE GREENHOOD MS
08411020802300 KENDALL MAE DIAMME	LOT 9 LESS 16 FT OFF NEST SIDE	132.71	10114020700300	LOT 1 BLOCK 4 PEEBLES ADDITION
10016020800700 KENT K K HENDERSON	ADDITION LOTS 10 & 11 BLOCK 14 AUSYIN & MRIGHT ADDITION	1.277.95	LYNON LEGLA 10533030100100	422 OAK STREET LOT 69 RIBING SUN ADDITION NO 1
10015010700400	LOT 3 BLOCK 28 HENRY ADDITION	79.10	MACKSON JOHN T ET LIX 08507042700400	ZOB RISING SUN CIRCLE PART LOT 5 DESC IN DB 161 PG 34:
KEYB ROGER LEE	309 AVE # BO' X 150' LOT 4 BLOCK 67 HENRY ADDITION	147.20	MADAN JOHN S	BLOCK 3 KIMERCUGH ADDITION 10' X 187' X IRREG 114 MARY STREET
KING CORNELIUS ET AL 08504040600900	902 SOUTH BLVD LOT 10 SLATTEN ADDITION	178.49	MADDIE MAUDE HILL ET AL	LOTS 7 & 8 BLOCK 2 JOHNSON SURVEY ADDITION 310 STEPHENS, 201 & 207 YOUNG
KING JERRY L ET UN 09620031302100 KING LAVONE	LOT 20 BLOCK 7 HALEY HEST END	121.99	10015041000600 MADDON ELNORA M	LOT 8 SLOCK 22 MHITTINGTON ADDITION 117 MCGEE
09619041203300	216 HCKINELY BO' H 140' LOT 2 BLOCK 1	221.31	MAGGETT MELVIN	LOT 9 LESS 30 FT OFF MEST END THEREOF HAMMOND SUBDIVISION 307 FERGUSON
KING NC KINLEY ET UK	MESTFIELD PLACE ADDITION 604 FREEDON LOT 1 K AND C SUBDIVISION	406.44	0850404220020G MAGNOLIA PARK INVESTMENT	COTS 7 & 8 BLOCK 4 BOULEVARD ADDITION 24
KLINES BOBBIE J	100 NELSON			200 X 200 T
10217020300200 KNOX PATRICK H EY UR	PART OF LOTS 5 & 6 OF MORGAN KINDROUGH SUBDIVISION DESC IN DB 206 PAGE 250 CONTAINING 747 ACRES IN MM1/4 S17 T19 RZE	163.19	OBS10011101000 MALONE BETTY H FAMILY TBT	LOT 10 BLOCK D MILSON-HARRIS ADS 50' X 150' C 50' EAST BELL
10218030100110 KLYKENDALL W EVERETT ET U	A TRACT OF LAND IN THE NE CORNER OF SM1/4 LYING SOUTH OF HMY AND MEST OF GRAVEL ROAD S18 T19 R2E 136' X 112'	197.37	10015021100800 MALOUF ALEX JR ET AL	78' OFF 8/SIDE DESC IN DB 142 PG 144 LESS PART DESC IN DB 195 PG 149 BLOCK 71 HENRY ADDITION 612 DEMEY 1 76' X 1101
OBCOBOZO1 GO-400	THAT PART OF THE MORTH PART LOT 4 AND EAST 25 PT LOT 3 LYING INSIDE CITY OF GREENHOOD COMP. LINITS EXISTING PRIOR TO 1998 AMERIATION BLOCK 2 FORT	114.27	08510020700500 MALCUF JAM P	LOT 4 BLOCK 15 BOULEVARD ADD 100 X 200 111 EAST MONROE
	PERBERTON ADDITION 107' X 119' X IRRES		MARTIN CHARLES ET UK	BOS & BOS 1/2 HENDERSON LOT & BLOCK 63 HENRY ADDITION
08608020100500 LACKEY GORDON	PART OF NORTH 100 PT OF EAST 25 FT LOT 3 LVING OUTSIDE THE CITY OF GREENHOOD CORP LINITS LINE EXISTING PRIOR TO 1988	11.71	MARTIN GERALE ET LDE	911 DENEY STREET 60' X 138'4
	ANNEXATION BLOCK 2 FORT PENBERTON ADDITION 18'S X 100' X IRREG		08510043000700 MARTIN JAMES B	PART OF LOTS 5 & 6 BLOCK 2 JOHNSON SURVEY ADD 332 STEPHENS 328 STEPHENS AAAA
04014000003100 LACKEY GORDON N (LESSEE)	LOT 30 BRALEY CAMPSITE SUBDIVISION BIG TZIN RIE 103' X 140'S X IRRES	51.10	08308040105100 MARTIN JAMES L ET UK	LOT G1 BROWING SUBDIVISION FMASE 1 22 4328 KING CIRCLE 50' OFF WEST END LOT 11 6 12
OBSGSGZ1300400 LACKEY LYNAN A JR	12-14-61. MB18-0005 LOT 7 BLOCK 2 LITTLE BEND PLANTATION ADDITION 1414 CAMPLLLIA LOT 4 BLOCK 5 MEST KINDROUGH	501.17	08411031800700 MARTIN MARY LOUISE ET AL 10018011300800	BLOCK 21 MADISON JONES ADDITION BOT MCLEAN 40' OFF EAST SIDE LOTS 14 & 18
06509042802500 LACKEY LYNAN A JR	ARRITION			111111111111111111111111111111111111111
10015010501200 LAMRENCE HENRY L		222.71	10015011800600	ALL LOTS 4-8 LESS 14' OFF MEST
10015022800400 LAMSON R L JR ET UR	LOT 11 LESS 45' OFF MEST END THEREOF BLOCK 26 HENRY ADD 200-207-209 & 211 ELM STREET 60' OFF SOUTH SIDE LOT 5 BLOCK 65 HENRY ADDITION 906 DEMETY	317.94	MARTIN MARY LOUISE ET AL	SIDE INSPECTOR BLOCK 4 MC SHAME ADDITION 42' N 100' 215 217 & 219 MEST NCLAURING
100-1501-47-015.00 LEARD ROBERT ST UX	300 E HENRY ST GREEMOOD HS PART OF LOT 12 BLOCK 1 HENRY ADDITION	109.69	10015011800700 MARTIN MARY LOUISE ET AL	LOT 9 & 16' OFF MEST SIDE LOT ( BLOCK 4 MISSMANE ADDITION 41' X 100 221 MEST MCLAURIN LOTS 1-3 BLOCK 20 MHITTINSTON
GES 10020700400 LEE CHARLES W ESTATE	300 EAST HENRY 04-27-82 MS19-0210 LOT 3 BLOCK 15 BOLLEVARD ADD	551.74	10018040700100 MARTIN MARY LOUISE ET AL	LOTE 1-3 BLOCK 20 SHITTINGTON ADDITION 1-5 BLOCK 20 SHITTINGTON 1-5 BLOCK 20 SHITTINGTON 20 SHIT






19 EAST MONROE	•		303 HCBEE:1202:1204 & 1206 AVE E
N IRREGULAR TRACT OF LAND ON HE MEST SIDE OF LITTLE RAUND AKE IN THE SOUTH 1/2 16 T21 RIE	87.63	10015041000800 MARTIN MARY LOUISE ET AL	LOTS 5 & 4 BLOCK 22 MHITTINGTON 17.10 ADDITION 50' X 100'
INCLUDING CLUBHOUSE: GROUNDS & ARETAKERS HOUSE)		10114020400200 MARTIN MARY LOUISE ET AL	LOT 5 LESS 2 1/2' OFF EAST SIDE 90.65
H 1/4 LESS 2 ACRES HIGHNAY ESS 1 496 ACRES DESC IN DB 94 PAGE BOZ S11 T19 RIN LEFLORE COUNTY COUNTRY CLUB-	2.819.08		BLOCK 2 NICHOLS ADDITION 85' X 40' 1000 CARROLLTON
TT 14 BLOCK 6 KIMBROUGH MEST TO ADDITION 16 MITCHELL	216.39	09510043300800 MARTIN MCARTHUR EY UM	M 1/2 LOT 4 BLOCK 5 JOHNSON 52,50 SURVEY ADDITION 208 YOUNG
T 2 & PART OF LOTS 1 & 5 SC IN DD 39 PG 519 BLOCK 4 HBROUGH ADDITION 5 MASHINGTON	659.47	10015021400600 MARTIN MCARTHUR ET UN	11-21-TP 0209-0009 263-41 STEMART H CHAMBLESS ESTATE TS FT OFF SOUTH END OF N 1/2 LDT 5 & 60 FT OFF NORTH END LOT 9 BLOCK & MENRY ADDITION & SOUTH 5 OF LDT 4
" X 206" X IRRES T 26 PARK SUBD NO 2 O BIMS CIRCLE	320.95	10015022100300	616 FULTON 01-25-75 0190-0001 233.09
T 17 LES HOMES SUBDIVISION O'S X 130'S	234.10	MARTIN MEARTHUR ET UN	LOT 10 & 20 FT OFF NORTH SIDE LOT 11 BLOCK 64 HENRY ADDITION 709 SOUTH BLVD
TRACT OF LAND DESC IN DB 143 3 404 LESS A LOT DESC IN DB 67 3 414 A LESS A LOT DESC IN DB 10 PG 219 AND PART DESC IN DB 17 PG 02 AND 485 LESS A LOT	490.96	1001502460D100 MARTIN HCARTHUR ET 126	A PARCEL OF LAND IN LOT I BLOCK 146.65 TO DESC. IN DO 203 PAGE 250 CONDUCES MELIGITS TO THE MEMBEY AND TACKSON
SC IN DB 279 PG 506 6 T19 R2N	71.62	10124020202200 MATHEMS JOHN M	LOT 76 GLENDALE SUDD PART NO 1 75.87 76' X 125' 2643 KAVIMITE CIRCLE
NT 11 BLOCK 2 MCNEILL ADDITION 8 PELCIAN UAT PART OF LOT 7 IN BLOCK 1 AS		09618030Z01100 MATTHEMS FRED D ESTATE	LOT 18 & PARY LOT 17 758.39 COLLEGE MEIGHTS SUBDIVISION 108 MAPLENCOD DRIVE
SC IN DB 168 PG 217 JOHNSON RVEY RT OF LOT 1 DESC IN DB 137	44.98	10015023900500 MAYES ANOS ET UX	LOT 11 BLOCK G OAK GROVE TO 104.63 HENRY ADDITION 911 PARCHAY
9 OAK STREET  1/2 OF E 1/2 OF LOT 9 BLOCK	194.51	10015010501000 MAYFIELD CHARLES ET UN	LOT 10 BLOCK 26 HENRY ADDITION 147.49 217 & 219 AVE 6
HENRY ADDITION 4 1/2 HENRY, STREET		10114021100700 MAYFIELD CHARLES ET LDI	60: X 150: E 1/2 LOT 2 BLOCK 8 PEEBLES 94.39 ADDITION
IT 22 BLOCK 1 EASTLANN AND IT N 93' A	244.30 406.20	10114021100600	420 ASM STREET 25' X 110' M 1/2 LOT 2 BLOCK 8 PEEBLES 102.42
O. X SOO.		MAYFIELD CHARLES ET LIK	ADDITION 418 ASM STREET 25' X 110'
1/2 LESS 2 65 ACRES COLD P M MERCUGH DESC IN DB 80 PG 414 & SS 1 ACRE COUNTY HISHMAY 1 TITN AZM 2	1.745.74	10015010501100 NAYFIELD SHIRLEY CURRY	45' OFF MEST END LOT 11 BLOCK 24 577.47 HENRY ADDITION 50' X 65'
T 11 & LOTS 9 10 & 12 EQUTH EAST OF RR AS DESC IN DEED OK 147 PAGE 415 S11 T17H RZM	417.50	10114012701200 HC ATEE IDA ANDERSON	LOT 15 BLOCK I EASTLANN ADDITION 80.23
TS 19 & 20 AS DESC IN DR 133 491 OR S 1/2 OF SM 1/4 RPER PLACE S11 T17 R2M	372.08	10015040502000 MC BRIDE MILLIAM M ET AL	LOT 6 AND 6 FT OFF MEST FND 65.40 LOT 5 DESC IN 09 197 PG 443 BLOCK 19 MHITTINGTON ADDITION
IT 3 LESS 3.6 ACRE TRACT TO S A DESC DO 252 PG 339 & LYING I E 1/2 LOT 3 530 T17 RIM	114.62	10217030300100	31' N 100' 1500 MAIN STREET & 412 NCGEE LOT 31 CYPRESS LANE SUBDIVISION 1:112.64
TE 04 & 05 LESS THAT PART OF T 5 DESC IN DB 94 PG 369 O T17 RIM (LESS ROAD)	232.76	NC CALEB JAMES O9420010800400 NC CALEB JAMES L	THAT PART OF LOTS 27, 28 & 29 409.79 AS DESC IN DEED BOOK 103 PAGE
PARCEL OF LAND CONTAINING 5 RES SITUATED IN SEC 24 8 25 SC IN DB 144 PAGE 111 8	497,40		426 BLOCK 39 MALEY ADDITION 67' X 160' X IRREB 302 MALEY
SS A PARCEL OF LAND IN SM 1/4 CCUNTY & LESS 1 36 ACRE SC IN DB 181 P 334 S24/25 8 RZM		OP620032600300 NC CALED JAMES L	S 1/2 BLOCK 10-8 LOTS 241 & 242 1-311.62 BLOCK 25 AND THAT PART LVING BETHEEN BLOCKS 10 & 25 BLOCK 10 TOMM CF 1TTA BENA
PARCEL OF LAND SITUATED IN THE	57.66	09620040301300 MC CALEB JAMES L	LOT 5 OF SUBSTITUTED LOTS 5 & 6 280.58 SLOCK 27 AS SHOWN IN MAP PK 2 PAGE 4 MALEY ADDITION
the state of the s	225.44	09620040601300	31' X 128' X IRREG  LOT 26 BLOCK 34 MALEY ADDITION 190.38
6 T18 R2N		OP420010501100	28. N 150.
			409 SCHLEY
PARCEL OF LAND 45' E & M X 50' & S LYING PARTLY IN LOT 2 OCK 39 NC BYANE ADDITION & RTLY IN LOTS 4-6 BLOCK 39 SHAME ADDITION	44.06	NC CALEB JIMW L  OP620040301100 NC CALEB JIMW L	THEREOF BLOCK A MORNIS RAINEY ADDITION 30' N 60'  E 1/2 LOT 8 BLOCK 27 MALEY 183.23
		MC CALER JIMOV L	ADDITION  LOT 20 BLOCK 34 HALEY ADDITION 368.83 26' K 120'
OT 1 AS DESC IN DEED BOOK 72 USES 202, 254 & 443 LESS 20 FT F MEST CIDE BLOCK 5 JOHNSON RYEY ADDITION 12 YOUNS }	65.25	09620040601600 MC CALED JIMMY L	14 1/2 FT X SO FT OFF SOITH 21.61 SIDE LOTS 1 & 2 AS DESC IN DEED BOOK 107 PAGE 12 BLOCK 34 MALEY
OT 2 LESS 20 PT OFF EAST SIDE HEREOF AS DESC IN DO 72 PAGES	58.14	07420040401700	PART OF LOTS 18 2 DESC IN DO 75 PART OF LOTS 18 2 DESC IN DO 75 PA 244 MACK 34 MM BY ADDITION

600			
SURVEY ADDITION 214 YOUNG STREET			
LOTS & B T BLOCK 4 VILLAGE OF MORGAN	096Z00411000 33.24 HC CALEB J19	MY L OF LOT 284 BLOCK 16 TO TITA BENA & BAST OF LA	NEN OF KESHORE
LOTS 8.9 & 10 BLOCK 4 VILLAGE OF MORGAN	94.64	ST & MEST OF ROEBUCK L 50 B C SETYZLERS MAP	
LOTS 7 & 8 BLOCK 10 AUSTIN & MRIGHT ADDITION 100' K 150' 11TH STREET	094200412012 1:065.99 NC CALEB JII		© IN DB 549,43
A TRACT OF LAND IN THE NORTHERN PART OF LOT 11 BLOCK 7 PEEBLES ADDITION 41' N 65' N JARES	094200412014 32.13 MC CALEB JIS		PG 392 PG 117 &
A 28 FT X 60 FT TRACT OF LAND LOCATED IN LOTS 10 & 11 BLOCK 7 PEEBLES ADDITION	21.97 123210307002 MC CALL SUS	LOT & BLOCK 18 TOWN OF	SIDON 302.36
28' X 40' S 1/2 LOT 27 BARRENTINE & MCCAIN ADDITION	100150118015 24.72 MC CASKILL 5	LOTS 15 & 16 BLOCK 4	MC SHAME 36.85
410 FLOWERS LOT 6 BROWNING SUBDIVISION PHASE 1	299.64 NC CLEE DM16	OFF SOUTH SIDE LOT 4 B OAK GROVE TO HENRY ADD 40' X 138'	5 8 32 145.59 LOCK F ITTON
A TRACT OF LAND SITUATED IN E1/2 OF NEI/4 AS DESC IN DEED BOOK 138 PAGE 241 S20 T19 R25	272.77	BOG MISS. AVE	OTS 1+4 45 193.52
212 B LANE GREENHOOD MS LESS ROAD	MC CLEE DM16	LOT 8 THAT PART OF L BIT AS DESC IN BB 112 PG 6 61 HADISON JONES ADDIT 508 8 508 1/2 AVE L	22 BLOCK ION
LOT 1 BLOCK 4 PEEBLES ADDITION 422 OAK STREET LOT 89 RISING SUN ADDITION NO 1	98.30 100150107013 MC CLEE DM16		F THE EAST 90.72
208 RISING SUN CIRCLE  PART LOT 6 DESC IN DB 161 PG 363- BLOCK 3 KIMERCUSH ADDITION	101140106009 251.78 MG CLEE DMIC	N 1/3 OF LOTS 9 A 12	BLOCK 6 114.62
70' X 187' X IRREG 114 MARY STREET	101140204010	20. X 100.	
LOTS 7 & 8 BLOCK 2 JOHNSON SURVEY ADDITION 310 STEPHENS: 201 & 207 YOUNG	108.77 MC CLEE BMIG		
LOT 8 BLOCK 22 WHITTINGTON ADDITION 117 MCGEE	97-06 101140210016 MC CLEE BMIS		OF LAND 24.72 7 60'
LOT 9 LESS 30 FT OFF MEST END THEREOF HAMMOND SUBDIVISION 307 FERGUSON 50' X 120'.	89-11 101140210014 MC CLEE DM16	A 29 FT X 60 FT TRACT BIT A LOCATED IN LOT 10 BLOC PEEBLES ADDITION 29' X	OF LAND 22.48 K 7 60'
ADDITION	Z-240-87 005100432000 MC CLEE EDMI	N ET LIN ADDITION	
LOT 10 BLOCK D MILSON-MARRIS ADD 50 X 150 / 509 EAST BELL	085100434000 HC CLEE FLAD	A PARCEL OF LAND SIT II  A 6 DESC IN DB 213 PAG  4 JOHNSON BURVEY ADD  101 MCCAIN	N LOTS 6 22.11 E 676 BL
70 OFF SKIDE DESC IN DB 142 PG 164 LEES PARY DESC IN DB 195 PG 169 BLOCK 71 HENRY ADDITION	59-18 085:00434004 HC CLEE FLAS	SOO PART LOT 4 BLOCK 4 JOH SURVEY ADDITION 201 STEPHENS	NSON 53.48
A12 DEMEY : 76' X 110'4 LOT 4 BLOCK 15 BOLLEVARD ADD	083080401003 MC CLENDON #		STON 139.33
100' X 200'	094200317007 NC CLUNG IS	OO LOT 17 MCGEOV ADDITION	NO 1 251.07
LOT 2 BLOCK 61 HENRY ADDITION 803 & 903 1/2 HENDERSON	281.95 094200207014 MC CULLOUGH		EER 95.04
LOT & BLOCK 43 HENRY ADDITION 911 DEMEY STREET 80' X 138'-	102.98 102200104021	And the second of the second o	TE 235.00
BO X 13817  PART OF LOTS 5 & 6 BLOCK 2  JOHNSON SURVEY ADD 332 STEPHENS 328 STEPHENS	114.70 085090114055		
LOT SI BROWNING SUBDIVISION	MC DONALD RE	DO PART OF LOT 2 DESC IN	30
50' OFF WEST END LOT 11 & 12 BLOCK 21 HADISON JONES ADDITION 907 MCLEAN	67.23 100150131000 HC DONALD RE	LOT 2 BLOCK 30 MC SHA	374.94
60' OFF CAST SIDE LOTS 14 A 16 LESS 11 1: OFF NORTH END LYING IMEDIATELY SOUTH OF BLOCK 34			68 70.24 ·
DESC IN OB 130 PG 406 MC SMARE ADDITION 1 40' X 54' 10' A 111 MCLAURIN	10014021300	LOT 1 & 48° OFF MORTH 12 BLOCK 19 AUSTIN & M ADDITION	RIGHT
ALL LOTS 4-8 LESS 14' OFF MEST	34.02 040220000012	1401 LEFLORE 200 NE 1/4 OF SE 1/4 22 721M RIS	208.68
OFF EAST SIDE BLOCK 4 HC SHAME ADDITION 42' X 100' 215 217 8 219 MEST HCLAURING		BOO LOT 21 BLOCK 34 HALEY EE RT UN 216 HAMPHWEYE 28' N 120'	
107 0 107	84.14 07620040600' MC GARRAN LI	POO LOT 22 BLOCK 34 HALEY 214 HAMMARYE 25' N 120'	ADDITION 20.07
LOTE 1-3 BLOCK 20 HHITTINGTON	60.57 MC SARY BOS	FIG BOO OFF MEST END LOTS BLOCK 4 ZOA ADDITION	





I WOLL I	AOLICE			
NC GEE JIMMY ET UN	FT LYING SOUTH OF C 8 G RAILROAD BEING IN SECTIONAL LOT 9 IN THE M 1/2 OF THE SM 1/4		09002000000700 MOORE CLINTON C RES TRUST	SE 1/4 OF NE 1/4 SZ T19 RZM
04629000000310 MC GEE ROSERT ET LDI	S20 TIP RIM (104.5° X 109°) A 0.49 ACRE TRACT OF LAND IN MORTH PART LOT 1	145.43	09619041101000 MOORE JOHN HENRY ESTATE	11-27-72 0180 1 (SARAH PARKER MODRE) N1/2 OF LOTS 7 & 8 BLOCK 3 KIMDROUGH MEST END ADDITION
09619041300100	SEP T21 RIE (207' X 90' X IRRED)	59.24	00210000001100 MCRRIS JOHN H ET UK	404 LOVE SE 1/4 OF ME 1/4 SIO T22 RCI LESS ROAD 2 5 ACRES
MC GEOY GENEVIEVE	IN SE 1/4 AS DESC DB 109 PG 465 BEING PART OF SMARE NO 2 LESS PARTS DESC DB 184 PG 264 DB 202 PG 203 DB 203 PG 712 DD 205 PG		09420031101600 MORRIS LINDA	LOT 13 AS DESC IN DB 107 PG BLOCK 6 HALEY MEST END ADDITION 50' X 140'
09420031400400	793 AND DB 264 PG 629 S19: T19: R1N		10124010400300 Hoore, Booker T.	LOT 7 LAFEVIEW ADDITION NO 2
MC GEON GENENIENE	THAT PART LOT 11 & 12 LYING MEST OF CORP LINITS, SOUTH OF CAG RR AND NORTH OF IVORY LANE APTS 520 TIP RIN	20.45	08509011604200 MORRIS VERNON DALE ET UX	LOT 27 GREENHOOD HOMES ADDIT
09420031601100 MC GEOY GENEVIEVE	THAT PART OF LOT 11 LYING IN SM 1/4 OF SM 1/4 NORTH OF PUBLIC ROAD & SOUTH OF IVORY LAME APTS SZO TIP RIM	8.53	08510041401200 MOSES MAGGILEAN	LOTS 1 8 2 SOUTH OF GREENHOOD FLOOD LEVEE DESC IN DEED BOOD 178 PAGE 476 BLOCK 1 MCNEILL 311 MALKER
09917011800300 MC GEOV GENEVIEVE K	N 1/2 LESS LOTS 1 & 7 BLOCK 0 ZOA ADDITION LOTS (2-4)	13.05	08510032200300 MCUNGER MARGUERITE R	46 FT OFF SOUTH END LOT 10 SLOCK 48 HENRY ADDITION 46' X 50' ME
09917011800500 NC GEOY GENEVIEVE K	N.1/2 LESS LOTE 1 & 7 BLOCK 8 ZOA ADD LOTS (B & 9)	49.11	10016021601200 RS DEL MINI STOR LESSEE	LOT 3 BLOCK 3 MHITTINGTON SOUTHSIDE ADDITION 406 11TH STREET
15829040101500 MC GLAMN RICHARD ET UK	LOT 2 BLDCK 3 SHIPTOWN	418,58	09420041300200 MUELLER FRED ET AL	H1/Z LOT 13 BLOCK 2 TOWN OF
DIZZZ800000300 HC INTOSH CALVIN ET LIX	LOT 5 LESS 0 86 AC CHARTD BY STANDARD OIL CO 8 LESS 2 46 AC DESC IN DB 60 PG 245 LESS PT TD	601.12	MALLINS DAVID Y ET AL(L)	LOT 60 BRALEY CAMPBITE SUBDIVISION
	COUNTY DESC IN DB 190 PG 67 LESS 20 AC DESC IN DB 193 PG 664 LESS PT SOUTH OF OLD R R R O M LESS		13533000002400 MURFF RICHARD A ET UM	THAT PART OF UNIT 46 DESC IN DEED BOOK 191 PAGE 277 833 TIB RIM
01020000001100 MC INTOSH CHARLIE ET LD	RD 2 3 AC LOT 5 MILES HOMES SUBDIVISION 55' X 244' IRREGULAR	270.21	13533000002700 MLRFF RICHARD A ET UX	1/2 INT IN 1/10 ACRE IN NM CORNER UNIT 6 MURRICANE DEND PLTH DESC IN DEED BOOK 191 PAGE 277 833 T18 R1M
10124030500410 MC LELLAN ROBERT L ET UN	A LOT 79.4' X 200' IN SN 1/4 LESS 0.03 ACRES TO ST. HMY. DESC DD 266 PG 221 S24 T19 RIE	\$10.34	08510042000100 MURPHREE RICHARD C ET LD	LOTS 1 & 4 BLOCK 11 DOUGLAS
95512000000700 NC MULLEN H J ET UN	A PARCEL IN THE 81/2 OF THE SM	165,38	10220010100E00 MURPHREE RICK C	LOT FAIRFIELED ADDITION NO. 520 T19 R2E
B406000000000 IC PHERSON BETTY ANN S	A TRACT OF LAND IN SOUTH PART OF LOT 8 S6 T19 R1E	48.28	09619040700800 MURRY LENGRA	LOT 14 BLOCK 2 MESTFIELD PLACE ADDITION 315 MITCHELL
09420031400100 C GUEEN MATTIE B	A TRACT OF LAND BITUATED IN SECTIONAL LOTS 9: 10 11 & 12 IN THE SM 1/4 520 T19 RIM	100.94	08412030602200 MUSGROVE SHELIA C	LOT 89 GREEN ACRES SUBDIVISI 80' K 180' 420 MCCOOL
10015013501400 C MAINE LILLIE ERCHN	400 KINBROUGH LOT 5 BLOCK 35 NC SHAME ADDITION 25' X 100'	46.72	10015015500600 MYERS JAMES E ET LIX	PART LOT 25 LYING EAST OF MALTHALL STREET & NORTH OF C : RR DESC IN DEED BOOK 127 PAGE 105 BLOCK 15 HENRY ADDITION 95'N92 7'NIRR
0113030202900 EADOMS SHARON J	117 EAST PERCY LOT 29 COUNTRY CLUB ADDITION 133' X 220' X IRREG 129 COUNTRY CLUB DRIVE	461.58	10015015500500 MYERS JAMES E LESSEE	PART OF LOT 25 DESC IN DB 214 10 BL 15 HENRY ADDITION 501 MALTHALL
11408000000110 EEK E M JR	A TRACT OF LAND BEING IN THE NORTHERN HOST PART OF NE 1/4	150.42	08509040600100 MYERS ROBBIE JIM ET UM	LOT 9 BLOCK 5 PEEL ADDITION 617 MEST PRESIDENT
	AS DESC DB 280 PG 211 S8 T18 R1M		10124030101400 NATIONS LOWERY DEAN	LOT 256 LAKEBEND ESTATES SUED 75' X 125'
1409000000210 EEK E N JR	PART OF N 1/2 OF NH 1/4 DESC DB 280 PG 111 SB TIB RIM	76.23	10124030101500 NATIONS LONERY DEAN	LOT 255 LAKEBEND ESTATES SUCO
0015014602600 EEK E M JR ET AL	21' EES X 63 FT EEM IN NH CORNER OF PART OF LOT 14 PLOCK 40 HENRY ADDITION	165.39	10124030101600 NATIONS LOWERY DEAN 10124030101700	LOT 264 LAKEBEND ESTATES DUED TO X 125' LOT 263 LAKEBEND ESTATES EURO
4016000008600 EEKS ED LESSEE	021 MAIN STREET LOT 11 BRALEY CAMP SITE SUB- DIVISION	328.20	MATIONS LOWERY BEAN 10124030101800 MATIONS LOWERY DEAN	76'-X 126' LOT 252 LAKEDEND ESTATES SUBD 76'-X 125'
CC10000000400 EREDITH AUDREY D ET UK	NH 1/4 OF SH 1/4 S10 T22 R2H LESS ROAD 0 9 ACRES	172.41	10124030101900 NATIONS LOWERY DEAN	- LOT 251 LAKEBEND ESTATES SUBD 76' X 125'
014270000000000 EREDITH AUDREY D ST UN	H 1/2 OF SH 1/4 AS DESC IN DB 181 PAGE 490 523 T22 R2H	240.84	10124030105000 NATIONS LOWERY DEAM	LOT 189 LAKEBEND ESTATES SUDD 59' X 134'S X IRREG
DIS15000000400 EREDITH AUGREY D CT UN	SH 1/4 & 8 1/2 OF NN 1/4 & M 1/2 OF SH 1/4 OF SE 1/4 DESC	11.694.74	10124030105100 NATIONS LOWERY DEAN	LOT 188 LAKEBEND ESTATES SUBD 76' X 125' X IRREG
	IN DEED BOOK 176 PAGE 271 LESS 6 4 ACRES TO LEFLORE COUNTY DESC IN DB 168 P 514 S15-122-RZM LESS ROAD 7 O ACRES	<b>b.</b> 	10124030105200 NATIONS LOWERY DEAN	LOT 187 LAKEBEND ESTATES SUBD 76' X 125'
1617000000100 EKEDITH AUBREY D ET UK	NE 1/4 AS DESC IN DEED BOOK 90 PAGE 453 B17 T22 R2M	625.28	10124030105300 NATIONS LOWERY DEAN	LOT 196 LAKESEND ESTATES SUBD 73' X 139' X IRREG
DISTROCCOCOGO EREDITH AUEREY D ET MR	SE 1/4 AS DESC IN DEED DOOK 	21192.42	10124030105400 NATIONS LOWERY DEAN	LOT 165 LAKEBEND ESTATES SUED 55' X 187' X IRREG
PI62000000000000000000000000000000000000	LESS ROAD 2 9 ACRES NE 1/4 OF NE 1/4 AS DESC IN DB	161.76	10124030200100 NATIONS LOWERY DEAN	LOT 216 LAKEBEND ESTATES ELICO 120' X 90' X IRREG
197400000200	165 PAGE 167 820 122 R2M	200.49	10124030200200 MATIONS LOWERY DEAN	LOT 215 LAKEBEND ESTATES SUCO 74' X 126'
GEREDITH ALIEREY D ET UN	BOOK 181 PAGE 490 S26 T22 R2H LESS ROAD 1 2 ACRES LOT_16 BLOCK-10 CAMAR, ADDITION		NATIONS LOWERY DEAM	LOT 214 LAKEBEND ESTATES SUBD





	1221 HOLLONAY		" HATIONS LONERY DEAN	Anna Carlo C
10114012701300 HTUP MILLER AFLENE	LOT 16 BLOCK 1 EASTLANN ADDITION	18005840	10124030201200 NATIONS LONERY DEAN	LOT 205 LAKEDEND ESTATES SUE: 75' X 125'
•	SUS MILLER STREET		10124030201300 NATIONS LOWERY DEAN	LOT 204 LAKEBEND ESTATES SUB: 75' X 125'
1063200002300 MILLER EARNEST J ET UX	A PARCEL OF LAND SITUATED IN LOT I DESC IN DB 158 P 121 S32 T19 R1E	245.41	10124030201400 NATIONS LOHERY DEAN	LOT 203 LAKEBEND ESTATES SUBI 75' X 125'
08510010300600 MILNER LINLEY R	THAT PART OF LOT & DLOCK 11 SPENCER ADD & THAT PART OF BLOCK	207.59	10124030201500 NATIONS LOWERY DEAN	LOT 202 LAKEBEND ESTATES SUBI 75' X 125'
	B NILSON & HARRIS ADD AS DESC IN DB 100 PG 213 BLOCK 11 SPENCED	Mega Comme	10124030201600 NATIONS LOHERY DEAN	LOT 201 LAKEBEND ESTATES SUED 75' X 125'
	400 LIDDELL		10124030201700 NATIONS LOWERY DEAN	LOT 200 LAKEBEND ESTATES SUDD 75' X 125'
08411030700200 MIMS JIMMY N ET UK	A LOT DEEC IN DB 66 PAGE 385 & A LOT DESC IN DB 61 PAGE 45 LESS A LOT 50 N 100 FT SOLD LEFLORE CTY.	284.70	10124030201800 NATIONS LOWERY DEAN	LOT 199 LAKEBEND ESTATES SURD
•	DESC IN DB 101 PAGE 302 ELOCK 32 HADISON JONES SURBURBAN ADDITION 1700 GRENADA SLVD		10124030202000 NATIONS LOHERY DEAN	LOT 217 LAKEBEND ESTATES SURD
08411030700300 MINS JIPMY N ET UX	120 FT OFF MEST SIDE LOT D DESC IN DEED BOOK 190 PAGE 296 LESS THAT PART DESC IN DEED	522.00	10124030406200 NATIONS LOHERY DEAN	LOT 133 LAKEBEND ESTATES SUDD 75' X 177' X IRREG
•	BOOK 127 PAGE 236 BLOCK 32 MADISON JONES ADDITION		10015016701600 NEAL LARRY	LOT 5 BLOCK 28 HENRY ADDITION 310 & 312 AVE 6
NIMS JIMMY H ET UX	LOT 35 MEST END ADDITION 60' X 116' 603 MEST ADAMS	152.06	10114040800100 NEAL NORMAN N	EO' X 150' LOT 14 BLOCK 8 MAGNER SOUTHE/ ADDITION
08510021900500 MIMS JIMMY MIKE	S 1/2 LOT 7 BLOCK 24 BOULEVARD	152.95		60' X 100' X IRREG
A Company of the Comp	213 EAST JEFFERSON 100' X 95'	40	10114040800200 NEAL NORMAN N	LOT 13 BLOCK 6 MAGNER SOUTHEAS ADDITION 50' X 100'
08810021900600 MIMS JIMMY MIKE	N 1/2 LOT 7 BLOCK 26 BOULEVARD ADDITION 213 1/2 EAST JEFFERSON 100' X 95'	102.53	11036000000700 NEELY ROBERT E ET UX	A PARCEL OF LAND 140' X 209' DEJC IN DB 172 PG 338 S36 T19 RZM209' X 140'
08509011901800 MINS JIMNY MINE ET AL	H 1/2 LOT 11 BLOCK 1 MEET ADAMS	123.88	061010000009500 NEILL HILLIAM CALVIN	SE 1/4 SI T20 RIE LESS ROAD 2 6 ACRES
	343 NEST ADAMS 50' X 200'		06112000000100 NEILL WILLIAM CALVIN	E1/2 OF NE 1/4 812 T20 R1E
09620030500300 HINNIEFIELD HURY B ET UX	83 1/3' OFF WEST END OF LOTS 2 & 3 DESC IN D8 80 PG GO8 BLOCK 3 MALEY MEST END ADDITION : 83' X 95'S X IRREG	966.01	06205000000500 NEILL MILLIAM CALVIN	1 2 AC LOCATED IN SEC. 6, 120N RZE PARTLY IN SECTIONAL LOTS :
10021010500100	609 HOBSON LOT 10 BLOCK 5 GREENHOOD LEFLORE	655.10	OB308040101100 NEHMAN HATTIE M	LOT 11 BROWNING SUBDIVISION PHASE 1 4320 KING CIRCLE
MISS MOVING & STORAGE CO 10015021200600	INDUSTRIAL PARK SZ1 T19 R1E 67 1/2 FT OFF MEST END LOTS 11	343.84	10114040701300 NICHOLS JAMES & HENRINE	
MITCHELL GEORGE	8 14 BLOCK 58 LESS 5 2 FT DESC IN DB 192 PAGE 203 HENRY ADDITIO 512 MEST HENRY	363.04	08503030800400 NIX HICHAEL T ET UX	ADDITION F. MEST 78 OF LOT 4 BECK ADDITION 406 EAST JEFF DAVIS
09620021600200 HITCHELL HENRY & CLED	LOT 14 BLOCK 3 GREER ADDITION	44.79	10436000001500 NORHOOD BOBBY A ET UK	A PARCEL OF LAND IN THE E 1/0 NM 1/4 EAST OF GRAVEL ROAD S36 T19N RIE
13336041300300 MITCHELL VIRGINIA ET VIR	LOTS 2 & 3 LESS PART DESC IN DB 250 PG 462 & PART DESC IN DB 250 PG 464 BLOCK 11 VILLAGE OF HORGAN	64.66	09620031700200 0 BANNER SALLIE M	LOT 12 MCCEOY ADDITION NO 1
. 09620031602580	30' X 45' X IRREG A 75 FT X 126 FT TRACT OF LAND		08412040802700 O BRYANT CLYDE E SR	LOT 69 THIN LAKES EAST SLIPD PART 1 : 2906 MCKENNEDY DRIVE
MIXON DOROTHY H	LOCATED IN SECTIONAL LOY II AND LYING EAST OF MC GEOV DRIVE S20 T19 RIM (76' X 125')	151.02	10015014100200 O BRYANT JAMES ET UX	LOT 5 BLOCK 41 MC SHANE ADDITIO
10015014002110 MIXON EDDIE MILTON ETLIK	THAT PART OF LOTE 3 & 4 DESC IN DE245 PG187 BLOCK 4 MHITTIMOTOM	44.76	10015041000100	25' X 100' LOT 11 LESS 55 FT OFF WEST END
08510043400400	ADDITION 28 X 45 PART OF LOTS 3:4:5 & 6 LESS PART	163.91	O BRYANT JOYCE	A LESS 50 FT DESC IN DEED BOOK 109 PAGE 192 BLOCK 22 WHITTINGTON ADDITION
MIZE H G JR	DEEC IN DB 54 PG 227 AND 30 FY OFF E 1/2 SH ST W OF ADJ SAID	(04.71	10113040100700 OVERLY ROBERT ET LOK	A PARCEL OF LAND LOCATED IN THE
	LOTE DESC IN DE 67 PG 150 & DB 75 PG 432 LESS PT DESC IN DB 192 PG 754. 762 & 775 LESS P1 DESC I	***	-	DD 250 PG 279 SI3 TI9N RIE
•	193 36 AND DB 213 PG 678 BLOCK 4 JOHNSON BURVEY ADD		07620021000300 PARKER ELMA REE	LOTS 20 & 21 BLOCK 1 GREER ADDITION 1 103 GREER & 232 BIRCH STREET
08608040900400 HONTGORERY GERALD J JR	A PARCEL OF LAND SITUATED IN S L 11 DESC IN DEED BOOK 199 PAGE 494 & DEED BOOK 200 PAGE 117 86 T19 RIE	365.87	10015011400700 PARKER ROSA	50 FT OFF EAST END LOT 7 BLOCK 35 HENRY ADDITION
09619010501200 HONTGOHERY OTHA ET LO	LOT 19 PARK SUBD NO 2 923 HOSSON STREET 80' X 125'	254.70	08509011000400 PARRISH ROBERT EVERETT	415 1/2 REAR AVE 8' LOT 4 BLOCK 7 CHEROKEE ROAD ADE 407 CHEROKEE
08308040103300 MONTGOHERY SARAH	LOT 33 BROWNING SUBDIVISION PHASE I 4364 KING CIRCLE	294.40	08510043301500 PATTERSON ISAREE ET AL	M 1/2 LOT 11 BLOCK 6 JOHNSON SURVEY ADDITION
10220010300300 HOONEYHAN CYNTHIA CLARK	LOT 37 FAIRFIELD ADDITION 820 TIP RZE 100 X 178	113.83	09619040900700 PATTERSON JOE ET UX	LOT 1 BLOCK 1 KIMBROUGH NEST END ADD 201 LOVE TO THE ADD ADD 201 LOVE TO THE ADD ADD ADD ADD ADD ADD ADD ADD ADD AD
11035000000600 MOONEYHAM FRANCES	THE H 1/2 OF THE B 1/2 OF THE NM 1/4 LESS A PARCEL OF LAND DESC IN DB 140 PG 284	148.01	10015022001300 PAYHON DOROTHY JEAN	45 B FT X 100 FT IN LOTS 2 & 3 BLOCK 69 HENRY ADDITION 509 HENRY, STREET
09002000000200	S35 T19N R2N SM 1/4 OF NE 1/4 S2 T19 R2N	199.54	10016010500411 PAYNE JAMES A ET LOC (L)	LOT 11 SLOCK 4 AUSTIN & MRIGHT ADDITION !
MOORE CLINTON C RES TRUST 09002000000300	E 1/2 OF NH 1/4 & NE 1/4 OF	931.20	09420020701300	1200 LEFLORE LOT 3 BLOCK 1 GREER ADDITION
MOORE CLINTON C RES TRUST	SM 1/4 & N 1/2 OF SE 1/4 S2 T19 R2M		PAYNE JAMES JR	<b>P</b> i
090020000000000	SH 1/4 OF SE 1/4 S2 T19 R2H	190.14	PAYNES JESSIE JR ET UN	LOT 11 LESS 13 FT OFF MESTSIDE MEST 1/2 OF LOT 12 BLOCK 4





# Commonwealth, Greenwood, Miss., Friday, August 19, 1994—Page 17

RES TRUST	SE 1/4 OF NE 1/4 SZ 719 RZW	104.69	05231000000300	H 1/2 OF SN 1/4 & E 1/2 OF SN	854 42
ESTATE	11-27-72 0180 0367	334.06	PECAN FARM INC	N 1/2 OF SM 1/4 S E 1/2 OF SM 1/4 LESS 13 ACRES MIGHMAY S31 T21 R2M	854.63
	N1/2 OF LOTS 7 & 8 DLOCK 3 KINGROUGH MEST END ADDITION 404 LOVE	-	05306000000200 PECAN FARM INC	NN 1/4 S6 T20 R2W	762.54
ux	SE 1/4 OF NE 1/4 810 T22 R2M LESS FOAD 2 5 ACRES	519.02	05036010000900 PEDEN JOHN F ET UX	LOT 3 AND A TRACT OF LAND SITUATED IN LOT 4 AS DESC IN DEED BOOK 139 PAGE 294 BLOCK I	414.08
,	LOT 13 AS DESC IN DD 107 PG 166 ADDITION 50' X 140' ADDITION 50' X 140'	186.30		GLEESON ADDITION 139-0294	;
r <b>.</b>	LOT 7 LAMEVIEW ADDITION NO 2 120 EMAN DRIVE	461.43	10114012900900 PEEDLES PAUL ET UX	LOT 26 BLOCK 1 EASTLANN ADDITION 1016 EASTLANN	85,14
E ET UX	LOT 27 GREENWOOD HOMES ADDITION BO X 175	176.35	06509042000200 PEEL HATTIE BARNMELL	LOT 2 BLOCK 10 PEEL ADDITION	6.81
	252 MEST ADAMS  LOTS 1 & 2 SOUTH OF GREENHOOD . FLOOD LEVEE DESC IN DEED BOOK	82.89	08509042100400 I PEEL HATTIE BARNNELL	LOT 3 BLOCK 9 PEEL ADDITION	4.8
	311 HALKER		10114011501100 PEOPLES LUCIUS (LE)	LOT 15 DLOCK B LAMAR ADDITION 1203 JORDAN	45.33
TE A	44 FT OFF SOUTH END LOT 10 BLOCK 48 HENRY ADDITION 44' X 50'	12.52	09620030305100 PERKINS MARIE VOUNG	LOT 4 BLOCK 8 HALEY MEST END 207 MCKINELY	142.44
LESSEE	LOT 3 BLOCK 3 MHITTINGTON	1.936.6.	08411032400100 PERRY PHILLIP A ET UX	100 FT OFF MEST SIDE LOTS 2 & 3 BLOCK I MADISON JONES ADDITION	548.21
	406 11TH STREET H1/2 LOT 19 BLOCK 2 TOWN OF	61.71	10218010100800 PETEET PORTER EY AL	A LOT 120' X 100' SITUATED IN • NE 1/4 SIB TION RZE	393.00
ET AL(L)	ITTA BENA LOT 60 BRALEY CAMPBITE SUBDIVISION	199,38	10114010701100 PHILLIPS DOROTHY J	LOT 5 ELOCK 7 HILLIAMS ADDITION 50 X150 204 THIRD AVE NORTH	47.22
ET UN	THAT PART OF UNIT 46 DESC IN DEED BOOK 191 PAGE 277	203.76	08412020101500 PILLAI A T PERUMAL	204 IMIND AVE NORTH  03-30-82	1.193.59
IT UX	1/2 INT IN 1/10 ACRE IN 100 CORNER UNIT 6 HURRICAME DEND PLTN DESC IN DEED BOOK 191 PAGE 277 533 TIS RIM	78.09	10113040100300 PILLAI A T PERUMAL	A TRACT OF LAND IN NE 1/4 OF SE 1/4 NORTH OF CLUCLAKE S/D AND SOUTH OF HIGHDAY BY FAST LESS	23.40
CETUX	LOTE 1 & 4 BLOCK 11 DOLKLAS	532.91		PART DESC DD 247 PG 129 5 LESS A 3.0160 AC TRACT DESC DD 273 PG 309 S13 T19 R1E	
	LOT FAIRFIELED ADDITION NO 2 820 T19 R2E	49.54	PILLAI A T PERUMAL	O 97 ACRE DESC IN DD 200 PG 304 S23 T19N RIE (SHOP BUILIDING)	1.098.19
	LOT 14 BLOCK 2 MESTFIELD PLACE ADDITION	114.71	10124011101700 PILLAI A T PERLMAL	LOT 30 GLENDALE SUBDIV PART NO 1	90.44
•	JIB MITCHELL LOT BB GREEN ACRES SUBDIVISION	127.31	10124011101800 PILLA1 A T PERUMAL	LOT 29 GLENDALE SUBDIV PART NO 1	90.44
	420 MCCDOL		10124011101900 PILLA1 A T PERUMAL	LOT 28 GLENDALE SUDDIV PART NO 1	90.44
LIX	PART LOT 25 LYING EAST OF MALTHALL STREET & NORTH OF C & G RR DESC IN DEED BOOK 127 PAGE 108 BLOCK 15 HENRY ADDITION	25.26	PILLAI A Y PEFAMAL	LOT 27 GLENDALE EUEDIV PART NO 1	90.44
	96'R92 7'XIRR PART OF LOT 25 DESC IN DB 214 PG	354.69	10124020205000 PILLAI A T PERUMAL	LOT 47 GLENDALE SUBDIV PART NO 1	57.66
SEE	10 BL 15 HENRY ADDITION		PILLAI A T PERUMAL	LOT 49 GLENDALE SUBDIV PART NO 1	57.66
ET UX	LOT 9 BLOCK 5 PEEL ADDITION 617 MEST PRESIDENT	284.13	PILLAI A T PERUMAL	LOT 49 GLENDALE SUID PART NO 1	57.66
AN	LOT 256 LAKEDEND ESTATES SUBD	112.30	PILLAI A T PERUMAL	LOT 50 GLENDALE SUBDIV PART NO 1	57.00
AN'	LOT 255 LAKEBEND ESTATES GUDD 75' N 125'	112.30	10124030400100 PILLAI A T PERUMAL	CLENDALE SUEDIV PART NO 1	112.30
EAN	LOT 284 LAKEBEND ESTATES CLOD	112,30	PILLAI A T PERUMAL	LOT 8 & 20 PT OFF THE EAST SIDE OF LOT 7, LESS 20 FT OFF CAST END, LESS 20 FT OFF NORTH END	709.26
AN .	LOT 253 LAKEDEND ESTATES SUED 75', X 125' LOT 252 LAKEDEND ESTATES SUED	112.30	1012402070020	P L MCGINNIS SUBDIVISION 120' X 167' X 1RHCG	
AN	76' X 125' - AOT 261 LAKEBEND ESTATES SUBD	112.30	10124030700300 PILLAI A T PERUMAL 12321030200100	LOT 30 BURNS ESTATE  THAT PART OF THE S 1/2 LYING	112.30
AN	TO 189 LAKEDEND ESTATES SUDD	112,30	PILLAI A T PERUNAL	THAT PART OF THE S 1/2 LYING INSIDE THE Y-INTERSECTION OF THE COURTY ROADS FROM HIGHMAY 49-E TO THE TOWN OF SIDON JUST	1.109.40
AN	LOT 188 LAKEGEND ESTATES SUBD	112,30		MEST OF HIGHMAY 49-E S21 T18 RIE 190 N 145 N TRREQ MELVIN'S ONE STOP	,
m.	70' X 125' X IRREG LOT 187 LAKEBEND ESTATES SUBD 75' X 125'	112.30	10016021600100 PILLAI A T PERUMAL LESSEE	A PARCEL OF LAND DESC IN DEED BOOK 112 PAGE B14 BLOCK 1 MHITTINGTONS SOUTHSIDE ADDITION	660.60
AN .	LOT 186 LAKEBEND ESTATES EUBD 73' X 139' X IRREG	112.30	08412020101400	100' X 201' X INREG PART OF A 25 ACCC TRACT OF LAND	. 642.86
	LOT 165 LAKEBEND ESTATES SLIED 65' X 187' X IRREG	112,30	PILLAI DR A T	PREVIOUSLY DESC IN DR 94 PG 267 AND DR 107 PG 256 LESS PART AND LESS .3231 ACRES DESC IN DR 213	. 2
AN	LOT 214 LAKEBEND ESTATES EUDD	112,30	16316800000120	PG 656 SIZ TIP RIE 526.4 AC LEASED UNCULTIVATABLE '	1.920.86
AN :-	LOT 215 LAKEBEND ESTATES CUED	112,30	PIN OAK BRAKE HUNTING	LOT 11 & 20 FT OFF SOUTH SIDE	246.34
AN	LOT 214 LAKEBEND ESTATES CUBD	112.30	PITCHFORD ROSIE LEE	LOT 10 BLOCK 67 HENRY ADDITION 909 MISSISSIPPI AVE.	•





on although although some commerce or a second			* TREET RIGHT IF DAY TROCKS AS	
LOT 205 LAKEBEND ESTATES SUED 75 X 125	112.30		STREET RIGHT OF MAY TRREGILAR TRACTS SOUTH OF YAZOO RIVER SIE TISH RIG 101 JACKSON STREET	e to an leve width
LOT 204 LAKEBEND ESTATES SUBD 75' X 125' LOT 203 LAKEBEND ESTATES SUBD	112.30	10015014600100 PITTMAN ANTHONY THOMAS .	THAT PART OF O SE AC DESC IN DB 162 PG 238 LYING HAST OF MAIN ST RIGHT OF MAY INDEGLAR TRACTS SOUTH OF VAZOO RIVER SIS 119 RIE	13.50., 00
75' X 125' LOT 202 LAKEBEND ESTATES SUBD 75' X 123'	112.30	06509010200300 PITTS CASPER D SR	A PARCEL OF LAND LOCATED IN LOT Y DESC IN DE 248-PG 421 M.CCK 3 YARDAMAN ADDITION	6,574,34**
LOT 201 LAKEBEND ESTATES SUCD	112.30	08509010200600 PITTS CASPER DAVID SR	A LOT 90' X 128' IN LOT 9 DESC IN DB 93 PG 28 & DB 106 PG 151	922.98***
LOT 200 LAKEBEND ESTATES SUBD	112.30		BLOCK 3 VARDAMAN ADDITION 90 X 125 402 WEST MARDING	***
LOT 199 LAKEBEND ESTATES SUBD	112.30	OBSOSOSOSOSOS PITTS DAVID C ET UX	02-16-82 0221-0324 LOT 6 MHITTINGTON NE ADDITION	031.53
LOT 217 LAKEBEND ESTATES SURD 70' X 125	112.30	00510022400500	1208 HEMMINGHAY LOT 1 BLOCK 32 FOLLEVARD ADD	· ·
LOT 133 LAKEBEND ESTATES SUDD 75' X 177' X 18REG	90.44	PLEASANTS HAL C JR ET UK	100' X 190' 203 WEST JEFFERSON	258.30 '
LOT 5 BLOCK 28 HENRY ABDITION	251.70	PLEASANTS HAL CALHOLM	5 1/2 OF SM 1/4 86 T22 RIM	169.60
310 \$ 312 AVE 6		00407000000300 PLEASANTS HAL CALHOLIN	N 1/2 OF AM 1/4 & NM 1/4 OF NE 1/4 OF SE 1/4 OF NM 1/4	325.20
LOT 14 BLOCK 8 MAGNER SOUTHEAST ADDITION 60' X 100' X IRREG	, 541,85	004070000000700 PLEASANTS HAL CALHOUN	ST TEEN RIN LESS ROAD I G ACRES SN 1/4 OF SE 1/4 & MEST PART OF SE 1/4 OF SE 1/4 AS DESC IN DB	256.9541
LOT 13 BLOCK 8 MAGNER SOUTHEAST	39.43	00509000000000	123 PG 130	44
A PARCEL OF LAND 140' X 209'	200,75	PLEASANTS HAL CALHOUN	4 ACRES IN SH CORNER OF SH 1/4 DESC IN DB 125 PG 52 S9 T22N R1M	23.35
DEJC IN DB 172 PG 338 S36 T19 R2M 209' X 140'		01216000000200 PLEASANTS HAL CALHOLIN	ALL THAT PART OF THE N 1/2 LYING MEST OF U. B. MMY. 49E (PART OF	666.76
SE 1/4 B1 TZO RIE LESS ROAD 2 6 ACRES	824.91	01317000000100	EHARE NO. 4) 516 T22 RIM	160.39
E1/2 OF NE 1/4 S12 T20 R1E	233.99	PLEASANTS HAL CALHOUN	E /2 OF NE 1/4 t N 1/2 OF SM 1/4 OF NE 1/4 DESC IN DB 84 PG 447 SHARE NO 4 AS SHORN IN MB 1 PG 42 S17 T2ZW R1M	40
1 2 AC LOCATED IN SEC. 6, 120N, RZE PARTLY IN SECTIONAL LOTS 6 a 8	327.84	01317000000400 PLEASANTS HAL CALHOUN	25 ACRES IN SH 1/4 DESC IN DEED BOOK 62 PAGE 386 SIT 122 HIM LESS ROAD 0 6 ACRES	۱۸ ۱۳ ۱۳
LOT 11 BROWNING SUBDIVISION PMASE 1 4320 KING CIRCLE	295.50	01318000000500 PLEASANTS HAL CALHOLIN	ALL MI/2 LYING SAITH AND CAST OF ROBINSON PRAKE 53 ACRES AND 138 ACRES IN SE1/4 DESC IN DE 44	644.23
ADDITION 1	57.66	01319000000100	PG 335 518 T22 RIM	:5 148.9314
MEST 75' OF LOT 4 BECK ADDITION	120,39	PLEASANTS HAL CALHOUN	N 1/2 OF NO 1/4 OF NE 1/4 & NE 1/4 OF NE 1/4 & N 1/2 OF SE 1/4 OF NE 1/4 S19 T19N R1M	140.73;4
A PARCEL OF LAND IN THE E 1/2 OF NM 1/4 EAST OF GRAVEL ROAD 534 TIPM RIE	340.11	01320000000200 PLEASANTS HAL CALHOUN	NH 1/4 OF NH 1/4 AS DESC IN OB 123 PG 128 S20 T22N R1M	189.20
LOT 12 MCGEGY ADDITION NO 1	232.22	0132000000300 PLEASANTS HAL CALHOLIN	N 1/2 OF SM 1/4 OF NM 1/4 G 44 52 AC OFF EAST END OF NM 1/4 DESC IN DB 62 PG 386 & DESC IN DB 123 PG 128 S20 T22N RIM	775.8244
LOT 69 THIN LAKES EAST SUED PART 1 2906 MCKENBEDY DRIVE	265.01	1001604(1700700 PORTERA JOSEPH C (LESSEE)	ALL OF LOT 4 AS DESC IN DR 229 PG 355 BLOCK 17 MHITTINGTON SOUTHSIDE ADDITION	3,203.3144
LOT 5 BLOCK 41 MC SHANE ADDITION 114 EAST PERCY 20' X 100'	49.47	04014000005700 POTTER TEN LESSEE	LOT 64 BRALEY CAMPSITE SUBDIVISION S16 T2IN RIE	ريس 00،09
LOT 11 LESS 65 PT OFF MEST END 4 LESS 60 FT DESC 1M DEED BOOK 10P PAGE 192 BLOCK 22 WHITTINGTON ADDITION	56.74	08412040100600 POTTS BOBBY L ET UX	LOT 46 THIN LAKE EAST SUBD PART NO 1 3007 MCKENNEDY DRIVE	420.29
A PARCEL OF LAND LOCATED IN THE SE 1/4 DESC DS 258 PG 261 & DC 258 PG 279 S13 T19N RIE	1:068.20	09420041400300 PONELL ALFORD L ET LIX	LOTS 29 & 29 & A STRIP OF LAND MEST 1/2 LOT 27 BLOCK 3 TOWN OF 11TA BENA 101 CATCHINES 120' K 139' K IRRGE	879.29 30 AJ
LOTS 20 & 21 BLOCK 1 GREER ADDITION 1 103 GREER & 232 BIRCH STREET	194.21	O8412040800900 PRAYER BOBBIE J	LOT 90 THIN LAKES EAST SUP'D	299.40
TO FT OFF EAST END LOT 7 BLOCK 35 MENRY ADDITION 415 1/2 REAR AVE 8	62.50	10220010403100 PRUETT JIM & LINDA R	2908 CADILLAC COVE LOT 26 EASTOVER HEIGHTS SUBDIVISION PHASE I	94.09 AJ
LOT 4 BLOCK 7 CHEROMEE ROAD ADD	98.63	10220010403300 PRUETT JIM & LINDA R	LOT 28 EASTOVER HEIGHTS SUDDIVISION PHASE I	94.09
W 1/2 LOT 11 SLOCK 5 JOHNSON SURVEY ADDITION	66.31	10220010403400 PRUETT JIM & LINDA R	LOT 29 EASTOVER HEIGHTS SUBDIVISION PHASE 1	94.09
215 MCCAIM. 25' X 190'		10220010403500 PRUETT JIM & LINDA R	LOT 30 EASTOVER HEIGHTS SUBDIVISION PHASE 1	94.09 100
LOT 1 BLOCK 1 KEMBROUGH HEST END ADD 301 LOVE G	354.20	10220010403600 PRUETT JIM & LINDA R	LOT 31 EASTOVER HEIGHTS SUBDIVISION PHASE 1	94.09
46 B FT H 100 FT IN LOTE 2 & 3 BLOCK 59 MENRY ADDITION	110.34	10220010403700 PRUETT JIM & LINDA R	LOT 52 EASTOVER HEIGHTS SUBDIVISION PHASE I	94.09 64
SOP HENRY STREET	109.41	10220010403900 PRUETT JIM & LINDA R	LOT BO EASTOVER HEIGHTS SUBDIVISION PHASE 1	94.09 MJ
ADDITION 1200 LEFLONE		10220010404000 PRUETT JIM & LINDA R	LOT 49 EASTOVER HEIGHTS SUBDIVISION PHASE I	94.09
LOT 3 BLOCK 1 GREEN ADDITION	44.79	10016030600300 PRUETT JIM ET UX LESSEE	· LOT 2 CYPRESS APARTMENTS ADD	269.54
LOT 11 LEBS 13 FT OFF MEETSIDE 8 MEST 1/2 OF LOT 12 BLOCK 4 KINGROUGH ADDITION MEST OF DSRR	221.24	10015010601100 PURNELL CHARLIE L ET LIX	83' OFF EASY BIDE LOT 12 BLOCK 27 HEMRY ADDITION 320 & 322 AVE H	110.71
			•	
;			,	





#### Page 18—Commonwealth, Greenwood, Miss., Friday, August 19, 1994

I WOLL I	Volice			
10114022000100 PURPELL CHARLIE LEE ET LIK	THE EAST 27.6 FEET OF LOT I BLOCK 49 MADISON JONES ADDITION	124.85	10015022600600 ROBINSON JOHNNIE R ET UX	LOT 1 & 10' OFF MORTH SIDE OF LOT 4 BLOCK F OAK GROVE TO MEMRY ADDITION 68' N 138'
10114041302200 PURNELL FRANKIE MARSHALL	LOT 21 BLOCK 16 MAGNER SOUTHEAST ADDITION	57.46	10015022700200 ROBINSON JOHNNIE R ET UX	LOT 3 & A STRIP 28 FT OFF NORTH SIDE LOT 6 BLOCK 48 HENRY ADDITION
10114041302300 PURNELL FRANKIE MARSHALL	LOT 20 BLOCK 16 MAGNER SQLTMEAST ADDITION	57.66	-	803 8 805 MISS. AVE
10114041302400 PURNELL FRANKIE MARSHALL	LOT 19 BLOCK 16 MAGNER SOUTH- EAST ADDITION	57,66	10016020500900 ROBINSON JOHANIE R ET UX	LOT 12 BLOCK 10 ALETIN & MRIGHT ADDITION (50' X 150') 1800 LEFLORE (5"
08411041600700 PURNELL JERRY T	LOT 9 LESS 25' OFF MEST SIDE & LESS 100' OFF NORTH END DESC IN DB 79 PG 470 BLOCK 26 MADISON JONES ADDITION JONES ADDITION	345,27	10114020401200 ROBINSON JOHNNIE R ET LIX	THAT PART OF LOT 54 AS DESC IN DEED BOOK 158 PAGE 234 BLOCK 2 NICHOLS ADDITION 421 & 423 OAK STREET
10015020500300 PURNELL JERRY T	PART LOT 3 DESC IN DB 55 PG 86 BLOCK 51 MENRY ADULTION 406 COLLEGE STREET: 603:605:607	670.84	10114020401300 ROBINSON JOHNNIE R ET UM	FOL 10 Brock 5 Michors was
10015020601000	& 611 MEST CHURCH STREET	355.35	10015040601500 ROBINSON RUSSELL B	LOTS 14 & 15 BLOCK 18
PURNELL JERRY T	47 FT OFF MORTH SIDE LOT 4 LESS 37 1/2 FT OFF MEST END THEREOF BLOCK 53 HENRY ADDITION 60' X 150'		10015025000900	426 MCGEE 60' X 100' CONGRESS MGMTS
10015020601100 PURNELL JERRY T	37 1/2 FT OFF WEST END OF A RECTANGULAR LOT DESC AS 13 FT OFF SOUTH SIDE LOT 1 8 47 FT OFF WORTH SIDE LOT 4 BLOCK 53 HEMRY	130.91	ROBINSON STEPHEN  10533030500700  ROBERS THELIA	TO THE HENRY ASDITION 1102 DENEY STREETS LOT 59 RISING SUN ADDITION 64 209 RUCKER CIRCLE
	ADDITION COS REAR DENEY 60' X 38'		10114022700500 ROGERS TORRIE LEE ET UN	LOT 3 LESS SO FT OFF EAST END LOT 3 BLOCK SE MADISON JONES
10015020701200 PURNEUL JERRY Y	SUDDIVISION B LOT 1 LESS 25' OFF THE SOUTH SIDE BLOCK 52 HENRY ADDITION 406 MILLLIAMSON	904.23	09420020300800 ROSE ALFREDA	ADDITION 707 AVE J LOT 12 BLOCK & GREER 2ND ADDITION 112 AL THOMAS STATE
10015020701400 PURNELL JERRY T	SUDDIVISION C OF LOT 1 BLOCK 62 HENRY ADDITION 709 CHURCH	413.20	09619020201300 ROSE RICHARD ET UK	2 ACRES LOCATED IN S19 T19 RIN
10015021100400 PURNELL JERRY T	LOT 8 BLOCK 71 HENRY ADDITION 606 8 606 1/2 MEST HENRY	296.19	09620030601400 ROSS DORA L	06-11-82 0223-0097 LGTS 1 & Z BLOCK 4 MALEY HEST
10015021101300 PURNELL JERRY T	A LOT DESC IN DB TO PG 196 BLOCK 71 HENRY ADDITION 600 DEMEY	856.13	07420031900430	04-11-82 0223-0097 LOTS 1 8 2 BLOCK MALEY MEST END ADDITION 810 PREEDON STREET, 7 FT OFF THE EAST SIDE OF LOT 13
10015021101400 PURNELL JERRY T	A LOT DESC IN DB 63 PG 519 BLOCK 71 HENRY ADDITION 600 DEMEY	30.22	ROSS JOE N EY UR	ALL OF LOT 14 AND 8 FT OFF THE HEST SIDE OF LOT 15 BLOCK 4 KIMBROUGH MEST OF DERR
10015021300500 PURNELL JERRY T	LOT 7 BLOCK 57 HENRY ADDITION 607 APT. A & B HENDERSON	294.58	ROZIER HICHIE LINN	A 0.597 ACRE TRACT OF LAND SITUATED IN BLOCK 12 AND LYING SOUTH OF OLD SPUR TRACK HOORE ADDITION AND ADDITION
10015021500400 PURNELL JERRY T	BO' OFF SOUTH END LOT 3 BLOCK 6 HENRY ADDITION 610 HOMARD-A:B & C: 612 & 614 HOMARD APT. A & B	598.49	10217030200600	134' X 391'S X IRREG
10015022000400 PURNELL JERRY T	LOT 14 & S 1/Z LOT 11 BLOCK 59 HENRY ADDITION 713 DEMEY	320,45	ROZIER ROMALD ROY ET UK  10220010405700 RUSSELL MARY V	LOT 32 EASTOWER HEIGHTS SUBDIVISION PHASE (14-1
10015022100900 PURNELL JERRY T	LOT 1 LESS 66' OFF HEST END BLOCK 64 HENRY ADDITION	41.64	10114012001700 SAFFOLD MADISON EST	SUBDIVISION PHASE 14.161' X 135' FT A M 107' TO THE STATE OF THE STATE
10015022101000 PURNELL JERRY T	66' OFF MEST END LOT 1 BLOCK 64 HENRY ADDITION 605 MEST HENRY MARKETING	40.58	10114012001600	BLOCK 3 LAMAR ADDITION BOB BONIE LAME BOY A LOT 30 FT E & M SY 40 FT M &
10015023400200 PURNELL JERRY T	LOY 12 & 10' OFF SOUTH SIDE LOT 9 BLOCK 41 HENRY ADDITION 920 CORNER OF FULTON PALACE, 310 & 312 JACKSON 10 A A A A A A A A A	440.61	SAFFOLD MADISON ESTATE	8 SITUATED IN SM CORNER LOT 14 BLOCK 3 LAMAR ADDITION -HOME-
10015024300800 PURNELL JERRY T	LOT 8 BLOCK J DAK GROVE TO HENRY ADDITION 1006 HISSISSIPPI AVE.	233.37	BAFFOLD ROSIE MAE	END ADDITION 100 JEFFERIES 11 & 12 BLOOK 13 HCSHAME ADDITION 123 MEST SCOTY 110 HCSHAME
06112000000300 PURNELL JERRY T AND EAST	NE 1/4 OF NN 1/4 BIZ T20 RIE LESS ROAD O TACRES	284.20	09419040800100	LOT & BLOCK 2 KINGROUGH HEST
0630904000U100 PURNELL JERRY T ET AL	M 1/2 OF SE 1/4 LESS 3 AC RR LES A LOT 100X150 IN 8 1/2 OF M 1/2 SE 1/4 DESC IN DB 154 PG 10 BEIN LOT 4 OF THE PROPOSED BROWLING R	483,40	SAMPLE EMMA LOU 09420031000900	END ADDITION 201 HITCHELL LOT 18 BLOCK 14 HALEY MEST END
e de la companya de l	ELBD & LESS A LOT DESC IN OB 154 PG 327 BEING LOT 5 PROPOSED BROW		SAMPLE EMMA LOW 09619040800700 SAMPLE JAMES	MI/2 LOT 12 BLOCK & KINGROUGH MEST END ADDITION 19/
08509042801400 PURNELL, MILLIE	37 1/2 FT OFF EAST SIDE LOT 2 BLOCK 6 MEST KIMBROUGH ADDITION 38 X 150 1104 STRONG	137.33	10533030202100 SAMPSON SAMUEL	202 SAMPLE ALLEY. 301 MILL LOT 23 RIBING SIM ADDITION NO 4 91 X 125 X IRREG 44 425 SYAR STREET
OBSOPO42801500 PURNELL MILLIE	12 1/2 FT OFF MEST SIDE LOT 12 AND 0 FT AS DESC IN DEED BOOK 106 PAGE 470 BLOCK 5 MEST KINDROUGH ADDITION	9.91	02032000000110 SAMDERS JUHONY ET LIX	LOT 9 LYING EAST OF NEW 49 8 832 TZZ RIM
IO113030400500 QUINN JOANN TURNER	21 X 150 A PARCEL OF LAND SITUATED IN-	, , 163.36	SANDERS JOHNNY ET LIX	TOO, N 346, N INSER 10.
OPEZOO11000800 RABY MARX ANTHONY ET LIX	SE 1/4 OF SH 1/4 BID TIPN RIE LOTS 25 & Z &1/2 FT OFF SOUTH SIDE LOT 23 BLK 38 HALEY ADD	108.99	10016040500100 BANDERS JOPPHY ET UK	LOT 7 BLOCK 16 ANDITION HAITTINGTON BOUTHSIDE ADDITION
· · · - · - ·	300 MMEELER 90'S X 150' X ERREG	Company of the com-	01221000000600 BANDERS JOHNNY V	2 ACRES DESC IN DB 212 PAGE 288 SZ1 TZZ RIM





RAINEY FREDINE	DESC IN 08 208 PARE 480 BLOCK A LAMAR ADDITION NO STREET FRONTAGE	টেই বিক্রেছেক <b>টা জ</b> ল্লচ	BUNDERS TORONT A SECURE OFFICE	100 × 144
08412040600600	704 1/2 BOHTE LANE		02128010100200 BANDERS JOHNNY V	I AC BITUATED IN SES TEEM RIM
08412040600600 RAMSEY FLORENCE	LOT 96 THIN LAKES EAST SUID PART NO 3 211 VALLEY DRIVE	260.00	02032000000600 SANDERS JOHNNY V ET LIK	2 ACRES IN LOTS 9 & 10 AS DESC IN DEED BOOK 107 PAGE 833
10114020701700 RAMSEY PEARLINE	LOT 22 BLDCK 2 NICHOLS ADDITION 222 NICHOLS 50' X 140'	38.43	,02032000000700 SANDERS JOHNNY V EY LIX	4 ACRES IN LOTS 9 & 10 DESC 1M DEED BOOK 82 PAGE 460 LESS 2 ACRES AS DESC IN DEED BOOK 107 PAGE 533 S32 T22 RIM
10425000001800 RATLIFF ELIZABETH	A TRACT OF LAND BEING PART OF LOT 4 DESCRIBED IN DEED BOOK 170 PAGE 197 MAYFIELD PLACE S25 T19 R1E	261.44	02032010102300 SANDERS JOHNNY V ET UX	LOT 2 & 20' OFF NORTH END LOT 1 & LOT 3 SMITH SUBDIVISION S32 T22N RIM (STORE)
12321030702000 REAVES DAVID B	LOT 4 BLOCK 19 TOWN OF SIDON 75' X 125'	198.16	11709000003400 SANFORD JAMES ALBERT	LOY 9 BLOCK 2 VILLAGE OF ALEXANDRIA
03510023000300 REDDITT RALPH BARDIN	LOT 5 AS SHOWN IN MAP BOOK Z PAGE 23 LESS 10 FT OFF NORTH END BLOCK 3A D S HUMPHREY	193.39	13336040200100 SAMFORD JAMES H	LOT 1 BLOCK 5 MARTIN ADDITION
08510023000400 REDDITT RALPH BARDIN	ADDITION  LOT 1 & N 1/2 LOT 2 SLOCK 3 GEORGE ADD	626.26	10015012601400 SAVOR MOLLIE	35 FT OFF N ENDS LOTS 1 & Z BLOCK-18 MC SHAME ADDITION 810 ROOSEVELT
09619040900800 REDMOND WILLIE ET UX	204 GRAND BLVD LOT 15 BLOCK 1 KIMBROUGH MEST END ADDITION	105.27	10015011000300 SCALES BREGORY ET AL	LOT & BLOCK 24 HENRY ABDITION 310 MEST MCLAURIN 50' X 100'
and the second second	JOY LOVE STREET		10015011000900 SCALES GREGORY ET AL	LOT 2 BLOCK 24 HENRY ADDITION 50' X 100'
08308040101200 REED DONOTHY L 09420011200500	LOT 12 BROWNING SUBDIVISION PHASE 1	292.67	10015011001000 SCALES GREGORY ET AL	LOT 4 BLOCK 24 HENRY ADDITION 310 HEST MCLAURIN
REED JO ANNE (LE)	LOT 10 & 36: OFF NORTH SIDE OF M 1/2 LOT 11 & LOT 7 LESS 37: OFF NORTH SIDE BLOCK 34 MALEY ADDITION 302 SCHLEY	460.11	10015021900200 SCIENTIFIC PROTECTION LTD	26' X 100' X 1RREG LOT & BLOCK 60 HENRY ADDITION 701 & 705 HENDERSON STREET
10533020101300	149' X 150'		10015021900300	LOT 7 BLOCK 4Q_HENRY ADDITION
REED JOHN LEE ET AL	LOT 32 RISING BUN ADDITION NO 1 204 CHAMPAGNE STREET 75' X 125'	293.01	SCIENTIFIC PROTECTION LTD 001080000000900	5 ACRES SITUATED IN NE CORNER
09619041400200 . REED WILL 1E	LOT 18 MESTGATE SUBD 1002 FREEHOM 70' X 105'	192.00	BCOTT ALEXANDER JR	OF NE 1/4 AS DESC IN DEED BOOK 140 PAGE 106 SR TZZ RZM A TRACT OF LAND IN THE NM CORNEL
10015011701700 REESE LILLIAN JORDAN	N 1/2 LOT 14 BLOCK 2 MC SHANE ADDITION 118 NOSL	80.64	SCOTT EDMAND L ET UX	OF THE SN 1/4 OF SE 1/4 SP 722 RZM
10220010400700 REID DONNA K	LOT 2 EASTOVER HEIGHTS SUBDIVISION PHASE 1.	297.45	SCOTT IBAAC D ET LIK	IN UNIT 28 LYING EAST OF ROAD 85 Y22 R2M
09420030300100 RHODES LIZZETTA	THAT PART OF LOT 1 DESC 1M DEED BOOK 180 PAGE 420 MAGRUDER SUBDIVISION 124' X 60'S X INREB	314.46	10114021102900 SCOTT IBAAC N LEBSEE	03-14-72 0177 019 41 FT AND 4 INCH OFF NORTH END LOT 47 & 29 FT OFF SOUTH END LC 44 DESC IN DB 172 PAGE 117 AND
10114020700400 RHODES R LEE EY UX	LOT 2 BLOCK 4 PEEBLES ADDITION 416 DAK STREET 50' X 140'	144.03		24 FT OFF SOUTH END LOT 48 BLK 3 NICHOLS ADD 410 NICHOLS;
10114022000900 RICHTER ARTHUR H JR	28 FT M & S X 72 FT E & M LOCATED IN SM CORNER LOT 2 AS DEEC IN DEED BOOK 132 PAGE 140 BLOCK 63 MADISON JONES ADDITION 603 AVE L	62.11	10114021102800 SCOTT ISSAC ET UK	LOT 47 LESS 40 FT OFF SOUTH END AND LESS 41 FT AND 6 IN OFF NORTH END THEREOF BLOCK 3 NICHOLS ADDITION 416 & 414 NICHOLS
10114022600100	LOTS 1 & 2 BLOCK AT MADISON	273.32	00108000001000 8COTT LLOYD ET AL	SE 1/4 OF NE 1/4 DESC IN DB 202 PG 307 BB 122 R2M
RICHTER ARTHUR H JR	JONES ADDITION TOO & TOZ AVE L:414:418 & 420 BROAD		09620031301100 SELF EMMETT ESTATE	LOT 12 BLOCK 10 HALEY MEST END
10015013500500 RICHTER DR A H	LOTE 8 & 7 BLOCK Z6 MC SHAME ADDITION 106 EAST TAFT	57.03	10015011300400 SERIO JOHNNY +	11 1 FT OFF MORTH END OF LOT 14 MCSHAME ADDITION LYING IMMEDIATELY SOUTH OF BLOCK
13334000001070 RIMER DIANE ET AL	A 0.38 ACRE TRACT OF LAND IN THE SE 1/4 BEING A PARY OF FORMER R B SCHLATER SCHOOL TRACT S34 T18 F2M 45° X 129° X 1RRES	41.25	10015010401000	34 HENRY ADDITION AS DESC IN DB 149 PAGE 341 LESS ALLEY AS D IN SAID DEED MCSHAME ADDITION 47' OFF M/END LOT 12 BLOCK 27
08411030501100 ROBERSON LEVENIA B.	LOT 2 BLOCK 24 GREER SUBDIVISION TO MADISON JONES	4.34	08401020300700	HENRY ADDITION 215 ASH STREEY LOT 12 CHAPMAN SUBDIVISION
10124010602900 ROBERTSON RICHARD L	LOT 116 LAKEVIEN NO 4 507 REDBIRD	444.56	SEMELL MARK ANTHONY ET LOC 08510043002000 BMCQLEFORD INEZ CRYER	SI YIP RIES
08411031200410 ROBERTSON RICHARD LEE	LOT 12 BLOCK 15 MADISON JONES ADDITION 50' X 150' 401 NORTH STONE	161.22	09419040801400	DEEC IN DEED BOOK 84 PAGE 363 BLOCK 2 JONESON SLRVEY ADDITION 311 PELICAN LOT 17 BLOCK & KINSHOUGH MEST
00411031700500 ROBERTSON RICHARD LEE	LOT 4 BLOCK 20 MADISON JONES ADD 204 MORTH STONE	173.92	SHARKEY RUBY J ET AL.	END ADDITION   102 MITCHELLY 50' K 125'   LOT 12 BLOCK & MAGNER SOLITHEAST
08411030601200 ROBERTSON RICHARD LEE ETA	E 1/Z LOT 3 BLOCK Z GREER ADDITION 60' X 83' THE MARTH EDWARDS REAR	177.70	SMAM ROBERT 10533030202800 SMAM ROBERT E	ADDITION AND ADDITION NO 4 75 % 125 % IRREG 411 STAR STREET
08510031100600 ROBERTSON RICHARD LEE ETA	LOT 64 BLOCK 6 HOWELL ADDITION 107 VIRGINIA 50: K 138:	422.84	10114021800700 BHAM ROBERT E ET UX	14' OFF MORTH SIDE OF M 100'
OSTICOSILOCTOC ROBERTSON RICHARD LEE EYA	LOT 61 BLOCK & HONELL ADDITION 60 x 138 109 VIRGINIA & 301.303 MARTIN	423.08	10533030402800	JONES ADDITION 409 AVE J
09620021502100 ROBINSON ALBERT E	LOTS 1 2 3 & E 1/2 LOT 4 BLOCK 3 GREER ADDITION 94'897 6'	247.17	SHAN ROBERT E EY UK 10018011400800 SHAN ROBERT ET LIK	201 STAR STREET
07619041600400 ROBINSON CLINTON ET LIK	POLY 4 K WHO C SUBDIALISION	297.21	10015012600500	BLOCK 1 HC SHAME ADDITION 702 HANTER ALEV- LOT 8 BLOCK 14 MC SHAME





COT 1 & 18' OFF MORTH SIDE OF LOT 4 BLOCK # OAK GROVE TO HENRY ADDITION	778.50	SHAM ROSERT ET UX	ADDITION 215 MEST SCOTY
68' K 138'	233.22	10533030406100 SHAM ROBERT ET UN	LOT 62 RISING SLW ADDITION #2 214.39
SIDE LOT & BLOCK AS HEMRY ADDITION 803 & 808 MISS, AVE	23.22	08411040600800 SHAM MALTER LEE ET UN	LOT 6 GREEN ACRES SUBDIVISION 114.41 422 HOPE STREET
76 X 138 P	201.01	08411040600700 SHAM MALTER LEE ET UX	A TRACT OF LAND SITUATED IN SE 80.92 1/4 DESC IN DB 186 PAGE 518
LOT 12 BLOCK 10 AUSTIN & MRIGHT ADDITION (80' × 180') 1800 LEFLORE	2000	08510041500300 SHELTON JESSE	BIL TIP RIE LOT 8 BLOCK 2 MC NEILL ADDITION 46.46
THAT PART OF LOT 64 AS DESC IN DEED BOOK 158 PAGE 234 BLOCK 2 NICHOLS ADDITION	589.12	08510032200400	40' X 120' 415 AVE A
20. X 190.	- na silini sa sa sa sa sa sa sa sa sa sa sa sa sa	SHEPARD HILLIE A	LOTS 11 & 12 & E 1/3 LOT 16 295.07 BLOCK 48 MEMRY ADDITION 607 & 607 REAR MEST MARKET 125' X 162'
50' H 140' NICHOLS ADD	659.07	10114021901800 EMEPMERD MILLIE A	A LOT FRONTING 49 FT ON ST 39.60 CHARLES AND SEING PART OF LOTS
HITTINGTON ADDITION	30.15		T NO 4 Brock 45 MyDison Towes
LOT 4 BLOCK BO COMORES HIGHTS	94.30	10124011101000 SHERMAN SARA B EXECUTRIX	LOT 178 LANGVIEW ADDITION NO 4 146.76
1102 DENEY STREET	A MARKET STATE OF	10124040102500 SHERMAN SARA S EXECUTRIX	LOT 175 LAKEVIEW ADDITION NO 4 199.74 #
209 RUCKER CIRCLE	101.67	10124040102600 SHERNAN BARA B EXECUTRIX	LOT 176 LAKEVIEN ADDITION NO 4 166.96
LOT 3 LESS SO FT OFF EAST END LOT 3 BLOCK S6 MADISON JONES ADDITION	112.23	10124040102700 SHERMAN SARA S EXECUTRIX	LOT 177 LAKEVIEW ADDITION NO 4 166.96
ADDITION TOT AVE J LOT 12 BLOCK 5 GREER 2ND ADDITION	129.66	13336000001016 EMERROD JEROME ET AL	A 0.23 ACRE TRACT OF LAND LYING 208.67 IN PART OF FORMER R B SCH.ATER SCHOOL PROPERTY IN THE SE 1/4
ADDITION 112 AL THOMAS ST AS ITTA BENA MS		10114021800300	836 118 HZM 100' X 120')
Z ACRES LOCATED IN 819 T19 RIM DESC IN DB 193 PAGE 120	127.60	SHERROD LOUISE	M 1/2 LOT 1 LESS 35 FT OFF EAST 58,92 END BLOCK 55 MADISON JONES ADDITION 40 X 60 506 ST CHARLES
LOTS 1 A 2 BLOCK 4 HALEY MEST	297.41	10114011401300 SHERROD LOUSIE NASON MAS	LOT 9 SLOCK 9 LAMAR ADDITION 80.64
END ADDITION 610 FREEDOM STREET	254.47	08411040900700 SIMMONS DAVID MAYNE ET LDI	M 1/2 LOT 10 BLOCK 27 MADISON 149.07 JORES ADDITION 77' X 300'
ALL OF LOT 14 AND 5 FT OFF THE MEST SIDE OF LOT 19 BLOCK 4 KINGROUGH MEST OF OSRR			1020 MIN MAN
A 0.597 ACRE TRACT OF LAND SITUATED IN SLOCK 12 AND LYING	430.95	09620020800900 SIMMS RUTH TOLLIVER	LOTS 9- 10- 11- & 12 BLOCK 2  LOT 23 BLOCK 9- 10- 11- & 12 BLOCK 2
SOUTH OF OLD SPUR TRACK HOORE ADDITION (A) 134' X 391'S X IRREG.		OP619040Z0Z800 SINON MILLIE L ET UX	WESTERS OF MACE ASSESSED.
LOT 6 CYPRESS LANE EMBOLVISION 1008 CYPRESS LANEAUX. LOT 32 EASTOVER HEIGHTS	362.51	13731000001000 SIMS KELSO F	344 HITCHELL 4 1/2 ACRES SITUATED IN UNIT 4
SUBDIVISION PHASE 11.	294.05	ons read p	OF THE PHILLIPSTON PLANTATION AS SHOWN IN MAP SK 1 PO 22 & DESC IN DE 143 PO 414 LESS PART TO USA DESC IN DE 143 PO 454 LESS PART TO ACRES DESC IN DE 145 PO 500 & 1 45 ACRES DESC IN DE 145 PO 500 & 1 45
BY 48 PT N & S IN SM CORNER	160.39		USA DESC IN DB 161 PG 605 R 1 45 ACRES DESC IN DB 211 PG 194 831/30 T16 R16
BLOCK 3 LAMAR ADDITION 808 BONIE LAME	t komuliki koto to olo ili. Politika	09419041100300 SMITH BEN	LOT 4 BLOCK 3 KINSROUGH MEST 55.25
A LOT 30 FT & & M BY 48 FT M & 8 SITUATED IN SM CORNER LOT 14 BLOCK 3 LAMAR ADDITION -HOME-	3 (Millio Version 190.21) 	09917011100300 SMITH FRANC	LOT 11 BLOCK 4 ZOA ADDITION 20.22
LOT 3 BLOCK 7 KINDROUGH MEST	182.24	OBSOPO42806300 ENITH GEORGE E ET LEC	LOT 7 LESS 10 FT OFF MEST END 6.63
END ADDITION LOS JEFFERIES LOTE 11 & 12 BLOOK 13 NCSHAME	169.77	08510032101300	109* X 70*8 X IRRES
ADDITION 123 MEST SCOTT	Ambre en en	SHITH HALEY ET AL	LOT 15 BLOCK 48 MENRY ADDITION 343.81 609 MEST MARKEY 75 X 190
LOT 6 BLOCK 2 KINGROUGH HEST END ADDITION AD 201 HITCHELL ADDITION	117.13	OP620031604100 EMITH JAMES JR ET LDI	LOT 9 & E 1/2 LOT 8 & 3 FT OFF 572.80
LOT 10 BLOCK 14 HALEY HEST END	<ul> <li>Single and the pre-</li> </ul>		78° R 100° C C C C C C C C C C C C C C C C C C
N1/2 LOT 12 BLOCK & KINBROUGH MEST END ADDITION TO	83.45	BULLIN DERRIE IN EL OX	100. (2) X 130. (B)
202 SAMPLE ALLEY 301 NILL LOT 23 RISING SUN ADDITION NO 4.	474.69	10014010200700 BRITH LELIA K (LESSEE) :	AUSTIN A MOISHT ADDITION
425 STAR STREET	-	09034000000400	3 ACCRES SITUATED IN 824 T20
140 PT OFF SOUTH END SECTIONAL LOT 9 LYING EAST OF MAY 49 E S32 TZZ RIM	163.92		834 TZO RIE LESS ROAD
		SHITH RALPH GUY	LOTS 4 B & 6 LEES PART DESC IN D Z68.69
LOT 7 BLOCK 18	642.73	10114021500600	BLOCK 9 NO SHANE ADDITION 511 & 511 1/2 AVE H LOT 7 BLOCK 61 HADISON JONES 99.46
2 ACRES DESC IN DB 212 PAGE 289	716.25	SHOTHERRAN LOUISE ET AL	ADD GIB AVE 1
SZI TZZ RIM	CU TO BOY HAM	OBSICCZ1800700 SOUTHWORTH FISHER III	LOT 3 & 30 FT GFF EAST SINE LOT 290,49 4 LESS 50 FT H 200 FT DESC IN 08 191 PAGE 301 LLE FT SUP ADDITION



်မေးမေးခဲ့ (ဆိုဆိုဆို အဆိုသည် သည်။ သည် သို့ သည် အဆိုဆိုဆို သည် သည်။ အဆိုဆိုဆိုသည်။ အဆိုဆိုဆိုဆိုဆိုဆိုဆိုဆိုဆို

. 09419020100500	PART OF LOT 7 GREER COLLEGE 441.54	TYSON JOHNNIE MAE	ADDITION 417 & 419 BARRENTI
STEVENSON EMETT	SUBD LESS THAT PART IN DB 193 PG 696 B19 T19 RIM	10114020101200 TYEON JOHNNIE MAE	LOT 16 BARRENTINE :
09419020200700	A LOT IN N 1/2 LOT 4 GREER COLLE 618.36	10114020101300	421 6 423 BARRENTII
STEVENSON EMEETT	SUBDIVISION S/S MILLER ROAD 230(S) X 350(S) X IRR	TYSON JOHNNIE MAE	ADDITION 425 & 427 BARRENTINE
09620020600900 STEVENSON EMMETT	LOT 1 BLOCK 9 GREER 2ND 44.79 ADDITION	10114021301400 TYSON JOHNNIE MAE	LOT 1 LESS 112' OF
09419020200600 STEVENSON EMMITT	THAT PART OF A RETANGULAR TRACT 12.83 OF LAND IN THE E 1/2 OF THE 1/4 BEING IN LOT 3 GREER'S	10425000001700	THAT PART OF LOT 4
	COLLEGE SUBDIVISION LESS PART TO HIGHMAY LESS TRACT IN SM CORNER	TYSON JOHNNIE MAE	PLACE 825 TIP RIE
	DESC IN DB 264 PG 2911LESS LOT DESC DB 279 PG 616 519 719 RIM 18°S X 130'B X IRNEG	TYEON JOHNNIE R	LOT 10 BLOCK 51 MA JONES ADD 101 REAR & 517 AVE
08510010300300 STEMART KENNETH BRADDOCK	LOT 3 BLOCK 11 SPENCER ADDN 208.61	13730000001000	REAR AVE
08411031400500 ETEMART MILLARD R ET AL	LOT 10 BLOCK 16 MADISON JUNES 147.76	U S A (FMHA)	PLANTATION LYING SE
	305 NORTH STONE		PARCEL DESC DE 250
OP618030200100 STEMART MILLARD R ET AL	1.42 ACRES IN EM 1/4 LESS 0.01	19730000001020 U S A (F194A)	PLTN LVING SOUTH OF DAYOU AND EAST OF P
00411020400700 STOCKETT T G	LOT 4 BLOCK E RIDGECREST	4.4	DB 250 PG 307 S30 T
	BOX R65 CLARKSDALE HISS 30614	14204000000900 USSERY DONALD ET UX	SIT IN LINIT 37 PHIL
10533030600000 STOKES DONYALE L	RIBING ELIN ADDITION NO 4	08408040200100 UTROSKA MICHAEL R	LOT 1 BLOCK 15 FRA
04016000005800 STOREY JEFF B (LESSEE)	LOT 65 BRALEY CAMPSITE 60.08 SUBDIVISION S16 T21 R1E	09420010900200	100' H 200"
09619040301000 ETRONG ROBERT	LOT 11 DLOCK 6 KIMBROUGH MEST. 146.94	VAIL RAY	HALEY ADDITION
09619040901200	702 DOUGLAS	10015012701400 VALENTINE M C ET UX	LOT 10 BLOCK 19 MC
STUCKEY ZENOBA ET UX	END ADDITION 102 CENTER STREET	10015012701500	LOT 9 BLOCK 19 MC
10412040500800 SULLIVAN JANICE O ET AL	LOT 30 RISING SUN ADDITION NO 3 304.07	VALENTINE M C ET IX	ADDITION
	70' X 125' LOT 10 BLOCK 74 MADISON JONES 159:64	09619030201210 VASSER CLINT	A 1.41 ACRE TRACT (
10114022201300 BLALIVAN LOUIS BERNARD	ADDITION 909 BROAD BO' N ADO	09619030200800	AN IRREGULAR SHAPEI
09420032100200	LOTS 147 148 & 149 LESS 15 FT 193.09		OF THE SM 1/4 S19
SUMPLIFIST BANK	OFF MEST BIDE LOT 149 BLOCK 14 TOMN OF ITTA BENA SOS THURHAN	HADE LEMMIE LEE GRIDGS	A PARCEL OF LAND 1: SITUATED IN SE 1/4 SO TIS RIM BLOCK 1
08412040800700	135' X 128'	11709000001800	ADDITION 100' X
SUTTON JANICE P	PART 2 2907 CADILLAC COVE	MADE TERRY	NE 1/4 DESC IN DB
10014020100800 SUTTON SAMRIE JR	80' OFF SOUTH ENDS LOTS 7-9 147.08 ELOCK 6 AUSTIN & HRIGHT ADDITION	10114012105900 MALKER BILLY GENE ET AL.	LOT 9 & 10' OFF EOL
04629040101500	A PARCEL OF LAND CONTAINING 0 69 110.38	12718000000300 MALKER CHARLENA G ET AL	OF LAND IN M 1/2 OF
SUTTON SAMMY	ACRE SEING A RECTANGULAR PARCEL OF LAND OFF THE MESTERLY SIDE OF ILL CENTRAL RR DESC IN DEED BOOK	The Assessment of the State of	NM 1/4 SIO TIO RIM
	162 PAGE 499 LESS PART DEEC IN D 207 PAGE 604 S29 T21 RIM	12813000000100 MALKER CHARLENA B ET AL	OF LAND IN THE E 1.
10114040901200 SUTTON VIRGINIA		08504040100100	LESS ROAD O.3 ACRE
13336000001019 SMINNEY JOE ET UX	IN PART OF FORMER R B SCHLATER	MALKER CHARLES A JR	ADDITION 130Z POPLAR
The second of the second		MALKER CHARLES A JR	47 1/2' OFF NORTH I
10533030406400 TAYLOR ISRIL ET AL	536 T10 RON 621 X 1365 X 1RREQ LOT 59 RISING SUN ADDITION NO 2		ADDITION 50 X 48 211 1/2 EAST JEFFEI
13334041200510	RISING SAN ADDITION NO Z 100 BOYD CIRCLE 37 1/2 OFF THE SOUTH SIDE OF LOT 48.70	10218030100120	A TRACT OF LAND 10: LYING SOUTH OF HMY LOCATED IN THE E 1.
11709000002900	P BLOCK & VILLAGE OF MONGAN CITY	MALKER DOUG JR ET LD:	E 1/2 OF UNIT 4 IN
TAYLOR LEMNIE GRIGOS	POLITICAL ACTION ACTION AND AREA	10114020801406 AL	M 1/2 LOT 10 BLOCK
10015012701700 TAYLOR LOLA	PARTS OF LOTS 5 & 6 DESC IN DB	08504040901900	415 ASH STREET
1	ADDITION 110 MEST TAFT 50' X 42' X IRREG	MALKER MARGIE GLOVER	THAT CERTAIN TRAC LAND SITUATED IN LI SUBDIVISION LOT 11
08509010809600	LUT 9 MALLACE E JOHNSON SUBD 146.04	agradia in the	IN DB 133 PG 369 I
THARPE JOHN EARL ET LIX	80 1 64' X 140'	12321030700400 MALKER PETE ET UN	LOT 4 BLOCK 19 TON

61D					
67 · · · · · · · · · · · · · · · · · · ·		LOT 72 THIN LAKES EAST SUND	287.84	08509040900100 MALL ROY LEE III ET UK	TOT 4 BLOCK 7 PLE 708 NEST CLAISOFNS 100' X 200'
		LOT 35 MESTGATE SUBD	100.65	10018012000600 MALTON JEFFERY L	LOTS B & P LESS N BLOCK & MCSHANE AI 317 REAR NOEL
17- 10 T	9619041600900 HOMAS/JESSIE MAE	LOT 9 K AND C SUBDIVISION	142.61	10533030400900	60. X 60.
;	4821000901200 HOMAS JOHN ESTATE	147- 203 -COZETTE T THURMAN- SE 1/4 OF SE 1/4 0 E 1/2 OF	582.42	MALTON HILLIAM ET UX 08509042700100	114 RUCKER CIRCLE
th all	10 A 10 A 10	SN 1/4 OF SE 1/4 DESC IN DEED BOOK 129 PAGE 306 & DEED BOOK 14 PAGE 203 LESS PART FOR HOME S21 T17 R2M SMIFTONN	er.	MANSING VICTOR B ET AL.	PG 45Z BLOCK 3 KIP 70° X 198° LOT 56 BROWNING S
	96200203 <b>00500</b> HOMAS MARY	LOTS & & 9 BLOCK & GREER 2ND ADDITION 108 AL THOMAS	66,84	MARD DARLEME 10015022900100	PHASE 1 4313 KING CIRCLE LOT 2 BLOCK 62 HE
T	9620020400300 HOMAS TOM	LOT 4 & M 1/2 LOT 3 ELOCK 6 GREER 2ND ADDITION	135.93	MARD LILLIE F	801 DENEY STREET 50' X 138' A TRACT OF LAND LY
	1620030900900 HOHPSON HUGH R	202 AL THOMAS LOT 14 & 51/2 LOT 13 BLOCK 15 HALEY MEST END ADDITION	ا در دورون در در دورون	HARD SHARREN	N 1/2 OF THE M 1/2 KIMBROUGH ADD HEST 77' X 103' X IRREG
	9619041300200 HOMPSON I D ET UX	220 MORRIS A PARCEL OF LAND CONTAINING 1 000 ACRES SITUATED IN SEI/4		10015010201700 MARD MILLIE JAMES ET UN	S 1/2 LOT 9 ELOCK ADDITION LESS 25' OF 8 1/2 DESC IN
	SS10011500900	AND DESC IN DB 205 PAGE 793 S19 T19 RIM	274.69	10015022000500 MARD MILLIE JAMES ET UM	1 120 AVE G LOTS 12 & 13 BLOCK ADDITION
	HOMSON CHARLA HOOD	IN DEED BOOK 147 PAGE 385 75 FT X 130 FT BLOCK K MILSON - MARRIS ADDITION 612 CROCKETT	i og gillio Presidente	10015023700900 MARD MILLIE JAMES ET UK	712 HENDERSON STREE
	8411041301200 IPPO DEVELOPMENT INC	76 X 130 LOT 37 GREEN ACRES SUBDIVISION SOCKIMMEY STREET	83.70	10114023000800	HENRY ADDITION 609 PALACE 631 OFF NORTH END I
	8509041500400 IPPO DEVELOPMENT INC	LOT 5 & M 1/2 LOT 4 BLOCK 5		HARD MILLIE JAMES ET UK	DE 100 PG 103 BLOK MADISON JONES ADDIT 410 STATE
	85090428030 <b>00</b>	707 NEST JEFFERSON LOT 1 LESS PART DESC IN DEED		09620031602200 HASHINGTON MILDRED C 06102000000300	LOT B MCGEOY ADDIT
II ,	170900001400	BOOK 61 PAGE 581 BLOCK 5 MEST KIMBROUGH ADDITION A LOT IN SM 1/4 OF NE 1/4 LYING		MASHINGTON PERCY L ET LOX 10114011100400 MASHINGTON PERCY L ET LOX	NE 1/4 SZ TZON R11
		NORTH OF PUBLIC ROAD & SOUTH OF MOSQUITO LAKE BEING MEST OF HIGHMAY BLOCK I ALEXANDRIA ADDITION SP TIEN RIM		And the second	NORTH SIDE LOT 5 & NORTH SIDE LOT 7 & PART DESC IN DEED I PG 15P BLOCK 11 MII
	8510020300300 OLLISON FRANCES BROWN	LOT 7 BLOCK 11 BOULEVARD ADDITION 219 EAST CLEVELAND	341.96	10114011300800 MASHINGTON TERESA ET AL	LOT I BLOCK TO LAM
<b>1</b>		LOT 10 BLOCK 2 HALEY MEST END	18 July 18 1	10015013200500 NATTS EVELYN & PARKER	LOT 6 BLOCK 29 HC ADDITION 211 NEST TAFT
	OTTEN HARBARA V	LOT 41 EROWNING SUBDIVISION PHASE I 4353 KING CIRCLE		09619041600200 MEATHERS ANTHONY ET UN	LOT 2 K AND C SUPD) (02 MELSON 75 X 126
	OMERS TOPPRIE C	LOT 16 BLOCK 0 MAGNER COLTREAST ADDITION 50' X 100'		09619040800300 MEAVER ROBERT (LE)	LOT 4 BLOCK 2 KINDS END ADD 105 MITCHELL
		A PARCEL OF LAND CONTAINING 11 0 ACRES SITUATED IN SEC LOT 11 DESC IN DEED BOOK 161 PAGE 68 SZ 116 RZH	52.42	10015021300800 MEDB BARBIE GOLLIDY	48 FT OFF EAST END 14 BLOCK 57 HENRY # 409 MEST HENRY STRE
	OMNEEND ROBERT LOVE	THAT PART OF SE 1/4 OF EN 1/4 S3 TIGN RZM LESS 0.9 ACRES ROAD		10015015400300 NEST YALMADGE ET UX	PART OF LOTE 1 & Z
	6003000001000 OHNSEND ROBERT LOVE	E 1/2 OF NM1/4 OF SM 1/4 LESS 11 9 ACRES LYING NORTH OF. BECKHAM BAYOU DESC IN DB 161	148.33		08 82 PG 219 BLOC HENRY ADDITION 322-324-326 & 328 98 14 80 X IRREG
	6003000001100	PG 66 S3 T16N R2M SE 1/4 & SE 1/4 OF NM 1/4 & . NE 1/4 OF SM 1/4 & 3 6 ACRES IN	915.20	10015024000800 MEST TALMADGE ET UX	LOT 2 BLOCK H OAK ( HENRY ADDITION 902 PARIGNAY
	to the second of	SN CORNER OF N 1/2 OF NE 1/4 & LESS 8 64 ACRES DESC IN DU 70 PG 223 S3 T16N R2N		10632000002800 MESTERN INC	A PARCEL OF LAND IN LOT IS EAST OF HAY I IIIII AIV DESC IN
	0124010400200	LESS 6 6 ACRES ROAD LOT 6 LAKEVIEW ADDITION NO 2 S24 119 RIE 122 SMAN DRIVE	146.22	0020000104200	S32 (19 R1E
	10113030400610	A PARCEL OF LAND LYING IN THE	125.63	10114010600700	LOT TO BLOCK 6 MILE 209 FIRST AVE HORTS
	98308040100100	SI3 TIP RIE LOT 1 BROWNING SUBDIVISION		MHITE EDISON ET UN 08510041101400 MHITE JOANN ET AL	150 FIRST AVE NORTH
	6308040100200	94'8X 145 4'8X IRR	202 87	09620031202800 MHITEHEAD EDMARD	LOT 13 BLOCK 6 HALE 212 LINCOLN
6 1	URNER HINNIE	LOT 11 BARRENTINE & MCCAIN	176.81	06309040101800 MHITEHEAD SHARON D	PHASE T
	10114020100800	401 & 403 BARRENTINE LOT 12 BARRENTINE & MCCAIN ADDITION	147.60	08411040201310 NIER JAMES G ET UN	LOT 28 LESS 107' OF 2 LESS 265' OFF SOL GRENADA BLVD ADDIT!
	TYSON JOHNNIE RAE	401 & 403 BARRENTIME LOT 12 BARRENTIME & MCCAIN ADDITION 405 & 407 BARRENTIME LOT 13 BARRENTIME & MCCAIM ADDITION 409 & 411 BARRENTIME LOT 15 BARRENTIME LOT 15 BARRENTIME & MCCAIM	154.08	06003000000600 NIER ROBERT ET LIN	108 H 108
Ų	1950 JOSSEE ROS 10114020100900 1750N JOSSEE ROS 10114020101100	409 & 411 BARRENTINE	156.08	10114010900100 WIGGINS BERNARD DENAYNE	LOT & & LOT & BLOCK ADDITION
	71.00 mg 10.00		to differ him		





### Commonwealth, Greenwood, Miss., Friday, August 19, 1994—Page

				`	-
	ADDITION 417 8 419 BARRENTINE		-	2002 CARROLLTON AVE	4.1
	LOT 16 BARRENTINE & MCCAIN	156.09	08412030800900 NIGGINS GRANVILLE EARL JR	LOT 82 GREEN ACRES SUPDIVISION 50' x 150'	60.51
	421 G 423 BARRENTINE LOT 17 BARRENTINE & MCCAIN ADDITION 425 B 427 BARRENTINE	156.08	08411030400300 MILLHITE HUBERT ET UN	LOT 15 BLOCK 34 MADISON JONES ADDITION 112 NORMAN 50' X 155'	443.:14
	LOT I LESS 112" OFF NORTH END BLOCK 61 MADISON JONES ADDITION 506 8 506 1/2 AVE L	170.33	09620031602600 MILLIAMS BORBY J & ROSIE	N 1/2 OF LOTS 1 & 2 AND 25 FOOT STRIP OFF THE BAST SIDE OF LOT 3 BLOCK 7 KIMBROUGH NEST OF DERR	229.24
	THAT PART OF LOT 4 DESC IN DEED BOOK 170 PAGE 198 MAYFIELD PLACE 825 TIP RIE	412.86	10015021200900 HILLIAMS CURTIB	50 PT OFF EAST END LOTS 11 & L4 BLOCK 58 HENRY ADDITION	208.33
	LOT 10 BLOCK 51 MADISON JONES ADD 101 REAR & 817 AVE J. 102 & 108 REAR AVE 1	359.24	10015023400200 MILLIANS CUNTIS G ET UN	506 MEST HENRY 50' X 90' LOT 3 & PART OF LOT 2 BLOCK 69 HENRY ADDITION	197.41
	THAT PART OF UNIT 5 PHILLIPSTON PLANTATION LYING SOUTH OF ALLIGATOR BAYOU AND MEST OF	23.04	10015014600300 NILLIAMS EVELYN	905 DENEY STREET PART OF LOT 16 BLOCK 40 HENRY AD 830 MALTHALL	55.69
17-1- 17-1- 18-1- 18-1-18	PARCEL DESC DB 250 PG 307 S30 T18 RIE	5.91	09420021700800 MILLIAMS JAMIE ET LD	LOTS 23 AND 24 BLOCK 4 GREER ADDITION 705 HOBSON STREET	188.01
	PLIN LYING SOUTH OF ALLIGATOR CAYOU AND EAST OF PARCEL DESC DB 250 PG 307 S30 T18 R1E 100'S X 180'S X IRRES		10015021201000 MILLIAMS JEAN MARIE	34' & 9" OFF EAST SIDE OF M 1/2 LOTS 12 & 13 BLOCK 50 MENERY ADDITION 504 MEST MENERY	146.14
	ONE ACRE DESC IN DB 214 PG 61 SIT IN UNIT 37 PHILLIPSON PTN S4 T17 RIM	494.61	19336041300600 MILLIAMS JOHN HENRY ET UX	LOT & BLOCK 11 VILLAGE OF MORGAN	107.00
	LOT 1 BLOCK 15 FRAISER CONNECTAL ADDITION 100' X 200'	171.17	08412030601400 MILLIAMS LOUISE HARRIS	LOT 68 GREEN ACRES SUPDIVISION 50' X 150' 411 KINNEY STREET	118.26
197	LOTS 3 AND 4 BLOCK 39 MALEY ADDITION 319 MCELER LOT 10 BLOCK 19 MC SHAME	480.04	19936000001012 MILLIAMS MARY LOUISE	A 0.23 ACRE TRACT OF LAND IN THE SE 1/4 BEING A PART OF FORNER R B SCHAATER SCHOOL PROPERTY S36 TIG RZM 80' X 125' X IRREG	41.25
Salar 1	ADDITION 118 MEST TAFT LOT 9 BLOCK 19 MC SHAME	62.87 26.48	13336000001020 HILLIAMS MARY LOUISE	A PARCEL OF LAND CONTAINING 0 24 ACRES LOCATED IN OLD SCHOOL SITE AT MORGAN CITY DESC IN DD 245 PG 463 85' X 125'	216.21
	ADDITION 116 MEST TAFT A 1.41 ACRE TRACT OF LAND IN THE	110.72	09620031101800 MILLIAMS MELVIN	LOTE 10 BLOCK 5 HALEY MEST END	55.26
	SE 1/4 OF THE SH 1/4 DESC AS TRACT II SIP TIP RIN AN IRREGULAR SHAPED TRACT OF	63.84	09420031101810 MILLIAMS MELVIN L ET UN 09420030400800	LOT 11 BLOCK 5 MALEY MEST END ADDITION LOT 7 BLOCK 18 MALEY MEST END	55.281 mui 59.681
	LAND IN THE 8 1/2 OF THE E 1/2 OF THE SN 1/4 S19 T19 R1M 40' X 290' X IRREG		MILLIAMS ROSIE M ET AL OP419040700900 MILLIAMS SILAS III ET UN	LOT 15 BLOCK 2 MESTFIELD PLACE ADDITION	110.96
es i	A PARCEL OF LAND 100 FT SO SITUATED IN BE 1/4 OF NE 1/4 SY TIB RIN BLOCK I ALEXANDRIA ADDITION 100' X 100'	79.09	08509011604500 MILLIFORD MILLIAM L	317 NITCHELL  LOT 24 GREENHOOD HONES ADDITION 346 MEST ADAMS	284.98
	A PARCEL OF LAND IN SN 1/4 OF NE 1/4 DESC IN DB 104 PG 71 SP T16 RIM	124.33	10015011100500 MILEON ARME MAE	LOT 4 BLOCK 29 HENRY ADDITION 213 VARDAMAN	171.28
	LOT 9 & 10° OFF SOUTH SIDE OF LOT 8 BLOCK 13 MILLIAMS ADDITION THAT PART OF A 36.0 CARE TRACT	71.75 67.77	09619040900600 HILSON CLORA MARIE SMITH	LOT 2 BLOCK 1 KIMBROUGH MEST END ADDITION 113 HITCHELL	141.95
	OF LAND IN H 1/2 OF S 1/2 OF NH 1/4 SIB TIB RIM (LESS ROAD O.5 ACRES)		10016022800500 MILSON JENNIFER	LOTS 1 & 4 & 18 FT OFF NORTH SIDE OF LOT 5 BLOCK 45 HENRY ADDITION SOO 8 SOO REAR DEMEY STREET	231.73
	THAT PART OF A 26.0 ACRE TRACT OF LAND IN THE E 1/2 OF SE 1/4 OF NE 1/4 513 T18 R2M (LESE ROAD 0.3 ACRES)	<b>55.49</b> 3 ( - 7.5)	10114041601400 MILSON LINDA	LOT & BLOCK 11 MAGNER SOUTHEAST ADDITION SO N 94	30.33 
	LOT 3 BLOCK 1 HOME ACRES ADDITION 1302 POPLAR	329.9i	04931030500300 MILSON MIMS 8 11 10113040200800	LOTE 12 & 13 BLOCK 8 LANE ADD 50 X 130 LOT 12 BLUELAKE ADDITION NO 2	115.03 115.03 E-1
	47 1/2' OFF MORTH END OF E 1/2 LOT 6 BLOCK 26 BOULEVARD ADDITION 60 X 48 211 1/2 EAST JEFFERSON	227.58	WILSON RUBY ET AL.	212 MEADOMBROOK 110' X 170' LOTS 3 & 4 LESS 28 FT OFF SOUTH	361.85
F	A TRACT OF LAND 108 FT X 136 FT LYING SOUTH OF MMY 82 AND ALSO	34.58	MILSON VIRGIE & ESTATE	SIDE LOT & BLOCK 36 MALEY 72' N 108'	eco. PLD:
	E 1/2 OF UNIT 4 IN THE SE 1/4		10015011600500 MILSON MILLIE 10015013500400 MILSON MILLIE	LOT 7 BLOCK 1 MC SHAME ADDITION LESS THAT PARY DESC IN OB 141	13.58 800
N.	ADDITION 415 ASH STREET -1301 MAGNOLIA-	160.99	HILEON MILLIE	LOTS 6 8 7 BLOCK 26 NC SHAME ADDITION 110 BAST YAPT 50' X 100'	112.79
ill.	THAT CERTAIN TRACT OR PARCEL OF LAND SITUATED IN LEGAL SUBDIVISION LOT 11 S4 T19 R1E IN DB 153 PG 249 IRR TRACTS N OF		10015014001000 MILEON MILLIE ET LDI		
	VAZOO RIVER LOT 4 BLOCK 18 TOWN OF BIDON  \$ 1,330.9 5 10.1.513	202.85	MINSTEAD RUDGLEN R ST LOC	117 CONTINO CREW	298,30

٠,			***		· _ · <del></del>	
-	612					
	III ET UX	LOT 4 BLOCK 7 PEEL ADDITION 708 MEST CLAIDORNE 100' X 200'	Y02.96	WINTERS JAMES E III ET UK	A PARCEL OF LAND CONTAINING 0.21 175.6 ACRES IN THE NI/2 OF EI/2 OF THE SMI/4 LYING NORTH OF PAVED ROAD S19 T19 RIM	,
-	* L	LOTS 8 & P LESS N 1/2 THEREOF BLOCK & MCSHAME ADD 317 REAR NOEL	83.39	06510011400900	75' X 125'	£27 /
	O M ET UX	50' X 50' LOT SO RISING SUN ADDITION #2 114 RUCKER CIRCLE	<b>814.04</b>	HOOD DON TAYLOR	105 X 150 X IRREG SOI EAST CLAIBORNE	
	R B ET AL	PART OF LOT 8 DESC IN DB 174 PG 452 BLOCK 3 KIMBROUGH ADD 70' K 198'	378.48	13730000001010 MOODROOF MENDELL	AN TRREGULAR SHAPED PARCEL OF 11.2 LAND IN SE CORNER OF UNIT 5	
	٠	LOT 56 BROWNING SUBDIVISION	296.48	13731000000710 NOODROOF MENDELL	S30 TIB RIE  TRACT OF LAND IN N 1/2 UNIT #5 216.9  PHILLIPSTON PLANTATION	. <i>Y</i> c
-	<b>*</b> 0	4313 KING CIRCLE  LOT 2 BLOCK 62 HENRY ADDITION BOI DENEY STREEY	161.16	10015013400500	\$31 TIEN RIE LESS ROAD O 2 ACRE	
	:o	50' X 138' A TRACT OF LAND LYING IN THE N 1/2 OF THE M 1/2 OF PLOCK Z	122.07	MOODS BERNIESTINE S	LOT 7 BLOCK 27 MCSMANE ADDITION 113 M TAFT ST GREENHOOD MS	(30)
ĺ		KIMBROUGH ADD MEST OF DERR 77, X 103 X IRREG S 1/2 LOT 9 BLOCK 20 HENRY		10015022400100 HOODS DAVID H ET LIK	60' OFF NORTH END LOT 1 DESC IN 62.83 DB 160 PG 341 BLOCK D DANNES & 5 PHILLIPS TO THE HENRY ADDITION 700 PARKMAY	
	AMES ET UX	S 1/2 COT DEDCK ZO HEIGHT ADDITION LESS 25 OFF MEST END OF-S 1/2 DESC IN DB 105 PG 166 120 AVE 8	76.48	08411041501810 MOODS J C	A TRACT OF LAND DESC AS THACT II 166.31 LYING 76FI EAST OF MADIS/M AVE	<u>ا</u>
	IO IAMES ET LIX	LOTS 12 & 13 BLOCK 59 HENRY ADDITION 712: MENDERSON STREET	207.49		A FRONTING ON CAG RR IRREGULAR TRACT SOUTH OF VAZOO RIVER S11 T19 RIE BOX99XIRREG	s: \
	O AMES ET LIX	A TRACT OFF EAST END LOTS 2 & 3 DESC IN DB 107 PAGE 145 BLOCK 66 MENRY ADDITION	212.00	08411841501800 HOODS J C	A STRIP 60' MIDE IN SE CORNER 184.00 DESC IN DB 162 PG 60 IRREGULAR TRACTS SOUTH OF YAZOO RIVER	
l	O AMES ET UX	63° OFF NORTH END LOT 1 DESC IN DE 100 PG 103 BLOCK 69	77.11 //	08509040500500 HOODS SUE H ET AL	N 1/2 LOTS 9, 10 & 11 BLOCK 4 152.42 HOWELL HIGHLAND ADDITION 205 BEATRICE	z
		MADISON JONES ADDITION	4/4/ 	10015011800800 MOODY GARY J	LOT 10 BLOCK 4 MC SHANE ADDITION 414 0	3.5 (2
	LDRED ¢	LOT & MCGEOV ADDITION NO 1	419.52	A policy of the control of the contr	603 & 603 1/2 AVE E. 609 & 609	• • • •
	ERCY L ET LOC	0 615 ACRE SITUATED IN M 1/2 OF ME 1/4 52 TOON RIE	130.89	10015012500100 MOODY GARY J	LOTS 1 & 2 BLOCK 15 MC SHANE 198.0	<b>1</b>
	ERCY L ET UX	NORTH SIDE LOT 6 & 4 FT OFF NORTH SIDE LOT 7 & LESS THAT PART DESC IN DEED BOOK 133 PG 169 BLOCK 11 MILLIAMS ADD	e gan i dengi. Mgag	10015013500610 MOODY GARY J	800-802-804 & 806 AVE E  A 35 FT X 82 FT TRACT OF LAND OFF THE NORTHEAST SIDE OF LOTS  172.56	÷
	· · · · · · · · · · · · · · · · · · ·	203 & 303 1/2 FIRST AVE NORTH	67.62	10015013500800	10 0 11 BLOCK 26 MCSHANE ADD	iin.
	RESA ET AL.	LOT 6 BLOCK 29 MC SHANE	43.09	MOODY GARY J		5 1.1
	IO KONY ET LOK	311 MEST TAFT  1 VI LOT 2 K AND C SUBDIVISION 102 NELSON	258.78	MOODY GARY J	LOTS 1 & Z DESC IN DB 153 PG 338 199.31 BLOCK 4Z MCSHANE ADDITION 50' X 100'	î.
	10	TO' X 125' LOT 4 BLOCK 2 KIMBROUGH MEST	55.25	10015014500200	1000. 1002. 10048 1006 AVE F H 1/2 LOT 2 BLOCK 43 HENRY	
	(LE)	END ADD 105 MITCHELL 49 FT. OFF EAST END LOTS 11 8	te i salah k Kacamatan	the state of the s	ADDITION 25 X 150 121 & 121 REAR PALACE STREET	
	WILLDY 1.57	14 BLOCK 67 HENRY ADDITION 408 MEST HENRY STREET 48: X 90'	167.93	HOODY GARY J		: ::
	DO ET LIK	PART OF LOTS 1 & 2 DESC IN DB 52 PG 119 LESS THAT PART DESC IN DB 62 PG 219 BLOCK 1	621.04	10015040201900 HDODY GARY J	8 1/2 LOTS 1-3 PLOCK 18 221.67	'n.
		HENRY ADDITION 322-324-326 & 328 JOHNSON 99' X 80' X IRREG		<ul> <li>D. A. C. S. March, Phys. Lett. 57 (1997)</li> </ul>	75' X 50' 100,100 1/2,102'& 102 1/2 MCGENEE STREET	
	20 E ET UX	LOT 2 BLOCK H OAK GROVE TO HENRY ADDITION 902 PARKHAY		MOODY GARY JOE	LOTS 7 & 10 BLOCK 66 MADISON 571.54	
	<b>30</b>	LOT & EAST OF HMY BEING TRACT I	.769.34	10015015200500 MOODY NELVIS C ET LD	707 AVE L APT. A:C:D:E:F & G LOT 10 & 12 FT OFF EAST END LOT. 7 BLOCK 3 HENRY ADDITION	01 194
	DO ET LOX	S32 TIP RIE LOT 42 BROWNING SUBDIVISION PHABE: 1 KW	292.67	10015015200600 MOODY MELVIS C ET LIK	LOT 11 BLOCK 3 HENRY ADDITION 620.90	30 ·
	DO ET UX	LOT 10 BLOCK & MILLIAMS ADDITION 209 FIRST AVE NORTH	146.92	10015024200300 MRIGHT LEVON	LOT 10 & 12 FT OFF EAST END LOT. 130.21 7 BLOCK 3 NEMBY ADDITION 220.90 423 MAIN STREET SOUTH SIDE LOT 49.06 9 BLOCK 10 ACK GROVE TO MEMBY ADDITION 49.06 ADDITION 1010 PARKMAY	-
	ET AL	150 FT MSS X 50 FT ERM BEING PART OF LOTS 5 8 AP BLOCK 10 DOUGLAS ADDITION	92.59	104250000000500 NRIGHT ROGER LOUIS ET UK	ADDITION 1010 PARKHAY A PARCEL OF LAND DEEC IN DB 222 155.47 PAGE 795 SZB 719 RIE LOT 4 LEES STATE HIGHAY BLOCK 59.49 77 MADISON JONES ADDITION 135-0203 706 STATE LOTS 11 & 12 BLOCK 19 MALEY 107.49	
	OO AARD	LOT 13 BLOCK & HALEY MEST END	167.99	10114029300300 MRIGHT VESTER ET LO	LOT 4 LESS STATE MIGHANAY BLOCK 59.49 72 MADISON JONES ADDITION 135-0203	pin.
	OO ARON D	LOT 10 BROWNING SUBDIVISION	292.67	09420031101000 YOUNG ANNIE 0	72 MADISON JONES ADDITION 130-0200 706 STATE LOTS 11 & 12 BLOCK 19 MALEY MEST END ADDITION 10 TO THE TOTAL PROPERTY OF THE PRO	90 . na
	10 ET 601	LOT 28 LESS 107' OFF NORTH END	355.00	We have made every effect to	fourthe check this tax list. If your name annears in service	RU BU
	<b>00</b>	108 X 406				en GR
	OO ARD DENAYME	NE 14 OF SE 1/4 SP TZO RIE	609.41		Tax Assessor and Collector Leftore County, Mississippi	les Les
	HID CENATIVE	NE 14 OF SE 1/4 SE TZO RIE	شاند وراد د	the and the second of the second of the second	August 12 & 19, 1984	
		■ 5.8			1 1 1 1 1 1 1 1 1 1 1 1 1 1 1 1 1 1 1 1	

- 'Order that warrant issue to Jackson Construction Company of Grenada, Inc. in the amount of \$27,896.80 representing pay request No. 7 for Allied Enterprises renovation and payable from General Account (Vocational Rehabilitation)
- Order that warrant issue to James W. Burgoon, Jr. in the amount of \$5,150.00 representing payment for services rendered in connection with \$530,000 General Obligation Public Improvement Bonds, Series 1994 and payable from General Account (GO Public Improvement Bonds, S1994)
- Order that warrant issue to Commonwealth Publishing Company, Inc. in the amount of \$586.28 representing payment for legal advertising in connection with \$530,000 General Obligation Public Improvement Bonds, Series 1994 and payable from General Account (GO Public Improvement Bonds, S1994)
- Order that warrant issue to Webb Franklin in the amount of \$500.00 representing payment for State's Bond Attorney fee in connection with validation of \$530,000 General Obligation Public Improvement Bonds, S1994 and payable from General Account (GO Public Improvement Bonds, S1994)
- Order that warrant issue to Watkins, Ludlam and Stennis in the amount of \$6,267.92 representing payment for services rendered and expenses incurred in connection with the issuance of General Obligation Public Improvement Bonds, Series 1994 and payable from General Account (GO Public Improvement Bonds, S1994)
- Order that warrant issue to Willis B. Brumfield in the amount of \$604.00 representing fees for filing, copying and certifying in relation to validation of \$530,000 General Obligation Public Improvement Bonds, Series 1994 and payable from General Account (GO Public Improvement Bonds, Series 1994)
- 0rder that warrant issue to Valley Bank in the amount of \$180,000 representing payoff of principal balance of the Promissory Notes dated March 2, 1992, and payable from General Account (GO Public Improvement Bonds, Series 1994)
- Order that warrant issue to Valley Bank in the amount of \$239.61 representing interest due on Promissory Notes dated March 2, 1992, and payable from General Account (Fire Protection)

ORDER RECEIVING TABULATION OF BIDS FOR INVESTMENT OF \$960,000.00 GO PUBLIC IMPROVEMENT BONDS, SERIES 1993 FUNDS; \$331,000.00 GO PUBLIC IMPROVEMENT BONDS, SERIES 1994 FUNDS; AND \$1,256,369.83 ROAD AND BRIDGE BONDS, SERIES 1994 FUNDS

		LEFLORE	CO, MS INVESTM	ENTS
			TEMBER 9, 1994	
FUND	AMOUNT		DUE DATE	DATE OF INVESTMENT
GO PUB IMP BDS, S 1993	\$960,000.00	31	OCTOBER 10	SEPTEMBER 9, 1994
NAME OF BANK	CONTACT PERSON	AMOUNT	DAYS RATE YEAR	IN DAYS INTEREST
SUNBURST BANK-GWD Deposit Guaranty Valley Bank	MARY FAYE SMITH MARTHA PARKER ANNETTE CORLEY	960000.00 960000.00 960000.00	0.03225 365 0.03520 365	
TRUSTMARK NATHL BK BANK OF COMMERCE	CHARLENE HENDERSON TERRY GREEN			31 2992.31
SUCCESSFUL BIDDER(S):			1 1 1 1 1 1 1 1 1 1 1 1 1 1 1 1 1 1 1	
BANK OF COMMERCE	20 x 320 x	960000-00	0.04250	3465.21
		i PJANA	100 Sept. 100 Se	
<u> Pates Reckus</u>				
		LEFLORE	CO, MS INVESTM	IENTS
		LEFLORE SEP	CO, MS INVESTM TEMBER 9, 1994	IENTS
FUND	AMOUNT	LEFLORE SEP	CO, MS INVESTM	IENTS
	AMOUNT	LEFLORE SEP	CO, MS INVESTM TEMBER 9, 1994	IENTS
FUND	AMOUNT	LEFLORE SEP DAYS	CO, MS INVESTMENTEMBER 9, 1994  DUE DATE  OCTOBER 10  DAYS RATE YEAR	DATE OF INVESTMENT SEPTEMBER 9, 1994 IN
FUND GO PUB IMP BDS, S 1994	AMOUNT \$331,000.00 CONTACT PERSON	LEFLORE SEP DAYS 31	CO, MS INVESTMENTEMBER 9, 1994  DUE DATE  OCTOBER 10  DAYS RATE YEAR	DATE OF INVESTMENT SEPTEMBER 9, 1994 IN DAYS INTEREST
FUND GO PUB IMP BDS, S 1994 NAME OF BANK SUNBURST BANK-GWD DEPOSIT GUARANTY	AMOUNT \$331,000.00  CONTACT PERSON  MARY FAYE SHITH MARTHA PARKER	LEFLORE SEP DAYS 31 AMOUNT 331000.00	CO, MS INVESTMENTEMBER 9, 1994  DUE DATE  OCTOBER 10  RATE YEAR  0.03225 365 0.03520 365 0.00000 365	DATE OF INVESTMENT SEPTEMBER 9, 1994  IN DAYS INTEREST  31 906.62 31 989.55
FUND  GO PUB IMP BDS, S 1994  NAME OF BANK  SUNBURST BANK-GWD  DEPOSIT GUARANTY  VALLEY BANK  TRUSTMARK NATNL BK	AMOUNT \$331,000.00  CONTACT PERSON  MARY FAYE SMITH MARTHA PARKER ANNETTE CORLEY CHARLENE HENDERSON TERRY GREEN	DAYS 31 AMOUNT 331000-00 331000-00 331000-00	CO, MS INVESTMENTEMBER 9, 1994  DUE DATE  OCTOBER 10  DAYS RATE YEAR  0.03225 365 0.03520 365 0.0000 365 0.03670 365	DATE OF INVESTMENT  SEPTEMBER 9, 1994  IN DAYS INTEREST  31 906.62 31 989.55 31 0.00 31 1031.72 31 1194.77

m, 19 = 1 3 /2 /2 (1) LEFLORE CO. MS INVESTMENTS
SEPTEMBER 9, 1994 AMOUNT DATE OF INVESTMENT DAYS DUE DATE ) RD & BRDGE BDS, \$1994 \$1,256,369.83 31 OCTOBER 10 SEPTEMBER 9, 1994 DAYS IN ) NAME OF BANK CONTACT PERSON AMOUNT RATE YEAR DAYS INTEREST MARY FAYE SMITH SUNBURST BANK-GWD 1256369.83 0.03225 365 31 3441.25 MARTHA PARKER ANNETTE CORLEY CHARLENE HENDERSON 1256369.83 0.03520 365 1256369.83 0.00000 365 1256369.83 0.03670 365 1256369.83 0.0425 365 DEPOSIT GUARANTY ) 3756-03 0-00 31 VALLEY BANK Trustmark Nathl BK 31 3916-09 ) BANK OF COMMERCE TERRY GREEN 4534-98 31 SUCCESSFUL BIDDER(S): ) BANK OF COMMERCE 0.04250 1256369-83 4534.98 ) Barrier Constant ) ) 640Le Order that warrant issue to Bank of Commerce in the amount of \$960,000 representing investment of GO Public Improvement Bonds, S1993 funds in certificate of deposit until October 10, 1994 and payable from General Account (GO Public Improvement Bonds, S1993) ) ) Order that warrant issue to Bank of Commerce in the amount of \$331,000 representing investment of GO Public Improvement Bonds, S1994 funds in certificate of deposit until October 10, 1994 and payable from General 6407 ) Account (GO Public Improvement Bonds, S1994) Order that warrant issue to Bank of Commerce in the amount of \$1,256,369.83 representing investment of Road and Bridge Bonds, S1994 funds in certificate of deposit until October 10, 1994, and payable from 8049 3 M General Account (Road and Bridge Bonds, S1994) )  $\sigma_{\rm cr}$ ) Č a ) Order that warrant issue to Leflore County Schools in the amount of \$78,568.52 representing homestead exemption reimbursement and payable ) 6409 from General Account (County School Maintenance) )

The state of the s

IT IS ORDERED THAT THE BOARD DO NOW RECESS UNTIL MONDAY, SEPTEMBER

12, 1994.

MONDAY, SEPTEMBER 12, 1994, AT 4:00 P.M., BOARD MET PURSUANT TO RECESS-ALL MEMBERS PRESENT. THE AGENDA FOR SAID MEETING TO-WIT:

PHILLIP B. WOLFE, Dat. 1 GREENWOOD, MS

ROBERT E. MOORE, Dist. 2 GREENWOOD, MS

WILLIAM J. STEWART, Dist. 3, President

ALIX H. SANDERS, Dist. 4 GREENWOOD, MS

JAMES M. HOOPER, JR., Dist. 5, Vice-President SIDON, MS **BOARD OF SUPERVISORS** 

LEFLORE COUNTY

POST OFFICE BOX 1468
GREENWOOD. MISSISSIPPI 38935-1468

TELEPHONE (601) 455-3904 FAX (601) 455-7965 WILLIS B. BRUMFIELD, Clerk GREENWOOD, MS

JAMES W. BURGOON, JR., Attorney GREENWOOD, MS

FREDRICK B. CLARK, Special Counsel GREENWOOD, MS

> REGULAR MEETINGS EACH MONDAY AT 4:00 P.M.

LEFLORE COUNTY BOARD OF SUPERVISORS

A G E N D A

SEPTEMBER 12, 1994

4:00 P.M.

Petition of George and Daisy Winters for Zoning Variance of property located on Grenada Boulevard Extended.

4:15 P.M.

James W. Burgoon, Jr., Attorney for the Board - Briefing the board on meeting with Eddie Lucas, Commissioner of Corrections and Mike Moore, Attorney General.

4:30 P.M.

John Emperton, Architect - Elderly Housing Project, District Five (5).

4:45 P.M.

Award Contract on Renovations to Schlater Municipal Building.

5:00 P.M.

Discussion of need to request the Corps of Engineers to amend the Palusha Creek Project to provide for the construction of a new bridge to connect county road # 473 to county road # 540.

617

ORDER AWARDING CONTRACT FOR RENOVATION OF MUNICIPAL BUILDING LOCATED IN SCHLATER, MISSISSIPPI 6410

> BE IT REMEMBERED that this Board of Supervisors, at its meeting of September 6, 1994, received bids for the renovation of the municipal building located in Schlater, Mississippi and took said bids under advisement for recommendation by Charles M. Bowman, Jr., Architect.

> There being the bids of Cal-Mar Construction Co., Hunt Management & Construction, Jackson Construction of Grenada, and MWMDS and Associates as shown in the following tabulation prepared by Mr. Bowman together with his letter of recommendation to-wit:

Charles M. Bowman, Jr. AIA and September 6, 1994

618

Certified By:

BID DATE: Tue 4:00 Left	BID DATE: Tuesday September 6, 1994 4:00 P.M. Leflore County Courthouse	se 94		
Contractor		C/R number	Bid Bond	Base Bi
			Ì	
Hunt Management & Construction	onstruction	08116	Check for \$5,070.00	101,245
Jackson Construction of Grenada	f Grenada	5104	United States Fidelity & Guaranty Company	86,066.0
MWMDS and Associates	es	R01121	Universal Surety of America	96,263.0
		,		

# CERTIFIED BID TABULATION

RENOVATIONS TO MUNICIPAL BUILDING SCHLATER, MISSISSIPPI

# BOWMAN & BOWMAN, LTD.

Charles M. Bowman, Jr., A.I.A.

September 6, 1994

Mr. Willis Brumfield Chancery Clerk Leflore County Leflore County Court House Greenwood, Mississippi

Dear Mr. Brumfield:

RE: Renovations to Municipal Building Schlater, Mississippi

Based on bids received September 6, 1994 for the above project, we recommend a construction contract in the amount of \$86,066.00 be awarded Jackson Construction of Grenada, Inc. This recommendation is based on this being the lowest bid submitted.

Please advise if we can prepare an Owner - Contractor Agreement based on this recommendation.

Sincerely,

Charles M, Bowman, Jr. AIA

Charles M. Bown

Project Architect

enc: Certified Bid Tabulation Bids and envelopes



A MEMBER OF THE AMERICAN INSTITUTE OF ARCHITECTS P. O. BOX 518 - PHONE 601/453-7181 - GREENWOOD, MISS. 38930

Having considered the foregoing and having found and determined that Charles M. Bowman, Jr., Architect, having tabulated said bids, recommends that the bid of Jackson Construction of Grenada, Inc. in the amount of \$86,066.00, being the lowest bid, be accepted, on motion made by Supervisor Stewart, duly seconded by Supervisor Hooper, and unanimously approved by the Board, it is hereby ordered that the bid of Jackson Construction of Grenada, Inc. be, and it hereby is, accepted. So ordered on this the 12th day of September, 1994. It is noted that Supervisor Sanders was absent and not voting.

EMERGENCY ORDER AUTHORIZING CHANCERY CLERK TO NEGOTIATE CONTRACT TO PROVIDE FOR COVER MATERIAL SUFFICIENT TO CLOSE LANDFILL AT ITTA BENA

BE IT REMEMBERED that this Board of Supervisors has heretofore discontinued usage of the Solid Waste Landfill at Itta Bena, There remains unfulfilled the requirement of Mississippi. providing proper cover material of sufficient depth and density to meet state and federal specifications. Thus County trucks and employees of the Unit System have delivered a substantial quantity of material to said site. The Board of Supervisors instructed the county engineer to make an estimate of the amount needed to fulfill Leflore County's requirement of soil for the site in order that closure may be accomplished. Inclement weather has hampered movement of materials to some extent, in addition, priority projects, in addition to this closure responsibility, have competed for human resources and equipment.

With time now running short and a mandated deadline approaching, the clerk recommended to the Board that an emergency be declared and that he be authorized to negotiate a contract to assist in furnishing cover material sufficient to meet closure requirements at the Itta Bena Landfill.

On motion made by Supervisor Wolfe, duly seconded by Supervisor Hooper, and unanimously approved by the Board, it is hereby ordered that an emergency exists in regard to meeting state and federal mandated deadline for closure of the Landfill at Itta Bena, it is further ordered that the Clerk be, and he hereby is, authorized to negotiate for the acquisition, hauling, and any other costs and expenses to Leflore County incidental thereto, as necessary to provide for transporting and placing sufficient soil cover material at the Landfill at Itta Bena in order that said landfill might be properly closed in accordance with regulations pertaining thereto.

So ordered on this the 12th day of September, 1994.

622 09/16/94

4 16:42

**3**1 601 226 1649

WILLIS ENG.

→→→ LEFLORE COUNTY

Ø 002

## CONTRACT

This contract is for furnishing LVM Borrow Material delivered to the landfill at Itta Bena as follows:

PART I

Deliver a maximum of 4,000 C.Y. LVM Borrow Material to the landfill at Itta Bena for \$2.50 per cubic yard for the 1st. lift.

After inspection, etc. of the first lift (PART I) and upon authority issued by Lelfore County:

PART TI

Deliver a maximum of 4,000 C.Y. LVM Borrow Material to the landfill at Itta Bena for \$2.50 per cubic yard after authority for the 2nd. lift.

RECOMMENDED:

WILLIS BRUMFIELD

CHANCERY CLERK

ACCEPTED:

BERGUSON SAND & GRAVEL

ORDER RECEIVING DECLARATION OF INTENT OF LEFLORE COUNTY BOARD OF SUPERIVSORS IN RE: PUBLIC EMPLOYEES RETIREMENT SYSTEM 6412

> ORDER DECLARING INTENT OF LEFLORE COUNTY BOARD OF SUPERVISORS

The Board of Supervisors now finds and determines as follows:

WHEREAS, the Public Employees' Retirement System of Mississippi has requested an explanation of payments made to the law firm of Whittington, Brock, Swayze and Dale from July 1, 1982 to October 30, 1993 for purposes of payment of the Leflore County Youth Court Prosecutor's salary.

NOW, THEREFORE, BE IT RESOLVED that the Public Employees' NOW, THEREFORE, BE IT RESOLVED that the Public Employees' Retirement System of Mississippi be advised that the aforesaid payments to the law firm of Whittington, Brock, Swayze and Dale were intended by the Leflore County Board of Supervisors to be payments of the salary of the duly appointed Youth Court Prosecutor, who during the time set forth aforesaid, was James Y. Dale. It being intended that all of said payments were for purposes of paying the Youth Court Prosecutor's salary.

The foregoing Resolution having been properly introduced by Military Steam was approved unanimously by the Leflore County Board of Supervisors on this the 12th day of September, 1994.

WILLIAM STÉWART

PRESIDENT
LEFLORE COUNTY, MISSISSIPPI,
BOARD OF SUPERVISORS

WILLIS B. BRUMFIELD

\_ , 19 <u>93</u>

	ERS Form 2												
.,	PUBLIC EMPLOYEES' RETIREMENT SYSTEM OF MISSISSIPPI												
	CERTIFIED EMPLOYMENT AND EARNINGS RECORD PRINT IN INK OR TYPEWRITE ALL BLANKS EXCEPT SIGNATURES												
A	. MEME	ER INF	ORMATIC		T IN INK	OR TYPE	WRITE ALL BLANKS EX	(CEP	T SIGNA	TURES			
	NAME		<u></u>	ames	<u>Y.</u>		Dale				(Sa e at time o	me)	
	•		Fil	rst	Middle	Ð	Last		1	(Last nam	e at time o	f servicé)	
	PRESI	ENT MA	LING AD	DRESS	<u>P. o.</u>	Box 9	941 Green	ιωc	vd_	MS_	389	35-09 Code	41
							•			-			
_	SOCIA	L SECU	RITY NU	MBER	426-	8 <del>4</del> - 1	231 DATE 0	F BIF	RTH	0.3	/13/4	4	
В	. EMPL	OYER IN	FORMAT	non: Le	flore	Count	₩	٠.,					٠
	EMPL	OYING A	GENCYS				TVISOTS IDENTIF	ICATÍ	ON NUN	ABER 69	065 <u>O</u> 1	37	
	PRESENT MAILING ADDRESS P.O. Box 1468 Greenwood MG 38935-1468 Street City State Zip Code												
	,				Street		City			State		Code	
	DATES	S OF SE	RVICE:	Jul	<u> </u>		, 19 <u>82</u> to			.10	-30	,1	9 93
_					<u> </u>						ļ		
C	. DETA	LED EN	PLOYME	NT AND EAR	ININGS R	ECORD:	Page 1 of 2						
[0				h State Fisca						K ONE	NO.	<del>*</del>	
<b> </b>		breaks i	n service	within each Fi	scai Year). TO		TITLE OF POSITION OR NATURE OF WO	1	HALF	LESS	OF MONTHS	TOT/ EARNIN	_
+		1			1	r	CHECK BOX IF EMPLOY		OR	HALF	OF	RECEN	
L	MONTH	DAY	YEAR	MONTH	DAY	YEAR	WAS AN ELECTED OFFI	CIAL	MORE	TIME	SERVICE	Dollars	Cents
ļ.	07	01	82	06	30	83	County Youth Court Prosecutor		×		12	3450	00
	07	01	83	06.	30	84	0.00	Ш	<u> </u>		12	3600	<u>06</u>
-	07	01	84	06	30	85	IV.		X		12	3600	00
Ļ	07	01	85	06	30	86	n		×		12	3606	00
L	07	61	86	06_	30	87		L-I	X		12.	3600	06
Ī	07	01	87	06	30	88	1				12	4500	
<u>c</u>	OMMENTS:	<u> </u>	ronth	@ 150	<sup>∞</sup> (7-1-	82);	62 months @	<u>301</u>	) <sup>66</sup> eac	h (8-1	-82 to	9-30-8	7);
-	COMMENTS: 1 month @ 1500 (7-1-82); 62 months @ 3000 each (8-1-82 to 9-30-87); 73 months @ 4000 each (10-1-87 to 10-30-93). This reflects total months from												
_	(5 mon	402 G	<u> </u>	- Eury L	0-1-8	<u> </u>	-50- 10) . INS	10	PIEC 1 5	1010	<u>a mon</u>	LU2 110	77)

AGENCY, SUBDIVISION OR INSTRUMENTALITY CERTIFICATION (RECORDS ARE AVAILABLE):

I hereby certify that I have personally examined the payroll and/or personnel records in my possession which contain information relative to the above named individual and that the above employment and earnings record is true and correct as contained herein to the best of my knowledge and belief. I understand that any person who makes a false signement or shall falsify or permit to be falsified any record of the Petirement System in an attempt to defraud the System may be guilty of a felony and may be subject to criminal prosecution.

Signature Karullum Barrett Title Payrolle Clark Date 5-19-94 Phone No. 601-455-7949

AGENCY, SUBDIVISION OR INSTRUMENTALITY CERTIFICATION (RECORDS HAVE BEEN LOST OR DESTROYED):

The payroll and/or personnel records for the period above have been lost or destroyed and are not available to support a detailed record of the required work load, hours worked, and / or salary paid for the employment of the above named individual.

WILLIS B. BRUMFIELD, Chancery Clerk LEFLGRE COUNTY, MISSISSIPPL LEFT MAN (NOTER) Public)

SUBSCRIBED AND SWORN TO BEFORE ME THIS 19th DAY OF MOUNTY COMMISSION EXPIRES ACADEMY 1 199 DAUDILL I NOTE TO AGENCY: Return this form directly to PERS at 429 Mississippi Street, Jack

Page 1

ORDER RECEIVING APPROVED INTERLOCAL AGREEMENT ESTABLISHING DRUG TASK FORCE

### INTERLOCAL AGREEMENT

THIS AGREEMENT made this the 22nd day of June , 1994, among the Boards of Supervisors of Claiborne, Grenada, Holmes, Leflore, and Humphreys counties; the Board of Aldermen of the City of Itta Bena; the municipal councils of the cities of Greenwood and Grenada; the sheriffs of the above named counties and the chiefs of police of the above named cities.

### WITNESSETH:

WHEREAS, the purpose of this agreement is the establishment of a multi-jurisdictional drug enforcement task force in the five-county area composed of Claiborne, Grenada, Holmes, Leflore, and Humphreys counties to provide additional personnel, equipment, facilities, personnel training and supplies for more widespread apprehension and prosecution of persons who violate the Mississippi Uniform Controlled Substances Law (hereinafter "MUCSL") relating to the manufacture, possession, sale and transfer of controlled substances; and

WHEREAS, the governing authority in each of the respective counties of Claiborne, Grenada, Holmes, Leflore, and Humphreys is the Board of Supervisors, and each Board, pursuant to MCA (19-25-13 (Supp. 1987), has the authority and duty in law of adequately funding the operation of the office of Sheriff, who is charged by MCA (41-29-109 (Supp. 1987), with enforcing the MUCSL; and

WHEREAS, the governing authority in the municipality of Itta Bena is the Board of Aldermen, and the governing authority in the municipalities of Greenwood and Grenada is the municipal council, and each Board and Council, pursuant to MCA (21-21-3 (1972), has the authority to adequately fund a police force which is charged by MCA (41-29-109 (Supp. 1987), with enforcing the MUCSL; and

WHEREAS, the parties hereto find that violations of the MUSCL within their respective jurisdictions are such that a joint and coordinated law enforcement effort will enhance the exercise of

their police power and their duty to protect the public from such criminal activity at the least cost to the taxpayers; and

WHEREAS, federal funds have been made available through the Anti-Drug Act of 1986, which law requires a cash match of 25% of the total project cost and can be shared equally among the counties and cities which are parties to this agreement, with additional annual funding contingent upon the availability of federal funding; and

WHEREAS, the parties hereto find that the joint effort authorized by this agreement will make the most efficient use of their powers by enabling them to cooperate on a basis of mutual advantage and thereby provide a vital service that will best accord with the geographic, economic, and population factors which influence the needs and development of each community, and

WHEREAS, the parties hereto state their belief that such an efficient, coordinated law enforcement effort may best be accomplished through a formal agreement pursuant to the authority of the "Interlocal Cooperation Act of 1974," codified as MCA ((17-13-1, through -17 (Supp. 1987).

NOW, THEREFORE, in consideration of the foregoing and the mutual covenants and agreements herein set forth, the Boards of Supervisors of Claiborne, Grenada, Holmes, Leflore, and Humphreys counties; the Board of Aldermen of the City of Itta Bena; the municipal councils of the cities of Greenwood and Grenada; the sheriffs of the above named counties and the chiefs of police of the above named cities hereby agree as follows:

1. All parties signatory to this agreement are authorized to enter into same pursuant to the hereinabove referenced "Interlocal Cooperation Act of 1974."

This agreement shall take effect upon the date of approval by the Attorney General of Mississippi and terminate on September 30, 1995. This agreement may be renewed by the parties hereto; provided, however, that any modification of this agreement before renewal shall be approved by the

said Attorney General before implementation of the modification.

A BARBORY

- 2. The purpose of this agreement is the establishment of the North Central Narcotics Task Force which will operate in the five-county area comprised of Claiborne, Grenada, Holmes, Leflore, and Humphreys counties to more effectively and efficiently enforce the criminal laws of the State of Mississippi regarding controlled substances for the reasons and in discharge of the duties set forth in the preamble to the agreement.
- 3. (a) There is hereby established and created by this agreement a separate legal administrative entity which shall be called the North Central Narcotics Task Force. This task force will be composed six (6) full-time, permanently assigned undercover investigators, one of whom will be designated the Supervisory Operations Officer who will, in addition to his other duties, oversee day-to-day task force operations from the headquarters office which will be established at the central location in Itta Bena, Mississippi, and who will maintain accurate records on all force activities, intelligence information and expenditures of funds. This

Supervisory Operations Officer

shall be under the direction and supervision of the control group discussed. hereinafter investigators shall concentrate on violations of the MUCSL which constitute felonies. Any of the parties to this agreement may place on duty with the task force additional investigators, but must continue to responsible for the salary and expense of such person(s); moreover, any person so assigned will be under the operational control of the control group.

(b) As to its powers and authority, the North Central Narcotics Task Force shall have only that power and authority granted the sheriffs and cities by statute the enforcement of the criminal laws regarding controlled substances, and the investigators shall exercise only the power and authority authorized by the control group. The task force will be an independent unit from the police and sheriffs' departments with which it cooperates in the fivecounty area and will operate an intelligence function separately from that of other departments and agencies; however, exchange of intelligence information will be conducted among the task

A. S. CARRY

- force and local, state and federal law enforcement agencies.
- (c) A control group will employ and assign personnel, set policy for task force operations, determine fund distribution and prioritize targets for investigation. The membership of the control group will consist of the sheriff of each of the five (5) participating counties and the police chief municipality that pays a full equal share of the program cash match as specified in paragraph 6(b) of this agreement, each of whom will have one (1) vote.
- (d) The specific statutory authority vested in each party to this is MCA (19-25-13 agreement (Supp. 1987) for the Boards of Supervisors; MCA (41-29-109 (Supp. 1987) for the sheriffs and chiefs of police; and MCA (21-21-3 (1972)for the municipal governing body for each city however designated.
- 4. Each county and city governing authority as defined by MCA (17-13-5 (Supp. 1987) that is a party to this agreement has approved the entering into this agreement by resolution entered on its minutes. This agreement shall be submitted to the Attorney General of Mississippi for approval, and, when approved, a copy

shall immediately be filed with each of the following: the Chancery Clerk of each of the counties wherein a party to this agreement is located; the Secretary of State; the state Department of Audit and the Office of Criminal Justice Planning.

- 5. Each party hereto agrees to continue its participation in this project throughout the agreement period specified in paragraph 1., and further agrees to give notice in writing to all other parties, forwarded by registered mail, return receipt requested, at least ninety (90) days before September 30, 1995, of any intention not to renew this agreement. No amendment to this agreement shall be effective unless it is set forth in writing and adopted by all parties hereto in the manner provided by law for each.
- 6. (a) The purchase, identification and disposal of any and all personal property and the disposition thereof upon termination of this agreement shall be in accordance with standards established by the Governor's Office of Federal-State Programs (hereinafter "Federal-State Programs").
  - (b) The North Central Narcotics Task

    Force will be financed by a

    grant awarded under the State

    and Local Narcotics Control

    Assistance Program established

    by the federal Anti-Drug Abuse

and the second states

Act of 1986, Public Law 99-570. The amount initially budgeted for this project is \$323,687.00 seventy-five percent (75%), or \$242,765.00, of which will of federal consist obtained under said grant, and twenty-five percent (25%), or \$80,922.00, of which will consist of a cash match from local sources; i. e., the local governing authorities party to this agreement and forfeiture funds. The counties of Claiborne, Grenada, Holmes, Leflore, and Humphreys and the municipalities of Greenwood, Grenada, and Itta Bena are specifically obligated responsible for an equal share of the hereinabove specified cash match during the initial agreement period in any amount not to exceed Seven Thousand Hundred Dollars (\$7,700.00) per governing authority. However, this amount may be reduced where funds are received through seizure and forfeiture of property or by sharing with federal agencies in seized drug assets. subgrantee for said grant, the City of Greenwood will serve as the project administator and will provide administrative

services under this agreement, and the City Clerk thereof, pursuant to MCA (17-13-9 (d)(Supp. 1987), is designated disburse, receive; account for all funds according applicable laws, and according to pertinent regulations and guidelines specified by Federal-State The Programs. project administrator shall invoice each governing authority for equal share of the hereinabove stated cash match. So that funds will be available for initial operating and start-up costs, the project administrator shall invoice each county and municipal party hereto promptly after approval of this agreement by the Attorney General, and the said parties shall thereafter promptly pay its pro rata share to the project administrator.

(c) After the assessment of fees, fifty administrative percent (50%) of all assets forfeited by the court per case will become the property of the North Central Narcotics Task Force. The remaining assets will be equally divided among the other entities involved per case. The division of forfeitures will be in

- compliance with all state and federal guidelines.
- the event of unforeseen operational costs and expenses which cannot be covered by the grant or by available funds generated by the task force, upon the recommendation of the control group and if determined by the parties to be reasonable, necessary, related to the purposes of this such costs agreement, expenses shall be dividied equally among and thus paid by · the governing authorities party to this agreement.
- 7. Nothing in this agreement shall be construed to abridge any of the rights, privileges, and immunities enjoyed by the governmental entities and public officials which are parties hereto, and this agreement expressly invokes upon the North Central Narcotics Task Force all such rights, privileges, and immunities enjoyed by the parties hereto.
- 8. If any part, term, or provision of this agreement shall be held illegal, unenforceable, or in conflict with any law of a federal, state, or local government having jurisdiction over this agreement, the validity of the remaining portions or provisions shall not be affected thereby.
- Any future reference to this agreement may be designated "The North Central

Narcotics Task Force Interlocal Agreement of 1994."

IN WITNESS WHEREOF, the parties hereto have executed this agreement by their duly authorized representatives with full rights, power and authority to enter into and perform this agreement.

CITY OF GREENWOOD

Y: Hary J

HARRY SMITH - MAYOR CITY OF GREENWOOD

DATE: 6/29/94

ATTEST:

of Campbell

BY: 1-Whit

RONNIE WHITE GREENWOOD CHIEF OF POLICE

DATE: 6/22/5

ATTEST:

Egni J. Campull

LEFLORE COUNTY

WILLIAM J. STEWART -LEFLORE COUNTY BOARD OF SUPERVISORS

eine 27, 1994

ATTEST:

Willis S. Som Jieg

RICKY BANKS LEFLORE COUNTY SHERIFF

ATTEST:

HOLMES COUNTY

WILLIAM DOUG GREEN -HOLMES COUNTY BOARD OF SUPERVISORS

ATTEST:

Wills march

BY: Willie MARCH HOLMES COUNTY SHERIFF

DATE: <u>07-23-199</u>

as well March

į,		
636		HUMPHREYS COUNTY
		BY: WILLIE F. BROWN - PRESIDENT HUMPHREYS COUNTY
		HUMPHREYS COUNTY BOARD OF SUPERVISORS  DATE: 7-7-94
7	ATTEST:	
	Mayun V. Flammen	BY: Myshilli
		M. L. MCMPLIAN HUMPHREYS COUNTY SHEBIFF DATE: 6-23-94
. '	ATTEST:	
	Thomas Q Dammon	
		CITY OF GRENADA
		BY: ABone
		L. D. BOONE, JR MAYOR CITY OF GRENADA  DATE: 29 June 94
	ATTEST:	
		30. Jank
	·	BY: Confirment of STATE BEN SIMMONS GRENADA CHIEF OF POLICE
		DATE: 29 June 94
	ATTEST:	<b>/</b>

GRENADA COUNTY

JIMMY DEZL BECK - PRI GRENADA COUNTY BOARD OF SUPERVISORS

DATE: 6-29-94

ATTEST:

BY: W. H. BIRDSONG GRENADA COUNTY SHERIF

DATE: 6-29-94

ATTEST:

CLAIBORNE COUNTY

ATTEST:

FRANK DA

ATTEST:

### AMENDMENT TO INTERLOCAL AGREEMENT

THIS	AGREEMENT	made	this	the	22nd	day	of
June	<del></del>	_, 1994,	to the	Interl	ocal Agre	ement :	nade
on the 22	nd day of	June	, -		_, 1994,	among	the
Boards of	Supervisors	of Clai	borne,	Grenad	a, Holme	s, Lef	lore
and Humphr	eys counties	; the B	oard of	Alder	men of t	he City	y of
Itta Bena,	the municip	al coun	cils of	the c	ities of	Green	boow
and Grenad	la; the sheri	ffs of t	the abo	ve name	ed counti	es and	the
chiefs of	police of th	e above	named	cities			

# THE INTERLOCAL AGREEMENT is amended as follows:

- 1. For purposes of clarification concerning the agreement in general and concerning paragraphs 3(a), (b), and (c) in particular, the personnel assigned to the task force are not employees of the task force, but rather remain employees of the respective governing authority or sheriff that employed them. They have simply been assigned by their employer to the task force. Although paragraph 3(a) established the task force as a separate administrative entity, that does not make it an independent governing authority. Rather it is, in essence, akin to a department or division of the counties and municipalities party to the agreement.
- 2. Concerning the agreement in general and with particular reference to paragraphs 3(a) and 6(b), it must be clarified and understood that the task force funding provided under the agreement cannot be accomplished by direct payments or contributions to the task force unit. Rather, such funding support must be

accomplished in the form of a lawfully budgeted commitment of funding reflected in the budgets of the governing authorities party to the agreement, to be disbursed only upon proper order of the respective boards for claims and payroll duly and lawfully considered in accordance with its established budget, claims and purchasing procedure as required by state law and State Audit Department rules and regulations. In essence, the task force unit is funded and supported as are other city and county departments; not as a separate and independent entity. The federal portion of the task force funding will, as suggested in paragraph 6(b), be handled through the City of Greenwood as the project administrator. The sheriffs, the chiefs of police, the unit commander, the unit employees, and the unit itself do not have any authority to receive, handle, or disburse any funds, except petty cash funds authorized by the governing authorities party to the agreement, and then only in accordance with State Audit Department rules and regulations. The governing authorities for the City of Greenwood as the project administrator, and the Greenwood City Clerk, as the official designated by agreement pursuant to Section 17-13-9(d) shall account for the respective funds obligated to the task force unit through the established budget, claims and purchasing procedure as set out in state law and State Audit Department rules and regulations.

3. Concerning the agreement in general, and with specific reference to paragraphs 6(a) and 6(b), it must have understood that the task force unit does not have authority to

own or hold assets independently of the governing authorities party to the agreement. Rather, the party governing authorities own assets which are, per this agreement, made available for us by the task force. Therefore, in addition to the provisions set out in paragraph 6(a) [NOTE: the responsibilities alluded to here now fall under authority of the Bureau of Narcotics, State Office of Highway Safety] the task force inventory must be provided to each governing authority for placement on the respective fixed assets inventory as set forth and required by State Audit Department and regulations. Supervisory Operations Officer or task force commander and the executive officer(s) of each governing authority shall be personally liable and liable on their individual bonds for any missing property since such property represents assets of the respective governing authorities party to the agreement.

Concerning paragraph 6(c) of the agreement, funds and property generated as consequence of criminal forfeiture and/or seizure must be handled and accounted for in the manner set forth in State Audit Department rules and regulations, keeping in mind, as stated in number two (2) hereinabove, that the task force unit itself does not have authority to directly receive, handle or expend monies, except petty cash per State Audit Department rules and regulations. The task force unit is not authorized to directly receive forfeited assets or funds. Of course, the respective governing authorities party to the agreement that do receive such assets and/or funds may agree

to obligate any or all such income to the benefit and support of the task force, or make such forfeited property available for the task force's use, but they must do so via their respective budgets and asset inventory as noted above.

Regarding paragraph 6(d) of the agreement, the parties to the agreement may amend the level of funding for the task force via the normal budget amendment process provided by law. It must be clearly understood, however, that task force members and the task force itself are not authorized by law to expend or obligate any funds whatsoever, except, as noted above, petty cash in accordance with State Department of Audit procedures. In addition, state law expressly prohibits governing authorities to make expenditures or obligations outside of available funds and previously approved budgets. Paragraph 6(d) may not be construed to provide such authority for either the task force or the governing authorities party to the agreement.

IN WITNESS WHEREOF, the parties hereto have executed this amendment to the Interlocal Agreement by their duly authorized representative with full rights, power and authority to enter into and perform this amendment to the Interlocal Agreement.

CITY OF GREENWOOD

HARRY SMITH - MAYOR CITY OF GREENWOOD DATE: 6/29/94

7. Campbell

RONNIE WHITE GREENWOOD CHIEF OF POLICE

ATTEST:

mi J. Campbell

LEFLORE COUNTY

WILLIAM J. STEWART -LEFLORE COUNTY BOARD OF SUPERVISORS

ATTEST:

RICKY BANKS LEFLORE COUNTY SHERIFF

DATE:

ATTEST:

HOLMES COUNTY

642

BY: William Daug K WILLIAM DOUG CREEN -HOLMES COUNTY BOARD OF SUPERVISORS

DATE: 06-22-1994

ATTEST:

Willie mank

BY: MILLIE MARCH
HOLMES COUNTY SHERIFF

DATE: 07-13-19a

ATTEST:

Personet Month

GRENADA COUNTY

GRENADA COUNTY BOARD OF SUPERVISORS

DATE: 6-29-94

ATTEST:

3 Dwards

W. H. BIRDSONG GRENADA COUNTY SHERIFF

DATE: 6-29-94

ATTEST:

Savands

6	4	4
0	- (	- 1

CITY OF GRENADA

L. D. BOONE, JR. CITY OF GRENADA

DATE:

ATTEST:

BEN SIMMONS GRENADA CHIEF OF POLICE

DATE: 29/ June 94

ATTEST:

CLAIBORNE COUNTY

EDWARD CARTER, PRESIDENT CLAIBORNE COUNTY BOARD OF SUPERVISORS

ATTEST:

FRANK OBVIS CLAZEONNE COUNTY SHERIFF

DATE: 7/84/94

ATTEST: